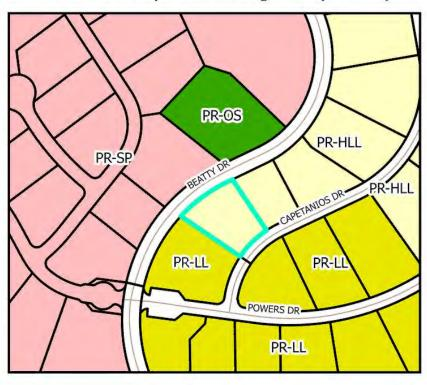


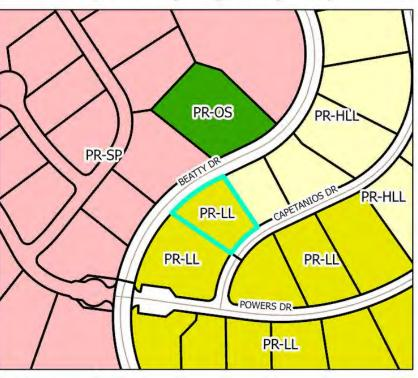
ORDINANCE NO. XXXX

THE BOARD OF SUPERVISORS OF THE COU	JNTY OF EL DORADO DOES ORDAIN AS FOLLOWS:
RELATED TO REZONING IN THE PROMONT	TORY SPECIFIC PLAN AREA, LOT 39:
Section 1. The Official Zoning Map is he	reby amended to rezone the following described lands:
El Dorado Hills:	
Assessor's Parcel No. 124-230-001, cons	isting of 0.59 acre as shown in Exhibit A hereto.
The parcel as shown in Exhibit A hereto i	s hereby amended:
From: Promontory Specific Plan Hills	side Large Lot (PRHLL)
To: Promontory Specific Plan Larg	e Lot (PRLL)
Section 2. This ordinance shall take effect and shall become effective 30 days following the adoption hereof.	
	pervisors of the County of El Dorado at a regular meeting of , 2025, by the following vote of said Board:
ATTEST Kim Dawson	Ayes:
Clerk of the Board of Supervisors By	Noes:
Deputy Clerk	Absent:
	Chair, Board of Supervisors
	APPROVED AS TO FORM JEFFERSON BILLINGSLEY COUNTY COUNSEL
	By:

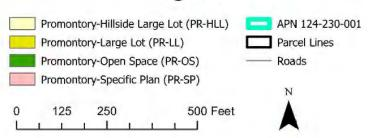
Exhibit A

Existing Zoning Designation: Promontory-Hillside Large Lot (PR-HLL) Proposed Zoning Designation: Promontory-Large Lot (PR-LL)





Legend



Map created March 3, 2025.