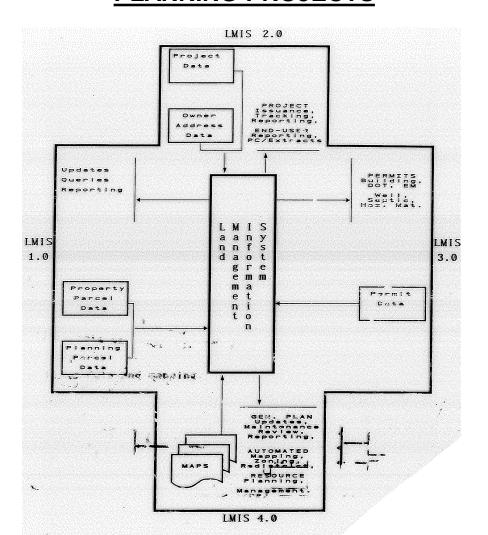
Project Mission

To Create
a Geographic Information System
which
makes use of <u>existing resources</u>,
<u>eliminates departmental boundaries</u>,
promotes <u>county-wide participation</u>,
for the overall good of the county.

So that our constituents are served, in a *timely, accurate, and cost effective* manner.

Land Management Information System PLANNING PROJECTS



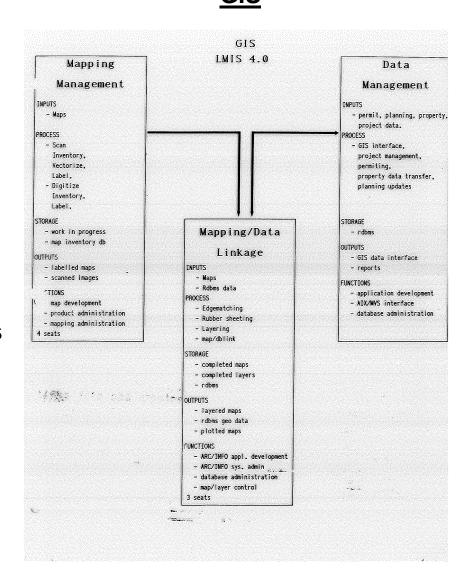
PERMITS

MAPPING

DATA

Land Management Information System <u>GIS</u>

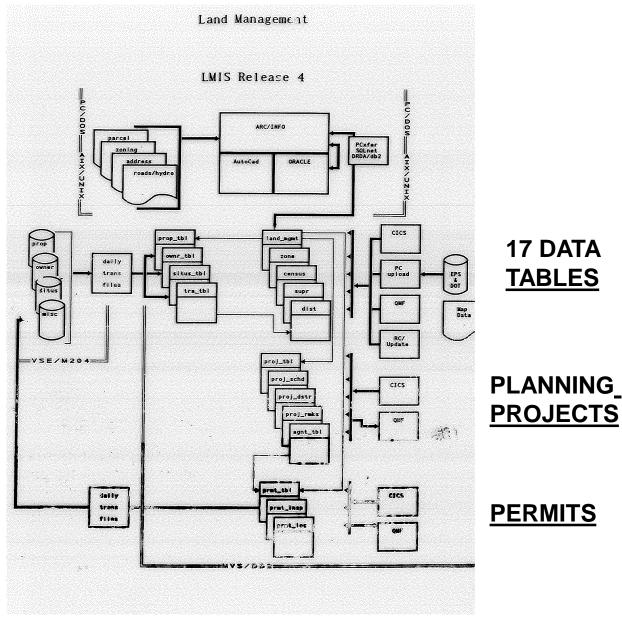
MAPS



DATA

4 FTEs

5 MAP LAYERS



17 DATA

TABLES

PROJECTS

PERMITS

BOS presentation March 22, 1993

Recap:

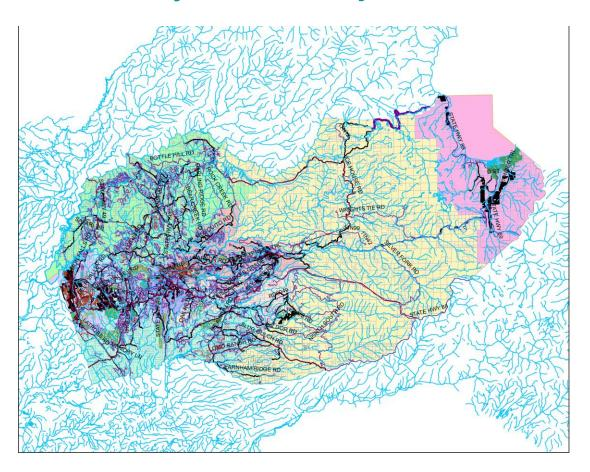
GIS has always been a part of LMIS.

Staffing size was 8 in 1993.

5 map themes and 17 database tables.

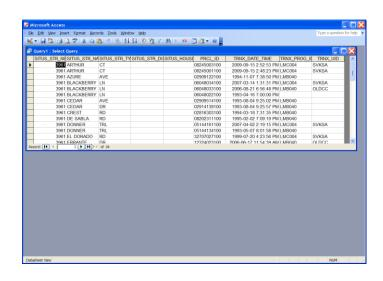
Land Management Information System GIS Component Today

• Over 200 layers, not just 5.

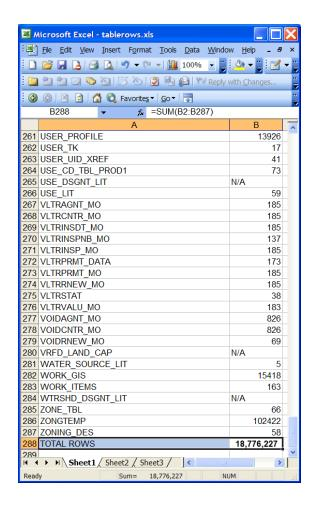


- The "Information" Component
- The "what"
- There's 286 tables in the database.
- 17 times more tables.
- 18 million rows of data.
- Same staff size.

Tables like spread sheets



286 tables, 18 million rows



RECAP:

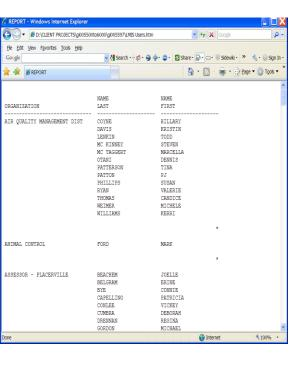
1993 5 map layers, 17 database tables 8 employees.

Seventeen years later

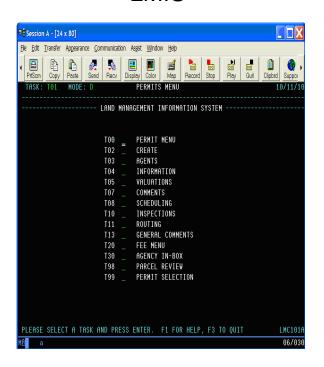
2010 200 map layers, 286 database tables, 8 employees.

A cost effective, efficient, and stream-lined program.

LMIS Users



LMIS



Parcel Reviews



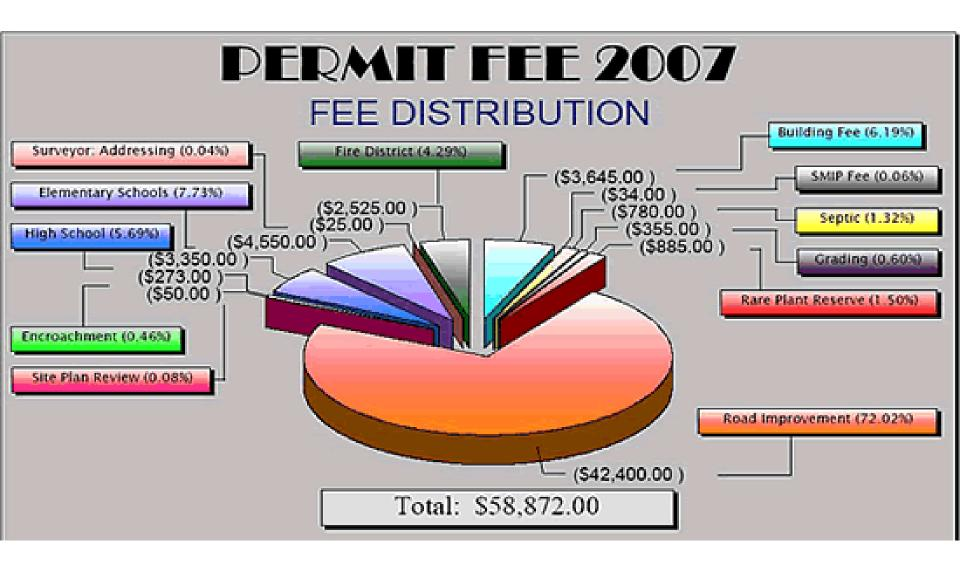
- LMIS Users
- LMIS
- Parcel Reviews

Fees collected via LMIS:

\$335 million.

Permit Valuation added via LMIS:

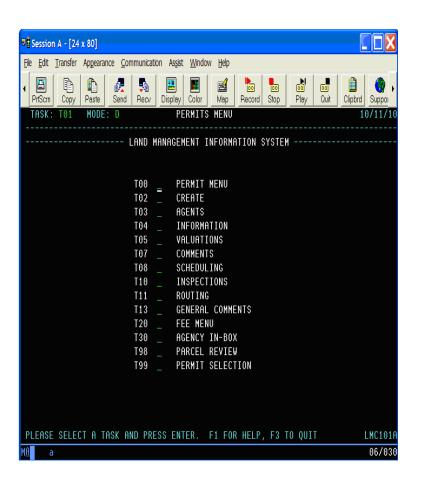
\$6.1 Billion



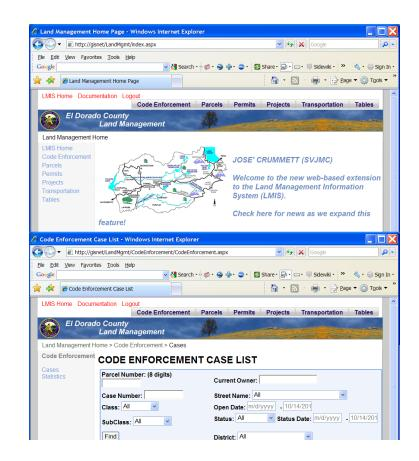
More!:

- ARC GIS
- GOT NET!
- Parcel Data Information System
- General Plan Consistency Checklist
- The "front counter" app.
- LMISweb
- The Map Library

LMIS



LMISweb

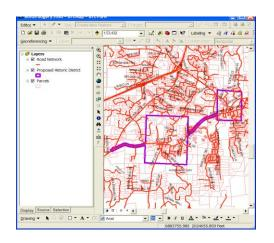


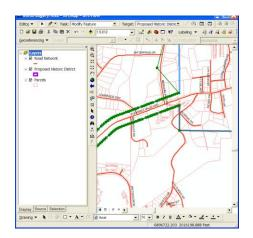
or


The 'People':

- Edit Drudgery.
- Parcel Review Again.
- Edit Complexity.

(GIS) (People) (Data) (Software)

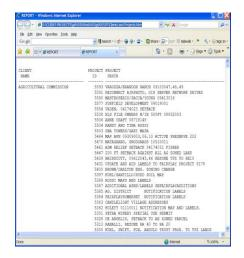




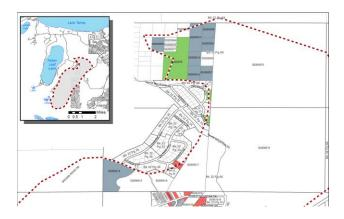


- County Wide Participation:
- Clients and Projects:
- Not Just Pretty maps!
- Operational and Planning Efficiencies.
- Disaster Mitigation and Recovery.
- Community Enhancement.

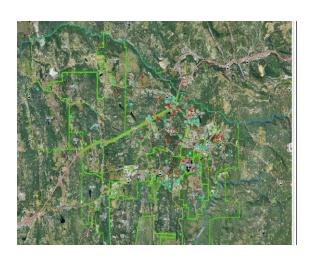
Clients and Projects



Disaster Recovery and Mitigation



Operational Efficiency



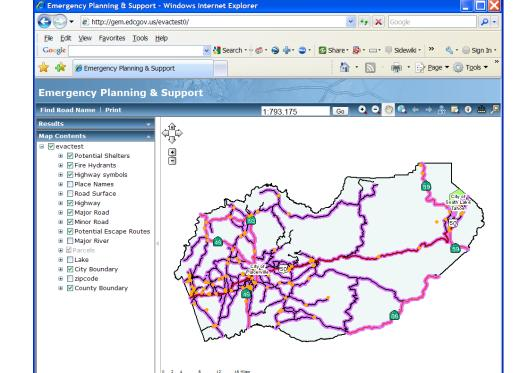
Community Enhancement



- Recap
- GIS is Land Management.
- Tie stronger now than ever.
- 40 times the map themes.
- 17 times the data.
- Millions more rows.
- Software systems old, new, inherited, purchased.
- Millions in fees, billions in value.
- Thousands of clients, thousands of projects.
- SAME STAFF SIZE as 1993.

THE FUTURE

Partnerships - "county-wide participation"



4 100%

OR

