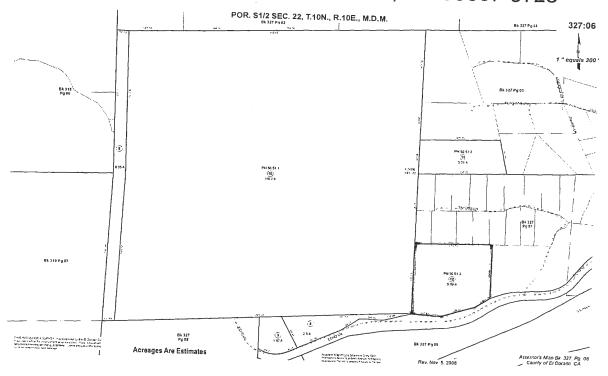
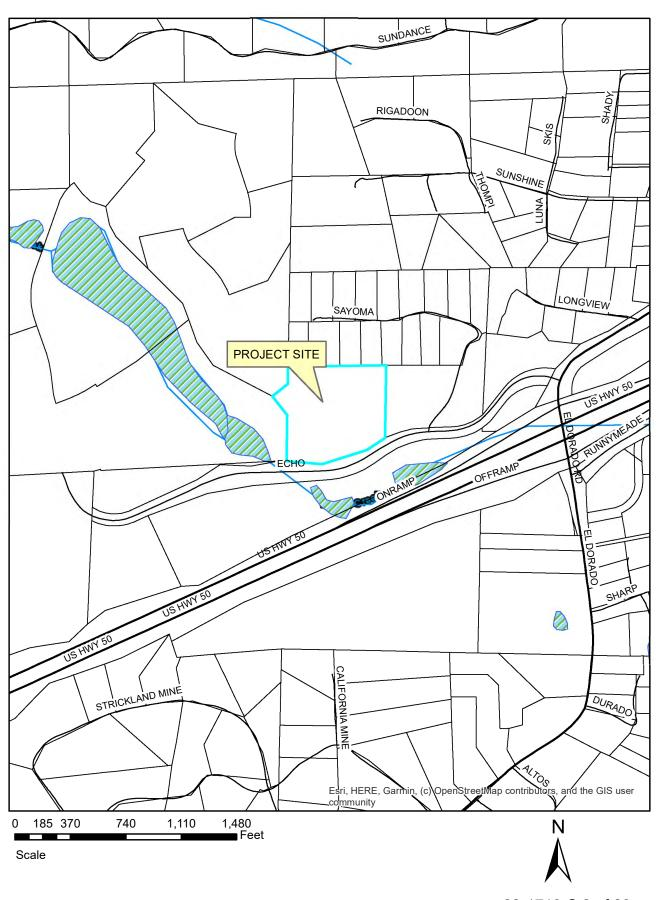
TM-F22-0001 INDIAN CREEK RANCH UNIT 1 FINAL MAP EXHIBIT A - ASSESSORS PARCEL MAP

6301 ECHO LN, PLACERVILLE, CA 95667-9728



TM-F22-0001

TM-F22-0001 INDIAN CREEK RANCH UNIT 1 FINAL MAP EXHIBIT B - LOCATION VICINITY MAP



TM-F22-0001 INDIAN CREEK RANCH UNIT 1 FINAL MAP **EXHIBIT C - FINAL MAP FOR INDIAN CREEK RANCH UNIT 1**

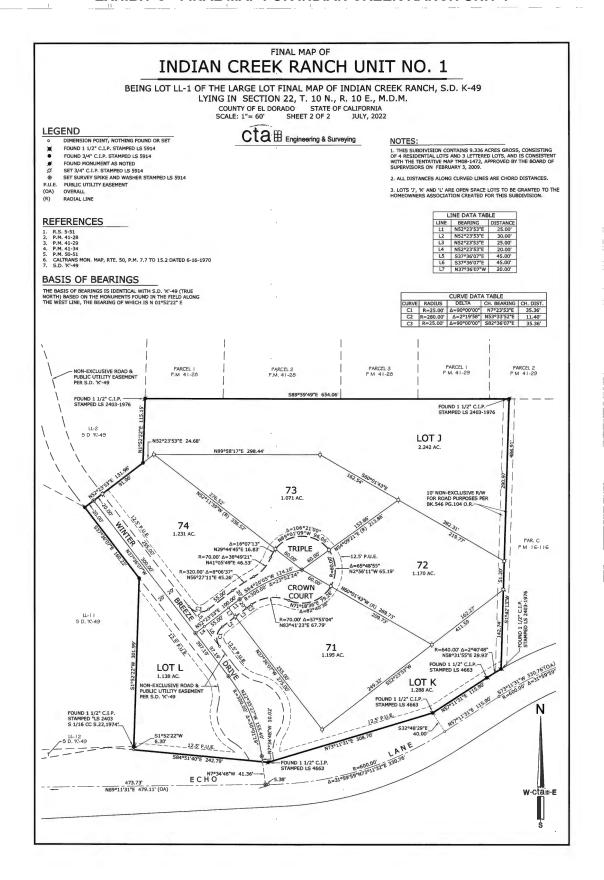
FINAL MAP OF

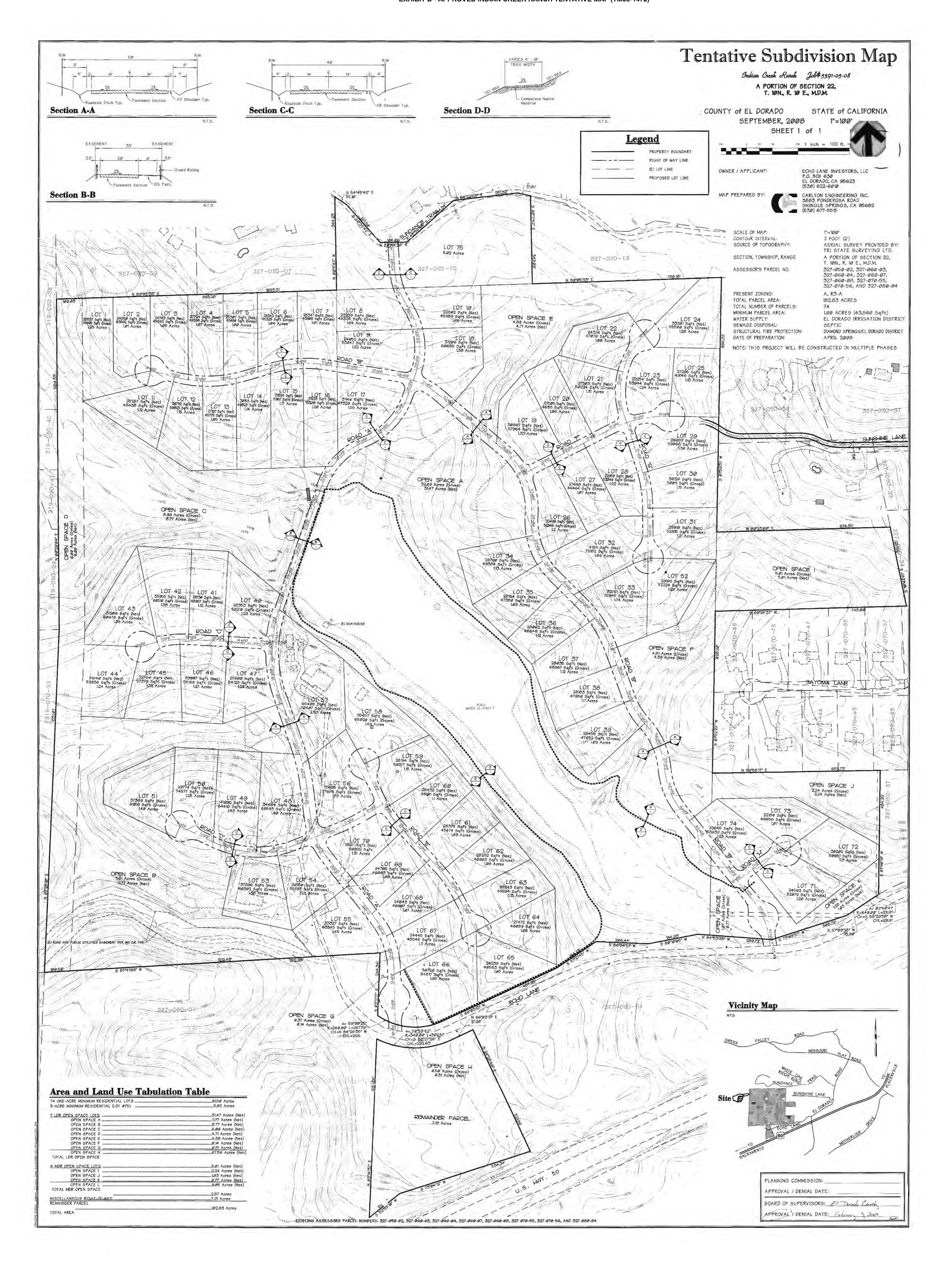
INDIAN CREEK RANCH UNIT NO. 1

BEING LOT LL-1 OF THE LARGE LOT FINAL MAP OF INDIAN CREEK RANCH, S.D. K-49

LYING IN SECTION 22, T. 10 N., R. 10 E., M.D.M. COUNTY OF EL DORADO STATE OF CALIFORNIA SCALE: NA SHEET 1 OF 2 JULY, 2022					
cta⊞ _{Engli} r	neering & Surveying				
OWNER'S STATEMENT THE UNDERSIGNED OWNER OF RECORD TITLE INTEREST HEREBY CONSENTS TO THE PREPARATION AND FILING OF THIS MAN. THE UNDERSIGNED FURTHER MAKES AN IRREVOCABLE OFFER OF DEDICATION TO THE COUNTY OF EL DORADO THE STREETS AND OTHER PUBLIC WAYS AND DRAINAGE EASEMENTS AND FACILITIES SHOWN REPEON OR CONSTRUCTED STREETS AND OTHER PUBLIC WAYS, DAMAGE ASSEMBLY OF THE STREETS AND OTHER PUBLIC WAYS, DAMAGE ASSEMBLY OF THE COUNTY OF EL DORADO BUT WILL BE THE RESPONSIBILITY OF THE SURBECT TO THE OWNSTON THAT SHOW DESCRIPTION OF THE COUNTY OF EL DORADO BUT WILL BE THE RESPONSIBILITY OF THE COUNTY OF EL DORADO BUT WILL BE THE RESPONSIBILITY OF THE OWNERS OF THE LOTS IN SURBECTION OF THE COUNTY OF EL DORADO BUT WILL BE THE RESPONSIBILITY OF THE OWNERS OF THE LOTS IN SURBECTION OF THE COUNTY OF EL DORADO CHAPTER OF THE COUNTY OF ELD OWNERS OF THE LOTS IN SURBECTION OF THE COUNTY OF ELD OWNERS OF THE LOTS IN SURBECTION OF THE COUNTY OF ELD OWNERS OF THE LOTS IN THE COUNTY OF ELD OWNERS OF THE LOTS IN THE COUNTY OF ELD ORADO, DAVING AND	PLANNING AND BUILDING DIRECTOR'S STATEMENT I, KAREN L. GARNEN, HEREEY STATE THAT THIS FINAL MAP CONFORMS SUBSTANTIALLY TO THE TENTATIVE MAP OF THIS SUBDIVISION APPROVED ON HEBIDAY 3, 2009 FINE BUILD OF THE BUILDINGS OF THE TENTATIVE MAP ATERATIONS I THEREOF AND THAT ALL CONDITIONS IMPOSED UNIT SAID OPPROVALS HAVE BEEN SATISFIED. BY: KAREN L. GARNER DIRECTOR, FLAMMING A BUILDING DEPARTMENT COUNTY OF EL DORADO, CALIFORNIA BY: KAREN L. GARNER DIRECTOR, FLAMMING A BUILDING DEPARTMENT COUNTY OF EL DORADO, CALIFORNIA BY: KAREN L. GARNER DIRECTOR, FLAMMING A BUILDING DEPARTMENT COUNTY OF EL DORADO, CALIFORNIA BUILDINGS BY: KAREN L. GARNER DIRECTOR, FLAMMING A BUILDING DEPARTMENT COUNTY OF EL DORADO, CALIFORNIA COUNTY OF EL DORADO, CALIFORNIA COUNTY EN GENERAL SAFENCED AND THAT THE SUBDIVISION HAS EXECUTED THE RECEISSANY AGREEMENT AND SUBDITIOT THE REQUIRED SECURITY TO SECURE COMPLETION OF THE REQUIRED IMPROVEMENTS FOR THE SUBDIVISION. DATE: ADAM BANE, RCE 61363 COUNTY ENGINEER ASSENCED AND THAT THE SUBDIVISION OF THE REQUIRED IMPROVEMENTS FOR THE SUBDIVISION COUNTY OF EL DORADO, CALIFORNIA COUNTY SURPRIENT AGENCY TRANSPORTATION DIVISION COUNTY OF EL DORADO, CALIFORNIA COUNTY SURPRIENT AGENCY TRANSPORTATION DIVISION COUNTY OF EL DORADO, CALIFORNIA COUNTY SURPRIENT AGENCY TRANSPORTATION DIVISION COUNTY OF EL DORADO, CALIFORNIA THAT THE MAP IS TECHNICALLY COMPRECE. THE THAT THE MAP IS TECHNICALLY COMPRECE. AND THE THE THAT THE THAT THE THAT THE MAP IS TECHNICALLY COMPRECE. DATE: """ """ """ """ """ """ """				
Malina Jugaby NAME: Malissa Tayaba TITLE: Vice Majiwanan	BRUN Y. FINATIEN, P.L.S. 9190 COUNTY SUPVISION COUNTY OF EL DORADO, CALIFORNIA BY: JUSTIN C. CISHEROS, P.L.S. 9539				
NOTARY ACKNOWLEDGMENT A NOTARY PUBLIC OR OTHER OFFICER COMPLETING THIS CERTIFICATE VIRUITIES ONLY THE IDENTITY OF THE INDIVIDUAL WHO SIGNED THE DOCUMENT TO WHICH THIS CERTIFICATE IS ATTACHED, AND NOT THE TRUTHFULNESS, ACCURACY, OR VALIDITY OF THAT DOCUMENT STATE OF CALIFORNIA)	DERUTY SURVIVOR. COUNTY OF EL DORADO, CALIFORNIA COUNTY TAX COLLECTOR'S STATEMENT I, KAREN E, COLEMAN, HERBEY STATE THAT, ACCORDING TO THE RECORDS OF THIS DIFFICE, THERE ARE NO LIENS AGAINST THIS SURDIVISION OR ANY PART THEREOF FOR UNAND STATE, COUNTY, MUNICIPAL OR LOCAL TAXES OR SPECIAL ASSESSMENTS CALLEDED ANY THE SECOND AND PRICE ASSESSMENTS CALLEDED ANY THE SECOND AND FILED PRICE TO THE REXT SUCCEEDING LIEN MANE. PROVIDED THAT THE FIRM AND IS ACCEPTED FOR RECORD AND FILED PRICE TO THE REXT SUCCEEDING LIEN DATE. DATE:				
COUNTY OF .E.I. DOCADO) SS ON	KAREN E. COLEMAN BY:				
SATISFACTORY EVIDENCE, TO BE THE PERSON WHOSE NAME IS SUBSCRIBED TO THE WITHIN INSTRUMENT AND ACCONDUCTORED TO ME THAT HE RECOURD THE SAME AND AND ACCOUNTEDED TO ME THAT HE RECOURD THE PERSON, OR THE ENTITY UPON BEHALF OF WHICH THE PERSON ACTED, DECOURDED THE INSTRUMENT THE PERSON, OR THE ENTITY UPON BEHALF OF WHICH THE PERSON ACTED, DECOURDED THE INSTRUMENT. I CERTIFY UNDER PERALTY OF PERJURY UNDER THE LAWS OF THE STATE OF CALIFORNIA THAT THE POPEGGING PARAGRAPH IS TRUE AND CORRECT. WITNESS MY HAND.	BOARD CLERK'S STATEMENT I, KIM DAWSON, HERBEY STATE THAT THE BOARD OF SUPERVISORS, BY ORDER ON AND APPROVED THIS FIRM, MAP OF THIS SUBDIVISION AND ACCEPTS ON BEHALF OF THOSE PUBLIC ENTITITES WHICH WILL PROVIDE SERVICES, SUBJECT TO THE PUBLICS CONSTRUCTION STANDARDS, THE RESEMBN'S SHOWN HERBON AND AS OFFERED FOR DEDICATION AND HERBER PIECET THE OFFESS OF DEDICATION TO THE COUNTY OF EL DORADO OF THE STREETS, OTHER PUBLIC WAYS AND DRAINAGE FACILITIES SHOWN HEREON.				
PRINCIPLE COUNTY OF BUSINESS <u>B1 Donado</u> COMMISSION NO: 22171658 COMMISSION EXPIRES. <u>Jan. 27, 2024</u>	KIM DAWSON CLERK OF THE BOARD OF SUPERVISORS COUNTY OF EL DORADO, CALIFORNIA				
CLIDVEYORIC CTATEMENT	BY:				
SURVEYOR'S STATEMENT THIS HAP WAS PREPARED BY ME OR UNDER HY DIRECTION. THE SURVEY IS TRUE AND COMPLETE AND IS THIS HAP WAS PREPARED BY ME OR UNDER HY DIRECTION. THE SURVEY IS TRUE AND COMPLETE AND IS AND LOCAL ORDINANCES AT THE REQUEST OF SHINGE SAME OF MINE BY THE SURVEY IS AND AND LOCAL ORDINANCES AT THIS FIRM. MAP SUBSTANTIALLY CONFORMS TO THE CONDITIONALLY APPROVED TENTATIVE MAY AND THAT THE MONUMENTS WILL BE OF THE CHARACTER AND WILL OCCUPY THE. ROSTITIONS INDICATED, AND WILL BE SET BY DECEMBER, 2022 AND THAT SAID MONUMENTS ARE SUPPLICIENT TO RIMBALT THE SURVEY TO BE RETANCED.	COUNTY RECORDER'S CERTIFICATE 1, JANELLE K. HORNE HERBEY CERTIFY THAT PLACERE TITLE COMPANY TITLE CERTIFICATE NO. WAS FILED WITH THIS OFFICE AND THAT THIS FINAL MAP WAS ACCEPTED FOR RECORD AND FILED IN BOOK. PAGE				
DATE: JULY 11, 2022 HO 944 Exp 12-1-902 REVINA, HEENIN P. S. 5014	JANELLE K. HORNE COUNTY RECORDER, CLERK COUNTY OF EL DORADO, CALIFORNIA 67:				
M# 08-1472 APPROVED FEBRUARY 3, 2009 EXISTING FEE PARCEL NUMBER: 327-320-001-000	DEPUTY				

TM-F22-0001 INDIAN CREEK RANCH UNIT 1 FINAL MAP EXHIBIT C - FINAL MAP FOR INDIAN CREEK RANCH UNIT 1





TM-F22-0001 INDIAN CREEK RANCH UNIT 1 EXHIBIT E - METER AWARD LETTER



This serves as an award for:	DS0822-1	.90	Date: August 3, 2022
SUBDIVISION	PARCEL:	SPLIT	OTHER
APPLICANT/S NAME AND CONT	ACT INFO	PROJECT NAM	ME, LOCATION & APN
Shingle Springs Band of Miwok In-	dians	Indian Creek R	anch – Phase 1
3108 Ponte Morino Dr Suite 210		APN: <u>327-320-</u>	-001
Cameron Park Ca 95682			
This METER AWARD LETTER is in Note: If the agent is making the applications of the second sec			
SUBDIVISION - Applicant l	nas met the follo	wing requirements	s:
1. District has approved the fina	al Facility Plan R	eport.	
2. Applicant submits verificatio	n of a valid Tent	ative Parcel Map	from the County/City.
 Applicant has satisfied all aprequirements. 	pplicable engine	ering, environmer	ntal, right-of-way, and bonding
Applicant has paid all applicable Segregation Fees if applicable		wastewater fees,	connection charges, and Bond
Applicant has satisfied all other		rements.	
PARCEL SPLIT - Applicant	has met the follo	wing requiremen	ts for a Parcel Split:
1. Applicant submits Facility In	nprovement Lette	≥ T.	
2. Applicant completes Water S	Service Application	on form.	
3. Applicant submits verification	n of a valid Tent	ative Parcel Map	from the County/City.
4. Applicable water/wastewater	connection fees	paid.	
5. Applicant pays Bond Segrega	ation Fees; if app	licable.	
6. Bond Requirements (e.g. Per	formance/Guara	ntee) have been m	et if applicable.
The District hereby grants this awa	ard for:		
WATER: 4 EDUs (Equivalent Dwel			
RECYCLED WATER: 0 EDUs (Equ	ivalent Dwelling	g Unit).	
WASTEWATER: 0 EDUs (Equivale	nt Dwelling Uni	t).	
Project No. / Work Order No: Service Purchase Project No.:	3313DEV 3781SP	919010	
Please Note: Building Permits will n not be installed until the final map h assigned and a release has been obtain notify the District upon final map.	as been approve ned from EID Ins	ed, new parcel nur pection. It is the p	mbers and addresses have been roperty owner's responsibility to
Applicant has read the above information			
PS C		Ma	les
Owner/Applicant Signature	D	velopment Service	ces

TM-F22-0001 - Exhibit F Conditions of Approval Conformance Verification Indian Creek Ranch Unit 1 Final Map

The following is the verification of conformance for the proposed Indian Creek Ranch Unit 1 Final Map with the approved Indian Creek Ranch Tentative Subdivision Map (TM08-1472) and applicable conditions of approval as approved by the Board of Supervisors on February 3, 2009.

Conditions of Approval

MITIGATION MEASURES

The following mitigation measures are required as a means to reduce potential significant environmental effects to a level of insignificance:

1. **MM AQ-1:** A Fugitive Dust Plan (FOP) Application with appropriate fees shall be submitted to and approved by the El Dorado County Air Pollution Control District (APCD) with appropriate fees and approved by the APCD prior to start of project construction.

Timing/Implementation: Prior to issuance of grading and building permits

Enforcement/Monitoring: El Dorado County Planning Services

Staff Verification: Condition satisfied. FDP (FOP) application and fees were submitted on 11/03/21 and approved on 11/04/21 thus warranting compliance with this condition.

- 2. **MM BIO-1:** If construction activities (for either road development or lot development) are scheduled to commence within the typical breeding season for a bird of prey or Migratory Bird Treaty Act (MBTA) bird (March 1through August 31), on-site pre-construction surveys for raptors and their nests shall be conducted by a qualified biologist. The biologist shall adhere to the following protocol:
 - The biologist shall survey for active nests in the construction footprint and in accessible areas within 250 feet of the construction footprint within 30 days prior to construction. If no active nest of a bird of prey or MBTA bird is found, then no further mitigation is necessary.
 - If an active nest of a bird of prey or MBTA bird is found, then the biologist shall flag a minimum 250-foot Environmentally Sensitive Area (ESA) around the nest if the nest is of a bird of prey, and a minimum 100-foot ESA around the nest if the nest is of an MBTA bird other than a bird of prey.

- No construction activity shall be allowed in the buffer until the biologist determines that the nest is no longer active, or unless monitoring determines that a smaller buffer will protect the active nest. The buffer may be reduced if the biologist monitors the construction activities and determines that no disturbance to the active nest is occurring. The size of suitable buffers depends upon the species of the bird, the location of the nest relative to the project, project activities during the time the nest is active, and other project specific conditions.
- If a nest becomes active after construction has started, then the bird is considered to be acclimated to construction activity, and no further mitigation is required.

<u>Timing/Implementation</u>: Prior to issuance of grading and building permits the applicant shall include this measure as a note on all building plans and grading plans.

<u>Enforcement/Monitoring</u>: El Dorado County Planning Services shall verify that the above measure has been incorporated on the plans prior to issuance of a grading permit. The Division shall coordinate with the applicant and/or biologist, assess the pertinent surveys/studies, and conduct on-site verification for conformance with this measure.

Staff Verification: Not applicable at this stage of the development process. Grading and building permits for the Indian Creek Ranch Unit 1 shall be reviewed and verified for consistency with this condition. Condition satisfied.

3. **MM LU-1:** All areas designated on the tentative map as an "Open Space Lot" shall be zoned as Open Space as part of the rezone application. Minor deviations from approved exhibits shall be allowed as needed to accommodate roads and grading adjustments that may occur during development of final improvement plans and the final map.

Plan Requirements/Timing: Prior to final approval, the applicant shall amend the project description to request that all areas designated on the recorded final map as Open Space Lots be rezoned to an Open Space zoning district.

Compliance: El Dorado County Planning Services shall incorporate the revised project description into all planning documents forwarded to the Planning Commission and Board of Supervisors. Prior to the issuance of any development permits (building or grading permits), the County shall amend zoning maps consistent with the tentative map submitted for recordation as the final map. Planning Services shall review submitted maps to ensure consistency with the intent of this condition of approval, which is that all areas designated as an open space lot be zoned as such. The applicant shall be responsible for coordinating with El Dorado County Planning Services to ensure zoning maps have been updated consistent with the proposed final map.

Staff Verification: Condition satisfied. On February 3, 2009, the Board of Supervisors adopted Rezone Ordinance No. 4809 (Attachment B, Exhibit E) authorizing open space zones as shown on the approved Tentative Map (Attachment B, Exhibit D). Open space zone boundaries has been reviewed for conformance with the approved tentative map, and County zoning map updates completed.

4. **MM NOI-1:** The applicant shall construct property line noise barriers measuring 6-7 feet high above the existing ground elevations for Lots 65, 66 and 71 consistent with the Bollard Acoustical Consultants, Inc. Environmental Noise Assessment prepared for the Indian Creek Ranch Single-Family Residential Development dated March 5, 2008. Alternatively, the applicant may provide El Dorado County Planning Services with updated acoustical analyses for these lots which provide for alternative methods of noise attenuation, including, but not limited to, siting of building envelopes on the final map outside areas of exposure in exceedance of General Plan Noise Element criteria (60 dB L_{dn} for residential uses).

Timing/Implementation: Prior to issuance of grading and building permits for individual lots 65, 66, and 71, El Dorado County Planning Services shall verify that building plans include noise barriers consistent with the requirements of the above-referenced noise study. Alternatively, updated analyses may be presented to Planning Services for review and approval that describe alternative methods of noise attenuation which shall be implemented as part of project development on identified lots.

Enforcement/Monitoring: El Dorado County Planning Services

Staff Verification: Lots 65, 66, and 71 are not included on the Indian Creek Ranch Unit 1 Final Map.

CONDITIONS OF APPROVAL

Planning Services

5. The project, as approved, consists of the following:

This rezone, planned development and tentative subdivision map are based upon and limited to compliance with the project description, the Planning Commission hearing exhibit marked Exhibits F-L & P (Rezone/Planned Development/Tentative Map) dated December 11, 2008, and conditions of approval set forth below. Any deviations from the project description, exhibits, or conditions must be reviewed and approved by the County for conformity with this approval. Deviations may require approved changes to the permit and/or further environmental review. Deviations without the above-described approval will constitute a violation of permit approval.

Project Description: The project includes a request for a zone change from Single-Family Three-Acre Residential (R3A) and Agriculture (A) to Estate Residential 5-acre planned development (RE-5-PD) and Single-Family Three-Acre Residential Planned Development (R3A-PD), a Phased Tentative Subdivision Map to create 75 residential lots ranging in size from 1.0 to 2.5 acres (with the exception of Lot 75 which comprises 5.02 acres and would be held to the development standards of the RE-5 zone district) and eleven lettered open space lots (to be combined and zoned open space) totaling 76.61 acres, and a Development Plan to allow clustering of lots and a reduction in the minimum parcel size of five acres in the RE-5 zone district and the minimum parcel size of three acres in the R3A zone district, to allow for a density bonus, to apply the development standards of the R1A zone district, and allow for a reduction in side yard setbacks to 10 feet, but maintain a total side yard setback of 30 feet per lot. Multiple or "phased" Final Maps are proposed to be filed pursuant to Government Code Section 66456.1. Access to the project would be provided by two road connections on Echo Lane. Emergency access would be provided by a road connection on Sundance Trail. The project proposes to use the Density Bonus provision for thirty (30) additional residential lots. Design waivers have been requested for modifications to DOT road standards. DOT supports the three requested design waivers.

The gross and net lot area shall comply with Table 1 below:

Lot No.	Gross	area	Net	Area	Lot No.	Gross Area	Net	Area
	(S.F.)		(S.F.)			(S.F.)	(S.F.)	
1	54,605		28,537		45	57,379	32,786	
2	43,862		24,820		46	55,169	33,967	
3	45,842		24,763		47	54,128	25,600	
4	46,398		27,724		48	69,593	34,684	
5	43,480		25,307		49	64,618	41,995	
6	45,328		26,343		50	54,577	29,774	
7	43,908		25,341		51	61,019	37,389	
8	45,328		23,239		52	52,224	29,165	
9	53,047		24,052		53	60,502	37,396	
10	45,988		22,802		54	55,787	30,150	
11	48,638		25,787		55	63,345	33,327	
12	50,025		30,792		56	77,685	31,695	
13	45,775		27,127		57	110,407	65,465	
14	49,829		30,158		58	65,020	35,657	
15	51,167		31,324		59	50,157	28,194	
16	52,229		31,233		60	48,101	28,432	
17	67,328		31,146		61	47,474	28,375	
18	60,685		31,206		62	46,963	28,282	
19	57,964		30,867		63	49,294	28,243	
20	46,155		27,505		64	46,089	27,472	
21	50,224		27,303		65	46,563	26,238	
22	47,079		24,376		66	84,817	50,756	

22	52.044	22.254	67	40.546	24.445	
23	53,944	22,254	67	48,546	24,445	
24	55,560	33,301	68	46,407	24,843	
25	49,146	27,295	69	46,893	24,765	
26	52,366	22,499	70	50,002	19,251	
27	46,464	27,648	71	52,072	24,562	
28	53,340	22,959	72	50,951	30,202	
29	59,068	26,087	73	46,656	22,188	
30	50,011	30,126	74	53,639	22,645	
31	52,915	29,918	75*	218,671	N/A	
32	72,182	41,911	Open Space "A"	32.69 ac.	31.47 ac.	
33	75,945	32,761	Open Space "B"	11.81 ac.	11.77 ac.	
34	49,384	29,790	Open Space "C"	8.99 ac.	8.77 ac.	
35	47,380	28,154	Open Space "D"	6.0 ac.	6.0 ac.	
36	48,646	28,062	Open Space "E"	4.89 ac.	4.71 ac.	
37	48,967	28,035	Open Space "F"	4.81 ac.	4.39 ac.	
38	47,980	28,183	Open Space "G"	0.37 ac.	0.14 ac.	
39	47,652	28,455	Open Space "H"	0.5 ac.	0.31 ac.	
40	56,210	28,353	Open Space "I"	5.01 ac.	5.01 ac.	
41	48,967	29,730	Open Space "J"	2.24 ac.	2.24 ac.	
42	60,210	38,955	Open Space "K"	1.28 ac.	1.03 ac.	
43	60,478	31,906	Remainder Parcel	7.13 ac.	7.13 ac.	
44	53,936	31,840	*Lot 75 is not to be developed with this map and shall be required to adhere to the development standards of the RE-5 Zone District.			

The oak removal as part of construction of the on-site access road and future residential development of the site shall comply with Table 3 below:

TABLE 3: Oak Canopy Removal Summary						
Total Oak Canopy to be	Canopy Removed for Road	Proposed Canopy Removed				
Removed (Acres)	Improvements (Acres)	for Residential				
		Development Envelopes				
		(Acres)				
11.93	5.78	6.15				

The grading, development, use, and maintenance of the property, the size, shape, arrangement, and location of structures, parking areas and landscape areas, and the protection and preservation of resources shall conform to the project description above and the hearing exhibits and conditions of approval below. The property and any portions thereof shall be sold, leased or financed in compliance with this project description and the approved hearing exhibits and conditions of approval hereto. All plans (such as Landscape and Tree Protection Plans) must be submitted for review and approval and shall be implemented as approved by the County.

Staff Verification: Condition satisfied. The Indian Creek Ranch Unit 1 Final Map consists of four (4) residential lots and three (3) lettered lots and conforms to the conditions of approval.

6. All site improvements shall conform to Exhibits F-L.

Staff Verification: Condition satisfied. All site improvements will be shown on the approved Improvement Plans.

7. The developer shall pay the mitigation in-lieu fee or provide a replacement plan for all oak canopy removed as part of road and infrastructure improvements (Total 5.78 acres). The mitigation fee shall be paid at a 1:1 ratio as required by the Oak Woodland Conservation Ordinance and shall be based on the fee established by the Board of Supervisors. The applicant shall provide to Planning Services proof of payment of the mitigation in-lieu fee or replacement plan, prepared by a licensed arborist, prior to issuance of a grading permit or removal of any oak trees.

Staff Verification: Condition satisfied. This fee was paid on 2/18/2009 with Ck. No. 1527 in the amount of \$27,166.00.

- 8. The Final Subdivision Map shall include the following notes:
 - a. Oak tree removal required for lot development shall adhere to allocated estimates contained in Exhibit L (Oak Tree Removal Allocation). Individual property owners shall pay the mitigation fee or provide a replacement plan. Lot owners/developers shall demonstrate, consistent with guidelines contained in the Oak Woodland Conservation Ordinance, that proposed removals are consistent with the estimated allocation. Replacement plans shall be prepared by a licensed arborist at a 1:1 ratio as required by the Oak Woodland Conservation Ordinance and shall be based on the fee established by the Board of Supervisors.
 - b. Any oak canopy removal beyond that allocated in Exhibit L (Oak Tree Removal Allocation) for any individual lot within the subdivision, or allocated to the road or infrastructure improvements, shall pay the applicable mitigation fee or provide a replacement plan. Replacement plans shall be prepared by a licensed arborist at a 2:1 ratio as required by the Oak Woodland Management Plan and shall be based on the fee established by the Board of Supervisors.

Staff Verification: Condition satisfied. This fee was paid on 2/18/2009 with Ck. No. 1527 in the amount of \$27,166.00.

9. All fees associated with the Tentative Subdivision Map shall be paid prior to filing the Final Subdivision Map.

Staff Verification: Condition satisfied. All applicable Tentative Subdivision Map fees have been paid.

10. Construction activities shall be limited to the hours of 7 a.m. to 7 p.m. during weekdays and 8 a.m. to 5 p.m. on weekends and on federally-recognized holidays. Exceptions are allowed if it can be shown that construction beyond these times is necessary to alleviate traffic congestion and safety hazards. Planning Services shall verify this requirement is placed on the Grading Plans prior to issuance of a grading permit.

Staff Verification: Condition satisfied. Note 12 under the section entitled Standard General Notes, Roadwork, Grading, and Drainage on Sheet 2 on the Improvement Plans warrants compliance with this condition. Additionally, grading permits for the Indian Creek Ranch Unit 1 shall be reviewed and verified for consistency with this condition.

11. Prior to issuance of a grading permit the applicant shall provide a written description, together with appropriate documentation, showing conformance of the project with each condition imposed as part of the project approval. The applicant shall also schedule an inspection by Planning Services if deemed necessary prior to issuance of a grading permit for verification of compliance with applicable conditions of approval.

Staff Verification: Not applicable at this stage of the development process. Grading permits for the Indian Creek Ranch Unit 1 shall be reviewed and verified for consistency with this condition.

12. In the event that previously unknown cultural resources are discovered during construction, operations shall stop in the immediate vicinity of the find and a qualified archaeologist shall be consulted to determine whether the resource requires further study. The qualified archeologist shall make recommendations on the measures to be implemented to protect the discovered resources, including but not limited to excavation of the finds and evaluation of the finds, in accordance with § 15064.5 of the CEQA Guidelines. Cultural resources could consist of, but are not limited to, stone, bone, wood, or shell artifacts or features, including hearths, structural remains, or historic dumpsites.

Staff Verification: Condition satisfied. This mitigation measure, which is incorporated as notes on the approved Improvement Plans, has been implemented with the construction of the subdivision improvements.

13. If human remains are encountered during earth-disturbing activities within the project area, all work in the adjacent area shall stop immediately and the El Dorado County Coroner's office shall be notified. If the remains are determined to be Native American in origin, both the Native American Heritage Commission (NAHC) and any identified descendants shall be notified by the coroner and recommendations for treatment solicited (CEQA Guidelines § 15064.5; Health and Safety Code § 7050.5; Public Resources Code §§ 5097.94 and 5097.98).

Staff Verification: Condition satisfied. Note 44 under the section entitled Standard General Notes, Roadwork, Grading, and Drainage on Sheet 2 on the Improvement Plans warrants compliance with this condition.

- 14. Prior to approval of the final map by the Board of Supervisors, the subdivider shall be required to form a County Service Area Zone of Benefit, or other entity to fund the maintenance of drainage facilities and improvement services. The funding mechanism for these services must be established prior to approval of the final map and shall include a provision for future increased funding requirements.
 - Staff Verification: Condition satisfied. The CC&Rs have been provisioned in such a manner as to provide the funding of the maintenance of drainage facilities and improvement services.
- 15. At time of final map filing, CC&R's shall be submitted and reviewed by Planning Services and the Department of Transportation.
 - Staff Verification: Condition satisfied. The CC&R's were provided to Planning Services for compliance with this condition.
- 16. At the time of map filing, all open space lots shall be dedicated to a Homeowner's Association or similar entity as open space with an appropriate maintenance program.
 - Staff Verification: Condition satisfied. The CC&Rs have been provisioned in such a manner as to accept the dedication of the open space lots and provide an appropriate maintenance program.
- 17. This Tentative Subdivision Map shall expire on February 3, 2021 unless the final one-year discretionary time extension has been requested.
 - Staff Verification: Condition satisfied. A Large Lot Final Map, TM-F20-0006, was approved May 21, 2021 extending the map expiration to May 21, 2024.
- 18. The final map shall show all drainage easements consistent with the County of El Dorado Drainage Manual, the project final drainage plan, and the project improvement plans.
 - Staff Verification: Condition satisfied. All applicable drainage easements are shown on the Final Map and Improvement Plans.
- 19. The location of fire hydrants and systems for fire flows are to meet the requirements of the Diamond Springs El Dorado Fire Protection District. The location of hydrants shall be shown on the improvement plans which shall be subject to the approval of the fire protection district. If fire flows cannot be met, all habitable structures shall be sprinklered in accordance with Fire District requirements. This condition shall be included in the CC&Rs for the project.
 - Staff Verification: Condition satisfied. The Fire Department approval of the Improvement Plans warrants compliance with this condition.

- 20. A meter award letter or similar document shall be provided by the water purveyor prior to filing the final map.
 - Staff Verification: Condition satisfied. A Meter Award Letter was issued August 9, 2022 for Indian Creek Ranch Unit 1 Final Map (4 EDUs) by El Dorado Irrigation District, acknowledged by Owner, and provided to Planning Services.
- 21. The subdivision is subject to parkland dedication in-lieu fees based on values supplied by the Assessor's Office and calculated in accordance with Section 16.12.090 of the County Code. The fees shall be paid at the time of filing the final map.
 - Staff Verification: Condition satisfied. Reference the Land Appraisal Report dated 11/16/2021 and email exchange between Owner and Planning Services (Mel Pabalinas). The \$1,960.00 check was delivered to EDC Parks and Recreation Department via USPS.
- 22. The subdivider shall be subject to a \$150.00 appraisal fee payable to the El Dorado County Assessor for the determination of parkland dedication in-lieu fees.
 - Staff Verification: Condition satisfied. Check sent to Planning Services (Mel Pabalinas) on 10/01/21 who then forwarded a formal request for appraisal to the Assessor's Office.
- 23. Where the subdivider is required to make improvements on land which neither the subdivider nor the County has sufficient title or interest to make such improvements, prior to filing of any final map or parcel map, the subdivider shall submit to the Planning Director for approval:
 - a. A legal description prepared by a civil engineer or land surveyor of the land necessary to be acquired to complete the off-site improvements.
 - b. Improvement plans prepared by a civil engineer of the required off-site improvements.
 - c. An appraisal prepared by a professional appraiser of the cost of land necessary to complete the off-site improvements.

Prior to the filing of the final map, the subdivider shall enter into an agreement pursuant to Government Code Section 66462.5 to complete the required off-site improvements including the full costs of acquiring any real property interests necessary to complete the required improvements.

In addition to the agreement, the subdivider shall provide a cash deposit, letter of credit, or other acceptable surety in an amount sufficient to pay such costs including legal costs subject to the approval of County Counsel.

Staff Verification: Condition satisfied. No off-site right-of-way is required for this project.

24. The developer shall pay all applicable school fees prior to the issuance of any building permits for individual lots.

Staff Verification: Condition satisfied. Issuance of a building permit warrants compliance with this condition.

Diamond Springs - El Dorado Fire Protection District

25. Minimum fire flow required is 1,500 gpm @ 20 psi for 2 hours for residential units larger than 3,600 square feet. If the square footage is below 3,600 square feet, the minimum fire flow will be 1,000 gpm @ 20 psi for 2 hours.

Staff Verification: Condition satisfied. Fire Department approval of the Improvement Plans warrants compliance with this condition.

26. The applicant shall provide documentation from EID and the Fire District to show that the system will meet required fire flow for this project.

Staff Verification: Condition satisfied. EID and Fire Department approval of the Improvement Plans warrants compliance with this condition.

27. Hydrant locations shall be approved by the Fire District on the Civil Drawings.

Staff Verification: Condition satisfied. Fire Department approval of the Improvement Plans warrants compliance with this condition.

28. All driveways shall provide a minimum 12 foot traffic lane, with unobstructed horizontal clearance of 14 feet and unobstructed vertical clearance of 15 feet along its entire length, and be capable of supporting a minimum 40,000 pound load.

Staff Verification: Condition satisfied. Fire Department approval of the Improvement Plans warrants compliance with this condition.

29. Driveway grades exceeding 16 percent shall be of an all weather surface (pavement or asphalt).

Staff Verification: Condition satisfied. Fire Department approval of the Improvement Plans warrants compliance with this condition.

30. Driveways grades exceeding 20 percent shall be approved by the Diamond Springs-El Dorado Fire District. Approval may include a deed restriction for a NFPA 13D residential sprinkler system with 3,000 gallons of dedicated onsite water storage for each parcel for fire protection.

Staff Verification: Condition satisfied. Fire Department approval of the Improvement Plans warrants compliance with this condition.

- 31. Driveways exceeding 150 feet in length, but less than 800 feet in length, shall provide a turnout near the midpoint of the driveway. Where the driveway exceeds 800 feet, turnouts shall be provided no more than 400 feet apart.
 - Staff Verification: Condition satisfied. Fire Department approval of the Improvement Plans warrants compliance with this condition.
- 32. All roadways will be all weather surfaces, to El Dorado County Standards. If there will be parking on one side of the road, the road shall be 30 feet minimum width. Parking on both sides of the road will require 40 feet minimum road width; appropriate, associated signage and road markings shall apply and be provided.
 - Staff Verification: Condition satisfied. Fire Department approval of the Improvement Plans warrants compliance with this condition.
- 33. A turnaround shall be provided to all building sites with driveways over 300 feet in length. Turnarounds shall be within 50 feet of the building with a minimum turning radius of 40 feet from the center line of the road. Applicant may use a hammerhead "T," a modified "T" or a modified "Y" in lieu of a circular type turnaround, per El Dorado County DOT Standards 101C.
 - Staff Verification: Condition satisfied. Fire Department approval of the Improvement Plans warrants compliance with this condition.
- 34. Entry Gates: The two main entries on Echo Lane and the secondary access road from Road "A" and Sundance Trail will be gated in accordance with the following:

Echo Lane Access: The two entries on Echo Lane will have divided access, with separate gates for ingress and egress to the development. The gates will be constructed of decorative wrought iron or similar material, and will open to provide unobstructed ingress or egress. Each entry or exit lane will have a minimum unobstructed width of fifteen (15) feet. The gates will be equipped with a telephone entry system to allow visitors to obtain access.

Sundance Trail Emergency Access: The secondary access between Road "A" and Sundance Trail will be an undivided access road, with a single gate for both travel lanes. This road will be used for emergency access only. The access road will have a minimum unobstructed width of twenty (20) feet. The gate will be constructed of decorative wrought iron or similar material, and will open to provide unobstructed access for emergency vehicles and the evacuation of civilians.

Emergency Access: To permit unobstructed access for emergency vehicles and provide for evacuation of residents within the development and in surrounding neighborhoods, an emergency access system shall be developed in consultation with the Diamond Springs-El Dorado Fire Protection District. The system, which shall be reviewed and approved

by the Fire District prior to issuance of a building permit for the 25th lot, will provide for all automatic gates to be equipped with one or more of the following emergency access devices:

- 1. A "Knox" emergency access device consisting of a key activated switch acceptable to the Fire District.
- 2. A 3M Opticom Control device and a linear receiver device to allow remote activation by emergency vehicles.
- 3. Designed to automatically open and remain in a fully opened position during a power failure.
- 4. A mechanical release.
- 5. A telephone entry access system that will permit the Fire District or other emergency dispatch center to open the gate from a remote location.

A loop system will be located on the inside portion of the access roadway or lane at the intersection of Road "A"/Echo Lane and Road "B"/Echo Lane to permit vehicular traffic within the gated area to open the gate and exit. The loop system will keep the gate open as long as vehicular traffic is passing through.

All gates and access roads will be maintained by the Homeowners Association or other entity formed for this purpose.

Staff Verification: Condition satisfied. Fire Department approval of the Improvement Plans warrants compliance with this condition.

35. All roadways and driveways shall adhere to El Dorado County Department of Transportation (DOT) requirements.

Staff Verification: Condition satisfied. DOT approval of the Improvement Plans warrants compliance with this condition.

- 36. A Fire Safe Plan shall be designed for this subdivision by a Registered Professional Forester or a Fire District approved Fire Safe Planner, per California Department of Forestry State Responsibility Area (SRA) Fire Safe Regulations. The purpose is to reduce the intensity of a wildfire by reducing the volume and density of flammable vegetation, the strategic setting of fuel modification and greenbelt shall provide:
 - a. Increased safety for emergency fire equipment, personnel and the evacuation of civilians.
 - b. A point of attack or defense from a wildfire.
 - c. CAL FIRE requires a Wildland Fire Safe Plan be developed by a qualified consultant to address mitigations that need to be developed to ensure that the safety of the public and firefighters who may be called upon to respond to wildland fires and other emergencies within the project area.

Staff Verification: Condition satisfied. Wild Fire Safe Plan dated July 12, 2020 warrants compliance with this condition.

- 37. Disposal, including chipping, burying, burning or removal to a landfill site approved by the local jurisdiction, of flammable vegetation and fuels caused by site development and construction, road and driveway construction, and fuel modification shall be completed prior to completion of road construction or final inspection of a building permit.
 - Staff Verification: Condition satisfied. To be verified during building permit review.
- 38. Subdivision and other developments, which propose greenbelt as a part of the development plan, shall locate said greenbelt strategically, as a separation between wildland fuels and structures. The locations shall be approved by the inspection.
 - Staff Verification: Condition satisfied. Wild Fire Safe Plan dated July 12, 2020.
- 39. Approval of subject project is conditioned on meeting the public safety and fire protection requirements of the County of El Dorado General Plan, which shall include provision of a financing mechanism for said services. The financing mechanism shall include inclusion within, or annexation into, a Community Facilities District (CFD) established under the Mello-Roos Community Facilities Act of 1982 (Government Code § 53311 et seq.), established by the Diamond Springs / El Dorado Fire Protection District (District) for the provision of public services permitted under Government Code § 53313, including fire suppression services, emergency medical services, fire prevention activities and other services (collectively Public Services), for which proceedings are under consideration, and as such, shall be subject to the special tax approved with the formation of such CFD with the Tract's inclusion or annexation into the CFD.
 - Staff Verification: Condition satisfied. The Project was annexed into the CFD on 12/09/2020.
- 40. All parcels one acre and larger shall provide a minimum 30-foot setback for buildings and accessory buildings from all property lines and/or the center of the road (Article 5. Fuel Modification Standards, Section 1276.01(a) of the Fire Safe Regulations).
 - Staff Verification: Condition satisfied. DOT approval of the Improvement Plans warrants compliance with this condition.

Cal Fire

- 41. Total roadway width in the project area should meet DOT standards.
 - Staff Verification: Condition satisfied. DOT approval of the Improvement Plans warrants compliance with this condition.
- 42. Roads shall be constructed with an approved driving surface capable of supporting the imposed load of fire apparatus weighing at least 75,000 pounds (2007 California Fire Code, Appendix D).

Staff Verification: Condition satisfied. DOT and Fire Department's approval of the Improvement Plans warrants compliance with this condition.

43. Secondary Access: The Design Improvements Standards Manual (DISM) Section 3.A.9 requires at least two connections with an existing, improved public street, or with a future street connection approved by the Planning Commission or the Board. Both the primary and secondary accesses must be to through roads (i.e., they cannot both tie into the same dead end road) and they must meet County standards.

Staff Verification: Condition satisfied. No gates or secondary accesses are required for the four (4) residential lots and three (3) lettered lots proposed for Unit 1; however, will be required for the next future phase of development.

44. The two points of acceptable access and egress in this case would be off of Sundance Trail and Echo Lane.

Staff Verification: Condition satisfied. A secondary access is not required for the four (4) residential lots and three (3) lettered lots proposed for Unit 1; however, will be required for the next future phase of development.

El Dorado County Department of Transportation

PROJECT SPECIFIC CONDITIONS:

45. **Road Design Standards:** The applicant shall construct all roads in conformance with the Design and Improvements Standard Manual (DISM), as shown in Table 1. The improvements shall be completed to the satisfaction of the Department of Transportation (DOT) or the applicant shall obtain an approved improvement agreement with security, prior to the filing of the final map: (the requirements outlined in Table 1 are minimums)

Table 1					
ROAD	DESIGN	ROAD	RIGHT	DESIGN	EXCEPTIONS/
NAME	STANDARD	WIDTH* /	OF	SPEED	NOTES
	PLAN	SHOULDER	WAY**		
		WIDTH			
Road A	Modified Std	24 ft - 20 ft at	50ft	25 mph	No curb, gutter, or
	Plan 101B	dam crossing			sidewalk, road
	(3"AC over	/2)			width is measured
	8"AB Min.)				EP to EP.
					Modified width
					due to existing
					constraints. No
					parking permitted.
Road B, C,	Modified Std	24ft/2	40ft	25 mph	No curb, gutter, or
D, E, F, G	Plan 101B				sidewalk, road

	(3"AC over 8"AB Min.)				width is measured EP to EP. No parking permitted.
Echo Lane Offsite (onsite)	Modified Std Plan 101B (3"AC over 8"AB Min.)	28ft	60ft	25 mph	No curb, gutter, or sidewalk, road width is measured EP to EP. Improvements shall be from Road "A" to El Dorado Road

^{*} Road widths are measured from curb face to curb face or edge of pavement to edge of pavement if no curb (traveled way). Curb face for rolled curb and gutter is 6" from the back of the curb.

Staff Verification: Condition satisfied. DOT approval of the Improvement Plans warrants compliance with this condition.

46. **Road & Public Utility Easements:** The applicant shall provide a 50-foot wide non-exclusive road and public utility easement for the on-site access roadways Road A, Road B, Road C, Road D, Road E, Road F, and Road G prior to the filing of the final map. Slope easements shall be included as necessary.

Staff Verification: Condition satisfied. All applicable easements are shown on the Final Map thus warranting compliance with this condition.

47. **Encroachment Permit:** The applicant shall obtain an encroachment permit from DOT and shall construct the roadway encroachment(s) from the Road A onto Sundance Trail and Echo Lane to the provisions of County Design Std **103D**, or as required by the approved traffic study. The improvements shall be completed to the satisfaction of the Department of Transportation or the applicant shall obtain an approved improvement agreement with security, prior to the filing of the final map.

Staff Verification: Condition satisfied. Executed SIA and related bonds warrants compliance with this condition.

- 48. **Dead End Roads:** Pursuant to Article 2, Section 1273.09 of the SRA Fire Safe Regulations, the maximum length of a dead-end road, including all dead-end roads accessed from the dead-end road, shall not exceed the following cumulative lengths, regardless of the numbers of parcels served:
 - parcels zoned for less than one acre-----800 feet
 - parcels zoned for 1 acre to 4.99 acres-----1,320 feet
 - parcels zoned for 5 acres to 19.99 acres -----2,640 feet
 - parcels zoned for 20 acres or larger -----5,280 feet

^{**} Non-exclusive road and public utility easements included

All lengths shall be measured from the edge of the roadway surface at the intersection beginning the road to the end of the road at its farthest point. Where a dead-end road crosses areas of differing zoned parcel sizes, requiring different length limits, the shortest allowable length shall apply. The lengths of all dead-end roads shall be graphically depicted and identified on the site and improvements plans prior to the filing of the map.

Staff Verification: Condition satisfied. DOT and Fire Department approval of Improvement Plans warrants compliance with this condition.

49. **Turnaround:** The applicant shall provide a turn around at the end of the roadways to the provisions of County Standard Plan 114 or approved equivalent. The improvements shall be completed to the satisfaction of the Department of Transportation or the applicant shall obtain an approved improvement agreement with security, prior to the filing of the final map.

Staff Verification: Condition satisfied. Executed SIA with their related bonds warrants compliance with this condition.

50. **Tangents:** Pursuant to DISM Sec 3.B.6, a minimum 100-ft tangent shall be introduced between reversed curves. The County Engineer may approve a tangent of less than 100-ft on local roads provided the adjacent curves have a minimum radius of 200-ft or an acceptable alternative approved by the County Engineer. The tangent and radius lengths shall be graphically depicted on the site plans or included in a Line & Curve Table on the site plans prior to filing of the final map.

Staff Verification: Condition satisfied. Executed SIA with their related bonds warrants compliance with this condition.

51. **Minimum Radius:** Pursuant to Section 3.B.7. of the DISM, the minimum centerline curve radius length of subdivision streets shall be 100 feet for local streets and 300 feet for minor collecting streets. The improvements shall be substantially completed, to the approval of the Department of Transportation or the applicant shall obtain an approved improvement agreement with security, prior to the filing of the final map.

Staff Verification: Condition satisfied. Executed SIA with their related bonds warrants compliance with this condition.

52. **Cut Slopes:** Per the El Dorado County Grading Design Manual Sec B.6, the top of cut slopes shall not be made nearer a permit area boundary line than one fifth the vertical height of cut with a minimum of two (2) feet and a maximum of ten (10) feet. The improvements shall be substantially completed, to the approval of the Department of Transportation or the applicant shall obtain an approved improvement agreement with security, prior to the filing of the final map.

Staff Verification: Condition satisfied. Executed SIA with their related bonds warrants compliance with this condition.

53. **Fill Slopes:** Per the El Dorado County Grading Design Manual Sec B.6, the toe of the fill slope shall not be made nearer to the permit area boundary line than one half the height of the slope with a minimum of two (2) feet and a maximum of twenty (20) feet. Where a fill slope is to be located near the permit area boundary and the adjacent off-site property is developed, special precautions shall be incorporated in the work as the building official deems necessary to protect the adjoining property from damage as a result of such grading. The improvements shall be substantially completed, to the approval of the Department of Transportation or the applicant shall obtain an approved improvement agreement with security, prior to the filing of the final map.

Staff Verification: Condition satisfied. Executed SIA with their related bonds warrants compliance with this condition.

54. **Off-site Easements:** Applicant shall provide all necessary recorded easements for the drainage, slope and road improvements crossing the property line prior to approval of the improvement plans.

Staff Verification: Condition satisfied. No off-site easements required for this phase. DOT approval of the Improvement Plans warrants compliance with this condition.

55. **Off-site Access Easements:** The applicant shall provide proof of access to the project site from a State or County maintained road. Said proof shall be provided by and through a "Parcel Map Guarantee" which shall be submitted to the County Surveyor's Office with the first map check for the map.

Staff Verification: Condition satisfied. An Irrevocable Offer of Dedication (I.O.D.) was approved with the Large Lot Final Map and is shown on K-49 Sheet 8 and recorded as Document # 2021-0012881. Compliance with this condition will be required as part of future small lot Final Maps.

56. **Driveway Cuts:** Subdivision improvements shall include rough grading of driveways for all lots with street cuts or fills along the frontage of six feet or more difference in elevation, or as found necessary for reasonable access by the County Engineer. Construction of said driveways shall conform to the Design and Improvements Standards Manual and the Encroachment Ordinance. Attention should be given to the minimum required sight distance at all driveway encroachments. As an alternative, a Notice of Restriction shall be filed against all downhill lots with fill in excess of 6 feet which allows structural driveway access only.

Staff Verification: Condition satisfied. DOT approval of the Improvement Plans warrants compliance with this condition.

DOT STANDARD CONDITIONS

57. **Easements:** All applicable existing and proposed easements shall be shown on the project plans.

Staff Verification: Condition satisfied. DOT approval of the Improvement Plans warrants compliance with this condition.

58. **Signage:** The applicant shall install all necessary signage such as stop signs, street name signs, and/or "not a county maintained road" road sign as required by the Department of Transportation prior to the filing of the map. The signing and striping shall be designed and constructed per the latest version of the Manual Uniform Traffic Control Devices (MUTCD) and the California Supplement.

Staff Verification: Condition satisfied. DOT approval of the Improvement Plans warrants compliance with this condition.

59. **Maintenance Entity:** The proposed project must form an entity for the maintenance of any shared or common: private roads, parking facilities, landscaping, signs and drainage facilities. If there is an existing entity, the property owner shall modify the document if the current document does not sufficiently address maintenance of the roads, parking facilities, landscaping, signs, and drainage facilities of the current project. DOT shall review the document forming the entity to ensure the provisions are adequate prior to filing of the final map.

Staff Verification: Condition satisfied. The CC&Rs have been provisioned in such a manner to provide maintenance for any shared or common facilities.

60. **Common Fence/Wall Maintenance:** The responsibility for, and access rights for, maintenance of any fences and walls constructed on property lines shall be included in the Covenants Codes and Restrictions (CC&Rs).

Staff Verification: Condition satisfied. The CC&Rs have been provisioned in such a manner to provide maintenance for any fences and walls construction on property lines.

61. **Water Quality Stamp:** All new or reconstructed drainage inlets shall have a storm water quality message stamped into the concrete, conforming to the Storm Water Quality Design Manual for the Sacramento and South Placer Regions, Chapter 4, Fact Sheet SD-1. All stamps shall be approved by the El Dorado County inspector prior to being used.

Staff Verification: Condition satisfied. DOT approval of the Improvement Plans warrants compliance with this condition.

62. **DISM Consistency:** The developer shall obtain approval of project improvement plans and cost estimates consistent with the Subdivision Design and Improvement Standards Manual from the County Department of Transportation, and pay all applicable fees prior to filing of the final map.

Staff Verification: Condition satisfied. DOT approval of the Improvement Plans warrants compliance with this condition.

63. **Road Improvement Agreement & Security:** The developer shall enter into a Road Improvement Agreement (RIA) with the Department of Transportation for all roadway, frontage, and intersection improvements. The developer shall complete the improvements to the satisfaction of DOT or provide security to guarantee performance of the RIA as set forth within the County of El Dorado Subdivision Division Ordinance, prior to filing of the final map.

Staff Verification: Condition satisfied. Executed SIA warrants compliance with this condition.

64. **Import/Export Grading Permit:** Any import, or export to be deposited or borrowed within El Dorado County, shall require an additional grading permit for that offsite grading.

Staff Verification: Condition satisfied. Grading and building permits for the Indian Creek Ranch Unit 1 shall be reviewed and verified for consistency with this condition.

65. **Grading Permit / Plan:** The applicant shall submit a improvement/grading plan for onsite and offsite improvements prepared by a professional civil engineer to the Department of Transportation for review and approval. The plan shall be in conformance with the County of El Dorado "Design and Improvement Standards Manual", the "Grading, Erosion and Sediment Control Ordinance", the "Drainage Manual", the "Off-Street Parking and Loading Ordinance", and the State of California Handicapped Accessibility Standards. All applicable plan check and inspection fees shall be paid at the time of submittal of improvement plans. The improvements and grading shall be completed to the satisfaction of the DOT or the applicant shall obtain an approved improvement agreement with security, prior to the filing of the final map.

Staff Verification: Condition satisfied. Executed SIA warrants compliance with this condition.

66. **Grading Plan Review:** Grading and improvement plans shall be prepared and submitted to the El Dorado County Resource Conservation District (RCD) and the Department of Transportation. The RCD shall review and make appropriate recommendations to the County. Upon receipt of the review report by the RCD, the Department of Transportation shall consider imposition of appropriate conditions for reducing or mitigating erosion and sedimentation from the project. Grading plans shall incorporate appropriate erosion control measures as provided in the El Dorado County Grading Ordinance and El Dorado County Storm Water Management Plan. Appropriate runoff controls such as berms, storm gates, detention basins, overflow collection areas, filtration systems, and sediment traps shall be implemented to control siltation, and the potential discharge of pollutants into drainages.

Staff Verification: Condition satisfied. Grading and building permits for the Indian Creek Ranch Unit 1 shall be reviewed and verified for consistency with this condition. Further, RCD letter dated August 24, 2020 indicates compliance with this condition.

67. **RCD Coordination:** The timing of construction and method of revegetation shall be coordinated with the El Dorado County Resource Conservation District (RCD). If grading activities are not completed by September, the developer shall implement a temporary grading and erosion control plan. Such temporary plans shall be submitted to the RCD for review and recommendation to the Department of Transportation. The Department of Transportation shall approve or conditionally approve such plans and cause the developer to implement said plan on or before October 15.

Staff Verification: Condition satisfied. Grading and building permits for the Indian Creek Ranch Unit 1 shall be reviewed and verified for consistency with this condition.

68. **Soils Report:** At the time of the submittal of the grading or improvement plans, the applicant shall submit a soils and geologic hazards report (meeting the requirements for such reports provided in the El Dorado County Grading Ordinance) to, and receive approval from the El Dorado County Department of Transportation. Grading design plans shall incorporate the findings of detailed geologic and geotechnical investigations and address, at a minimum, grading practices, compaction, slope stability of existing and proposed cuts and fills, erosion potential, ground water, pavement section based on TI and R values, and recommended design criteria for any retaining walls.

Staff Verification: Condition satisfied. DOT approval of the Improvement Plans warrants compliance with this condition.

69. **Drainage Study / SWMP Compliance:** The applicant shall provide a drainage report at time of improvement plans or grading permit application, consistent with the Drainage Manual and the Storm Water Management Plan, which addresses storm water runoff increase, impacts to downstream facilities and properties, and identification of appropriate storm water quality management practices to the satisfaction of the Department of Transportation.

The Drainage Study must demonstrate the subject property has adequate existing and proposed storm drainage facilities. At a minimum, the drainage study, plans, and calculations shall include the following:

- The site can be adequately drained;
- The development of the site will not cause problems to nearby properties, particularly downstream sites;
- The on-site drainage will be controlled in such a manner as to not increase the downstream peak flow more than the pre-development 10-year storm event or cause a hazard or public nuisance. Detention shall be required if said condition is not met or demonstrate that there are no downstream impacts.
- The ultimate drainage outfall of the project.

Pursuant to Section 1.8.3 of the Drainage Manual, the report shall be prepared by a Civil Engineer who is registered in the State of California. The improvements shall be completed to the approval of the Department of Transportation, prior to the filing of the

final map or the applicant shall obtain an approved improvement agreement with security.

Staff Verification: Condition satisfied. DOT approval of the Improvement Plans warrants compliance with this condition.

70. **Drainage (Cross-Lot):** Cross lot drainage shall be avoided. When concentrated cross lot drainage does occur or when the natural sheet flow drainage is increased by the project, it shall be contained within dedicated drainage easements, and included in the County Service Area Zone of Benefit (ZOB), Home Owners Association, or other entity acceptable to the County. Any variations shall be approved by the County Engineer. This drainage shall be conveyed via closed conduit or v-ditch, to either a natural drainage course of adequate size or an appropriately sized storm drain system within the public roadway. The site plans shall show drainage easements for all on-site drainage facilities. Drainage easements shall be provided where deemed necessary prior to the filing of the final map.

Staff Verification: Condition satisfied. DOT approval of the Improvement Plans warrants compliance with this condition.

71. **Drainage Easements:** Pursuant to Section 4.D of the DISM, the site plans shall show drainage easements for all on-site drainage courses and facilities and shall be included on all improvement plans and the final map.

Staff Verification: Condition satisfied. DOT approval of the Improvement Plans warrants compliance with this condition.

72. **NPDES Permit:** At the time that an application is submitted for improvement plans or a grading permit, and if the proposed project disturbs more than one acre of land area (43,560 square feet), the applicant shall file a "Notice of Intent" (NOI) to comply with the Statewide General NPDES Permit for storm water discharges associated with construction activity with the State Water Resources Control Board (SWRCB). This condition is mandated by the Federal Clean Water Act and the California Water Code. A filing form, a filing fee, a location map, and a Storm Water Pollution Prevention Plan (SWPPP) are required for this filing. A copy of the Application shall be submitted to the County, prior to building permit issuance, and by state law must be done prior to commencing construction.

Staff Verification: Condition satisfied. The attached NOI dated 10/06/21 warrants compliance with this condition.

73. **Off-site Improvements (Security):** Prior to the filing of a final map, the applicant shall complete or enter into an agreement pursuant to Government Code Section 66462.5 to complete the required offsite improvements, including the full costs of acquiring any real property interests necessary to complete the required improvements. In addition to the agreement, the applicant shall provide a cash deposit, letter of credit, or other acceptable

surety in the amount sufficient to pay such costs, including legal costs, subject to the approval of County Counsel.

Staff Verification: Condition satisfied. Executed SIA with their related bonds warrants compliance with this condition.

- 74. **Off-site Improvements (Acquisition):** As specified in the Conditions of Approval, the applicant is required to perform off-site improvements. If it is determined that the applicant does not have or cannot secure sufficient title or interest of such lands where said off-site improvements are required, the County may, at the applicant's expense and within 120 days of filing the final map, acquire by negotiation or commence proceedings to acquire an interest in the land which will permit the improvements to be made, including proceedings for immediate possession of the property. In such cases, prior to filing of any final map, the applicant shall submit the following to the Department of Transportation Right of Way Unit, and enter into an agreement pursuant to Government Code Section 66462.5 and provide acceptable security to complete the offsite improvements, including costs of acquiring real property interest to complete the required improvements, construction surveying, construction management and a 20 percent contingency:
 - a. A legal description and plat, of the land necessary to be acquired to complete the offsite improvements, prepared by a civil engineer or land surveyor.
 - b. Approved improvement plans and specifications of the required off-site improvements, prepared by a civil engineer.
 - c. An appraisal prepared by a certified appraiser of the cost of land necessary to complete the off-site improvements.

In addition to the agreement the applicant shall provide a cash deposit, letter of credit, or other acceptable surety in an amount sufficient to pay such costs including legal costs subject to the approval of County Counsel.

Staff Verification: This condition does not apply to Unit 1. Domestic water line within Echo Lane is approved by EID as shown on approved Improvement Plans. All necessary easements have been obtained and recorded for Unit 1.

75. **Electronic Documentation:** Upon completion of the improvements required, and prior to acceptance of the improvements by the County, the developer will provide a CD to DOT with the drainage report, structural wall calculations, and geotechnical reports in PDF format and the record drawings in TIF format.

Staff Verification: Condition satisfied. DOT approval of the Improvement Plans warrants compliance with this condition.

76. **TIM Fees:** The applicant shall pay the traffic impact mitigation fees in effect at the time a building permit is deemed complete.

Staff Verification: Condition satisfied. Issuance of a building permit warrants compliance with this condition.

El Dorado County Surveyor's Office

77. All survey monuments must be set prior to the presentation of the final map to the Board of Supervisors for approval, or the developer shall have surety of work to be done by bond or cash deposit. Verification of set survey monuments, or amount of bond or deposit to be coordinated with the County Surveyors Office.

Staff Verification: Condition Satisfied. A monument bond estimate letter has been approved by the County Surveyor's office. A bond or cash deposit will be forthcoming prior to recordation of the map.

78. The roads serving the development shall be named by filing a completed Road Name Petition with the County Surveyors Office prior to filing the Final Map.

Staff Verification: Condition satisfied. Approved Road Name Petition warrants compliance with this condition.

El Dorado County Environmental Management

Air Quality Management

79. The applicant shall adhere to all District rules and conditions during project construction, as specified by the District in their letter dated September 2, 2008 prior to issuance of any permits associated with this project.

Staff Verification: Condition satisfied. Issuance of any permits shall warrant compliance with this condition.

Hazardous Materials

80. If any commercial, industrial, agricultural, mining or any other hazardous materials handling activities have taken place on the property in the past, the applicant must conduct a Phase I Environmental Site Assessment (ESA). The Phase I must be conducted in accordance with ASTM standard E 1527-00. All information developed in the Phase I process must be submitted to the Hazardous Materials Division (HMD) for review. If upon review of the Phase I information, HMD determines the property is a potentially impacted site, the applicant must apply for a permit, submit a workplan and conduct a Phase II ESA and any required site remediation activities prior to developing property.

Staff Verification: Environmental Management confirms compliance with this during review of grading permit submittal through Building Services. This condition does not apply to this Unit 1 Final Map.