April 6, 2023, Meeting Agenda Item 23-0611/2 Public Comment/Request

19 Pages

steed@pacbell.net <steed@pacbell.net>

Tue 4/4/2023 1:17 PM

To: Jon X. Vegna <JVegna@edcgov.us>;Kris X. Payne <KPayne@edcgov.us>;Lexi Boeger <Lexi.Boeger@edcgov.us>;Andy Nevis <Andy.Nevis@edcgov.us>;Daniel Harkin <Daniel.Harkin@edcgov.us>;Planning Department <planning@edcgov.us> Cc: BOS-District II <bostwo@edcgov.us>

1 attachments (886 KB) 20230404 Planning Commission.pdf;

You don't often get email from steed@pacbell.net. Learn why this is important

Commissioners,

The attached letter requests that you TABLE item 23-0611/2 pending FULL review of related development.

George Steed 3027 Las Palmas Dr El Dorado Hills CA 95762

George Steed 3027 Las Palmas Dr El Dorado Hills, CA 95472

April 4, 2023

El Dorado County Planning Commission 2850 Fairlane Court Placerville CA 95667

Subject: April 6, 2023, Agenda Item 23-0611

Jon Vegna Kris Payne Lexi Boeger Andrew Nevis

Daniel Harkin

Agenda Item 23-0611 2) Approve the Finding of Consistency of one additional project, Latrobe Road Widening - Investment Boulevard to Golden Foothill Parkway South/Clubview Drive, CIP 36105055, to be included in the Annual Capital Improvement Program (CIP).

I request the Commissioners TABLE this item until such time as the Commission can review and assess the FULL scope of scale of the transportation impact presented by the proposed Project Frontier. In the enclosed letter of October 4, 2017, from Tiffany Schmidt to a Mr. Krueger, an offer to defer traffic impact mitigation fees for development of 5,000,000 square foot (or with other adjacent parcels up to 8,000,000 square feet) was made from El Dorado County to Amazon. As you are undoubtedly aware, Project Frontier is proposed by the applicant, Dermody Properties, (DR22-0003 and CUP22-0016) on this same site (117-010-012) with a very similar size (4,783,394 square feet).

Commissioners, please table this item until the **FULL** impact of the Project Frontier development is presented for review by you AND your constituents.

Sincerely,

George Steed

Vice President and Director

Concerned Residents of Heritage Villages

Enclosure



County of El Dorado

Chief Administrative Office

330 Fair Lane Placerville, CA 95667-4197

> Phone (530) 621-5530 Fax (530) 626-5730

Don Ashton, MPA

Chief Administrative Officer

October 4, 2017

Dear Mr. Krueger,

We are pleased to notify you that El Dorado County has a greenfield site that meets the majority of Amazon's needs.

The site is located in El Dorado Hills on the El Dorado/Sacramento County line in California. The site is immediately connected to the main arterial of Latrobe Road, is 3 miles south of Highway 50, and is 40 miles east of the Sacramento International Airport (Attachments 1 and 2).

The site is comprised of three parcels (6.81, 29.98, and 207.89 acres) totaling 244.68-acres and is located within the El Dorado Hills Business Park (Attachment 3 and Sales Brochure). All three parcels are owned by the same private land owner:

DST Systems, Inc. Christopher J. Lemke Senior Counsel Director 333 W. 11th Street Kansas City, Missouri 64105 Tel: (816) 435-6403

Fax: (816) 435-8210 Cell: (816) 352-9096

Email: CJLemke@dstsystems.com

The site has available water and sewer provided by the El Dorado Irrigation District, electricity provided by Pacific Gas & Electric, and a General Plan Land Use and Zoning designation of Research and Development (R&D), which allows the proposed use by right.

The floor area ratio for R&D-zoned land is 0.5, which would allow for the development of approximately 5,000,000 square feet. Immediately adjacent to this parcel is an Industrial parcel with a floor area ratio of 0.85that totals 250 acres over 4 contiguous parcels (Attachment 4), owned by a single private landowner. This site has available water, sewer, and electricity, a General Plan Land Use designation of Industrial, and a Zoning designation of Industrial Low, which allows the proposed use with a Staff-level Design Review Permit, and would provide more than enough space for Amazon's ultimate buildout of 8,000,000 square feet.

A preliminary wetland delineation from August 2000 notes that the site contains approximately 4.72 acres of potential Waters of the U.S. If the wetlands are verified, and cannot be avoided, a 404 permit from the U.S. Army Corp of Engineers would be required.

Risks associated with the site are minimal. The wetlands noted in the wetland delineation are intermittent drainages and seasonal wetlands that would not pose a significant risk of flooding. The site is approximately 750 feet above mean sea level and is outside of any dam failure inundation zones.

Major weather events within 50 miles of the site include major snowstorms in the Tahoe area and wild fires in the rural areas of El Dorado County and surrounding counties.

With regard to the presence or absence of endangered species and archaeological remnants – pursuant to the County's General Plan, the site is not located in an Important Biological Corridor and there are no known cultural resources; however, verification of each would be required as part of the U.S. Army Corp of Engineers 404 Permit Process if the wetlands identified in the preliminary wetland delineation cannot be avoided.

The site affords suburban amenities, including close proximity to Highway 50. Regional Transit, shopping, entertainment, abundant outdoor recreation, and housing options that range from multifamily to executive estates (Attachment 5).

The County is willing and ready to discuss sales and/or property tax incentives, and offers the following project specific incentives:

- A designated executive and technical team;
- · Priority permit processing;
- One-stop-shop for County permits and permit process assistance through the Community Development Services' Ombudsman;
- Deferred Traffic Impact Mitigation Fees; and
- Access to Health and Human Services Agency's El Dorado County Connections One Stop, which
 helps business owners find employees and enhance their business with services including assistance
 with CalloBs listings, labor market information, recruitment assistance, and information on loans,
 workshops and counseling.

El Dorado County has world class public schools, offers a quality of life that is unmatched, and has a leadership team that is committed to working with our current and future Business Partners to achieve success for all.

If you have any additional questions please do not hesitate to contact me.

aya/chil

Sincerely,

Tiffany Schmid Principal Administrative Analyst

(530) 621-5132

tiffany.schmid@edcgov.us.

Cc: Don Ashton, Chief Administrative Officer Roger Trout, Planning and Building Director Shiva Frentzen, District II Supervisor John Hidahl, District I Supervisor Christopher J. Lemke, DST Systems, Inc.

Attachments:

Attachment 1_El Dorado County_Amazon Industrial and R&D APN and Acreage Breakdown

Attachment 2_El Dorado County_Amazon Aerial Map with Selected Parcels

Attachment 3_El Dorado County_Amazon R&D Assessora Plat Map

Attachment 4_El Dorado County_Amazon Industrial Assessors Plat Map

Attachment 5a and 5b_El Dorado County_Amazon Land Use Designation Map

Sales Brochure

Preliminary Wetland Delineation

EDH Brochure

Robert J Mathews Parkway



BULK COMMERCIAL LAND SALF 244 08 ACRES 1 \$7,500,000

Located within the El Dorado Hills Business Park and adjacent to the Class A Investment Boulevard Campus are 244.68 acres, comprised of three parcels (6.81; 29.98 and 207.89 acres) zoned R&D. The office campus was built in early 2000 as a builti-to-suit for DST Output and DST Innovis. The campus is currently home to several large, well known businesses, such as DST Output, Amdocs, Blue Shield of CA and Envision RX.

6.81 Acres

- > Zoned R&D
- > APN: 117-010-23

29.98 Acres

- > Zoned R&D
- APN: 117-010-22

207.89 Acres

- > Zoned R&D
- APN: 117-010-12

Scott Bennett

Their combinations

Tom Walcott

STATE OF THE STATE

Steve Chambertain

P. Miller and Commission of the Commission of th

and the State of t

23-0611 Public Comment

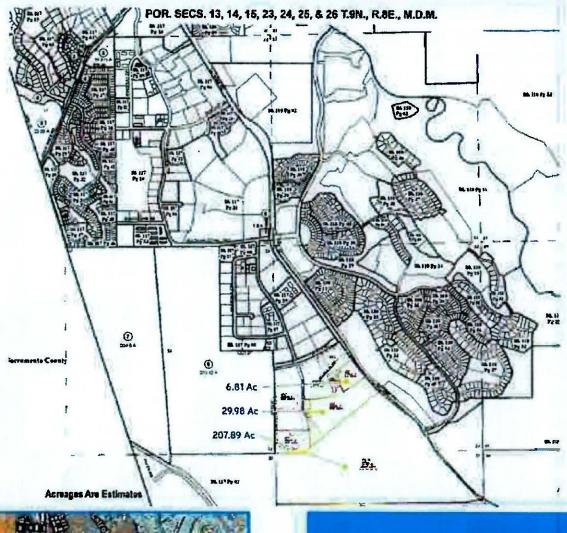
PC Rcvd 04-04-23

Robert J Mathews Parkway

El Dorado Hills, CA











Scott Bennett

at the lates a said

Tom Walcott

HINE SHIPM

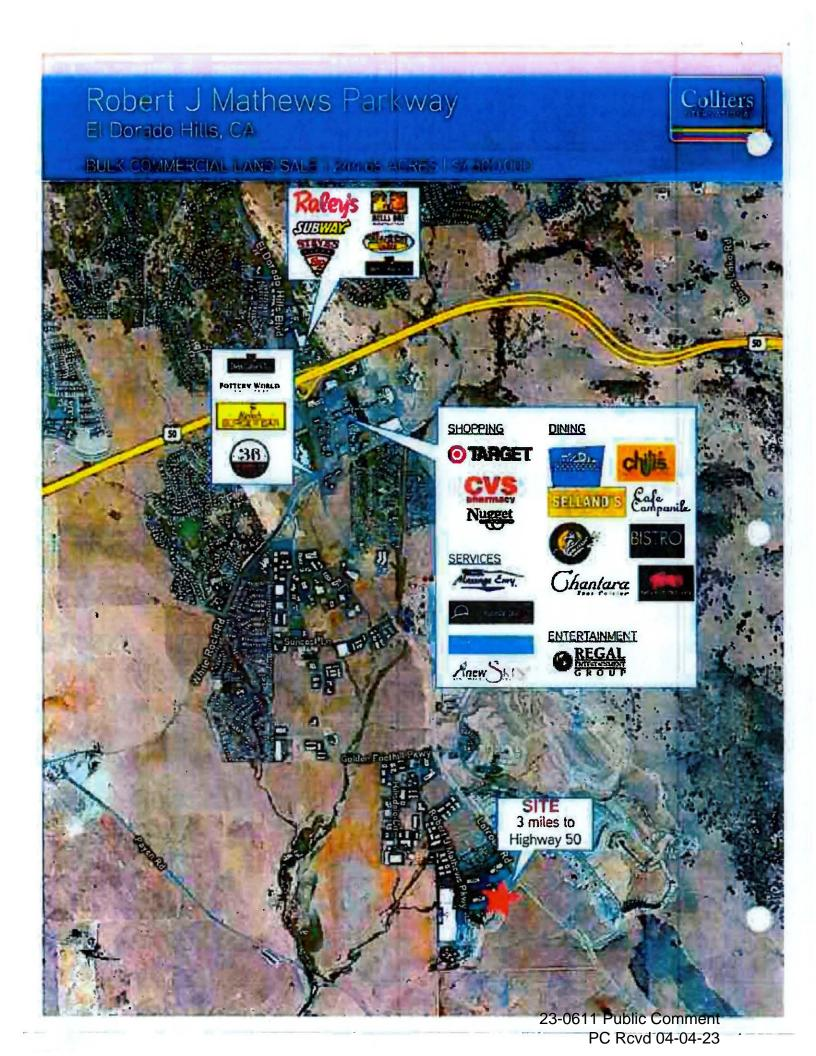
Steve Chamberlain

Robert J Mathews Parkway

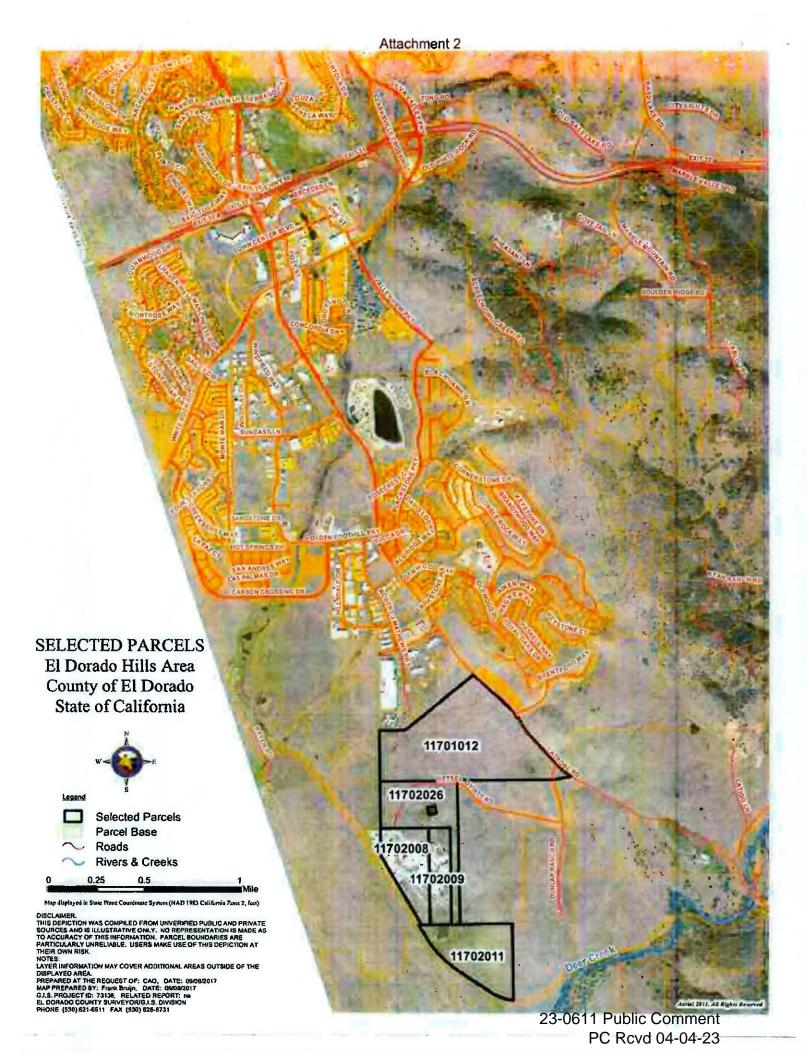


BULK COMMERCIAL LAND SALE | 244.68 ACRES | \$7,500,000

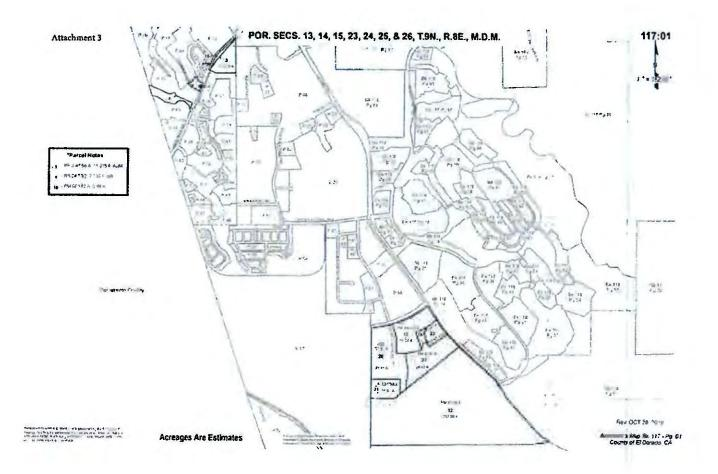
	3 MI RING	5 MI RING
POPULATION		
2010 Total Population	6,010	42,692
2014 Total Population	6,728	44,635
2019 Total Population	7,150	46,649
2014 to 2019 Population Change	1.22%	0.89%
HOUSEHOLDS	THE RESERVE	1000
2000 Total Households	680	7,080
2010 Total Households	2,339	14,992
2014 Total Households	2,610	15,635
2019 Total Households	2,791	16,356
2014 to 2019 Household Change	1.33%	0.90%
2014 (66)	THE RESERVE OF THE PARTY OF THE	1 2001
White alone	76.6%	78.2%
Black or African American alone	0.5%	0.6%
American Indian alone	0.6%	0.8%
Asian alone	12.5%	12.2%
Pacific Islander alone	0.4%	0.2%
Some Other Race alone	2.4%	1.9%
Two or More Races	5.9%	5.2%
2014 INCOME		
Per Capita Income	\$49,114	\$47,888
Household Income: Median	\$103,547	\$109,046
Household Income: Average	\$129,386	\$136,881
201,546-5		
Average household size	2.58	2.85
Owner Occupied Housing Units	73.3%	76.1%
Renter Occupied Housing Units	23.4%	20.0%
Vacant Housing Units	5.9%	4.4%
Median Age	40.7	39.2



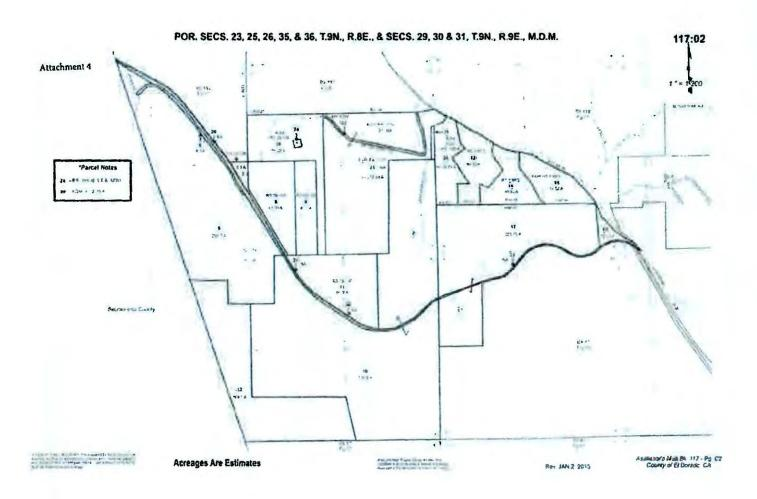
El Dorado County Selected Parcels



El Dorado County R&D Assessors Plat Map



El Dorado County Industrial Assessors Plat Map



Transportation Overview

Transportation Overview

El Dorado Hills

Proximity to major highways and arterial roads:

- Access within 1 mile to U.S. 50 allows for 30- to 40-minute drive times to Downtown Sacramento, with connections to the larger interstate system including Interstate 5, State Route 99, and Interstate 80 to the Bay Area.
- Auto travel time to San Francisco and other Bay Area destinations via the interstate system is generally around 2 1/2to 3 hours except during peak commute periods.
- The site will link to a new Latrobe/White Rock Road Connector, providing connections to Folsom, Rancho Cordova, Sacramento and Elk Grove to the west.

Proximity to the international airport:

 Driving time from Folsom is within 40 minutes (off-peak) to 90 minutes (peak) to Sacramento International Airport, offering over 150 daily nonstop flights, including to Seattle (2 hours); New York (5 hours); San Francisco (1 hour); and Washington D.C. (5 hours).

Employee Transportation Options

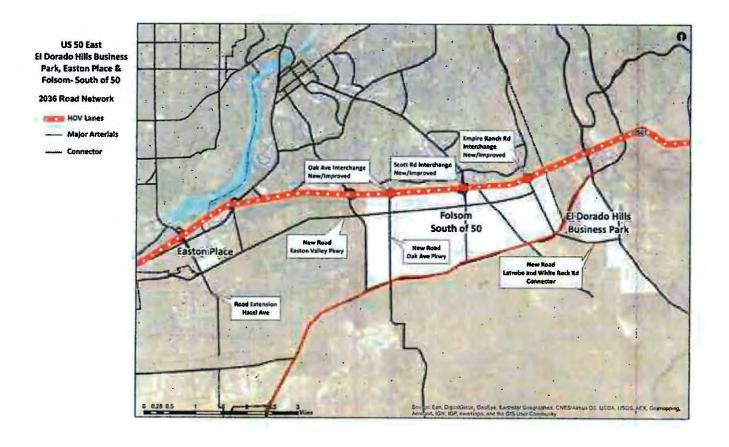
- From communities to the east, El Dorado Transit provides connecting bus service to/from the light rail Gold Line station at Iron Point, connecting with communities throughout Sacramento County.
- The Gold Line from offers direct service to and from downtown Sacramento, where a
 one-stop transfer at the Sacramento Valley Intermodal station provides direct
 intercity rail connections to and from the Bay Area on the Capitol Corridor 15 times
 daily.
- U.S. 50 provides access for employees who drive, and includes carpool lanes that speed driving time for those who choose to use transit or rideshare. The planned Latrobe/White Rock Road Connector will also provide driving connections for employees coming from Folsom, Rancho Cordova, Sacramento and Elk Grove.
- The 50 Corridor Transportation Management Association (TMA) offers a Guaranteed Ride Home Program, vanpool and rideshare matching, and other assistance for member employers seeking to provide transportation information and benefits to their employees.
- Class 1 paved bike paths and Class 2 dedicated bike lanes connect the site to communities where workers live, including Folsom, Rancho Cordova, and into Sacramento and the urban core.

• Pedestrian access is limited because of the site's location by the 50 Corridor.

US50 East Active Transportation



US50 East - Road Projects



US50 East - Transit



2036 Transit Network

- Local Bus Routes

Express Bus

Light Rail Stops Light Rall Lines

