## bae urban economics

### RESIDENTIAL AND NON-RESIDENTIAL GROWTH PROJECTIONS TO 2045

El Dorado County Board of Supervisors December 5, 2023 Legistar 23-2051

### MAJOR 5-YEAR CIP AND TIF PROGRAM CYCLE\*

#### Step 1 Update Baseline Acronyms Information and CIP - Capital Improvement Program 20-Year Growth LOS - Level of Service **Forecast** TIF - Traffic Impact Fee Step 5 Step 2 Develop/Update Run Travel **TIF Program Demand Model** \*As required by General Plan Step 3 Policy TC-Xb and Step 4 **Determine Necessary** Infrastructure to achieve Develop/Update Implementation General Plan LOS Measure TC-B Standards

## STUDY OVERVIEW

#### Task:

 Prepare updated housing and employment growth projections

#### Purpose:

 Assist update of Travel Demand Model for the Major Update to the Traffic Impact Fee (TIF) Program

### WHERE WE ARE IN THE PROCESS

- Prepare West Slope Growth Projections through 2045
- Review with Board of Supervisors
- Refine Projections (e.g., updated base year data from 2018); Allocate Growth to Sub-Areas
- Review Draft Study with Planning Commission
- Review Draft Study with Board of Supervisors
- Finalize Study



- 1. Review available estimates and projections
- 2. Evaluate alternative growth rates
- 3. Establish 2023 Base Year Estimates
- 4. Apply growth rates to 2023 and project to 2045
- 5. Identify preferred growth rates

## WEST SLOPE PROJECTIONS PROCESS

## AVAILABLE RESIDENTIAL AND JOBS ESTIMATES AND PROJECTIONS

## County GIS Data

Housing Units and Jobs (2018 estimates to be updated; West Slope)

## CA Dept. of Finance

- Population and Housing Units (current estimates; countywide)
- Population (projections; countywide)

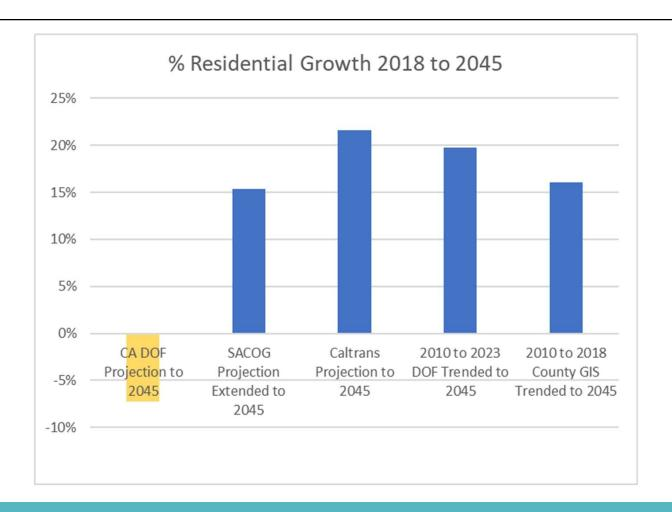
#### SACOG 2020 MTP/SCS

- Housing Units (estimates & projections; West Slope)
- Jobs (estimates and projections; West Slope)

#### Caltrans

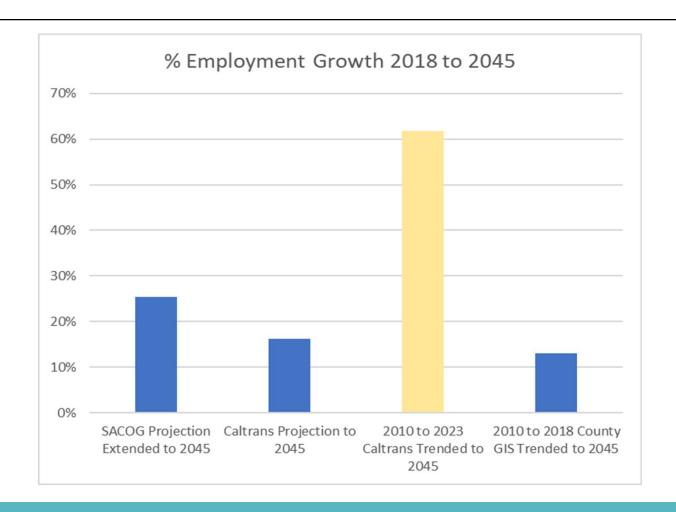
- Housing Units (current estimates and projections; countywide)
- Jobs (current est. and projections; countywide)

6



# EVALUATE ALTERNATIVE GROWTH RATES

Residential



# EVALUATE ALTERNATIVE GROWTH RATES

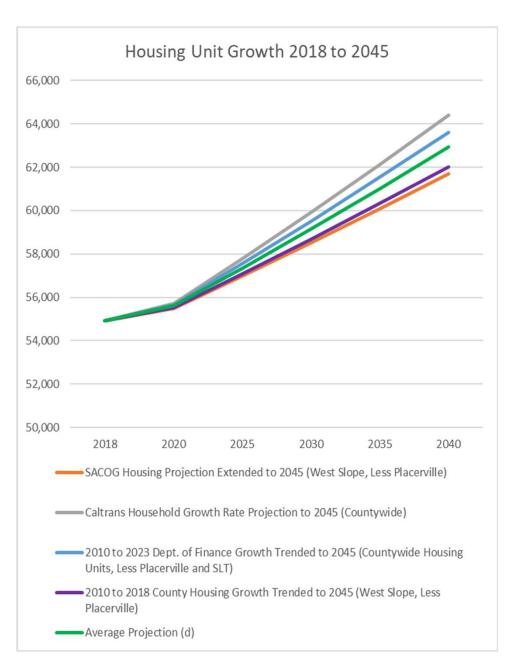
Non-Residential

# BASE YEAR HOUSING AND AND EMPLOYMENT ESTIMATES

- Currently utilizing 2018 estimates based on County GIS data
- Most localized data available
- Data tailored to West Slope (less Placerville)
  - 54,921 housing units
  - 37,319 jobs
- Will update to current year
   base before report is
   completed with sub-area
   growth allocations

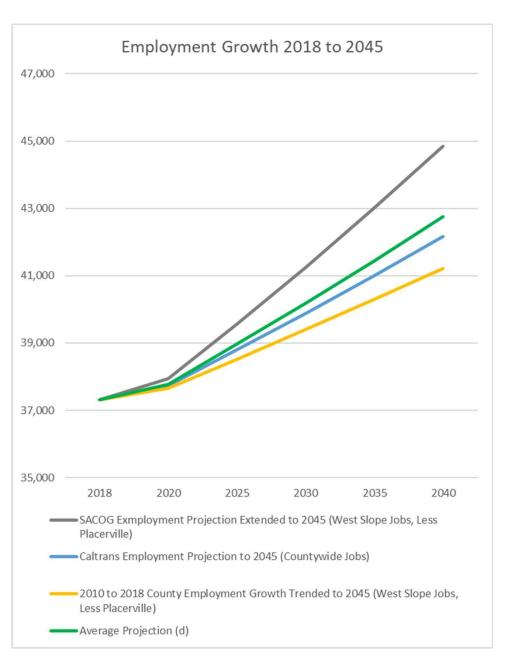
# SELECTED GROWTH RATES APPLIED TO 2018 BASE AND PROJECTED TO 2045

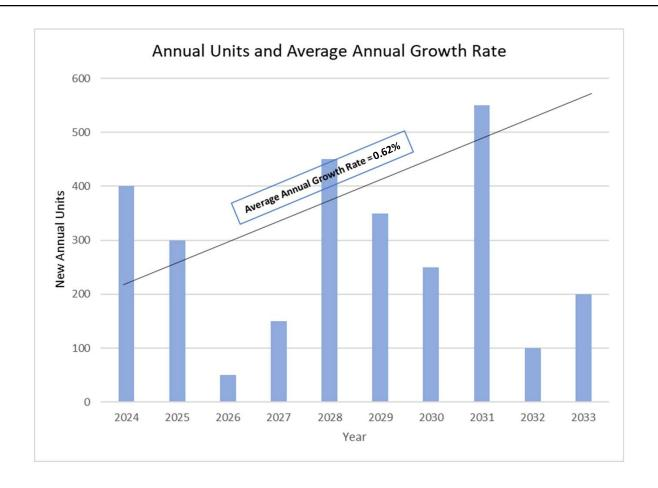
Housing Units



# SELECTED GROWTH RATES APPLIED TO 2018 BASE AND PROJECTED TO 2045

#### **Employment**





# EXAMPLE OF AVERAGE ANNUAL GROWTH RATE OVER 10 YEARS

#### **Housing Units:**

Average Annual Growth Rate: 0.62%

New Housing Units 2018-2045: 9,996

Total Housing Units in 2045: 64,917

#### **Employment:**

Average Annual Growth Rate: 0.62%

New Jobs 2018-2045: 6,776

Total Jobs in 2045: 44,095

New Housing Units and Jobs to be re-calculated for 2023-2045 in the final report.

# RECOMMENDED GROWTH RATES

Through 2045

- Receive the El Dorado Countywide Housing and Employment Projections, 2018 – 2045 Memorandum pertaining to the 2024 Major Update of the Traffic Impact Fee (TIF) Program; and
- 2. Provide direction, if desired, on additional analysis and/or considerations for Staff to include in the 2024 Major Update.

Transportation will return to the Board on January 9, 2024, to request direction on which growth rates to adopt.

# TRANSPORTATION'S RECOMMENDATIONS TO THE BOARD

