## DIAMOND SPRINGS COMMUNITY PARK

#### FINAL ENVIRONMENTAL IMPACT REPORT



December 14, 2023










EL DORADO COUNTY BOARD OF SUPERVISORS

# DIAMOND SPRINGS COMMUNITY PARK ENVIRONMENTAL IMPACT REPORT

- Project Objectives and Overview
- Community Engagement/Design Process
- Environmental Impact Report (EIR) Process
- Questions and Answers

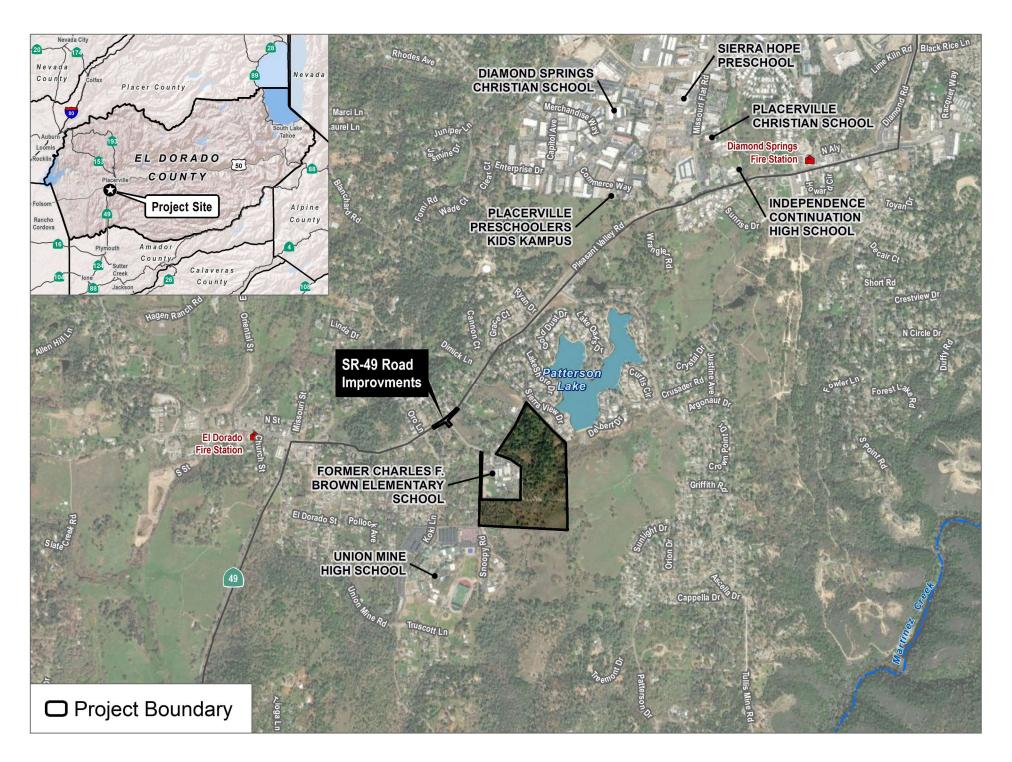


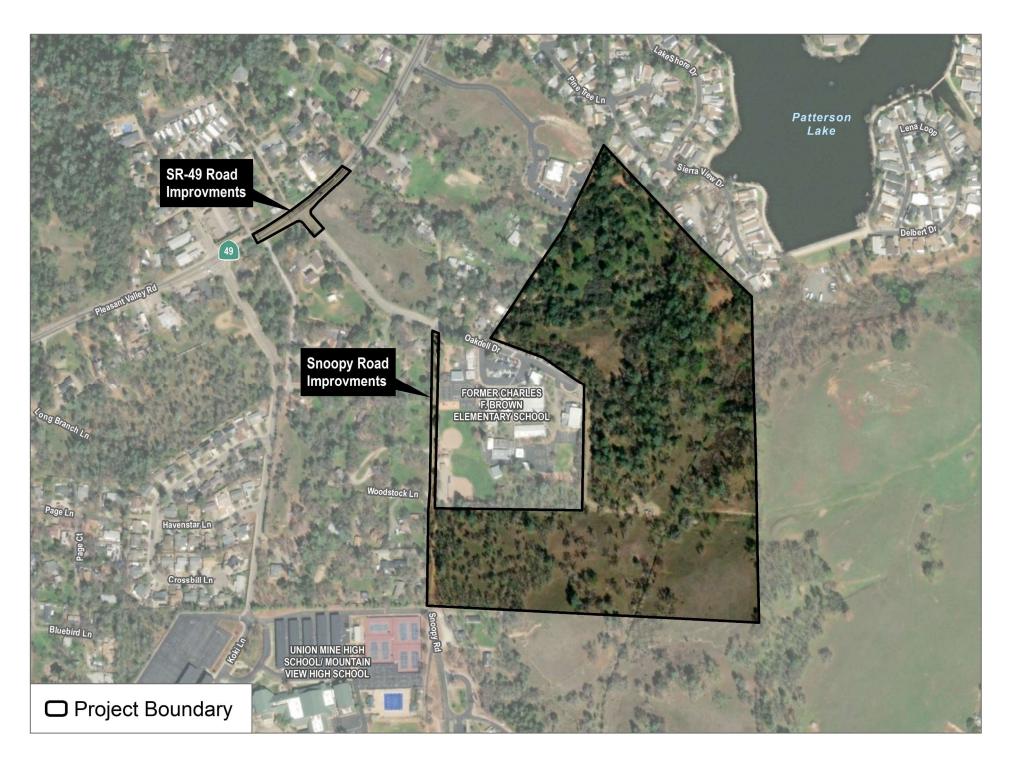
## PROJECT OBJECTIVES AND OVERVIEW

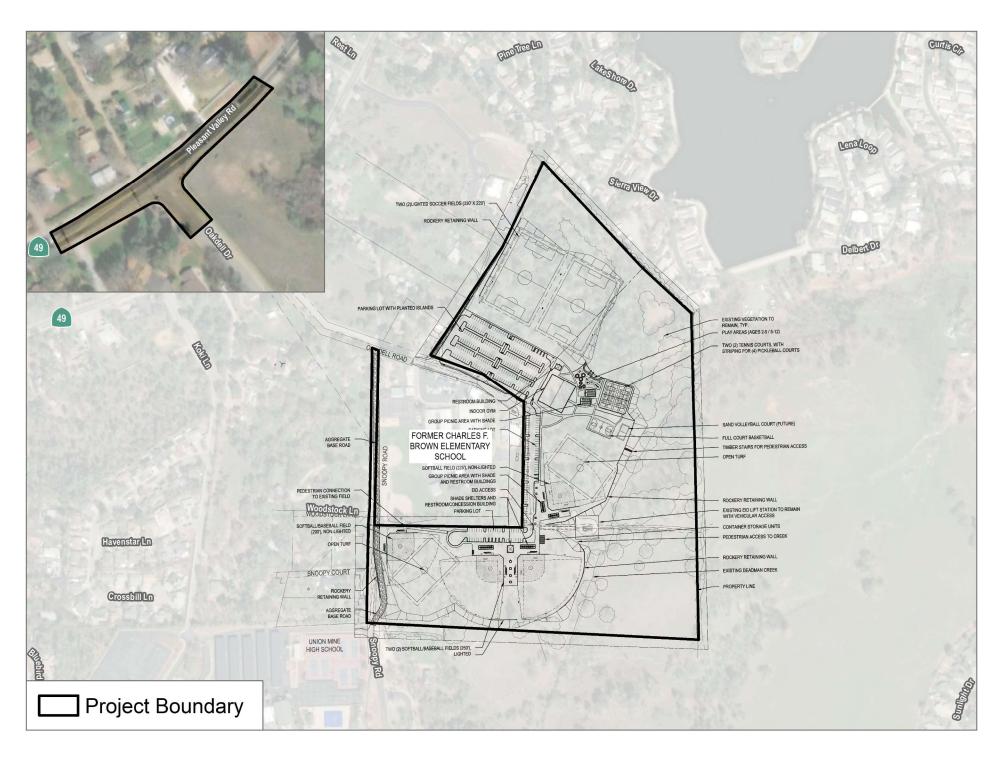
## PROJECT OBJECTIVES

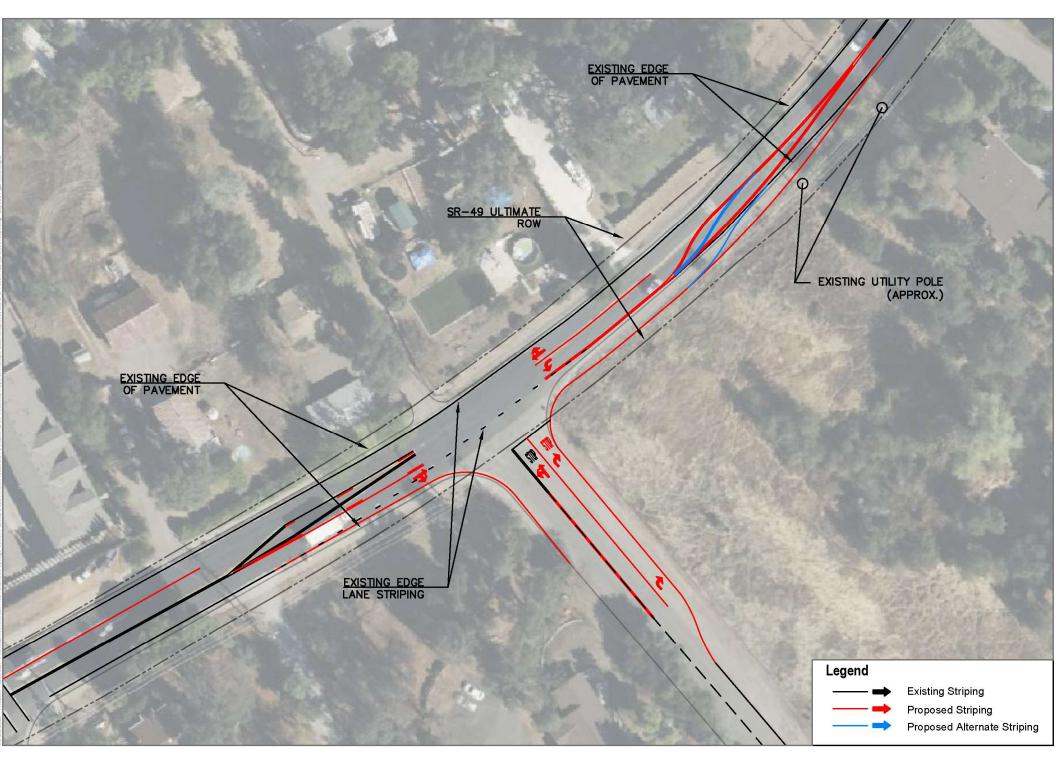
- Provide recreational facilities for use by the community in the Diamond Springs area.
- Provide a variety of recreation amenities including multipurpose fields, ballfields, playgrounds, picnic areas, and tennis courts.
- Provide a community gathering point.
- Provide a potential community center for emergency purposes.
- Protect environmental resources, including cultural and biological resources.

- Project site is located 3447 Clemenger Drive in Diamond Springs, directly accessible to Highway 49 via Oak Dell Road
- Project site consists of two largely undeveloped, contiguous parcels totaling 39.5 acres
- The western and central portion of the site would be graded for active uses and the eastern portion of the site would not be developed, except for trails









- The Park Design includes:
  - Soccer and Softball Fields
  - Basketball Courts,
  - Tennis/Pickleball/Sports courts
  - Play Area (ages 2-5/5/12)
  - Recreational Indoor Gym
  - o Pedestrian Trails,
  - Designated Parking Areas
  - Restrooms/Concessions
  - Lighting
  - Open Turf

• The project is designed to improve County resiliency and reduce vulnerability in the event of emergencies/natural disasters (wildfire, flooding, etc.):

The project's vehicular access, circulation, and utility connections will support emergency operations and occupation by emergency event evacuees.

- Normal park hours of operation are from dawn to dusk, 7days a week
- The lighted fields may be used until 10:00 PM when programmed activities are scheduled
- The Project does not include a Public Address System



## COMMUNITY ENGAGEMENT/DESIGN PROCESS

### COMMUNITY ENGAGEMENT/DESIGN PROCESS

May 2022 Community Listening Session
 Stakeholder Meetings (Individuals and Key County Staff)
 Define Environmental Constraints
 Develop Concept Plans

July 2022 Community Design Workshop
 Develop Preferred Master Plan

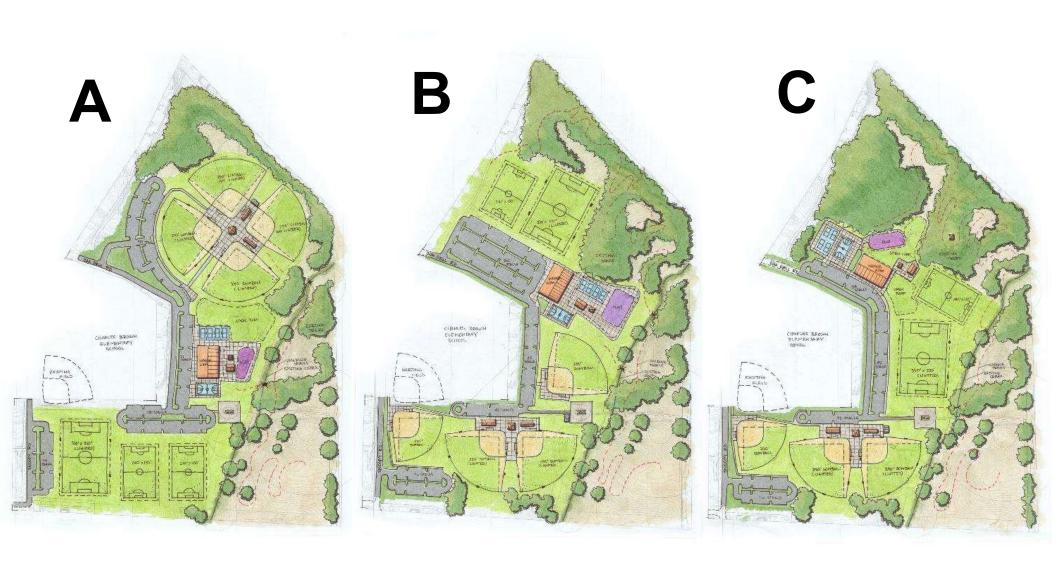
 August 2022 Parks and Recreation Commission Meeting Review Alternative and Preferred Plans

 September 2022 Diamond Springs and El Dorado Advisory Committee Review Alternative and Preferred Plans

September 2022 Board of Supervisors Presentation
 Summary of Preliminary Designs and Community Input
 BOS Approved Preferred Plan (Option B) for Study in EIR



## **INITIAL CONCEPTS**



## REFINED CONCEPTS



## Meets many programmatic needs in County Master Plan

- 55% developed/active recreation
- 45% preserved/passive recreation
- 323 parking stalls + 50 existing at Charles Brown Elementary, (350 guided)
- (4) Ball fields: (1) 200'+, (3) 250'
- (2) Soccer fields: 330'x220' // (2) 240'x150' in open turf/outfield areas
- (2) Tennis Courts / (8) pickleball courts
- (1) basketball court
- Playgrounds for ages 2-5 and 5-12
- Group picnic areas, restrooms, concession building, indoor gym (100' x 130')

## PREFERRED CONCEPT (PLAN B)





# ENVIRONMENTAL IMPACT REPORT PROCESS

# ENVIRONMENTAL IMPACT REPORT (EIR) PROCESS

May 2023 Notice of EIR Preparation and Initial Study

Published

September 2023 Draft EIR Released

November 2023 Draft EIR Review Period Ended

December 2023 Board of Supervisors Consideration of the Final EIR

#### RESOURCES CONSIDERED

- Aesthetics
- Air Quality
- Biological Resources
- Cultural Resources
- Tribal Cultural Resources
- Energy
- Geology/Soils

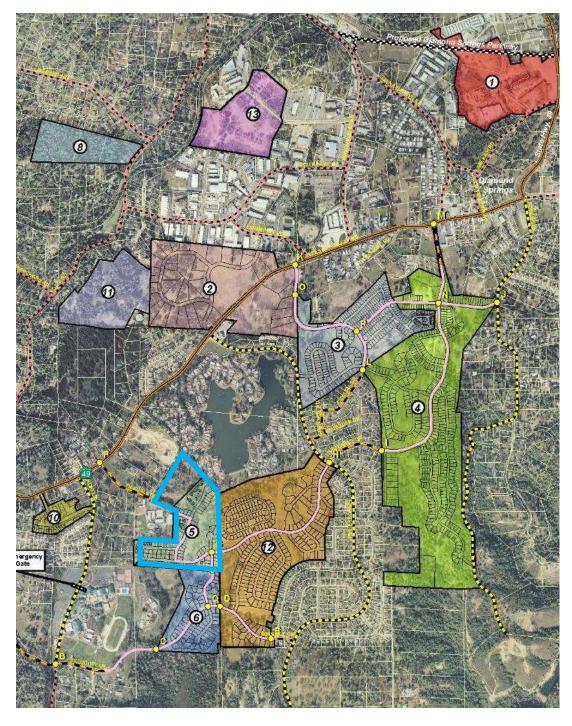
- Hydrology/Water Quality
- Hazards/Hazardous Materials
- Transportation/Traffic
- Noise
- Utilities/Service Systems
- Public Services and Recreation
- Wildfire

#### **ALTERNATIVES CONSIDERED**

- Proposed Project
- No Project Alternative
- Roadway Connector Alternative
- Alternative Site Plan/Lower Density Use Park



#### PREFERRED ALTERNATIVE




ROADWAY CONNECTOR ALTERNATIVE

#### ROADWAY CONNECTOR ALTERNATIVE

 Formulated in Response to Public Comment and consistent with the <u>Diamond Springs and El Dorado</u> <u>Area Mobility and Livable Community Plan (MLCP)</u>

• The Board of Supervisors received and filed the MLCP on May 1, 2012 and the plan was never adopted.

• MLCP is an advisory, not prescriptive, policy document



## **QUESTIONS AND ANSWERS**

# THANK YOU!