After Recording Please Return To:

State of California California Tahoe Conservancy 1061 Third Street South Lake Tahoe, CA 96150

Grantor APN: El Dorado County, CA 033-100-15

No Fee per Government Code § 6103 No Document Transfer Tax per Rev. and Taxation Code § 11922

Grant of Easement

THIS GRANT OF EASEMENT is made this $\frac{|\mathcal{S}|^{\dagger}}{2}$ day of $\frac{|\mathcal{S}|^{\dagger}}{2}$, 2011, by and between the **State** of California, acting by and through the California Tahoe Conservancy (hereinafter "Grantor"), and the County of El Dorado (hereafter, "Grantee").

RECITALS

WHEREAS, the Grantor is the owner of certain real property located in the County of El Dorado, State of California, more particularly described in Exhibit A (hereafter, "the Property");

WHEREAS, Grantee intends to construct improvements on the Property for recreational and storm water conveyance and erosion control purposes and, in order to assure future access by Grantee the general public across the Property;

WHEREAS, the parties expect and intend that Grantee will construct a bike trail and storm water and erosion control improvements on a portion of Grantor's land and in the locations described and depicted in Exhibit B-1 and B-2 in a form and design as depicted in Exhibit C-1 through and including C-3;

WHEREAS, Grantor, pursuant to California Government Code Section 66907.8, may convey interests in land for management purposes, including easements and rights of way necessary for erosion control and public recreation purposes;

NOW THEREFORE, in consideration of the mutual covenants, terms, and conditions hereinafter set forth, Grantor hereby grants and conveys to Grantee and its successors, a nonexclusive easement in perpetuity over the Property, on the terms and subject to the limitations set forth herein, for the purpose of storm water conveyance, erosion control and providing access for the general public (including bicycle, pedestrian, and non-vehicular traffic) for recreation purposes (hereafter, "the Easement").

1. Description of the Easement

The Easement is for the purpose of constructing, operating and maintaining a paved or public multiuse bicycle and pedestrian trail including drainage improvements, landscaping, and other minor appurtenances as reasonably necessary for implementation of the public multi-use bicycle and pedestrian trail; (2) an unrestricted public right of way for ingress and egress and passage through, including bicycle, pedestrian, and non-vehicular access, by the general public; and (3) the right to install utilities and underground utility lines. The Easement includes the unrestricted, nonexclusive right to operate, maintain, inspect, repair, alter, and reconstruct all of the said improvements, and associated vehicular and non-vehicular access, as necessary to support the improvements.

2. Reserved Rights

The Grantor reserves the right to use and improve all portions of the Property for any purpose, provided, that such activities do not interfere with the Easement granted herein, or impairs the Grantee's improvements constructed hereunder or Grantee's reasonable exercise of its other rights under this instrument.

3. Maintenance

Grantee agrees to maintain the improvements in a safe condition and in a manner which complies with all applicable State and local laws, rules, ordinances, regulations and the terms and conditions of any Grantor approvals, subject to any future maintenance agreements entered into between the parties.

Grantee's basic maintenance shall consist of: 1. Repairing surface (pavement) conditions on the bike path that pose a possible safety issue, surface integrity issue, or that are not ADA compliant; 2. Regular, seasonal sweeping to ensure a safe and clean surface; and 3. Regular, seasonal clearing and trimming of vegetation adjacent to paths consistent with AASHTO's *Guide for the Development of Bicycle Facilities*, 1999. Long-term maintenance activities shall include: 1. Crack-seal; 2. Slurry seal; 3. Overlay; or 4. Measures appropriate to the constructed surface as necessary to maintain the trail in a safe and operable condition. All maintenance activities shall be in accordance with industry standards.

In the event that Grantee desires, in the future, to alter the improvements in any manner materially departing from the designs Grantee agrees to obtain Grantor's signed, written approval of such alterations.

4. Indemnification

Grantee agrees to indemnify, and hold harmless the Grantor, its successors and assigns, from any and all liability, arising out of any damage or injury to any person or persons, including the Grantor, or to property of any kind whatsoever and to whomsoever belonging, including the Grantor, from any cause(s) attributable to Grantee's activities carried out within the Easement, except for matters arising out of the negligence of the Grantor or its agents or the acts or omissions of any third parties acting independently.

5. Insurance

In the event that Grantee enters into an agreement or agreements with independent contractors or other third parties other than agencies of the State of California for construction or use of the Easement, or a portion thereof, such agreement(s) shall require that Grantee's contractor maintain general liability and property damage insurance in an amount of One Million Dollars (\$1,000,000) or such other lesser amount as agreed to in writing by the Grantor. In addition, Grantee shall make reasonable efforts to ensure that Grantor, and its successors in interest and assigns are included as additional insureds under the insurance required above and that a copy of the endorsements or certificate naming them as additional insureds is furnished to the Grantor as soon as practicable. In the event that the Grantee's contractor or other third party is unable to cause the Grantor, or its successor or assign, to be named as an additional insured, Grantee shall so notify the Grantor. Within five (5) working days thereafter the Grantor shall notify Grantee whether Grantee should proceed absent such provision in the insurance.

The company or companies providing such insurance shall have no recourse against the Grantor for payment of any premiums or assessments under such insurance. Grantor shall also be provided with notice of any proposed cancellation of insurance.

6. Environmental Impairment

Grantee, at its expense, shall comply with all applicable laws, regulations, rules and orders with respect to the use of the Easement, as described in Paragraph 1, Description of Easement, regardless of when they become or became effective, including, without limitation, those relating to health, safety, noise, environmental protection, waste disposal, and water and air quality, and furnish satisfactory evidence of such compliance upon request of the Grantor.

Grantee shall obtain and comply with the terms and provisions of all licenses, permits, and approvals required by any local, regional, State, bi-state, or Federal agency with authority to regulate the activities of Grantee under this instrument.

Should any discharge, leakage, spillage, emission, or pollution of any type occur upon or from the Easement due to Grantee's use and occupancy thereof, Grantee, at its expense, shall be obligated to clean all the property affected thereby, whether owned or controlled by Grantee or any third person, to the satisfaction of the Grantor (insofar as the property owned or controlled by the Grantor is concerned) and any governmental body having jurisdiction there over, unless said discharge, leakage, spillage, emission, or pollution is due to the negligence of the Grantor or its agents or the actions or negligence of any third parties acting independently.

7. Liens

Grantee covenants and agrees to keep the Property free from any mechanic's or materialmen's liens claimed by any person, firm or corporation employed by or on behalf of Grantee for any work or services performed under this Agreement. In the event of the filing of any such lien(s), Grantee shall cause such lien(s) to be released within thirty (30) days after the Grantor's written notice to do so. Grantee shall indemnify and defend the Grantor against any and all liability, cost and expense, including attorney's fees, incurred by the Grantor as a result of any such lien(s).

8. Permits

Grantee shall comply with and obtain, at its expense, all necessary permits and approvals as required by law, and all land coverage rights required by the Tahoe Regional Planning Agency, necessary for the improvements, use and operation of the Easement.

9. Assignment

Grantee may assign its rights to another public agency with the power to establish, construct and maintain bicycle and pedestrian trails, in which event the terms of this instrument shall be binding on Grantee's assignee.

10. Enforcement

Grantor agrees to pay any and all costs incurred in monitoring compliance with the terms of this Grant of Easement.

Any act or any conveyance, contract, or authorization, whether written or oral, made by either Grantor or Grantee, which uses, causes to be used, or would permit use of the Property or the Easement granted herein in a manner contrary to the terms of this instrument will be deemed a breach hereof. The Grantor or Grantee may bring any action in court necessary to enforce this Grant of Easement, at law or in equity, including, but not limited to, an action for mandatory or prohibitory injunctive relief to correct, terminate, or prevent a breaching or probable breaching activity, and/or an action to enforce the terms and provisions hereof by specific performance.

All costs incurred by Grantor or Grantee in enforcing, judicially or otherwise, the terms and restrictions of this Grant of Easement, including, without limitation, costs of suit, attorney's fees and any costs of restoration necessitated by the violation of the terms of this Grant of Easement, shall be borne by the prevailing party in any such action.

11. Forbearance Not a Waiver

Any forbearance on the part of either party to this instrument, or its successors or assigns, to enforce the terms and provisions of this instrument in the event of any violation or breach shall not be deemed a waiver of that party's legal rights regarding any subsequent violation or breach.

12. Severability

The provisions of this instrument are intended to be severable, separate, and distinct from each other. If any provision hereof is determined to be invalid or for any reason becomes unenforceable, no other provisions shall be thereby affected or impaired.

13. Captions

The captions on the paragraphs of this instrument are for convenience only and shall be of no force or effect whatever in interpreting the obligations or rights of the parties hereunder.

14. Entire Agreement

This instrument contains the entire agreement between the Grantor and Grantee, relating to the rights granted and the obligations assumed herein. Any oral representation(s) or modification(s) of this instrument shall be of no force and effect unless embodied in a subsequent modification in writing signed by both parties.

15. Authorization by Grantor

The California Tahoe Conservancy, acting pursuant to Section 66907.8 of the California Government Code, has duly authorized its undersigned Executive Director to execute this Grant of Easement.

IN WITNESS WHEREOF, the parties hereto have entered into this Grant of Easement on the date first set forth above.

GRANTOR:

STATE OF CALIFORNIA California Tahoe Conservancy

Patrick Wright, Executive Director

Date: 12-1-11

ACKNOWLEDGEMENT

STATE OF CALIFORNIA

COUNTY OF EL DORADO

On <u>July </u>, 2011, before me, <u>Man What</u>, Notary Public, personally appeared Patrick Wright, who proved on the basis of satisfactory evidence, to be the person whose name is subscribed to the within instrument and acknowledged to me that he executed the same in his authorized capacity, and that by his signature on the instrument the person, or the entity upon their behalf of which the person acted, executed the instrument.

I certify under PENALTY OF PERJURY under the laws of the State of California that the foregoing paragraph is true and correct.

WITNESS my hand and official seal.

(signature)

SUSAN C. EWBANK
COMM. #1930358
Notary Public - California
El Dorado County
My Comm. Expires Mar. 26, 2015

(Seal)

GRANTEE:			
EL DORADO COUNT	Y		
Ву:		Date:	
	ACKNOWLED	OGEMENT	
STATE OF CALIFORN	ПА		
COUNTY OF EL DORA	ADO		·
satisfactory evidence, to and acknowledged to me and that by his/her/their which the person(s) acte I certify under PENALT foregoing paragraph is to	be the person(s) whose name that he/she/they executed the signature(s) on the instrument, executed the instrument. Y OF PERJURY under the large and correct. S my hand and official seal.	he same in his/her/their authors the person(s), or the entity laws of the State of Californ	orized capacity, y upon behalf of

(Seal)

(signature)

State of California County of El Dorado

On	perore	me,	<u>Loreπa</u>	<u>reamersion,</u>
Notary Public, personally appeared	ed			
who proved to me on the basis	s of satis	sfacto	ry eviden	ice to be the
person(s) whose name(s) is/are	subscrib	ed to	the with	in instrument
and acknowledged to me that	he/she/tl	hey e	xecuted	the same in
his/her/their authorized capaci	ty(ies),	and	that by	his/her/their
signature(s) on the instrument the	•	. ,,		y upon behalf
of which the person(s) acted, exe	ecuted the	e instr	ument.	
I certify under PENALTY OF PEF	RJURY ui	nder t	he laws o	of the State of
California that the foregoing para				
.	• .			
WITNESS my hand and official s	eal.			
Loretta Featherston				
Notary Public				

Exhibit A

This land described herein is situated in the County of El Dorado, State of California, and described as follows:

A portion of Section 20, Township 12 North, Range 18 East, M.D.B.&M., described as follows:

BEGINNING at the center of said Section 20, a 2 inch capped iron pipe; thence from point of beginning, North 0 deg. 04' West, 957.02 feet to the Upper Truckee County Road; thence along said road, South 87 deg. 08' East, 258.59 feet, North 86 deg. 35' East, 170.24 feet; North 82 deg. 52' 30" East, 218.90 feet, North 82 deg. 54' East, 447.51 feet; thence leaving said road, South 15 deg. 00' East, 115.97 feet; thence South 67 deg. 59' West, 149.78 feet to a 3/4 inch capped iron pipe marked "C.G. 4", thence South 18 deg. 05' 30. West, 676.74 feet to a 3/4 inch capped iron pipe marked "C.G. 5"; thence South 83 deg. 27' 30" West, 418.05 feet to a similar pipe marked "C.G. 6"; thence South 55 deg. 34' 30. West, 429.17 feet; thence South 72 deg. 26' 30" West, 190.23 feet to a similar pipe marked "C.G. 7"; on the West bank of Angora Creek; thence South 14 deg. 50' East, 233.67 feet, to a point in the center of the Truckee River; thence along said river South 43 deg. 46' West, 126.86 feet; thence North 32 deg. 17' West, 268.42 feet; thence South 61 deg. 40' 30" West 117.61 feet; thence leaving said river North 36 deg. 36' 30" West, 30.00 feet to a similar pipe marked "C.G. 8"; thence South 77 deg. 52' West, 473.30 feet to a similar pipe marked "C.G. 9"; thence South 3 deg. 30' East, 380.93 feet to a similar pipe marked "C.G. 10"; thence continuing South 3 deg. 30' East 20.00 feet to the center of the Truckee River; thence North 82 deg. 43' West, 166.39 feet; North 39 deg. 49' 30" West, 201.77 feet, South 66 deg. 07' West, 255.10 feet; North 61 deg. West, 150.18 feet; thence leaving said river South 17 deg. 02' 30" West, 257.43 feet; thence North 43 deg. 42' 30" West, 301.10 feet; thence North 70.71 feet; thence North 43 deg. 42' 30" West 250.00 feet; thence North 63 deg. 50' West, 64.75 feet; thence North 43 deg. 42' 30" West, 115.00 feet; thence North 46 deg. 17' 30" East, 172.00 feet; thence North 56 deg. 25' West, 90.39 feet; thence North 100.00 feet; thence South 89 deg. 52' 20" East, 2116.00 feet to the point of beginning.

A.P.N. 033-100-15

Exhibit 'B-1'

A portion of that certain real property described in Book 3823 Official Records at page 004, on file in the office of the El Dorado County Recorder being a portion of the Northwest one-quarter of Section 20, Township 12 North, Range 18 East, M.D.M., El Dorado County, State of California, more particularly described as follows:

All that portion of said real property lying Northerly of the following line:

Beginning at a point on the westerly boundary of said parcel from which the Northwest corner of said Section 20 bears North 56°47'20" West 3,150.88 feet. Also from said point of beginning a three-quarter inch capped iron pipe bears North 01°17'17" West 39.21 feet. Thence North 84°02'15" East 27.88 feet to the beginning of a curve concave to the southeast having a radius of 958.00 feet; thence northeasterly along said curve, through a central angle of 06°17'08" a distance of 108.06 feet, said curve being subtended by a chord which bears North 87°10'49" East 108.00 feet; thence South 89°40'37" East 228.30 feet to the beginning of a curve concave to the southwest having a radius of 185.00 feet; thence southeasterly along said curve, through a central angle of 13°58'03" a distance of 45.10 feet, said curve being subtended by a chord which bears South 82°41'36" East 44.99 feet to the beginning of a reverse curve concave to the northwest having a radius of 115.00 feet; thence northeasterly along said curve, through a central angle of 35°05'19" a distance of 70.43 feet, said curve being subtended by a chord which bears North 86°44'46" East 69.33 feet; thence North 68°29'16" East 72.28 feet to the beginning of a non-tangent curve concave to the southeast having a radius of 60.00 feet, from which a radial line bears North 21°31'10" West; thence northeasterly along said curve, through a central angle of 29°04'27" a distance of 30.45 feet, said curve being subtended by a chord which bears North 83°01'04" East 30.12 feet to the beginning of a reverse curve concave to the northwest having a radius of 215.00 feet; thence northeasterly along said curve, through a central angle of 23°49'35" a distance of 89.41 feet, said curve being subtended by a chord which bears North 85°38'30" East 88.76 feet to the beginning of a reverse curve concave to the southeast having a radius of 1,185.00 feet; thence northeasterly along said curve, through a central angle of 05°03'16" a distance of 104.54 feet, said curve being subtended by a chord which bears North 76°15'21" East 104.51 feet; thence South 22°35'42" East 11.47 feet; thence North 67°24'18" East 15.00 feet; thence North 22°35'42" West 8.35 feet to the beginning of a non-tangent curve concave to the southeast having a radius of 1,185.00 feet, from which a radial line bears North 10°28'34" West; thence northeasterly along said curve, through a central angle of 08°29'43" a distance of 175.70 feet, said curve being subtended by a chord which bears North 83°46'18" East 175.54 feet to the beginning of a reverse curve concave to the northwest having a radius of 515.00 feet; thence northeasterly along said curve, through a central angle of 11°13'43" a distance of 100.93 feet, said curve being subtended by a chord which bears North 82°24'18" East 100.77 feet to the beginning of a compound curve concave to the northwest having a radius of 140.00 feet; thence northeasterly along said curve, through a central angle of 23°28'50" a distance of 57.37 feet, said curve being subtended by a chord which bears North 65°03'02" East 56.97 feet to the easterly boundary of said parcel containing 96,171 square feet more or less.

See Exhibit 'B-2' attached hereto and made a part here of.

-End of Description-

The purpose of this description is to describe that portion of said parcel as an easement for road, multi-use trail and drainage purposes.

Note: The basis of bearings for this description is Grid North, California Coordinate System of 1983, Zone II, as defined in Chapter 611, Sections 8801-8819 of the State Resources Code. All distances are grid distances. To convert to ground distances, divide all distances by 0.999624.

Philip R. Mosbacher, P.L.S. 7189

Date

Exhibit 'B-2'

Situate in Northwest One—Quarter of Section 20, T. 12 N., R. 18 E., M.D.M. County of El Dorado, State of California Scale 1" = 100'

PARCEL CURVE DATA					
SEGMENT	RADIUS	LENGTH	DELTA	CH. BEARING	CH. DISTANCE
C45	985.00'	108.06	06"17"08"	N87'10'49"E	108.00'
C46	185.00	45.10'	13'58'03"	S82'41'36"E	44.99'
C47	115.00'	70.43	35'05'19"	N86'44'46"E	69.33'
C48	60.00	30.45	29'04'27"	N83*01'04"E	30.12'

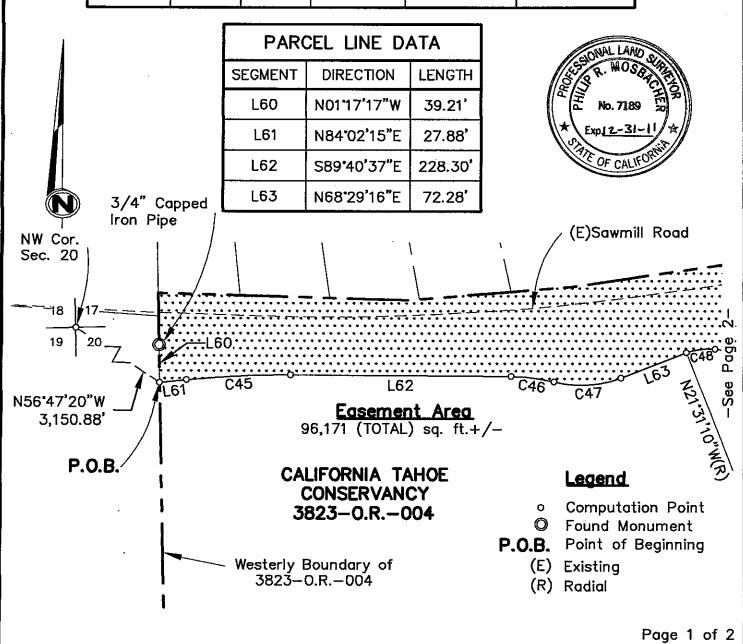


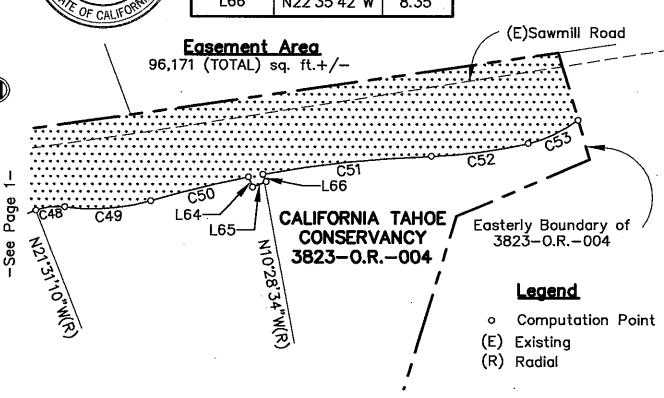
Exhibit 'B-2'

Situate in Northwest One—Quarter of Section 20, T. 12 N., R. 18 E., M.D.M. County of El Dorado, State of California Scale 1" = 100'

	PARCEL CURVE DATA				
SEGMENT	RADIUS	LENGTH	DELTA	CH. BEARING	CH. DISTANCE
C48	60.00	30.45	29'04'27"	N83'01'04"E	30.12
C49	215.00'	89.41'	23'49'35"	N85'38'30"E	88.76'
C50	1,185.00	104.54	05'03'16"	N76"15'21"E	104.51
C51	1,185.00	175.70	08'29'43"	N83'46'18"E	175.54
C52	515.00	100.93	11"13'43"	N82'24'18"E	100.77
C53	140.00'	57.37	23'28'50"	N65'03'02"E	56.97



PARCEL LINE DATA				
SEGMENT	DIRECTION	LENGTH		
L64	S22'35'42"E	11.47		
L65	N67'24'18"E	15.00'		
L66	N22'35'42"W	8.35		



Page 2 of 2

Exhibit C-1

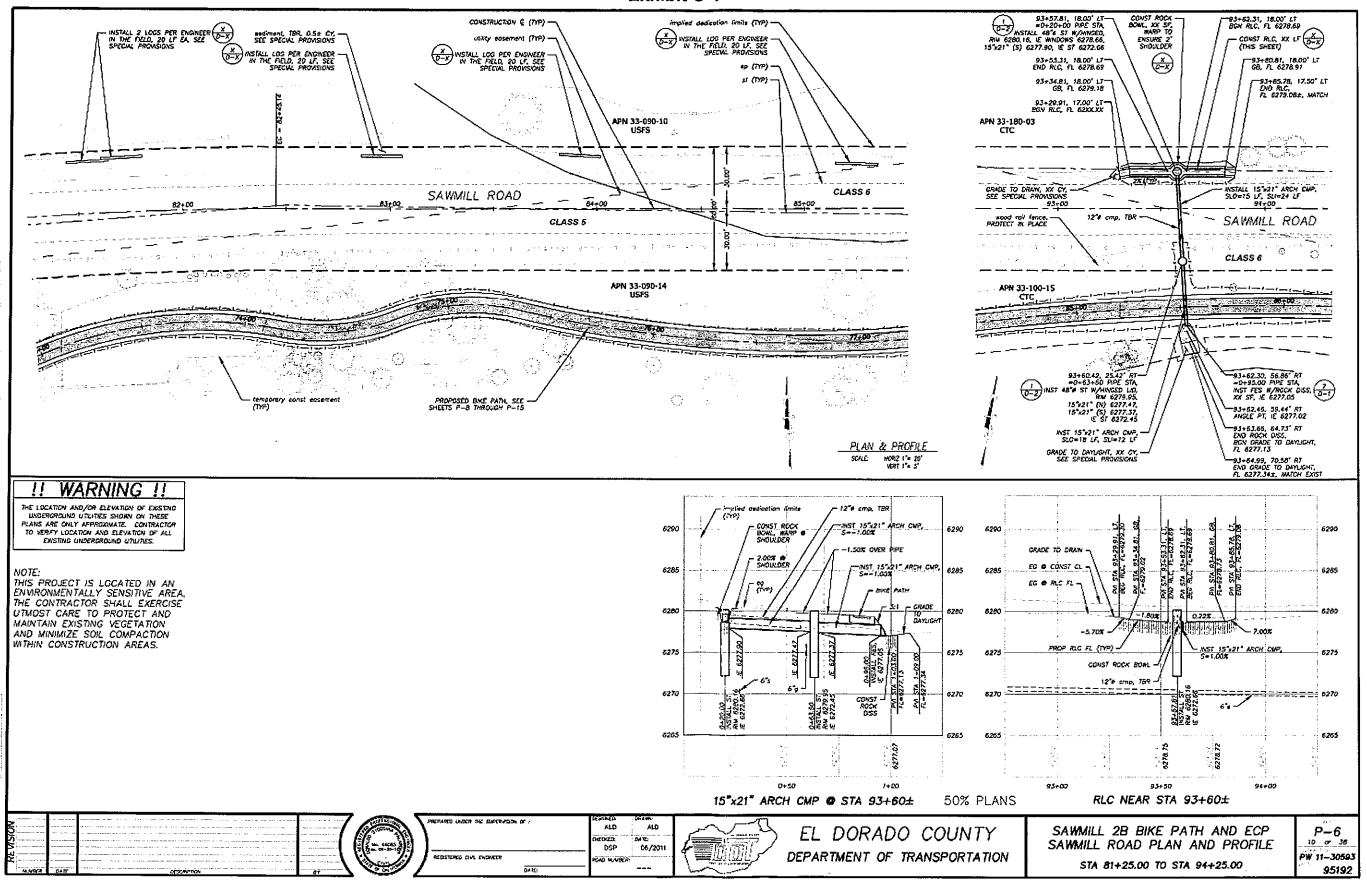


Exhibit C-2

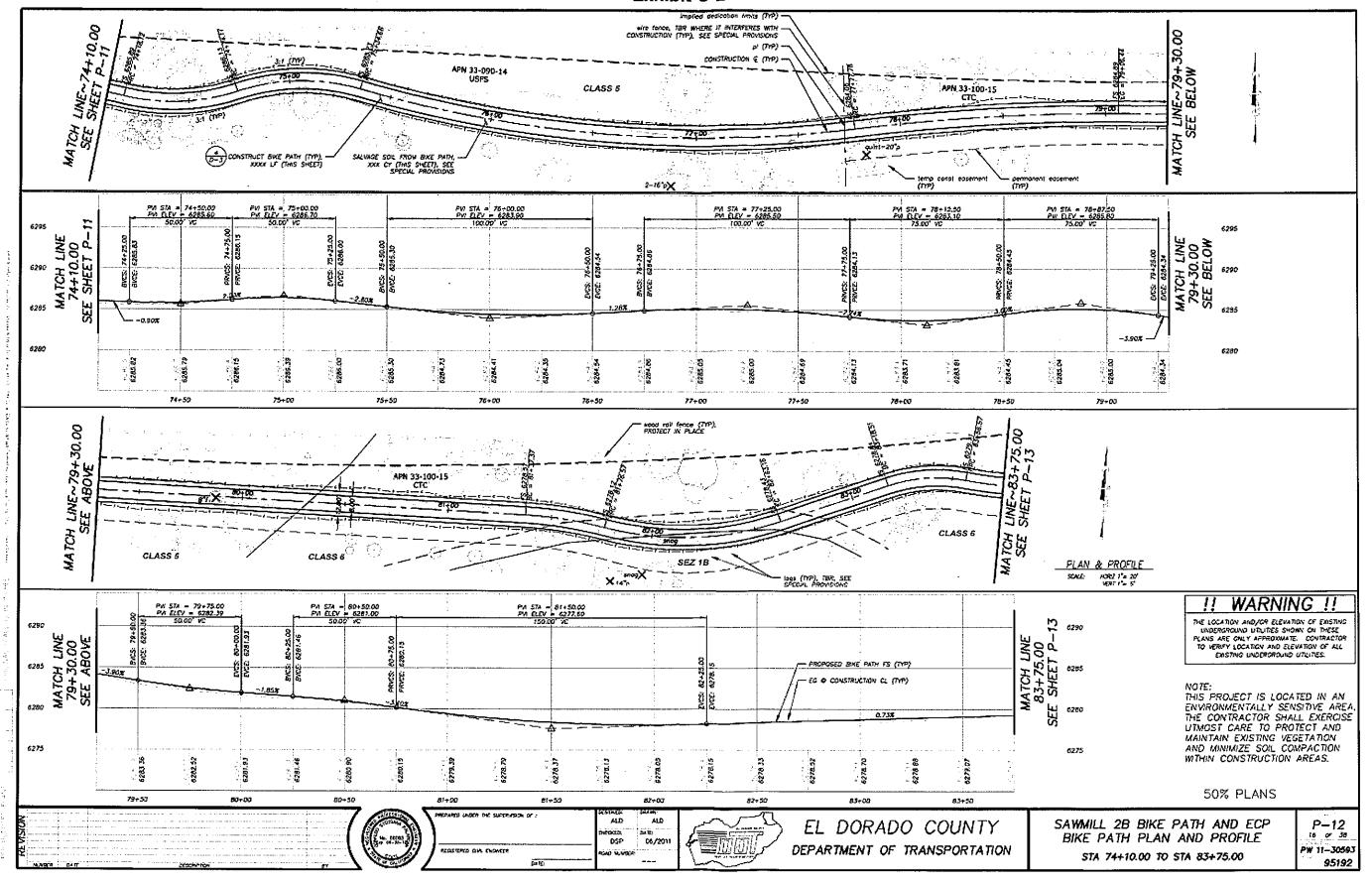


Exhibit C-3

