Project#: 72304

Escrow#: 205-14091

EASEMENT ACQUISITION AGREEMENT FOR PUBLIC PURPOSES

This Agreement ("Agreement") is made by and between THE COUNTY OF EL DORADO, a

political subdivision of the State of California ("County"), and ROBERT D. MEADER AND

PATRICIA A. MEADER, HUSBAND AND WIFE AS JOINT TENANTS referred to herein as

("Sellers"), with reference to the following facts:

RECITALS

A. Sellers own that certain real property located in El Dorado County, California, a legal

description of which is attached hereto, as Exhibit A (the "Property").

B. County desires to purchase an interest in the Property as a Drainage Easement, as described

and depicted in Exhibit B, and the exhibits thereto, and a Temporary Construction Easement,

as described and depicted in Exhibit C, and the exhibits thereto, which are attached hereto and

referred to hereinafter as "the Easements", on the terms and conditions herein set forth.

NOW, THEREFORE, in consideration of the mutual covenants and conditions herein contained,

the parties hereto agree as follows:

AGREEMENT

1. ACQUISITION

Sellers hereby agree to sell to County, and County, upon approval by Board of Supervisors, hereby

agrees to acquire from Sellers, the Easements, as described and depicted in the attached Exhibit B,

and the exhibits thereto, which are attached hereto and hereby incorporated by reference and made a

part hereof.

2. <u>JUST COMPENSATION</u>

The just compensation for the Easements are in the amount of \$1,071.13 for the Drainage Easement

and \$258.50 for the Temporary Construction Easement for a total amount of \$1,329.63 rounded to

Seller's Initials Hy Rou

12-1264 B 1 of 27

Project#: 72304

Escrow#: 205-14091

\$1,400.00 (One-Thousand Four-Hundred Dollars, exactly). Sellers and County hereby

acknowledge that the fair market value of the easements are \$1,400.00.

3. ESCROW

The acquisition of the Easements shall be consummated by means of Escrow No. 205-14091 for

APN 071-500-30-10 which has been opened at Placer Title Company ("Escrow Holder"), 3860 El

Dorado Hills Blvd. #502, El Dorado Hills, CA 95762; Attention: Becky Slak. This Agreement

shall, to the extent possible, act as escrow instructions. The parties shall execute all further escrow

instructions required by Escrow Holder. All such further escrow instructions, however, shall be

consistent with this Agreement, which shall control. The "Close of Escrow" is defined to be the

recordation of the Easements. Sellers and County agree to deposit in escrow all instruments,

documents, and writings identified or reasonably required to close escrow. The escrow must be

closed no later than November 30, 2012, unless the closing date is extended by mutual agreement of

the parties pursuant to the terms of this Agreement.

4. ESCROW AND OTHER FEES

County shall pay:

A. The Escrow Holder's fees; and

B. Recording fees, if applicable; and

C. The premium for the policy of title insurance, if applicable; and

D. Documentary transfer tax, if any; and

E. All costs of executing and delivering the Easements; and

F. All costs of any partial reconveyances of deeds of trust, if any.

5. TITLE

Sellers shall, by Grant of Drainage Easement and Temporary Construction Easement, grant to

2

Seller's Initials

Project#: 72304 Escrow#: 205-14091

County the Easements, free and clear of title defects, liens, and encumbrances that would render the

Easements unsuitable for their intended purpose, as outlined herein.

6. WARRANTIES

Sellers warrant that:

A. Sellers own the Property free and clear of all liens, licenses, claims, encumbrances,

easements, and encroachments on the Property from adjacent properties, encroachments by

improvements on the Property onto adjacent properties, and rights of way of any nature, not

disclosed by the public record.

B. Sellers have no knowledge of any pending litigation involving the Property.

C. Sellers have no knowledge of any violations of, or notices concerning defects or

noncompliance with, any applicable code statute, regulation, or judicial order pertaining to

the Property.

D. All warranties, covenants, and other obligations described in this Agreement section and

elsewhere in this Agreement shall survive delivery of the Easements.

7. POSSESSION

It is agreed and confirmed by the parties hereto that notwithstanding other provisions in this

Agreement, the right to possession and use of the Easements by the County or County's contractors

or authorized agents, for the purpose of performing activities related to and incidental to the

construction of improvements to the Northside School Class I Bike Path - Phase 1 Project #72304

(Project), inclusive of the right to remove and dispose of any existing improvements, shall

commence upon the last date of execution of this Agreement by Sellers and County. The amount of

the just compensation shown in Section 2 herein includes, but is not limited to, full payment for

3

such possession and use, including damages, if any, from said date.

Seller's Initials Rom

12-1264 B 3 of 27

Project#: 72304

Escrow#: 205-14091

8. WAIVER OF AND RELEASE OF CLAIMS

This Agreement is full consideration for all claims and damage that Sellers may have relating to the

public project for which the Easements are conveyed and purchased, and Sellers hereby waive any

and all claims of Sellers relating to said project that may exist on the date of this Agreement.

9. CONSTRUCTION CONTRACT WORK

County or County's contractors or authorized agents shall, at the time of construction, perform the

following construction work on the Sellers's remaining property:

A. County or County contractor or authorized agent will remove any trees, stumps,

shrubs, or landscape improvements in conflict with the proposed improvements to be

constructed. Any trees that are 4 inches in diameter or greater will be removed and placed

within the new property line for Sellers to use as firewood.

All work done under this Agreement shall conform to all building, fire and sanitary laws,

ordinances, and regulations relating to such work, and shall be done in a good and workmanlike

manner. All structures, improvements or other facilities, when removed and relocated, or

reconstructed by County, shall be left in as good a condition as found.

10. AGREEMENT DECLARING RESTRICTIVE COVENANTS (ADRC)

Sellers acknowledges that County will use federal funds for the acquisition of the land rights for this

Project. County has entered into a Master Agreement, Administering Agency - State Agreement for

Federal Aid Projects, Agreement No. 03-5925R, Effective February 13, 2007. County has agreed to

comply with the terms and conditions of that Agreement, which include compliance with all Fair

Employment Practices and with Nondiscrimination Assurances as are contained in said Master

Agreement, including the addition of certain covenants as contained in the Easement Deeds being

conveyed by Sellers, and as shown in Exhibit B and C and the exhibits thereto, attached hereto and

4

Seller's Initials

12-1264 B 4 of 27

Project#: 72304

Escrow#: 205-14091

incorporated by reference herein.

11. PERMISSION TO ENTER FOR CONSTRUCTION PURPOSES

Permission is hereby granted to County, the County's contractor or its authorized agent to enter

Sellers's Property, (Assessor's Parcel Number 071-500-30) where necessary to perform the

replacement and/or reconstruction as described in Section 9 of this Agreement.

12. COUNTERPARTS

This Agreement may be executed in one or more counterparts, each of which shall be an original

and all of which together shall constitute one and the same instrument.

13. REAL ESTATE BROKER

Sellers have not employed a broker or sales agent in connection with the sale of the Easements, and

Sellers shall indemnify, defend and hold the County free and harmless from any action or claim

arising out of a claimed agreement by Sellers to pay any commission or other compensation to any

broker or sales agent in connection with this transaction.

14. ITEMS TO BE DELIVERED AT CLOSE OF ESCROW

A. Sellers shall execute and deliver to Escrow Holder the Easements prior to the Close of

Escrow, for delivery to the County at Close of Escrow.

B. County shall deliver to Escrow Holder prior to the Close of Escrow, for delivery or

disbursement at Close of Escrow, funds in an amount equal to those shown in Section 2,

together with County's Certificates of Acceptance to be attached to and recorded with the

Easements.

C. Escrow Holder shall:

(i) Record the Easements described and depicted in Exhibit B and C, and the

exhibits thereto, together with County's Certificates of Acceptance.

5

Seller's Initials

12-1264 B 5 of 27

Project#: 72304

Escrow#: 205-14091

(ii) Deliver the just compensation to Sellers.

14. TIME IS OF THE ESSENCE

Time is of the essence to this Agreement. This Agreement may not be extended, modified, altered,

or changed except in writing, signed by County and Sellers.

15. BEST EFFORTS

County and Sellers shall act in good faith and use their best efforts after the effective date hereof to

ensure that their respective obligations hereunder are fully and punctually performed. County and

Sellers shall perform any further acts and execute and deliver any other documents or instruments

that may be reasonably necessary to carry out the provisions of this Agreement.

16. NOTICES

All communications and notices required or permitted by this Agreement shall be in writing and

shall be deemed to have been given on the earlier of the date when actually delivered to Sellers or

County by the other or three (3) days after being deposited in the United States mail, postage

prepaid, and addressed as follows, unless and until either of such parties notifies the other in

6

accordance with this paragraph of a change of address:

SELLERS:

Robert and Patricia Meader

PO BOX 250 Cool, CA 95614

COUNTY:

County of El Dorado

Board of Supervisors

Attention: Clerk of the Board

330 Fair Lane

Placerville, CA 95667

Seller's Initials

12-1264 B 6 of 27

Project#: 72304

Escrow#: 205-14091

COPY TO: **County of El Dorado**

Department of Transportation

Attn: R/W Unit 2850 Fairlane Court Placerville, CA 95667

17. BINDING EFFECT

This Agreement shall be binding on and inure to the benefit of the parties to this Agreement, their

heirs, personal representatives, successors, and assigns except as otherwise provided in this

Agreement.

18. GOVERNING LAW

This Agreement and the legal relations between the parties shall be governed by and construed in

accordance with the laws of the State of California.

19. HEADINGS

The headings of the articles and sections of this Agreement are inserted for convenience only. They

do not constitute part of this Agreement and shall not be used in its construction.

20. WAIVER

The waiver by any party to this Agreement of a breach of any provision of this Agreement shall not

be deemed a continuing waiver or a waiver of any subsequent breach of that or any other provision

of this Agreement.

21. ATTORNEY'S FEES

In any action or proceeding at law or in equity brought to enforce any provision of this Agreement,

the prevailing party shall be entitled to all reasonable attorney's fees, costs, and expenses incurred

in said action or proceeding.

22. LEASE WARRANTY PROVISION

Sellers warrant that there are no oral or written leases on all or any portion of the Property

7

12-1264 B 7 of 27

Project#: 72304

Escrow#: 205-14091

exceeding a period of one month.

23. EFFECTIVE DATE

This Agreement shall be subject to the approval of the County's Board of Supervisors after due notice and in accordance with the provisions of applicable law.

24. ENTIRE AGREEMENT

This Agreement constitutes the entire agreement between the parties pertaining to the subject matter hereof. No amendment, supplement, modification, waiver, or termination of this Agreement shall be binding unless executed in writing by the party to be bound thereby.

ROBERT D. MEADER AND PATRICIA A. MEADER, HUSBAND AND WIFE AS JOINT

TENANTS		01/2
Date:	By:	Robert D. Meader
Date: 10.2-12	By:	Patricia A. Meader
COUNTY OF EL DORADO:		
Date:	By:	,Chair
		Board of Supervisors
ATTEST: Terri Daly Acting Clerk of the Board of Supervisors		
By:		

Seller's Initials RM

EXHIBIT "A" LEGAL DESCRIPTION

THE LAND DESCRIBED HEREIN IS SITUATED IN THE STATE OF CALIFORNIA, COUNTY OF EL DORADO, UNINCORPORATED AREA, AND IS DESCRIBED AS FOLLOWS:

ALL THAT PORTION OF SECTION 18, TOWNSHIP 12 NORTH, RANGE 9 EAST, M.D.B.&M., DESCRIBED AS FOLLOWS:

BEGINNING AT A POINT FROM WHICH THE EAST QUARTER CORNER OF SAID SECTION 18, BEARS NORTH 82 DEG 50' EAST 363.82 FEET; NORTH 30 DEG 53' 10" EAST 1016.44 FEET AND NORTH 88 DEG 37' 30" EAST 199.13 FEET; THENCE FROM SAID POINT OF BEGINNING NORTH 82 DEG 50' EAST 363.82 FEET; THENCE ALONG A FENCE LINE SOUTH 30 DEG 53' 10" WEST 1014.77 FEET, THE SOUTHEAST CORNER, A CORNER FENCE POST ON THE NORTHERLY SIDE OF STATE HIGHWAY COOL TO GEORGETOWN; THENCE ALONG FENCE ON NORTHERLY SIDE OF SAID HIGHWAY SOUTH 74 DEG 51' WEST 173.34 FEET; THENCE SOUTH 80 DEG 47' WEST 20.16 FEET; THENCE LEAVING SAID FENCE LINE NORTH 21 DEG 39' 45" EAST 940.48 FEET TO THE POINT OF BEGINNING.

EXCEPTING THEREFROM ALL THAT PORTION THEREOF DESCRIBED IN DEED TO THE STATE OF CALIFORNIA RECORDED FEBRUARY 3, 1958 IN BOOK 425 AT PAGE 198 OF OFFICIAL RECORDS OF EL DORADO COUNTY.

A.P.N. 071-500-30-100

PRE.LEGAL

EXHIBIT "B"

RECORDING REQUESTED BY AND WHEN RECORDED RETURN TO:

El Dorado County Board of Supervisors 330 Fair Lane

Placerville, CA 95667 APN: 071-500-30

Above section	for	Dagardar's	11073
Above section	юг	Recorder s	use

Mail Tax Statements to above. Exempt from Documentary Transfer Tax Per Revenue and Taxation Code 11922

GRANT OF DRAINAGE EASEMENT

FOR VALUABLE CONSIDERATION, receipt of which is hereby acknowledged, ROBERT D. MEADER AND PATRICIA A. MEADER, HUSBAND AND WIFE AS JOINT TENANTS, hereinafter referred to as "Grantor", grants to the COUNTY OF EL DORADO, a political subdivision of the State of California, a drainage easement for construction and maintenance of drainage facilities together with any and all appurtenances appertaining thereto, over, under, upon, and across a portion of all that certain real property situate in the unincorporated area of the County of El Dorado, State of California,

DESCRIBED IN EXHIBIT 'A' AND DEPICTED IN EXHIBIT 'B' ATTACHED HERETO AND MADE A PART HEREOF, WHICH DESCRIPTION IS BY THIS REFERENCE INCORPORATED HEREIN.

TO HAVE AND TO HOLD said lands and interests therein unto COUNTY OF EL DORADO and its successors forever, subject, however, to the covenant, conditions, restrictions and reservations herein contained as follows, which will remain in effect for the period during which the real property or structures are used for a purpose for which federal financial assistance is extended or for another purpose involving the provision of similar services or benefits and shall be binding on COUNTY OF EL DORADO, its successors and assigns.

COUNTY OF EL DORADO, does hereby covenant and agree as a covenant running with the land for itself, successors and assigns, that

- (a) no person shall on the grounds of race, color, sex, national origin, religion, age or disability, be excluded from participation in, be denied the benefits of, or be otherwise subjected to discrimination with regard to any facility located wholly or in part on, over, or under such lands hereby conveyed; and
- (b) COUNTY OF EL DORADO shall use the lands and interests in land so conveyed, in compliance with all requirements imposed by or pursuant to Title 49, Code of Federal Regulations, Department of Transportation, Subtitle A, Office of the Secretary, Part 21, Non-discrimination in federally-assisted programs of the Department of Transportation Effectuation of Title VI of the Civil Rights Act of 1964, and as Regulations may be amended; and

EXHIBIT "B"

(c) in the event of breach of any of the above-mentioned nondiscrimination conditions, and only after determination that it is necessary in order to effectuate the purposes of Title VI of the Civil Rights Act of 1964, the U.S. Department of Transportation shall have a right to re-enter said lands and facilities on said land, and the above-described land and facilities shall thereon revert to and vest in and become the absolute property of the U.S. Department of Transportation and its assigns as such interest existed upon COUNTY OF EL DORADO's acquisition.

	ITNESS WHEREOF, Grantor has herein subscribed their names on this
	NTOR: ROBERT D. MEADER AND PATRICIA A. MEADER, HUSBAND WIFE AS JOINT TENANTS
Ву:	ROBERT D. MEADER
Ву:	PATRICIA A. MEADER

Notary Acknowledgements Follow

Exhibit 'A' (36166-2)

All that certain real property situate in the Southeast One-Quarter of Section 18, Township 12 North, Range 9 East, M.D.M., El Dorado County, State of California, being a portion of that particular parcel described in that certain document filed in Book 1543 at Page 38, official records said county and state more particularly described as follows:

Beginning on the northerly right of way of State Highway 193, said county and state, at the southeast corner of sald parcel and the beginning of a non-tangent curve to the left having a radius of 10,048.51 feet; thence along said curve and said right of way through a central angle of 00° 32' 30" an arc length of 94.98 feet, said curve being subtended by a chord which bears South 81° 04' 34" West of 94.98 feet; thence leaving said right of way North 09° 11' 41" West 5.00 feet; thence North 77° 34' 38" East 82.76 feet to the beginning of a non-tangent curve to the right having a radius of 10,058.51 feet; thence along said curve through a central angle of 00° 07' 00" an arc length of 20.50 feet, said curve being subtended by a chord which bears North 81° 20' 04" East 20.50 feet to the easterly boundary of said parcel; thence along said easterly boundary South 30° 12' 39" West 12.84 feet to the POINT OF BEGINNING. Containing 779 square feet more or less. See Exhibit 'B', attached hereto and made a part hereof.

END OF DESCRIPTION

The basis of bearing for this description is CCS Zone 2 NAD83 grid north. All distances shown are grid distances. Divide distances by 0.9998518 to obtain ground distances

The purpose of this description is to describe that portion of said parcel as an easement for drainage purposes.

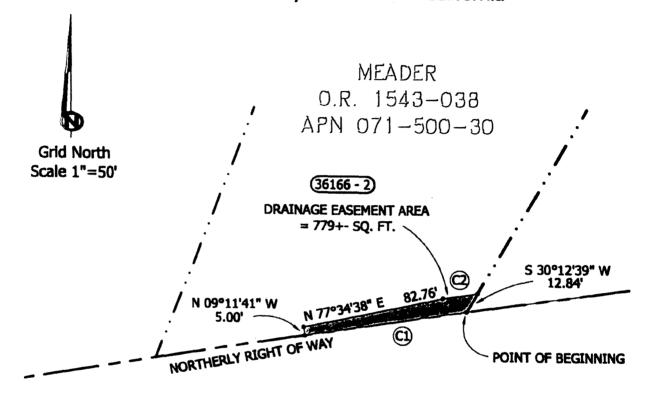
Loren A. Massaro

P.L.S. 8117

Dated: 00.21.2012

EXHIBIT 'B'

Situate in the Southeast One-Quarter of Section 18
Township 12 North, Range 9 East, M.D.M.
El Dorado County State of California



HIGHWAY 193

- C1) $R = 10,048.51 \Delta = 00^{\circ} 32' 30" L = 94.98' CH = S 81^{\circ} 04' 34" W 94.98' (Non-tangent)$
- $R = 10,058.51 \Delta = 00^{\circ} 07' 00" L = 20.50'$ CH = N 81° 20' 04" E 20.50' (Non-tangent)



EXHIBIT "C"

RECORDING REQUESTED BY AND WHEN RECORDED MAIL TO:
County of El Dorado
Department of Transportation
Board of Supervisors
330 Fair Lane
Placerville, CA 95667

Placerville, CA 95667 APN: 071-500-30-10

Project: Northside School Class Bike Path Project

SPACE ABOVE THIS LINE FOR RECORDERS USE ONLY

TEMPORARY CONSTRUCTION EASEMENT

ROBERT D. MEADER AND PATRICIA A. MEADER, HUSBAND AND WIFE AS JOINT TENANTS, hereinafter referred to as "Grantor", grant to the COUNTY OF EL DORADO, a political subdivision of the State of California, hereinafter referred to as "Grantee", a temporary construction easement over, upon, and across a portion of that real property in the unincorporated area of the County of El Dorado, State of California, described as:

See Exhibits "A1" and "B1" attached hereto and by reference is made a part hereof.

This temporary construction easement is granted under the express conditions listed below:

- 1. In consideration of \$258.50 (TWO HUNDRED FIFTY EIGHT DOLLARS AND 50/100) and other good and valuable consideration, the receipt and sufficiency of which is hereby acknowledged, Grantor does hereby Grant to Grantee an easement for temporary construction over and across those identified portions of the Grantor parcel.
- 2. Grantor represents and warrants that they are the owner of the property described in Exhibit A and depicted on the map in Exhibit B attached hereto and made a part hereof, and that Grantor has the exclusive right to grant the temporary construction easement.
- 3. This temporary construction easement is necessary for the purpose of constructing the Northside School Class I Bike Path Phase 1 (SR 193) Project #72304 (Project). Specifically, this temporary construction easement shall allow Grantee or its agents, employees, and contractors the right of ingress and egress as may be reasonably necessary for construction purposes, inclusive of such repairs, replacements, and removals as may be from time to time required as well as for other purposes incidental to construction of the project, including any staging, stockpiling, and parking of construction vehicles or equipment. This temporary construction easement shall not be revoked and shall not expire until the recordation of the Notice of Completion of the Project. Included within this temporary construction easement is the right of

EXHIBIT "C"

ingress and egress of Grantee, its agents, employees, and contractors for warranty repairs and the correction of defects in the work within the first year following completion of construction. This right during the one-year warranty period survives the expiration of this easement.

- 4. Compensation under this temporary construction easement covers the construction period estimated to be 24 (Twenty-Four) months of construction, together with the one-year warranty period. In the event that construction of the Project is not completed within 24 (Twenty-Four) months of commencement of construction, Grantor shall be entitled to additional compensation as follows: For each month thereafter, the sum of \$10.44 (Ten Dollars and Fourty Four Cents) monthly will be paid to the Grantor, until construction is completed.
- 5. Grantee agrees to indemnify and hold harmless Grantor from and against any liability arising out of the entry onto the property by Grantee or its agents, employees, and contractors during the term of this temporary construction easement. In the event of property damage, Grantee, at its sole option, may either repair the damage or pay the estimated costs for the repair.

ROBERT D. MEADER AND PATRICIA A. MEADER, HUSBAND AND WIFE AS JOINT TENANTS

Executed on:, 2		2012
Ву:	Robert D. Meader	
Ву:	Patricia A. Meader	

(A Notary Public Must Acknowledge All Signatures)

Exhibit 'A1' (36166-1)

All that certain real property situate in the Southeast One-Quarter of Section 18, Township 12 North, Range 9 East, M.D.M., El Dorado County, State of California, being a portion of that particular parcel described in that certain document filed in Book 1543 at Page 38, official records said county and state more particularly described as follows:

Beginning on the northerly right of way of State Highway 193, said county and state, at the southwest corner of said parcel; thence from said POINT OF BEGINNING along the westerly boundary of said parcel North 21° 02′ 31″ East 11.63 feet to the beginning of a non-tangent curve to the right having a radius of 10,058.51 feet; thence leaving said westerly line, along said curve through a central angle of 00° 15′ 04, an arc length of 44.11 feet, said curve being subtended by a chord which bears North 80° 28′ 08″ East 44.11 feet; thence South 09° 24′ 20″ East 10.00 feet to said northerly right of way and the beginning of a non-tangent curve to the left having a radius of 10,048.51 feet; thence along said right of way and said curve through a central angle of 00° 17′ 06″ an arc length of 50.00 feet, said curve being subtended by a chord which bears South 80° 27′ 07″ West 50.00′ to the POINT OF BEGINNING. Containing 470 square feet more or less. See Exhibit 'B1', attached hereto and made a part hereof.

END OF DESCRIPTION

The basis of bearing for this description is CCS Zone 2 NAD83 grid north. All distances shown are grid distances. Divide distances by 0.9998518 to obtain ground distances

The purpose of this description is to describe that portion of said parcel as an easement for construction purposes.

Loren A. Massaro

PIS 8117

Dated: 08.21.2012

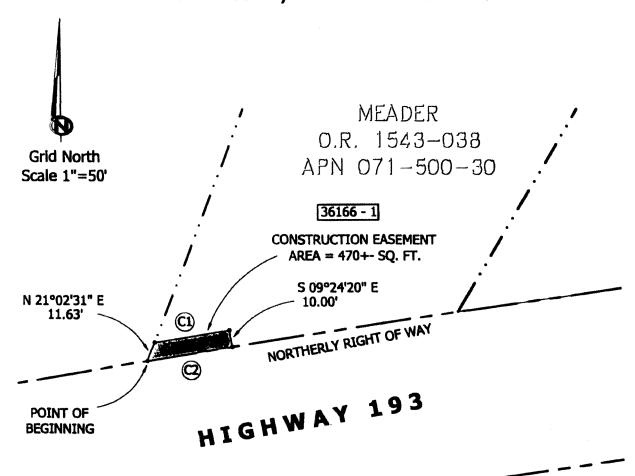
No. 8117

Bep. 12-31-12

A Control of California

EXHIBIT 'B1'

Situate in the Southeast One-Quarter of Section 18
Township 12 North, Range 9 East, M.D.M.
El Dorado County State of California



- (1) R = 10,058.51 Δ = 00° 15' 04" L = 44.11' CH = N 80° 28' 08" E 44.11' (Non-tangent)
- (2) $R = 10,048.51 \Delta = 00^{\circ} 17' 06" L = 50.00'$ $CH = S 80^{\circ} 27' 07" W 50.00' (Non-tangent)$



RECORDING REQUESTED BY AND WHEN RECORDED RETURN TO: El Dorado County Board of Supervisors 330 Fair Lane Placerville, CA 95667 APN: 071-500-30

Above section for Recorder's use

Mail Tax Statements to above.

Exempt from Documentary Transfer Tax
Per Revenue and Taxation Code 11922

GRANT OF DRAINAGE EASEMENT

FOR VALUABLE CONSIDERATION, receipt of which is hereby acknowledged, ROBERT D. MEADER AND PATRICIA A. MEADER, HUSBAND AND WIFE AS JOINT TENANTS, hereinafter referred to as "Grantor", grants to the COUNTY OF EL DORADO, a political subdivision of the State of California, a drainage easement for construction and maintenance of drainage facilities together with any and all appurtenances appertaining thereto, over, under, upon, and across a portion of all that certain real property situate in the unincorporated area of the County of El Dorado, State of California,

DESCRIBED IN EXHIBIT 'A' AND DEPICTED IN EXHIBIT 'B' ATTACHED HERETO AND MADE A PART HEREOF, WHICH DESCRIPTION IS BY THIS REFERENCE INCORPORATED HEREIN.

TO HAVE AND TO HOLD said lands and interests therein unto COUNTY OF EL DORADO and its successors forever, subject, however, to the covenant, conditions, restrictions and reservations herein contained as follows, which will remain in effect for the period during which the real property or structures are used for a purpose for which federal financial assistance is extended or for another purpose involving the provision of similar services or benefits and shall be binding on COUNTY OF EL DORADO, its successors and assigns.

COUNTY OF EL DORADO, does hereby covenant and agree as a covenant running with the land for itself, successors and assigns, that

- (a) no person shall on the grounds of race, color, sex, national origin, religion, age or disability, be excluded from participation in, be denied the benefits of, or be otherwise subjected to discrimination with regard to any facility located wholly or in part on, over, or under such lands hereby conveyed; and
- (b) COUNTY OF EL DORADO shall use the lands and interests in land so conveyed, in compliance with all requirements imposed by or pursuant to Title 49, Code of Federal Regulations, Department of Transportation, Subtitle A, Office of the Secretary, Part 21, Non-discrimination in federally-assisted programs of the Department of Transportation Effectuation of Title VI of the Civil Rights Act of 1964, and as Regulations may be amended; and

purposes of Title VI of the Civil Rights Act of 1964, the U.S. Department of Transportation shall have a right to re-enter said lands and facilities on said land, and the above-described land and facilities shall thereon revert to and vest in and become the absolute property of the U.S. Department of Transportation and its assigns as suclinterest existed upon COUNTY OF EL DORADO's acquisition.		
	ITNESS WHEREOF, Grantor has herein subscribed their names on this, 2012.	
	NTOR: ROBERT D. MEADER AND PATRICIA A. MEADER, HUSBAND WIFE AS JOINT TENANTS	
By:	ROBERT D. MEADER	
Ву:	PATRICIA A. MEADER	
Notary Acknowledgements Follow		

(c) in the event of breach of any of the above-mentioned nondiscrimination

conditions, and only after determination that it is necessary in order to effectuate the

Exhibit 'A' (36166-2)

All that certain real property situate in the Southeast One-Quarter of Section 18, Township 12 North, Range 9 East, M.D.M., El Dorado County, State of California, being a portion of that particular parcel described in that certain document filed in Book 1543 at Page 38, official records said county and state more particularly described as follows:

Beginning on the northerly right of way of State Highway 193, said county and state, at the southeast corner of sald parcel and the beginning of a non-tangent curve to the left having a radius of 10,048.51 feet; thence along said curve and said right of way through a central angle of 00° 32' 30" an arc length of 94.98 feet, sald curve being subtended by a chord which bears South 81° 04' 34" West of 94.98 feet; thence leaving said right of way North 09° 11' 41" West 5.00 feet; thence North 77° 34' 38" East 82.76 feet to the beginning of a non-tangent curve to the right having a radius of 10,058.51 feet; thence along said curve through a central angle of 00° 07' 00" an arc length of 20.50 feet, sald curve being subtended by a chord which bears North 81° 20' 04" East 20.50 feet to the easterly boundary of said parcel; thence along said easterly boundary South 30° 12' 39" West 12.84 feet to the POINT OF BEGINNING. Containing 779 square feet more or less. See Exhibit 'B', attached hereto and made a part hereof.

END OF DESCRIPTION

The basis of bearing for this description is CCS Zone 2 NAD83 grid north. All distances shown are grid distances. Divide distances by 0.9998518 to obtain ground distances

The purpose of this description is to describe that portion of said parcel as an easement for drainage purposes.

Loren A. Massaro

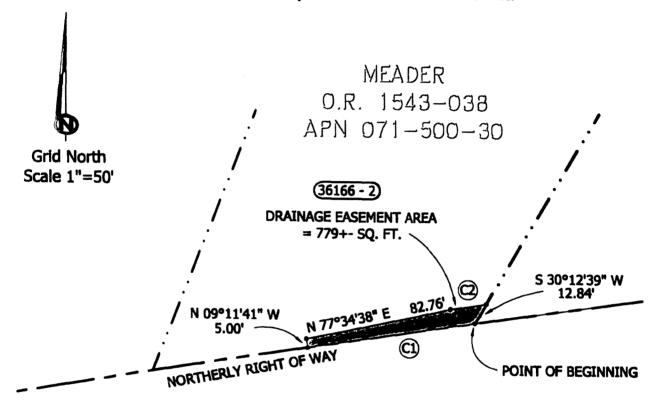
P.L.S. 8117

Dated: 10.21.2012

No. 8117 Exp. 12-31-*17*2

EXHIBIT 'B'

Situate in the Southeast One-Quarter of Section 18
Township 12 North, Range 9 East, M.D.M.
El Dorado County State of California



HIGHWAY 193

- C1 R = 10,048.51 Δ = 00° 32' 30" L = 94.98' CH = S 81° 04' 34" W 94.98' (Non-tangent)
- R = 10,058.51 Δ = 00° 07' 00" L = 20.50' CH = N 81° 20' 04" Ε 20.50' (Non-tangent)



RECORDING REQUESTED BY AND WHEN RECORDED, RETURN TO: County of El Dorado Board of Supervisors 330 Fair Lane Placerville, CA 95667

CERTIFICATE OF ACCEPTANCE

dated, 2012, from ROE	property conveyed by the Drainage Easement BERT D. MEADER AND PATRICIA A. S JOINT TENANTS, is hereby accepted by			
order of the County of El Dorado Board of Supervisors and the grantee consents to the recordation thereof by its duly authorized officer.				
APN: 071-500-30				
Dated this day of	, 2012.			
	COUNTY OF EL DORADO			
Ву:	Chair			
	, Chair Board of Supervisors			
ATTEST:				
Terri Daly, Acting Clerk of the Board				
By:				

RECORDING REQUESTED BY AND WHEN RECORDED MAIL TO: County of El Dorado Department of Transportation Board of Supervisors 330 Fair Lane Placerville, CA 95667

APN: 071-500-30

Project: Northside School Class Bike Path Project

SPACE ABOVE THIS LINE FOR RECORDERS USE ONLY

TEMPORARY CONSTRUCTION EASEMENT

ROBERT D. MEADER AND PATRICIA A. MEADER, HUSBAND AND WIFE AS JOINT TENANTS, hereinafter referred to as "Grantor", grant to the COUNTY OF EL DORADO, a political subdivision of the State of California, hereinafter referred to as "Grantee", a temporary construction easement over, upon, and across a portion of that real property in the unincorporated area of the County of El Dorado, State of California, described as:

See Exhibits "A1" and "B1" attached hereto and by reference is made a part hereof.

This temporary construction easement is granted under the express conditions listed below:

- In consideration of \$258.50 (TWO HUNDRED FIFTY EIGHT DOLLARS AND 50/100) and other good and valuable consideration, the receipt and sufficiency of which is hereby acknowledged, Grantor does hereby Grant to Grantee an easement for temporary construction over and across those identified portions of the Grantor parcel.
- 2. Grantor represents and warrants that they are the owner of the property described in Exhibit A and depicted on the map in Exhibit B attached hereto and made a part hereof, and that Grantor has the exclusive right to grant the temporary construction easement.
- 3. This temporary construction easement is necessary for the purpose of constructing the Northside School Class I Bike Path Phase 1 (SR 193) Project #72304 (Project). Specifically, this temporary construction easement shall allow Grantee or its agents, employees, and contractors the right of ingress and egress as may be reasonably necessary for construction purposes, inclusive of such repairs, replacements, and removals as may be from time to time required as well as for other purposes incidental to construction of the project, including any staging, stockpiling, and parking of construction vehicles or equipment. This temporary construction easement shall not be revoked and shall not expire until the recordation of the Notice of Completion of the Project. Included within this temporary construction easement is the right of

ingress and egress of Grantee, its agents, employees, and contractors for warranty repairs and the correction of defects in the work within the first year following completion of construction. This right during the one-year warranty period survives the expiration of this easement.

- 4. Compensation under this temporary construction easement covers the construction period estimated to be 24 (Twenty-Four) months of construction, together with the one-year warranty period. In the event that construction of the Project is not completed within 24 (Twenty-Four) months of commencement of construction, Grantor shall be entitled to additional compensation as follows: For each month thereafter, the sum of \$10.44 (Ten Dollars and Fourty Four Cents) monthly will be paid to the Grantor, until construction is completed.
- 5. Grantee agrees to indemnify and hold harmless Grantor from and against any liability arising out of the entry onto the property by Grantee or its agents, employees, and contractors during the term of this temporary construction easement. In the event of property damage, Grantee, at its sole option, may either repair the damage or pay the estimated costs for the repair.

ROBERT D. MEADER AND PATRICIA A. MEADER, HUSBAND AND WIFE AS JOINT TENANTS

Executed on:,		, 2012
Ву:	Robert D. Meader	
Ву:	Patricia A. Meader	

(A Notary Public Must Acknowledge All Signatures)

Exhibit 'A1' (36166-1)

All that certain real property situate in the Southeast One-Quarter of Section 18, Township 12 North, Range 9 East, M.D.M., El Dorado County, State of California, being a portion of that particular parcel described in that certain document filed in Book 1543 at Page 38, official records said county and state more particularly described as follows:

Beginning on the northerly right of way of State Highway 193, said county and state, at the southwest corner of said parcel; thence from said POINT OF BEGINNING along the westerly boundary of said parcel North 21° 02' 31" East 11.63 feet to the beginning of a non-tangent curve to the right having a radius of 10,058.51 feet; thence leaving said westerly line, along said curve through a central angle of 00° 15' 04, an arc length of 44.11 feet, said curve being subtended by a chord which bears North 80° 28' 08" East 44.11 feet; thence South 09° 24' 20" East 10.00 feet to said northerly right of way and the beginning of a non-tangent curve to the left having a radius of 10,048.51 feet; thence along said right of way and said curve through a central angle of 00° 17' 06" an arc length of 50.00 feet, said curve being subtended by a chord which bears South 80° 27' 07" West 50.00' to the POINT OF BEGINNING. Containing 470 square feet more or less. See Exhibit 'B1', attached hereto and made a part hereof.

END OF DESCRIPTION

The basis of bearing for this description is CCS Zone 2 NAD83 grid north. All distances shown are grid distances. Divide distances by 0.9998518 to obtain ground distances

The purpose of this description is to describe that portion of said parcel as an easement for construction purposes.

Loren A. Massaro

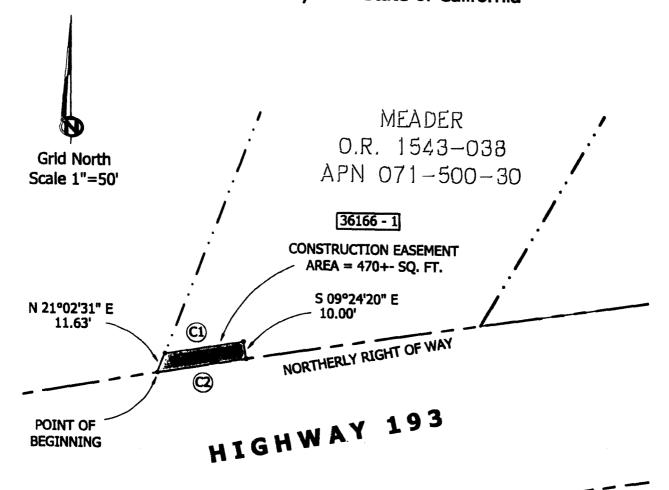
P.L.S. 8117

Dated: 06.21.2012

No. 8117 Do. 12-31-12

EXHIBIT 'B1'

Situate in the Southeast One-Quarter of Section 18
Township 12 North, Range 9 East, M.D.M.
El Dorado County State of California



- C1) R = 10,058.51 Δ = 00° 15' 04" L = 44.11' CH = N 80° 28' 08" E 44.11' (Non-tangent)
- R = 10,048.51 Δ = 00° 17' 06" L = 50.00' CH = S 80° 27' 07" W 50.00' (Non-tangent)



RECORDING REQUESTED BY AND WHEN RECORDED, RETURN TO:		
County of El Dorado Board of Supervisors 330 Fair Lane Placerville, CA 95667		
CERTIFICATE OF ACCEPTANCE		
This is to certify that the interest in real property conveyed by the Temporary Construction Easement dated, 2012, from ROBERT D. MEADER AND PATRICIA A. MEADER, HUSBAND AND WIFE AS JOINT TENANTS, is hereby accepted by order of the County of El Dorado Board of Supervisors and the grantee consents to the recordation thereof by its duly authorized officer.		
APN: 071-500-30		
Dated this day of, 2	2012.	
	COUNTY OF EL DORADO	
By:		
	, Chair Board of Supervisors	
ATTEST:		

Terri Daly, Acting Clerk of the Board