APN: 071-500-42

Project # 72304

Escrow #: 205-14089

ACQUISITION AGREEMENT FOR PUBLIC PURPOSES

This Agreement ("Agreement") is made by and between THE COUNTY OF EL DORADO, a political

subdivision of the State of California ("County"), and RONALD W. GUIRE AND ALICE L.

GUIRE, TRUSTEES OF THE GUIRE FAMILY TRUST DATED SEPTEMBER 23, 2008,

referred to herein as ("Sellers"), with reference to the following facts:

**RECITALS** 

A. Sellers own that certain real property located in the unincorporated area of the County of El

Dorado, California, a legal description of which is attached hereto as Exhibit A (the "Property").

B. Sellers desire to sell and County desires to acquire for public purposes, a portion of the Property,

in fee by Grant Deed as described and depicted in Exhibit B and the exhibits thereto, a Pacific

Gas and Electric Company (PG&E) Easement as described and depicted in Exhibit C and the

exhibits thereto, a Public Utility Easement as described and depicted in Exhibit D and the exhibits

thereto, and a Drainage Easement as described and depicted in Exhibit E and the exhibits thereto,

and a Temporary Construction Easement as described and depicted in Exhibit F and the exhibits

thereto, all of which are attached hereto and collectively referred to hereinafter as "the

Acquisition Properties", on the terms and conditions herein set forth.

NOW, THEREFORE, in consideration of the mutual covenants and conditions herein contained, the

parties hereto agree as follows:

Seller's Initials Pur Ost

APN: 071-500-42

Project # 72304

Escrow #: 205-14089

**AGREEMENT** 

1. ACQUISITION

Sellers hereby agree to sell to County and County, upon approval by Board of Supervisors, hereby

agrees to acquire from Sellers, the Acquisition Properties, as described and depicted in the attached

Exhibits B, C, D, E and F and the exhibits thereto.

2. JUST COMPENSATION

The just compensation for the Acquisition Properties is in the amount of \$2,426.30 for the fee title,

\$182.63 for the Public Utility Easement, \$830.95 for the Pacific Gas and Electric (PG&E) Easement,

\$1,060.20 for the Drainage Easement, \$517.64 for a Temporary Construction Easement and \$5,061.00

for damages, for a total amount of \$10,132.72 rounded to \$10,150.00 (Ten-thousand One-hundred Fifty-

Dollars, exactly) which represents the total amount of compensation to Sellers.

3. ESCROW

The acquisition of the Acquisition Properties shall be consummated by means of Escrow No. 205-14089

which has been opened at Placer Title Company ("Escrow Holder") 3860 El Dorado Hills Blvd., #502,

El Dorado Hills, CA 95762; Attention: Becky Slak. This Agreement shall, to the extent possible, act as

escrow instructions. The parties shall execute all further escrow instructions required by Escrow

Holder. All such further escrow instructions, however, shall be consistent with this Agreement, which

shall control. The "Close of Escrow" is defined to be the recordation of the Grant Deed and Easement

Deeds from Sellers to County for the Acquisition Properties. Sellers and County agree to deposit in

escrow all instruments, documents, and writings identified or reasonably required to close escrow. The

escrow must be closed no later than March 15, 2013, unless the closing date is extended by mutual

Seller's Initials Pub O

APN: 071-500-42

Project # 72304

Escrow #: 205-14089

agreement of the parties pursuant to the terms of this Agreement.

4. ESCROW AND OTHER FEES

County shall pay:

A. The Escrow Holder's fees; and

B. Recording fees, if applicable; and

C. The premium for the policy of title insurance; and

D. Documentary transfer tax, if any; and

E. All costs of executing and delivering the Grant Deed and Easements.

5. TITLE

Sellers shall by Grant Deed and Easements convey to the County, the Acquisition Properties free and

clear of title defects, liens, encumbrances, taxes, and deeds of trust. Title to the Acquisition Properties

shall vest in the County subject only to:

A. Covenants, conditions, restrictions and reservations of record, if any; and

B. Easements or rights of way over the land for public or quasi-public utility or public road

purposes, as contained in Placer Title Company Preliminary Report Order No.205-14089, if

any; and

C. Exceptions numbered 1 and 2 paid current, and subject to item 3, 4, 5, 6, 7, 8, 9 and 10 as

listed in said preliminary title report.

Sellers agree all other exceptions to title will be removed prior to Close of Escrow. County will obtain a

California Land Title Association standard policy of title insurance in the amount of the Purchase Price

showing title vested in the County, insuring that title to the Acquisition Properties is vested in County

Seller's Initials Rus and

APN: 071-500-42

Project # 72304

Escrow #: 205-14089

free and clear of all title defects, liens, encumbrances, conditions, covenants, restrictions, and other

adverse interests of record or known to Sellers, subject only to those exceptions set forth hereinabove.

6. AGREEMENT DECLARING RESTRICTIVE COVENANTS (ADRC)

Sellers acknowledge that County will use federal funds for the acquisition of the land rights for this

Project. County has entered into a Master Agreement, Administering Agency – State Agreement for

Federal Aid Projects, Agreement No. 03-5925R, effective February 14, 2007. County has agreed to

comply with the terms and conditions of that Agreement, which include compliance with all Fair

Employment Practices and with all Nondiscrimination Assurances as are contained in said Master

Agreement, including the addition of certain covenants as contained in the Grant Deed and Easement

Deeds being conveyed by Sellers, and as shown in Exhibit B, C, D, E and F and the exhibits thereto,

attached hereto and incorporated by reference herein.

7. WARRANTIES

Sellers warrant that:

A. Sellers own the Property, free and clear of all liens, licenses, claims, encumbrances, easements,

and encroachments on the Property from adjacent properties, encroachments by improvements

on the Property onto adjacent properties, and rights of way of any nature, not disclosed by the

public record.

B. Sellers have no knowledge of any pending litigation involving the Property.

C. Sellers have no knowledge of any violations of, or notices concerning defects or noncompliance

with, any applicable code statute, regulation, or judicial order pertaining to the Property.

D. All warranties, covenants, and other obligations described in this contract section and elsewhere

Seller's Initials RWG act

APN: 071-500-42

Project # 72304

Escrow #: 205-14089

in this Agreement shall survive delivery of the deeds.

8. PRORATION OF TAXES

All real property taxes shall be prorated in accordance with Revenue and Taxation Code Section 4986

as of the Close of Escrow. Sellers authorize Escrow Holder to deduct and pay from the just

compensation any amount necessary to satisfy any delinquent taxes due, together with penalties and

interest thereon, which shall be cleared from the title to the Property prior to Close of Escrow. Escrow

Holder shall deduct and pay from the just compensation any pro-ration credits due to County for real

property taxes and assessments directly to the County of El Dorado Tax Collector's Office in lieu of

refunding such amounts to County through escrow.

9. ASSESSMENTS

It is agreed that Sellers shall be responsible for the payment of any assessments, bonds, charges, or liens

imposed upon the Property by any federal, state, or local government agency, including AT&T and

Pacific Gas & Electric Company. Sellers agree to indemnify and hold County harmless from any claim

arising there from. Sellers authorize Escrow Holder to deduct and pay from the just compensation any

amount necessary to satisfy any delinquent assessments, bonds, charges, or liens, together with penalties

and interest thereon, which shall be cleared from the title to the Property prior to Close of Escrow.

10. NO ENVIRONMENTAL VIOLATIONS

Sellers represent that, to the best of Sellers's knowledge, Sellers know of no fact or circumstance which

would give rise to a claim or administrative proceeding that the Property is in violation of any federal,

state, or local law, ordinance, or regulation relating to the environmental conditions on, under, or about

the Property, including, but not limited to, soil and groundwater contamination.

Seller's Initials RWG Q

APN: 071-500-42

Project # 72304

Escrow #: 205-14089

11. POSSESSION

It is agreed and confirmed by the parties hereto that notwithstanding other provisions in this Agreement,

the right to possession and use of the Acquisition Properties by the County or County's contractors or

authorized agents, for the purpose of performing activities related to and incidental to the construction

of improvements incidental to Northside School Class I Bike Path Phase 1 Project #72304, inclusive of

the right to remove and dispose of any existing improvements, shall commence upon the last date of the

execution of this Agreement by Sellers and County. The amount of the just compensation shown in

Section 2 herein includes, but is not limited to, full payment for such possession and use, including

damages, if any, from said date.

12. COUNTERPARTS

This Agreement may be executed in one or more counterparts, each of which shall be an original and all

of which together shall constitute one and the same instrument.

13. REAL ESTATE BROKER

Sellers have not employed a broker or sales agent in connection with the sale of the Acquisition

Properties, and Sellers shall indemnify, defend and hold the County free and harmless from any action

or claim arising out of a claimed agreement by Sellers to pay any commission or other compensation to

any broker or sales agent in connection with this transaction.

14. ITEMS TO BE DELIVERED AT CLOSE OF ESCROW

A. Sellers shall execute and deliver to Escrow Holder the Grant Deeds for the Acquisition

Properties prior to the Close of Escrow, for delivery to the County at Close of Escrow.

B. County shall deliver to Escrow Holder prior to the Close of Escrow, for delivery or

Seller's Initials Auto

APN: 071-500-42

Project # 72304

Escrow #: 205-14089

disbursement at Close of Escrow, funds in an amount equal to those shown in Section 2,

together with County's Certificates of Acceptance to be attached to and recorded with the Grant

and Easement Deeds.

C. Escrow Holder shall:

(i) Record the Grant Deed and Easement Deeds for the Acquisitions,

(ii) Properties described and depicted in Exhibit B, C, D, E and F and the exhibits

thereto, together with County's Certificates of Acceptance.

(iii) Cause the policy of title insurance to be issued.

(iv) Deliver the just compensation to Sellers.

15. TIME IS OF THE ESSENCE

Time is of the essence to this Agreement. This Agreement may not be extended, modified, altered, or

changed except in writing signed by County and Sellers.

16. BEST EFFORTS

County and Sellers shall act in good faith and use their best efforts after the effective date hereof to

ensure that their respective obligations hereunder are fully and punctually performed. County and

Sellers shall perform any further acts and execute and deliver any other documents or instruments that

may be reasonably necessary to carry out the provisions of this Agreement.

17. NOTICES

All communications and notices required or permitted by this Agreement shall be in writing and shall be

deemed to have been given on the earlier of the date when actually delivered to Sellers or County by the

other or three (3) days after being deposited in the United States mail, postage prepaid, and addressed as

Seller's Initials Rub Co

Sellers: Guire APN: 071-500-42

Project # 72304

Escrow #: 205-14089

follows, unless and until either of such parties notifies the other in accordance with this paragraph of a change of address:

**SELLERS:** Ronald and Alice Guire

1161 State Highway 193

Cool, CA 95614

**COUNTY:** County of El Dorado

**Board of Supervisors** 

Attention: Clerk of the Board

330 Fair Lane

Placerville, CA 95667

**COPY TO:** County of El Dorado

**Department of Transportation** 

Attn: R/W Unit 2850 Fairlane Court Placerville, CA 95667

#### 18. BINDING EFFECT

This Agreement shall be binding on and inure to the benefit of the parties to this Agreement, their heirs, personal representatives, successors, and assigns except as otherwise provided in this Agreement.

#### 19. GOVERNING LAW

This Agreement and the legal relations between the parties shall be governed by and construed in accordance with the laws of the State of California.

#### 20. HEADINGS

The headings of the articles and sections of this Agreement are inserted for convenience only. They do not constitute part of this Agreement and shall not be used in its construction.

Seller's Initials Rug and

APN: 071-500-42

Project # 72304

Escrow #: 205-14089

21. WAIVER

The waiver by any party to this Agreement of a breach of any provision of this Agreement shall not be

deemed a continuing waiver or a waiver of any subsequent breach of that or any other provision of this

Agreement.

22. ATTORNEY'S FEES

In any action or proceeding at law or in equity brought to enforce any provision of this Agreement, the

prevailing party shall be entitled to all reasonable attorney's fees, costs, and expenses incurred in said

action or proceeding.

23. LEASE WARRANTY PROVISION

Sellers warrant that there are no oral or written leases on all or any portion of the property exceeding a

period of one month.

24. CONSTRUCTION CONTRACT WORK

County or County's contractors or authorized agents shall, at the time of construction, perform the

following construction work on the Sellers's remaining property:

A. County or County's contractor or authorized agent will remove any trees, shrubs

or landscape improvements in conflict with the proposed road improvements to

be constructed within the new right of way limits. Any trees that are 4 inches in

diameter or greater will be removed, cut and placed within the new property line

for Sellers to use as firewood.

B. County or County's contractor or authorized agent will remove existing fence

and replace with new fencing of a like-kind material at approximately 6 inches

Seller's Initials floor

APN: 071-500-42

Project # 72304

Escrow #: 205-14089

inside new property line, where applicable.

C. County or County's contractor or authorized agent will remove existing AB rock

base on access driveway from approximately ST 24+75 to ST 28+25 and

stockpile on Sellers's property.

D. County or County's Contractor or authorized agent will grade the portion of

access driveway, as depicted in Construction Details Plan Sheet C-8 and spread

stockpiled AB rock base on the new portion of access driveway.

E. County or County's contractor or authorized agent will remove any existing

water, landscaping and/or in-ground low voltage electrical lines that are in

conflict with new portion of access driveway and re-trench and repair/replace,

where applicable, with new water, landscaping and/or in-ground low voltage

electrical lines.

F. County or County's contractor or authorized agent will remove the existing

mailbox at the driveway entrance and repair/reconstruct and/or replace, where

applicable, and relocate to suitable US Post Office approved location.

Reconstruction and/or replacement of mailbox will be of like materials and

workmanship.

All work done under this Agreement shall conform to all applicable building, fire and sanitary laws,

ordinances, and regulations relating to such work, and shall be done in a good and workmanlike manner.

All structures, improvements or other facilities, when removed and relocated, or reconstructed by

County, shall be left in as good a condition as found.

Seller's Initials Rute

APN: 071-500-42

Project # 72304

Escrow #: 205-14089

25. PERMISSION TO ENTER FOR CONSTRUCTION PURPOSES

Permission is hereby granted to County, the County's contractor or its authorized agent to enter Sellers'

Property, (Assessor's Parcel Number 071-500-42) where necessary, to perform the work as described in

Section 24 of this Agreement. Sellers understand and agree that after completion of the work described

in Section 24, said facilities, except utility facilities, will be considered Seller's sole property and Seller

will be responsible for their maintenance and repair.

26. EFFECTIVE DATE

This Agreement shall be subject to the approval of the County's Board of Supervisors after due notice

and in accordance with the provisions of applicable law.

27. ENTIRE AGREEMENT

This Agreement constitutes the entire agreement between the parties pertaining to the subject matter

hereof. No amendment, supplement, modification, waiver, or termination of this Agreement shall be

binding unless executed in writing by the party to be bound thereby.

Seller's Initials Rews Q

Sellers: Guire APN: 071-500-42 Project # 72304 Escrow #: 205-14089

SELLERS: RONALD W. GUIRE AND ALICE L. GUIRE, TRUSTEES OF THE GUIRE FAMILY TRUST DATED SEPTEMBER 23, 2008

Date: By:	Ronald W. Gu	du. Trustee
Date: 11/14/12 By:	Alice L. Guire	Orus Trester e, Trustee
COUNTY OF EL DORADO:		
Date:	By:	
	·	, Chair Board of Supervisors
ATTEST: James S. Mitrisin Clerk of the Board of Supervisors		
By: Deputy Clerk		

Seller's Initials Rent Q

## EXHIBIT "A" LEGAL DESCRIPTION

THE LAND DESCRIBED HEREIN IS SITUATED IN THE STATE OF CALIFORNIA, COUNTY OF ELDORADO, UNINCORPORATED AREA, AND IS DESCRIBED AS FOLLOWS:

ALL THAT PORTION OF SECTIONS 17, 18, 19 AND 20, TOWNSHIP 12 NORTH, RANGE 9 EAST, M.D.B.&M., DESCRIBED AS FOLLOWS:

PARCEL 1, AS SHOWN ON THAT CERTAIN PARCEL MAP FILED IN THE OFFICE OF THE COUNTY RECORDER, COUNTY OF EL DORADO, STATE OF CALIFORNIA ON SEPTEMBER 30, 1993 IN BOOK 44 OF PARCEL MAPS AT PAGE 80.

A.P.N. 071-500-42-100

**EXHIBIT "B"** 

RECORDING REQUESTED BY AND WHEN RECORDED MAIL TO:

El Dorado County Board of Supervisors 330 Fair Lane Placerville, CA 95667 APN: 071-500-42

Above section for Recorder's use

Mail Tax Statements to above. Exempt from Documentary Transfer Tax Per Revenue and Taxation Code 11922

#### **GRANT DEED**

FOR VALUABLE CONSIDERATION, receipt of which is hereby acknowledged, RONALD W. GUIRE AND ALICE L. GUIRE, TRUSTEES OF THE GUIRE FAMILY TRUST DATED SEPTEMBER 23, 2008, hereinafter referred to as "Grantor", grant to the COUNTY OF EL DORADO, a political subdivision of the State of California, all that certain real property, in fee, situate in the unincorporated area of the County of El Dorado, State of California,

DESCRIBED IN EXHIBIT "A3" AND AS DEPICTED IN EXHIBIT "B3" ATTACHED HERETO AND MADE A PART HEREOF, WHICH DESCRIPTION IS BY THIS REFERENCE INCORPORATED HEREIN.

TO HAVE AND TO HOLD said lands and interests therein unto COUNTY OF EL DORADO and its successors forever, subject, however, to the covenant, conditions, restrictions and reservations herein contained as follows, which will remain in effect for the period during which the real property or structures are used for a purpose for which federal financial assistance is extended or for another purpose involving the provision of similar services or benefits and shall be binding on COUNTY OF EL DORADO, its successors and assigns.

COUNTY OF EL DORADO, does hereby covenant and agree as a covenant running with the land for itself, successors and assigns, that

- (a) no person shall on the grounds of race, color, sex, national origin, religion, age or disability, be excluded from participation in, be denied the benefits of, or be otherwise subjected to discrimination with regard to any facility located wholly or in part on, over, or under such lands hereby conveyed; and
- (b) COUNTY OF EL DORADO shall use the lands and interests in land so conveyed, in compliance with all requirements imposed by or pursuant to Title 49, Code of Federal Regulations, Department of Transportation, Subtitle A, Office of the Secretary, Part 21, Non-discrimination in federally-assisted programs of the Department of Transportation Effectuation of Title VI of the Civil Rights Act of 1964, and as Regulations may be amended; and
- (c) in the event of breach of any of the above-mentioned nondiscrimination conditions, and only after determination that it is necessary in order to effectuate the

#### EXHIBIT "B"

purposes of Title VI of the Civil Rights Act of 1964, the U.S. Department of Transportation shall have a right to re-enter said lands and facilities on said land, and the above-described land and facilities shall thereon revert to and vest in and become the absolute property of the U.S. Department of Transportation and its assigns as such interest existed upon COUNTY OF EL DORADO's acquisition.

IN WITNESS day of		Grantor has herein subscribed their nam, 2012.	es on this
		'. GUIRE AND ALICE L. GUIRE, TRU DATED SEPTEMBER 23, 2008	JSTEES OF THE
Date:	By:	Ronald W. Guire, Trustee	
Date:	By:	Alice L. Guire, Trustee	

Notary Acknowledgements To Follow

# Exhibit 'A3' (36167-4)

All that certain real property situate in Section 17 and Section 18, Township 12 North, Range 9 East, M.D.M., El Dorado County, State of California, being a portion of Parcel 1 of that particular Parcel Map filed in Book 44 of Maps at Page 80, official records said county and state more particularly described as follows:

Beginning on the northerly right of way of State Highway 193, said county and state, from which the southwesterly corner of said parcel 1 bears the following two (2) courses: 1) South 81° 53′ 23″ West 265.57 feet to the beginning of a curve to the left having radius of 10,048.51 feet; and 2) along said curve through a central angle of 00° 32′ 34″ an arc length of 95.20 feet, said curve being subtended by a chord which bears South 81° 37′ 06″ West 95.20 feet; thence from said POINT OF BEGINNING leaving said right of way , North 08° 06′ 37″ West 10.00 feet; thence North 75° 38′ 11″ East 130.73 feet; thence North 85° 04′ 24″ East 179.75 feet; thence North 86° 04′ 14″ East 58.40 feet; thence South 08° 06′ 37″ East 10.00 feet to said northerly right of way; thence along said right of way South 81° 53′ 23″ West 367.66 feet to the POINT OF BEGINNING. Containing 6,385 square feet more or less. See Exhibit B3, attached hereto and made a part hereof.

Together with, underlying fee interest, if any, contiguous to the above-described property in and to the adjoining public way.

#### **END OF DESCRIPTION**

The basis of bearing for this description is CCS Zone 2 NAD83 grid north. All distances shown are grid distances. Divide distances by 0.9998518 to obtain ground distances.

The purpose of this description is to describe that portion of said parcel for right of way acquisition purposes.

Loren A. Massaro

P.I.S. 8117

Dated: 08. 21.2012

1 of 1

No. 8117 Em. 12-31-12

## **EXHIBIT 'B3'**

Situate in Sections 17 and 18

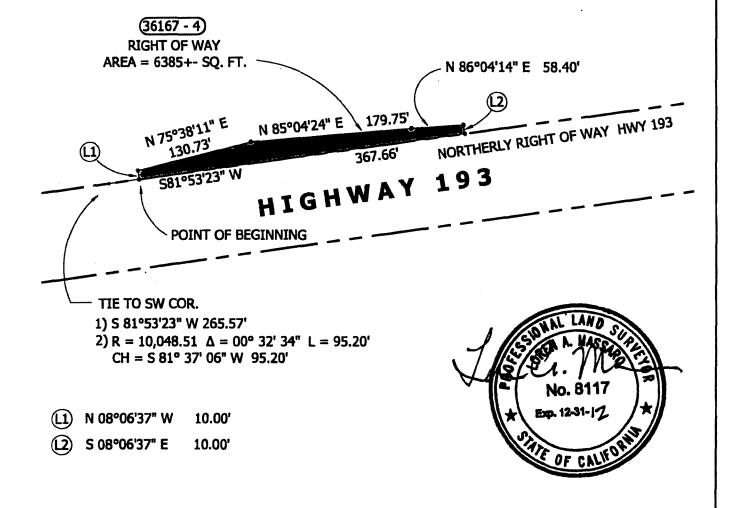
Township 12 North, Range 9 East, M.D.M.

Being a portion of Parcel 1 P.M. 44-80

El Dorado County State of California

GUIRE TRUST
DOC NO. 2008-60136
APN 071-500-42
PARCEL 1 P.M. 44-80

Grid North Scale 1"=100'



#### **EXHIBIT "C"**

RECORDING REQUESTED BY AND WHEN RECORDED MAIL TO:
County of El Dorado
Board of Supervisors
330 Fair Lane
Placerville CA 95667

M. 11 Tr. Charles

APN:071-500-42

Above section for Recorder's use

Mail Tax Statements to above. Exempt from Documentary Tax Transfer Per Revenue and Taxation Code 11922

#### GRANT OF PUBLIC UTILITY EASEMENT

For Valuable Consideration, receipt of which is hereby acknowledged, RONALD W. GUIRE AND ALICE L. GUIRE, TRUSTEES OF THE GUIRE FAMILY TRUST DATED SEPTEMBER 23, 2008 hereinafter called GRANTOR, owner of the real property herein described, grants to the PACIFIC GAS AND ELECTRIC COMPANY, a public utility easement, for any and all public purposes, over, under, and across a portion of all that certain real property situate in the unincorporated area of the County of El Dorado, State of California, described as:

#### See Exhibits A2 and B2, attached hereto and made a part hereof.

Said public utility easement shall include rights of way necessary for the distribution of electric energy and communication purposes, poles, guy wires, anchors, overhead and underground wires and conduits for electric, telephone and television cable services, with the right to trim and remove trees, tree limbs, and brush, together with any and all appurtenances appertaining thereto, over, under and across said parcel.

TO HAVE AND TO HOLD said lands and interests therein unto COUNTY OF EL DORADO and its successors forever, subject, however, to the covenant, conditions, restrictions and reservations herein contained as follows, which will remain in effect for the period during which the real property or structures are used for a purpose for which federal financial assistance is extended or for another purpose involving the provision of similar services or benefits and shall be binding on COUNTY OF EL DORADO, its successors and assigns.

COUNTY OF EL DORADO, does hereby covenant and agree as a covenant running with the land for itself, successors and assigns, that

(a) no person shall on the grounds of race, color, sex, national origin, religion, age or disability, be excluded from participation in, be denied the benefits of, or be otherwise subjected to discrimination with regard to any facility located wholly or in part on, over, or under such lands hereby conveyed; and

#### **EXHIBIT "C"**

- (b) COUNTY OF EL DORADO shall use the lands and interests in land so conveyed, in compliance with all requirements imposed by or pursuant to Title 49, Code of Federal Regulations, Department of Transportation, Subtitle A, Office of the Secretary, Part 21, Non-discrimination in federally-assisted programs of the Department of Transportation Effectuation of Title VI of the Civil Rights Act of 1964, and as Regulations may be amended; and
- (c) in the event of breach of any of the above-mentioned nondiscrimination conditions, and only after determination that it is necessary in order to effectuate the purposes of Title VI of the Civil Rights Act of 1964, the U.S. Department of Transportation shall have a right to re-enter said lands and facilities on said land, and the above-described land and facilities shall thereon revert to and vest in and become the absolute property of the U.S. Department of Transportation and its assigns as such interest existed upon COUNTY OF EL DORADO's acquisition.

IN		WHEREOF,	GRANTORS		nto subscribed	l his	name	this
GI		RONALD W. JIRE FAMILY					OF 1	ГНЕ
Ву	: Ronald V	W. Guire						
Ву	: Alice L.	Guire		******************				

(All signatures must be acknowledged by a Notary Public)

# Exhibit 'A2' (36167-3)

All that certain real property situate in Section 17 and Section 18, Township 12 North, Range 9 East, M.D.M., El Dorado County, State of California, being a portion of Parcel 1 of that particular Parcel Map filed in Book 44 of Maps at Page 80, official records said county and state more particularly described as follows:

Beginning on the northerly right of way of State Highway 193, said county and state, from which the southwesterly corner of said parcel 1 bears the following two (2) courses: 1) South 81° 53′ 23″ West 633.24 feet to the beginning of a curve to the left having radius of 10,048.51 feet; and 2) along said curve through a central angle of 00° 32′ 34" an arc length of 95.20 feet, said curve being subtended by a chord which bears South 81° 37' 06" West 95.20 feet; thence from said POINT OF BEGINNING leaving said right of way North 08° 06' 37" West 10.00 feet; thence South 86° 04' 14" West 58.40 feet; thence South 85° 04' 24" West 179.75 feet; thence South 75° 38' 11" West 71.04 feet; thence South 88° 58' 40" West 47.73 feet; thence North 01° 01' 20" West 30.00 feet; thence North 88° 58' 40" East 201.76 feet; thence North 84° 53' 56" East 133.21 feet; thence North 84°42' 53" East 136.75 feet; thence South 77° 58' 40" East 39.32 feet to said northerly right of way; thence along said right of way South 81° 53' 23" West 154.76 feet to the POINT OF BEGINNING. Containing 7,289 square feet more or less. See exhibit B2, attached hereto and made a part hereof.

#### END OF DESCRIPTION

The basis of bearing for this description is CCS Zone 2 NAD83 grid north. All distances shown are grid distances. Divide distances by 0.9998518 to obtain ground distances.

The purpose of this description is to describe that portion of said parcel as an easement to Pacific Gas and Electric Company.

Loren A. Massaro

P.L.S. 8117

Dated: 08.21.2012

Lma. Ma



1 of 1

## EXHIBIT 'B2'

Situate in Sections 17 and 18 Township 12 North, Range 9 East, M.D.M. Being a portion of Parcel 1 P.M. 44-80 El Dorado County State of California



GUIRE TRUST DOC NO. 2008-60136 APN 071-500-42 PARCEL 1 P.M. 44-80

PACIFIC GAS AND ELECTRIC **EASEMENT AREA** = 7,289+- SQ. FT. N 84°42'53" E N 84°53'56" E 136.75 133.21 201,76 N 88°58'40" E S 85°04'24" W 179.75 NORTHERLY RIGHT OF WAY HWY 193 HIGHWAY 193

(36167 - 3)

S81°53'23" W, 154.76 POINT OF BEGINNING

TIE TO SW COR.

- 1) S 81°53'23" W 633.24'
- 2)  $R = 10,048.51 \Delta = 00^{\circ} 32' 34'' L = 95.20'$ CH = S 81° 37' 06" W 95.20'

(L2) S 86°04'14" W 58.40' (L3) S 75°38'11" W 71.04' (L4) S 88°58'40" W 47.73' (L5) N 01°01'20" W 30.00 (L6) S 77°58'40" E 39.32

10.00

(L1) N 08°06'37" W



#### **EXHIBIT "D"**

RECORDING REQUESTED BY AND WHEN RECORDED MAIL TO: El Dorado County Board of Supervisors 330 Fair Lane Placerville, CA 95667 APN 071-500-42

A horro contina	for Recorder's use	
Above section	for Recorder's use	

Mail Tax Statements to above: Exempt from Documentary Transfer Tax Per Revenue & Taxation Code 11922

#### **PUBLIC UTILITY EASEMENT**

FOR VALUABLE CONSIDERATION, receipt of which is hereby acknowledged, RONALD W. GUIRE AND ALICE L. GUIRE, TRUSTEES OF THE GUIRE FAMILY TRUST DATED SEPTEMBER 23, 2008, hereinafter referred to as "Grantor", grants to the COUNTY OF EL DORADO, a political subdivision of the State of California, a public utility easement over, upon, under, and across a portion of all that certain real property situate in the unincorporated area of the County of El Dorado, State of California,

DESCRIBED IN EXHIBIT 'A1' AND DEPICTED IN EXHIBIT 'B1' ATTACHED HERETO AND MADE A PART HEREOF, WHICH DESCRIPTION IS BY THIS REFERENCE INCORPORATED HEREIN.

Said public utility easement shall include rights of way for water, sewer and gas, and for poles, guy wires, anchors, overhead and underground wires and conduits for electric, telephone and television cable services, with the right to trim and remove trees, tree limbs, and brush, together with any and all appurtenances appertaining thereto, over, under and across said parcel.

TO HAVE AND TO HOLD said lands and interests therein unto COUNTY OF EL DORADO and its successors forever, subject, however, to the covenant, conditions, restrictions and reservations herein contained as follows, which will remain in effect for the period during which the real property or structures are used for a purpose for which federal financial assistance is extended or for another purpose involving the provision of similar services or benefits and shall be binding on COUNTY OF EL DORADO, its successors and assigns.

COUNTY OF EL DORADO, does hereby covenant and agree as a covenant running with the land for itself, successors and assigns, that

- (a) no person shall on the grounds of race, color, sex, national origin, religion, age or disability, be excluded from participation in, be denied the benefits of, or be otherwise subjected to discrimination with regard to any facility located wholly or in part on, over, or under such lands hereby conveyed; and
- (b) COUNTY OF EL DORADO shall use the lands and interests in land so conveyed, in compliance with all requirements imposed by or pursuant to Title 49, Code

#### **EXHIBIT "D"**

of Federal Regulations, Department of Transportation, Subtitle A, Office of the Secretary, Part 21, Non-discrimination in federally-assisted programs of the Department of Transportation – Effectuation of Title VI of the Civil Rights Act of 1964, and as Regulations may be amended; and

(c) in the event of breach of any of the above-mentioned nondiscrimination conditions, and only after determination that it is necessary in order to effectuate the purposes of Title VI of the Civil Rights Act of 1964, the U.S. Department of Transportation shall have a right to re-enter said lands and facilities on said land, and the above-described land and facilities shall thereon revert to and vest in and become the absolute property of the U.S. Department of Transportation and its assigns as such interest existed upon COUNTY OF EL DORADO's acquisition.

IN W day o	ITNESS WHEREOF, Grantor has herein subscribed their names on this, 2012.
	NTOR: RONALD W. GUIRE AND ALICE L. GUIRE, TRUSTEES OF THE RE FAMILY TRUST DATED SEPTEMBER 23, 2008
Ву:	Ronald W. Guire, Trustee
Ву:	Alice L. Guire, Trustee

Notary Acknowledgments Attached

# Exhibit 'A1' (36167-2 & 36167-5)

All that certain real property situate in Section 17 and Section 18, Township 12 North, Range 9 East, M.D.M., El Dorado County, State of California, being a portion of Parcel 1 of that particular Parcel Map filed in Book 44 of Maps at Page 80, official records said county and state more particularly described as follows:

#### Tract 1

Beginning on the northerly right of way of State Highway 193, said county and state, from which the southwesterly corner of said parcel 1 bears the following two (2) courses: 1) South 81° 53′ 23″ West 48.04 feet to the beginning of a curve to the left having radius of 10,058.51 feet; and 2) along said curve through a central angle of 00° 32′ 34″ an arc length of 95.20 feet, said curve being subtended by a chord which bears South 81° 37′ 06″ West 95.20 feet; thence from said POINT OF BEGINNING leaving said right of way North 78° 06′ 01″ East 92.34; thence North 80° 06′ 35″ East 125.46 feet; thence South 08° 06′ 37″ East 10.00 feet to said northerly right of way; thence along said right of way South 81° 53′ 23″ West a distance of 217.54 feet to the POINT OF BEGINNING. Containing 1,290 square feet more or less.

#### Together with:

#### Tract 2

Beginning on the northerly right of way of State Highway 193, said county and state, from which the southwesterly corner of said parcel 1 bears the following two (2) courses: 1) South 81° 53′ 23″ West 787.99 feet to the beginning of a curve to the left having radius of 10,058.51 feet; and 2) along said curve through a central angle of 00° 32′ 34″ an arc length of 95.20 feet, said curve being subtended by a chord which bears South 81° 37′ 06″ West 95.20 feet; thence from said POINT OF BEGINNING leaving said right of way North 77° 58′ 40″ West 9.58 feet; thence, North 82° 44′ 49″ East 150.73 feet; thence South 08° 06′ 37″ East 1.04 feet to said right of way; thence along said right of way South 81° 53′ 23″ West 141.89 feet to the POINT OF BEGINNING. Containing 312 square feet more or less. See Exhibit 'B1', attached hereto and made a part hereof.

#### **END OF DESCRIPTION**

The basis of bearing for this description is CCS Zone 2 NAD83 grid north. All distances shown are grid distances. Divide distances by 0.9998518 to obtain ground distances

1 of 2

The purpose of this description is to describe those portions of said parcel as an easement for public utilities purposes.

Loren A. Massaro

P.L.S. 8117

Dated: 06.21.2012



#### EXHIBIT 'B1' Situate in Sections 17 and 18 Township 12 North, Range 9 East, M.D.M. Being a portion of Parcel 1 P.M. 44-80 El Dorado County State of California GUIRE TRUST DOC NO. 2008-60136 APN 071-500-42 Grid North Scale 1"=300' PARCEL 1 P.M. 44-80 SEE DETAIL B TRACT 2 SEE DETAIL A TRACT 1 193 HIGHWAY (36167 - 2)TRACT 1 PUBLIC UTILITY EASEMENT TIE TO SW COR. S 08°06'37" E AREA = 1290 +- SQ. FT.1) S 81°53'23" W 48.04' 10.00' 2) (C1) 125.46 POINT OF BEGINNING N 80°06'35" E TRACT 1 N 78°06'01" E 92.34 217.54 NORTHERLY RIGHT OF WAY HWY 193 S 81°53'23" W **DETAIL A TRACT 1** (36167 - 5) Scale 1"=50 TRACT 2 TIE TO SW COR. Exp. 12-31-PUBLIC UTILITY EASEMENT 1) S 81°53'23" W S 08°06'37" E AREA = 312+- SQ. FT. 787.99' 1.04 2)(C1) 150.73 N 82°44'49" E 141.89 NORTHERLY RIGHT OF WAY HWY 193 (C1) $R = 10,058.51 \Delta = 00^{\circ} 32' 34"$ POINT OF BEGINNING **DETAIL B TRACT 2** L = 95.20'TRACT 2 CH = S 81° 37' 06" W 95.20' N 77°58'40" W 9.58'

#### **EXHIBIT "E"**

RECORDING REQUESTED BY AND WHEN RECORDED RETURN TO: El Dorado County Board of Supervisors 330 Fair Lane Placerville, CA 95667 APN: 071-500-42

Above section for Recorder's use

Mail Tax Statements to above. Exempt from Documentary Transfer Tax Per Revenue and Taxation Code 11922

#### GRANT OF DRAINAGE EASEMENT

FOR VALUABLE CONSIDERATION, receipt of which is hereby acknowledged, RONALD W. GUIRE AND ALICE L. GUIRE, TRUSTEES OF THE GUIRE FAMILY TRUST DATED SEPTEMBER 23, 2008, hereinafter referred to as "Grantor", grants to the COUNTY OF EL DORADO, a political subdivision of the State of California, a drainage easement for construction and maintenance of drainage facilities together with any and all appurtenances appertaining thereto, over, under, upon, and across a portion of all that certain real property situate in the unincorporated area of the County of El Dorado, State of California,

# DESCRIBED IN EXHIBIT 'A' AND DEPICTED IN EXHIBIT 'B' ATTACHED HERETO AND MADE A PART HEREOF, WHICH DESCRIPTION IS BY THIS REFERENCE INCORPORATED HEREIN.

TO HAVE AND TO HOLD said lands and interests therein unto COUNTY OF EL DORADO and its successors forever, subject, however, to the covenant, conditions, restrictions and reservations herein contained as follows, which will remain in effect for the period during which the real property or structures are used for a purpose for which federal financial assistance is extended or for another purpose involving the provision of similar services or benefits and shall be binding on COUNTY OF EL DORADO, its successors and assigns.

COUNTY OF EL DORADO, does hereby covenant and agree as a covenant running with the land for itself, successors and assigns, that

- (a) no person shall on the grounds of race, color, sex, national origin, religion, age or disability, be excluded from participation in, be denied the benefits of, or be otherwise subjected to discrimination with regard to any facility located wholly or in part on, over, or under such lands hereby conveyed; and
- (b) COUNTY OF EL DORADO shall use the lands and interests in land so conveyed, in compliance with all requirements imposed by or pursuant to Title 49, Code of Federal Regulations, Department of Transportation, Subtitle A, Office of the Secretary, Part 21, Non-discrimination in federally-assisted programs of the Department of Transportation Effectuation of Title VI of the Civil Rights Act of 1964, and as Regulations may be amended; and

#### **EXHIBIT "E"**

(c) in the event of breach of any of the above-mentioned nondiscrimination conditions, and only after determination that it is necessary in order to effectuate the purposes of Title VI of the Civil Rights Act of 1964, the U.S. Department of Transportation shall have a right to re-enter said lands and facilities on said land, and the above-described land and facilities shall thereon revert to and vest in and become the absolute property of the U.S. Department of Transportation and its assigns as such interest existed upon COUNTY OF EL DORADO's acquisition.

	f, 2012.
	NTOR: RONALD W. GUIRE AND ALICE L. GUIRE, TRUSTEES OF THE RE FAMILY TRUST DATED SEPTEMBER 23, 2008
Ву:	
	Ronald W. Guire, Trustee
Ву:	
	Alice L. Guire, Trustee

**Notary Acknowledgements Follow** 

#### Exhibit 'A' (36167-1 & 36167-6 )

All that certain real property situate in Section 17 and Section 18, Township 12 North, Range 9 East, M.D.M., El Dorado County, State of California, being a portion of Parcel 1 of that particular Parcel Map filed in Book 44 of Maps at Page 80, official records said county and state more particularly described as follows:

#### Tract 1

Beginning on the northerly right of way of State Highway 193, said county and state, at the southwest corner of said parcel; thence from said POINT OF BEGINNING along the westerly boundary of said parcel North 30° 12' 39" East 12.84 feet to the beginning of a non-tangent curve to the right having a radius of 10,058.51 feet; thence leaving said boundary, along said curve through a central angle of 00° 06' 40" an arc length of 19.50 feet, said curve being subtended by a chord which bears North 81° 26' 54" East 19.50 feet; thence South 08° 29' 46" East 10.00 feet to said northerly right of way and the beginning of a non tangent curve the left having a radius of 10,048.51 feet; thence along said right of way and curve through a central angle of 00° 09' 25" an arc length of 27.53 feet, said curve being subtended by a chord which bears South 81° 25' 31" West 27.53 feet to the POINT OF BEGINNING. Containing 235 square feet more or less.

#### Together with:

#### Tract 2

Beginning on the northerly right of way of State Highway 193, said county and state, from which the southeasterly corner of said parcel 1 bears along a curve to the left having a radius of 2,049.70 feet, through a central angle of 01° 51' 52" an arc length of 66.70 feet, said curve being subtended by a chord which bears

North 71° 30' 46" East 66.70 feet; thence from said POINT OF BEGINNNING along said right of way along a curve to the right having a radius of 2,049.70 feet through a central angle of 09° 26' 41" an arc length of 337.87 feet, said curve being subtended by a chord which bears South 77° 10' 03" West 337.49 feet; thence South 81° 53' 23" West 19.71 feet; thence leaving said right of way North 08° 06' 37" West 15.00 feet; thence North 81° 53' 23" East 19.71 feet to the beginning of a curve to the left having a radius of 2,034.70 feet; thence along said curve through a central angle of 09° 26' 41" an arc length of 335.40 feet, said curve being subtended by a chord which bears North 77° 10' 03" East 335.02 feet; thence South 17° 33' 18" East 15.00 feet to the POINT OF BEGINNING. Containing 5,345 square feet more or less. See Exhibit 'B', attached hereto and made a part hereof.

#### **END OF DESCRIPTION**

The basis of bearing for this description is CCS Zone 2 NAD83 grid north. All distances shown are grid distances. Divide distances by 0.9998518 to obtain ground distances

The purpose of this description is to describe those portions of said parcel as an easement for drainage purposes.

Loren A. Massaro

P.L.S. 8117

Dated: 10.21.2012

an a. Ma

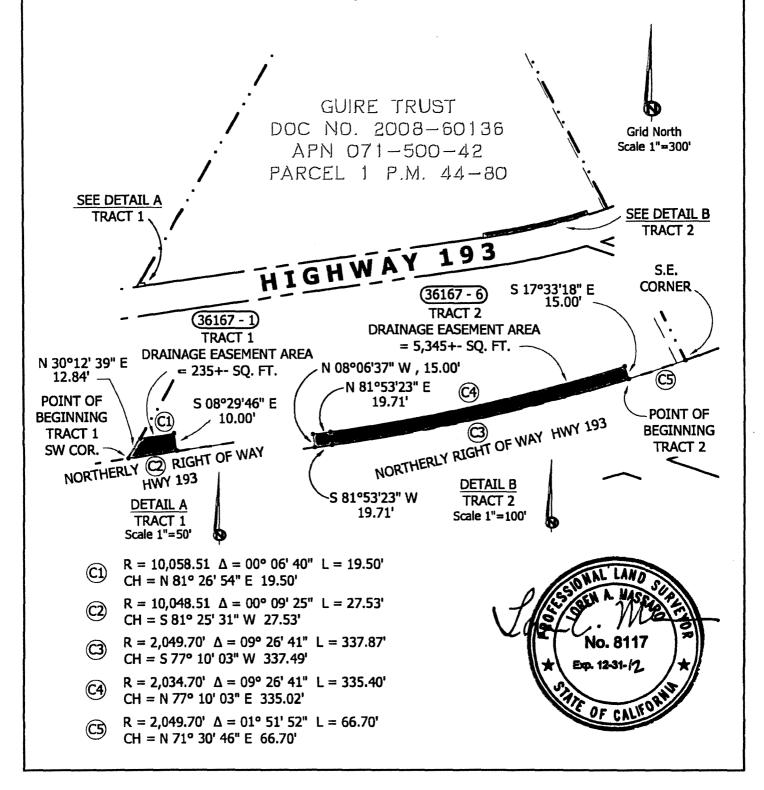
### EXHIBIT 'B'

Situate in Sections 17 and 18

Township 12 North, Range 9 East, M.D.M.

Being a portion of Parcel 1 P.M. 44-80

El Dorado County State of California



#### **EXHIBIT "F"**

RECORDING REQUESTED BY AND WHEN RECORDED MAIL TO:
County of El Dorado
Department of Transportation
Board of Supervisors
330 Fair Lane
Placerville, CA 95667

APN: 071-500-42

Project: Northside School Class Bike Path Project

SPACE ABOVE THIS LINE FOR RECORDERS USE ONLY

#### TEMPORARY CONSTRUCTION EASEMENT

RONALD W. GUIRE AND ALICE L. GUIRE, TRUSTEES OF THE GUIRE FAMILY TRUST DATED SEPTEMBER 23, 2008, hereinafter referred to as "Grantor", grant to the COUNTY OF EL DORADO, a political subdivision of the State of California, hereinafter referred to as "Grantee", a temporary construction easement over, upon, and across a portion of that real property in the unincorporated area of the County of El Dorado, State of California, described as:

## See Exhibits "A4" and "B4" attached hereto and by reference is made a part hereof.

This temporary construction easement is granted under the express conditions listed below:

- 1. In consideration of \$517.64 (FIVE HUNDRED SEVENTEEN DOLLARS AND 64/100) and other good and valuable consideration, the receipt and sufficiency of which is hereby acknowledged, Grantor does hereby Grant to Grantee an easement for temporary construction over and across those identified portions of the Grantor parcel.
- Grantor represents and warrants that they are the owner of the property described in Exhibit A1 and depicted on the map in Exhibit B1 attached hereto and made a part hereof, and that Grantor has the exclusive right to grant the temporary construction easement.
- 3. This temporary construction easement is necessary for the purpose of constructing the Northside School Class I Bike Path Phase 1 (SR193) Project #72304 (Project). Specifically, this temporary construction easement shall allow Grantee or its agents, employees, and contractors the right of ingress and egress as may be reasonably necessary for construction purposes, inclusive of such repairs, replacements, and removals as may be from time to time required as well as for other purposes incidental to construction of the project, including any staging, stockpiling, and parking of construction vehicles or equipment. This temporary construction easement shall not be revoked and shall not expire until the recordation of the Notice of Completion of

#### **EXHIBIT "F"**

the Project. Included within this temporary construction easement is the right of ingress and egress of Grantee, its agents, employees, and contractors for warranty repairs and the correction of defects in the work within the first year following completion of construction. This right during the one-year warranty period survives the expiration of this easement.

- 4. Compensation under this temporary construction easement covers the construction period estimated to be 24 (Twenty-Four) months of construction, together with the one-year warranty period. In the event that construction of the Project is not completed within 24 (Twenty-Four) months of commencement of construction, Grantor shall be entitled to additional compensation as follows: For each month thereafter, the sum of \$21.57 (Twenty-One Dollars and Fifty-Seven Cents) monthly will be paid to the Grantor, until construction is completed.
- 5. Grantee agrees to indemnify and hold harmless Grantor from and against any liability arising out of the entry onto the property by Grantee or its agents, employees, and contractors during the term of this temporary construction easement. In the event of property damage, Grantee, at its sole option, may either repair the damage or pay the estimated costs for the repair.

# RONALD W. GUIRE AND ALICE L. GUIRE, TRUSTEES OF THE GUIRE FAMILY TRUST DATED SEPTEMBER 23, 2008

Exec	uted on:,	2012
Ву:	Ronald W. Guire, Trustee	
Ву:	Alice L. Guire. Trustee	

(A Notary Public Must Acknowledge All Signatures)

#### Exhibit 'A4' (36167-7)

All that certain real property situate in Section 17 and Section 18, Township 12 North, Range 9 East, M.D.M., El Dorado County, State of California, being a portion of Parcel 1 of that particular Parcel Map filed in Book 44 of Maps at Page 80, official records said county and state more particularly described as follows:

Beginning at a point from which the southwesterly corner of said parcel 1 bears the following three (3) courses: 1) South 08° 06' 37" East 9.54 feet; 2) South 81° 53′ 23″ West 250.57 feet to the beginning of a curve to the left having radius of 10,048.51 feet; and 3) along said curve through a central angle of 00° 32′ 34" an arc length of 95.20 feet, said curve being subtended by a chord which bears South 81° 37′ 06" West 95.20 feet; thence from said POINT OF BEGINNING North 08° 06' 37" West 18.94 feet; thence North 75° 38' 11" East 145.28 feet; thence North 85° 04' 24" East 196.16 feet; thence South 05° 06' 04" East 20.26 feet; thence South 86° 04' 14" West 14.82 feet; thence South 85° 04' 24" West 179.75 feet; thence South 75° 38' 11" West 130.73 feet; thence South 80° 06' 35" West 15.01 feet to the POINT OF BEGINNING, containing 6,811 square feet or 0.16 acres more or less. See Exhibit B4, attached hereto and made a part hereof.

#### END OF DESCRIPTION

The basis of bearing for this description is CCS Zone 2 NAD83 grid north. All distances shown are grid distances. Divide distances by 0.9998518 to obtain ground distances.

The purpose of this description is to describe that portion of said parcel for construction easement purposes.

Loren A. Massaro

P.L.S. 8117

Associate Land Surveyor

El Dorado County D.O.T.

Dated: 10.16.2012

1 of 1

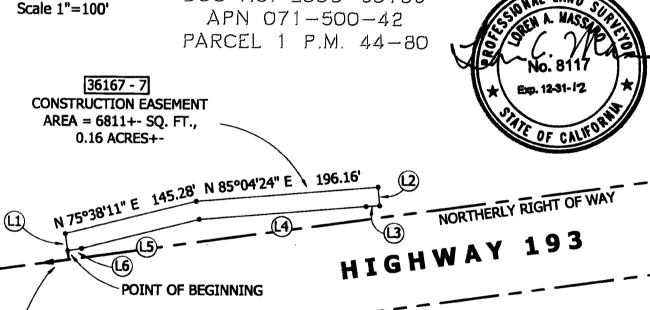
No. 8117

## EXHIBIT 'B4'

Situate in Sections 17 and 18 Township 12 North, Range 9 East, M.D.M. Being a portion of Parcel 1 P.M. 44-80 El Dorado County State of California



GUIRE TRUST DOC NO. 2008-60136 APN 071-500-42



TIE TO SW COR.

- 1) S 08°06'37" E 9.54'
- 2) S 81°53'23" W 250.57'
- 3) R = 10,048.51  $\Delta = 00^{\circ}$  32' 34" L = 95.20' CH = S 81° 37' 06" W 95.20'
- (L1) N 08°06'37" W 18.94
- L2) S 05°06'04" E 20.26
- (L3) S 86°04'14" W 14.82'
- (L4) S 85°04'24" W 179.75'
- (L5) S 75°38'11" W 130.73'
- (L6) S 80°06'35" W 15.01'

## RECORDING REQUESTED BY AND WHEN RECORDED MAIL TO:

El Dorado County Board of Supervisors 330 Fair Lane Placerville, CA 95667 APN: 071-500-42

Above section for Recorder's use

Mail Tax Statements to above.

Exempt from Documentary Transfer Tax

Per Revenue and Taxation Code 11922

#### GRANT DEED

FOR VALUABLE CONSIDERATION, receipt of which is hereby acknowledged, RONALD W. GUIRE AND ALICE L. GUIRE, TRUSTEES OF THE GUIRE FAMILY TRUST DATED SEPTEMBER 23, 2008, hereinafter referred to as "Grantor", grant to the COUNTY OF EL DORADO, a political subdivision of the State of California, all that certain real property, in fee, situate in the unincorporated area of the County of El Dorado, State of California,

DESCRIBED IN EXHIBIT "A3" AND AS DEPICTED IN EXHIBIT "B3" ATTACHED HERETO AND MADE A PART HEREOF, WHICH DESCRIPTION IS BY THIS REFERENCE INCORPORATED HEREIN.

TO HAVE AND TO HOLD said lands and interests therein unto COUNTY OF EL DORADO and its successors forever, subject, however, to the covenant, conditions, restrictions and reservations herein contained as follows, which will remain in effect for the period during which the real property or structures are used for a purpose for which federal financial assistance is extended or for another purpose involving the provision of similar services or benefits and shall be binding on COUNTY OF EL DORADO, its successors and assigns.

COUNTY OF EL DORADO, does hereby covenant and agree as a covenant running with the land for itself, successors and assigns, that

- (a) no person shall on the grounds of race, color, sex, national origin, religion, age or disability, be excluded from participation in, be denied the benefits of, or be otherwise subjected to discrimination with regard to any facility located wholly or in part on, over, or under such lands hereby conveyed; and
- (b) COUNTY OF EL DORADO shall use the lands and interests in land so conveyed, in compliance with all requirements imposed by or pursuant to Title 49, Code of Federal Regulations, Department of Transportation, Subtitle A, Office of the Secretary, Part 21, Non-discrimination in federally-assisted programs of the Department of Transportation Effectuation of Title VI of the Civil Rights Act of 1964, and as Regulations may be amended; and
- (c) in the event of breach of any of the above-mentioned nondiscrimination conditions, and only after determination that it is necessary in order to effectuate the

purposes of Title VI of the Civil Rights Act of 1964, the U.S. Department of Transportation shall have a right to re-enter said lands and facilities on said land, and the above-described land and facilities shall thereon revert to and vest in and become the absolute property of the U.S. Department of Transportation and its assigns as such interest existed upon COUNTY OF EL DORADO's acquisition.

IN W day of	witness whereof, Grantor has herein so of, 2012.	ubscribed their names on this
	ANTOR: RONALD W. GUIRE AND ALIC IRE FAMILY TRUST DATED SEPTEMBE	•
Ву:	Ronald W. Guire, Trustee	
By:	Alice L. Guire, Trustee	

Notary Acknowledgements To Follow

# Exhibit 'A3' (36167-4)

All that certain real property situate in Section 17 and Section 18, Township 12 North, Range 9 East, M.D.M., El Dorado County, State of California, being a portion of Parcel 1 of that particular Parcel Map filed in Book 44 of Maps at Page 80, official records said county and state more particularly described as follows:

Beginning on the northerly right of way of State Highway 193, said county and state, from which the southwesterly corner of said parcel 1 bears the following two (2) courses: 1) South 81° 53′ 23″ West 265.57 feet to the beginning of a curve to the left having radius of 10,048.51 feet; and 2) along said curve through a central angle of 00° 32′ 34″ an arc length of 95.20 feet, said curve being subtended by a chord which bears South 81° 37′ 06″ West 95.20 feet; thence from said POINT OF BEGINNING leaving said right of way , North 08° 06′ 37″ West 10.00 feet; thence North 75° 38′ 11″ East 130.73 feet; thence North 85° 04′ 24″ East 179.75 feet; thence North 86° 04′ 14″ East 58.40 feet; thence South 08° 06′ 37″ East 10.00 feet to said northerly right of way; thence along said right of way South 81° 53′ 23″ West 367.66 feet to the POINT OF BEGINNING. Containing 6,385 square feet more or less. See Exhibit B3, attached hereto and made a part hereof.

Together with, underlying fee interest, if any, contiguous to the above-described property in and to the adjoining public way.

### END OF DESCRIPTION

The basis of bearing for this description is CCS Zone 2 NAD83 grid north. All distances shown are grid distances. Divide distances by 0.9998518 to obtain ground distances.

The purpose of this description is to describe that portion of said parcel for right of way acquisition purposes.

Loren A Massaro

DIC 8117

Dated: 08. 21. 2012



## EXHIBIT 'B3'

Situate in Sections 17 and 18

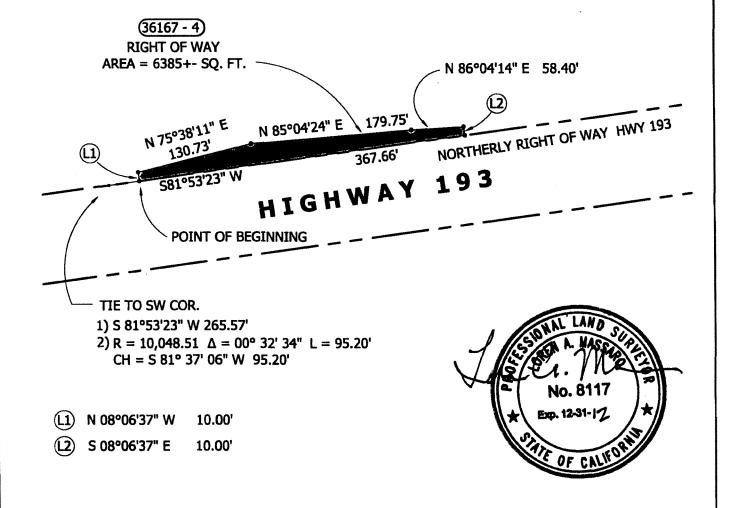
Township 12 North, Range 9 East, M.D.M.

Being a portion of Parcel 1 P.M. 44-80

El Dorado County State of California

GUIRE TRUST
DOC NO. 2008-60136
APN 071-500-42
PARCEL 1 P.M. 44-80





RECORDING REQUESTED BY AND WHEN RECORDED, RETURN TO: County of El Dorado Board of Supervisors 330 Fair Lane Placerville, CA 95667 CERTIFICATE OF ACCEPTANCE This is to certify that the interest in real property conveyed by the Grant Deed dated ,2012, from RONALD W. GUIRE AND ALICE L. GUIRE, TRUSTEES OF THE GUIRE FAMILY TRUST DATED SEPTEMBER 23, 2008, is hereby accepted by order of the County of El Dorado Board of Supervisors and the grantee consents to the recordation thereof by its duly authorized officer. APN: 071-500-42 Dated this \_\_\_\_\_ day of \_\_\_\_\_\_, 2012. **COUNTY OF EL DORADO** By: , Chair Board of Supervisors ATTEST: James S. Mitrisin Clerk of the Board of Supervisors

By: \_\_\_\_\_\_\_\_Deputy Clerk

RECORDING REQUESTED BY AND WHEN RECORDED MAIL TO:
County of El Dorado
Board of Supervisors
330 Fair Lane
Placerville CA 95667

APN:071-500-42

Mail Tax Statements to above. Exempt from Documentary Tax Transfer Per Revenue and Taxation Code 11922 Above section for Recorder's use

### **GRANT OF PUBLIC UTILITY EASEMENT**

For Valuable Consideration, receipt of which is hereby acknowledged, RONALD W. GUIRE AND ALICE L. GUIRE, TRUSTEES OF THE GUIRE FAMILY TRUST DATED SEPTEMBER 23, 2008 hereinafter called GRANTOR, owner of the real property herein described, grants to the PACIFIC GAS AND ELECTRIC COMPANY, a public utility easement, for any and all public purposes, over, under, and across a portion of all that certain real property situate in the unincorporated area of the County of El Dorado, State of California, described as:

### See Exhibits A2 and B2, attached hereto and made a part hereof.

Said public utility easement shall include rights of way necessary for the distribution of electric energy and communication purposes, poles, guy wires, anchors, overhead and underground wires and conduits for electric, telephone and television cable services, with the right to trim and remove trees, tree limbs, and brush, together with any and all appurtenances appertaining thereto, over, under and across said parcel.

TO HAVE AND TO HOLD said lands and interests therein unto COUNTY OF EL DORADO and its successors forever, subject, however, to the covenant, conditions, restrictions and reservations herein contained as follows, which will remain in effect for the period during which the real property or structures are used for a purpose for which federal financial assistance is extended or for another purpose involving the provision of similar services or benefits and shall be binding on COUNTY OF EL DORADO, its successors and assigns.

COUNTY OF EL DORADO, does hereby covenant and agree as a covenant running with the land for itself, successors and assigns, that

(a) no person shall on the grounds of race, color, sex, national origin, religion, age or disability, be excluded from participation in, be denied the benefits of, or be otherwise subjected to discrimination with regard to any facility located wholly or in part on, over, or under such lands hereby conveyed; and

- (b) COUNTY OF EL DORADO shall use the lands and interests in land so conveyed, in compliance with all requirements imposed by or pursuant to Title 49, Code of Federal Regulations, Department of Transportation, Subtitle A, Office of the Secretary, Part 21, Non-discrimination in federally-assisted programs of the Department of Transportation Effectuation of Title VI of the Civil Rights Act of 1964, and as Regulations may be amended; and
- (c) in the event of breach of any of the above-mentioned nondiscrimination conditions, and only after determination that it is necessary in order to effectuate the purposes of Title VI of the Civil Rights Act of 1964, the U.S. Department of Transportation shall have a right to re-enter said lands and facilities on said land, and the above-described land and facilities shall thereon revert to and vest in and become the absolute property of the U.S. Department of Transportation and its assigns as such interest existed upon COUNTY OF EL DORADO's acquisition.

IN 	WITNESS WHEREOF, GRANTORS has hereunto subscribed his name this day of, 2012.
GF	ANTORS: RONALD W. GUIRE AND ALICE L. GUIRE, TRUSTEES OF THE GUIRE FAMILY TRUST DATED SEPTEMBER 23, 2008
By:	Ronald W. Guire
By:	Alice L. Guire

(All signatures must be acknowledged by a Notary Public)

# Exhibit 'A2' (36167-3)

All that certain real property situate in Section 17 and Section 18, Township 12 North, Range 9 East, M.D.M., El Dorado County, State of California, being a portion of Parcel 1 of that particular Parcel Map filed in Book 44 of Maps at Page 80, official records said county and state more particularly described as follows:

Beginning on the northerly right of way of State Highway 193, said county and state, from which the southwesterly corner of said parcel 1 bears the following two (2) courses: 1) South 81° 53' 23" West 633.24 feet to the beginning of a curve to the left having radius of 10,048.51 feet; and 2) along said curve through a central angle of 00° 32′ 34" an arc length of 95.20 feet, said curve being subtended by a chord which bears South 81° 37' 06" West 95.20 feet; thence from said POINT OF BEGINNING leaving said right of way North 08° 06' 37" West 10.00 feet; thence South 86° 04' 14" West 58.40 feet; thence South 85° 04' 24" West 179.75 feet; thence South 75° 38' 11" West 71.04 feet; thence South 88° 58' 40" West 47.73 feet; thence North 01° 01' 20" West 30.00 feet; thence North 88° 58' 40" East 201.76 feet; thence North 84° 53' 56" East 133.21 feet; thence North 84°42' 53" East 136.75 feet; thence South 77° 58' 40" East 39.32 feet to said northerly right of way; thence along said right of way South 81° 53' 23" West 154.76 feet to the POINT OF BEGINNING. Containing 7,289 square feet more or less. See exhibit B2, attached hereto and made a part hereof.

### **END OF DESCRIPTION**

The basis of bearing for this description is CCS Zone 2 NAD83 grid north. All distances shown are grid distances. Divide distances by 0.9998518 to obtain ground distances.

The purpose of this description is to describe that portion of said parcel as an easement to Pacific Gas and Electric Company.

Loren A. Massaro

P.L.S. 8117

Dated: 06.21.2012

na a. Ma



1 of 1


## EXHIBIT 'B2'

Situate in Sections 17 and 18

Township 12 North, Range 9 East, M.D.M.

Being a portion of Parcel 1 P.M. 44-80

El Dorado County State of California



GUIRE TRUST DOC NO. 2008-60136 APN 071-500-42 PARCEL 1 P.M. 44-80

(36167 - 3)PACIFIC GAS AND ELECTRIC **EASEMENT AREA** = 7,289+- SQ. FT. N 84°42'53" E N 84°53'56" E 136.75 133.21 N 88°58'40" E 201.76 S81°53'23" W, 154.76' S 85°04'24" W 179.75 NORTHERLY RIGHT OF WAY HWY 193 POINT OF BEGINNING HIGHWAY 193 TIE TO SW COR. 1) S 81°53'23" W 633.24' 2)  $R = 10,048.51 \Delta = 00^{\circ} 32' 34'' L = 95.20'$ (L1) N 08°06'37" W 10.00' CH = S 81° 37' 06" W 95.20'

- (1) N 08°06'37" W 10.00' (2) S 86°04'14" W 58.40' (3) S 75°38'11" W 71.04' (4) S 88°58'40" W 47.73' (5) N 01°01'20" W 30.00' (6) S 77°58'40" E 39.32'
- No. 8117

  Exp. 12-31-12

  A SPECIAL MASSIFERMENT OF CALIFORNIA

RECORDING REQUESTED BY AND WHEN RECORDED MAIL TO: El Dorado County Board of Supervisors 330 Fair Lane Placerville, CA 95667 APN 071-500-42

Above section for Recorder's use

Mail Tax Statements to above: Exempt from Documentary Transfer Tax Per Revenue & Taxation Code 11922

### PUBLIC UTILITY EASEMENT

FOR VALUABLE CONSIDERATION, receipt of which is hereby acknowledged, RONALD W. GUIRE AND ALICE L. GUIRE, TRUSTEES OF THE GUIRE FAMILY TRUST DATED SEPTEMBER 23, 2008, hereinafter referred to as "Grantor", grants to the COUNTY OF EL DORADO, a political subdivision of the State of California, a public utility easement over, upon, under, and across a portion of all that certain real property situate in the unincorporated area of the County of El Dorado, State of California.

DESCRIBED IN EXHIBIT 'A1' AND DEPICTED IN EXHIBIT 'B1' ATTACHED HERETO AND MADE A PART HEREOF, WHICH DESCRIPTION IS BY THIS REFERENCE INCORPORATED HEREIN.

Said public utility easement shall include rights of way for water, sewer and gas, and for poles, guy wires, anchors, overhead and underground wires and conduits for electric, telephone and television cable services, with the right to trim and remove trees, tree limbs, and brush, together with any and all appurtenances appertaining thereto, over, under and across said parcel.

TO HAVE AND TO HOLD said lands and interests therein unto COUNTY OF EL DORADO and its successors forever, subject, however, to the covenant, conditions, restrictions and reservations herein contained as follows, which will remain in effect for the period during which the real property or structures are used for a purpose for which federal financial assistance is extended or for another purpose involving the provision of similar services or benefits and shall be binding on COUNTY OF EL DORADO, its successors and assigns.

COUNTY OF EL DORADO, does hereby covenant and agree as a covenant running with the land for itself, successors and assigns, that

- (a) no person shall on the grounds of race, color, sex, national origin, religion, age or disability, be excluded from participation in, be denied the benefits of, or be otherwise subjected to discrimination with regard to any facility located wholly or in part on, over, or under such lands hereby conveyed; and
- (b) COUNTY OF EL DORADO shall use the lands and interests in land so conveyed, in compliance with all requirements imposed by or pursuant to Title 49, Code

of Federal Regulations, Department of Transportation, Subtitle A, Office of the Secretary, Part 21, Non-discrimination in federally-assisted programs of the Department of Transportation – Effectuation of Title VI of the Civil Rights Act of 1964, and as Regulations may be amended; and

(c) in the event of breach of any of the above-mentioned nondiscrimination conditions, and only after determination that it is necessary in order to effectuate the purposes of Title VI of the Civil Rights Act of 1964, the U.S. Department of Transportation shall have a right to re-enter said lands and facilities on said land, and the above-described land and facilities shall thereon revert to and vest in and become the absolute property of the U.S. Department of Transportation and its assigns as such interest existed upon COUNTY OF EL DORADO's acquisition.

	TNESS WHEREOF, Grantor has, 2012.	herein subscribed their names on this
	TOR: RONALD W. GUIRE AN E FAMILY TRUST DATED SEP	D ALICE L. GUIRE, TRUSTEES OF THE TEMBER 23, 2008
Ву:	Ronald W. Guire, Trustee	
By:	Alice I Guire Trustee	

**Notary Acknowledgments Attached** 

# Exhibit 'A1' (36167-2 & 36167-5)

All that certain real property situate in Section 17 and Section 18, Township 12 North, Range 9 East, M.D.M., El Dorado County, State of California, being a portion of Parcel 1 of that particular Parcel Map filed in Book 44 of Maps at Page 80, official records said county and state more particularly described as follows:

### Tract 1

Beginning on the northerly right of way of State Highway 193, said county and state, from which the southwesterly corner of said parcel 1 bears the following two (2) courses: 1) South 81° 53′ 23″ West 48.04 feet to the beginning of a curve to the left having radius of 10,058.51 feet; and 2) along said curve through a central angle of 00° 32′ 34″ an arc length of 95.20 feet, said curve being subtended by a chord which bears South 81° 37′ 06″ West 95.20 feet; thence from said POINT OF BEGINNING leaving said right of way North 78° 06′ 01″ East 92.34; thence North 80° 06′ 35″ East 125.46 feet; thence South 08° 06′ 37″ East 10.00 feet to said northerly right of way; thence along said right of way South 81° 53′ 23″ West a distance of 217.54 feet to the POINT OF BEGINNING. Containing 1,290 square feet more or less.

### Together with:

### Tract 2

Beginning on the northerly right of way of State Highway 193, said county and state, from which the southwesterly corner of said parcel 1 bears the following two (2) courses: 1) South 81° 53′ 23″ West 787.99 feet to the beginning of a curve to the left having radius of 10,058.51 feet; and 2) along said curve through a central angle of 00° 32′ 34″ an arc length of 95.20 feet, said curve being subtended by a chord which bears South 81° 37′ 06″ West 95.20 feet; thence from said POINT OF BEGINNING leaving said right of way North 77° 58′ 40″ West 9.58 feet; thence , North 82° 44′ 49″ East 150.73 feet; thence South 08° 06′ 37″ East 1.04 feet to said right of way; thence along said right of way South 81° 53′ 23″ West 141.89 feet to the POINT OF BEGINNING. Containing 312 square feet more or less. See Exhibit 'B1', attached hereto and made a part hereof.

### **END OF DESCRIPTION**

The basis of bearing for this description is CCS Zone 2 NAD83 grid north. All distances shown are grid distances. Divide distances by 0.9998518 to obtain ground distances

The purpose of this description is to describe those portions of said parcel as an easement for public utilities purposes.

Loren A. Massaro

P.L.S. 8117

Dated: 06.21.2012



### EXHIBIT 'B1' Situate in Sections 17 and 18 Township 12 North, Range 9 East, M.D.M. Being a portion of Parcel 1 P.M. 44-80 El Dorado County State of California GUIRE TRUST DOC NO. 2008-60136 APN 071-500-42 Grid North Scale 1"=300' PARCEL 1 P.M. 44-80 SEE DETAIL B TRACT 2 SEE DETAIL A TRACT 1 193 HIGHWAY (36167 - 2) TRACT 1 **PUBLIC UTILITY EASEMENT** TIE TO SW COR. S 08°06'37" E AREA = 1290 +- SQ. FT.1) S 81°53'23" W 48.04' 10.00' 2) (C1) 125.46 POINT OF BEGINNING N 80°06'35" E TRACT 1 N 78°06'01" E 92.34 217.54 NORTHERLY RIGHT OF WAY HWY 193 S 81°53'23" W **DETAIL A TRACT 1** (36167 - 5)Scale 1"=50 TRACT 2 TIE TO SW COR. Exp. 12-31-17 **PUBLIC UTILITY EASEMENT** 1) S 81°53'23" W S 08°06'37" E AREA = 312+-SQ. FT.787.99' 1.04 2)(C1) 150.73 N 82°44'49" E 141.89 NORTHERLY RIGHT OF WAY HWY 193 (C1) $R = 10,058.51 \Delta = 00^{\circ} 32' 34"$ POINT OF BEGINNING **DETAIL B TRACT 2** L = 95.20'TRACT 2 CH = S 81° 37' 06" W 95.20' N 77°58'40" W 9.58'

RECORDING REQUESTED BY AND WHEN RECORDED, RETURN TO: County of El Dorado Board of Supervisors 330 Fair Lane Placerville, CA 95667

### CERTIFICATE OF ACCEPTANCE

This is to certify that the interest in re-			
Easement dated,2012			
GUIRE, TRUSTEES OF THE GU			
23, 2008, is hereby accepted by order and the grantee consents to the records			
and the grantee consents to the records	аноп и	nereor by its dury authoriz	zed Officer.
APN: 071-500-42			
Dated this day of	, 2	012.	
		ADO	
1	Ву:		
		D 1 CC '	, Chair
ATTEST:		Board of Supervisors	
ATTEST:			
James S. Mitrisin			
Clerk of the Board of Supervisors			
-			
Dv.			
By:	Menonius en amananta		

RECORDING REQUESTED BY AND WHEN RECORDED RETURN TO: El Dorado County Board of Supervisors 330 Fair Lane Placerville, CA 95667 APN: 071-500-42

Above section for Recorder's use

Mail Tax Statements to above.

Exempt from Documentary Transfer Tax
Per Revenue and Taxation Code 11922

### GRANT OF DRAINAGE EASEMENT

FOR VALUABLE CONSIDERATION, receipt of which is hereby acknowledged, RONALD W. GUIRE AND ALICE L. GUIRE, TRUSTEES OF THE GUIRE FAMILY TRUST DATED SEPTEMBER 23, 2008, hereinafter referred to as "Grantor", grants to the COUNTY OF EL DORADO, a political subdivision of the State of California, a drainage easement for construction and maintenance of drainage facilities together with any and all appurtenances appertaining thereto, over, under, upon, and across a portion of all that certain real property situate in the unincorporated area of the County of El Dorado, State of California,

# DESCRIBED IN EXHIBIT 'A' AND DEPICTED IN EXHIBIT 'B' ATTACHED HERETO AND MADE A PART HEREOF, WHICH DESCRIPTION IS BY THIS REFERENCE INCORPORATED HEREIN.

TO HAVE AND TO HOLD said lands and interests therein unto COUNTY OF EL DORADO and its successors forever, subject, however, to the covenant, conditions, restrictions and reservations herein contained as follows, which will remain in effect for the period during which the real property or structures are used for a purpose for which federal financial assistance is extended or for another purpose involving the provision of similar services or benefits and shall be binding on COUNTY OF EL DORADO, its successors and assigns.

COUNTY OF EL DORADO, does hereby covenant and agree as a covenant running with the land for itself, successors and assigns, that

- (a) no person shall on the grounds of race, color, sex, national origin, religion, age or disability, be excluded from participation in, be denied the benefits of, or be otherwise subjected to discrimination with regard to any facility located wholly or in part on, over, or under such lands hereby conveyed; and
- (b) COUNTY OF EL DORADO shall use the lands and interests in land so conveyed, in compliance with all requirements imposed by or pursuant to Title 49, Code of Federal Regulations, Department of Transportation, Subtitle A, Office of the Secretary, Part 21, Non-discrimination in federally-assisted programs of the Department of Transportation Effectuation of Title VI of the Civil Rights Act of 1964, and as Regulations may be amended; and

above-described land and facilities shall thereon revert to and vest in and become the absolute property of the U.S. Department of Transportation and its assigns as such interest existed upon COUNTY OF EL DORADO's acquisition.

IN WITNESS WHEREOF, Grantor has herein subscribed their names on this \_\_\_\_\_\_ day of \_\_\_\_\_\_, 2012.

GRANTOR: RONALD W. GUIRE AND ALICE L. GUIRE, TRUSTEES OF THE GUIRE FAMILY TRUST DATED SEPTEMBER 23, 2008

By: \_\_\_\_\_\_ Ronald W. Guire, Trustee

(c) in the event of breach of any of the above-mentioned nondiscrimination

conditions, and only after determination that it is necessary in order to effectuate the purposes of Title VI of the Civil Rights Act of 1964, the U.S. Department of Transportation shall have a right to re-enter said lands and facilities on said land, and the

Notary Acknowledgements Follow

Alice L. Guire, Trustee

# Exhibit 'A' (36167-1 & 36167-6 )

All that certain real property situate in Section 17 and Section 18, Township 12 North, Range 9 East, M.D.M., El Dorado County, State of California, being a portion of Parcel 1 of that particular Parcel Map filed in Book 44 of Maps at Page 80, official records said county and state more particularly described as follows:

### Tract 1

Beginning on the northerly right of way of State Highway 193, said county and state, at the southwest corner of said parcel; thence from said POINT OF BEGINNING along the westerly boundary of said parcel North 30° 12' 39" East 12.84 feet to the beginning of a non-tangent curve to the right having a radius of 10,058.51 feet; thence leaving said boundary, along said curve through a central angle of 00° 06' 40" an arc length of 19.50 feet, said curve being subtended by a chord which bears North 81° 26' 54" East 19.50 feet; thence South 08° 29' 46" East 10.00 feet to said northerly right of way and the beginning of a non tangent curve the left having a radius of 10,048.51 feet; thence along said right of way and curve through a central angle of 00° 09' 25" an arc length of 27.53 feet, said curve being subtended by a chord which bears South 81° 25' 31" West 27.53 feet to the POINT OF BEGINNING. Containing 235 square feet more or less.

### Together with:

### Tract 2

Beginning on the northerly right of way of State Highway 193, said county and state, from which the southeasterly corner of said parcel 1 bears along a curve to the left having a radius of 2,049.70 feet, through a central angle of 01° 51' 52" an arc length of 66.70 feet, said curve being subtended by a chord which bears

North 71° 30' 46" East 66.70 feet; thence from said POINT OF BEGINNNING along said right of way along a curve to the right having a radius of 2,049.70 feet through a central angle of 09° 26' 41" an arc length of 337.87 feet, said curve being subtended by a chord which bears South 77° 10' 03" West 337.49 feet; thence South 81° 53' 23" West 19.71 feet; thence leaving said right of way North 08° 06' 37" West 15.00 feet; thence North 81° 53' 23" East 19.71 feet to the beginning of a curve to the left having a radius of 2,034.70 feet; thence along said curve through a central angle of 09° 26' 41" an arc length of 335.40 feet, said curve being subtended by a chord which bears North 77° 10' 03" East 335.02 feet; thence South 17° 33' 18" East 15.00 feet to the POINT OF BEGINNING. Containing 5,345 square feet more or less. See Exhibit 'B', attached hereto and made a part hereof.

### **END OF DESCRIPTION**

The basis of bearing for this description is CCS Zone 2 NAD83 grid north. All distances shown are grid distances. Divide distances by 0.9998518 to obtain ground distances

The purpose of this description is to describe those portions of said parcel as an easement for drainage purposes.

Loren A. Massaro

P.L.S. 8117

Dated: 00.21.2012

No. 8117

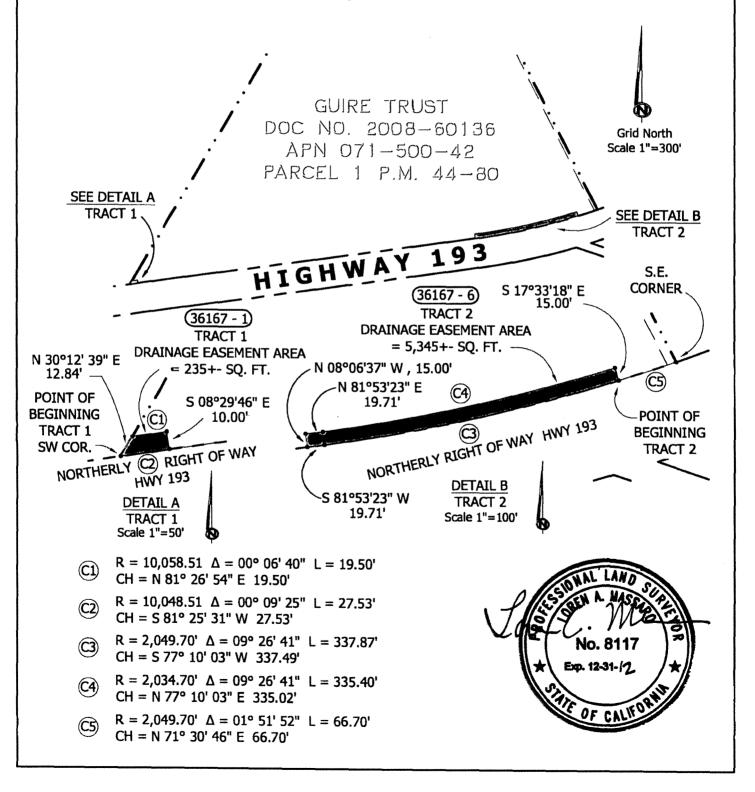
## EXHIBIT 'B'

Situate in Sections 17 and 18

Township 12 North, Range 9 East, M.D.M.

Being a portion of Parcel 1 P.M. 44-80

El Dorado County State of California



RECORDING REQUESTED BY AND WHEN RECORDED, RETURN TO: County of El Dorado Board of Supervisors 330 Fair Lane Placerville, CA 95667

### CERTIFICATE OF ACCEPTANCE

	l property conveyed by the Grant of Drainage
Easement dated,2012, from,2012,	om RONALD W. GUIRE AND ALICE L.
	E FAMILY TRUST DATED SEPTEMBER
	the County of El Dorado Board of Supervisors
and the grantee consents to the recordation	thereof by its duly authorized officer.
APN: 071-500-42	
Dated this day of	2012
Dated this day of	, 2012.
	COUNTY OF EL DORADO
	COUNT OF EL PORTIDO
By:	
	, Chair
	Board of Supervisors
ATTEST:	
~ ~	
James S. Mitrisin	
Clerk of the Board of Supervisors	
D.,,	
By: Deputy Clerk	

RECORDING REQUESTED BY AND WHEN RECORDED MAIL TO:
County of El Dorado
Department of Transportation
Board of Supervisors
330 Fair Lane
Placerville, CA 95667

APN: 071-500-42

Project: Northside School Class Bike Path Project

SPACE ABOVE THIS LINE FOR RECORDERS USE ONLY

### TEMPORARY CONSTRUCTION EASEMENT

RONALD W. GUIRE AND ALICE L. GUIRE, TRUSTEES OF THE GUIRE FAMILY TRUST DATED SEPTEMBER 23, 2008, hereinafter referred to as "Grantor", grant to the COUNTY OF EL DORADO, a political subdivision of the State of California, hereinafter referred to as "Grantee", a temporary construction easement over, upon, and across a portion of that real property in the unincorporated area of the County of El Dorado, State of California, described as:

## See Exhibits "A4" and "B4" attached hereto and by reference is made a part hereof.

This temporary construction easement is granted under the express conditions listed below:

- In consideration of \$517.64 (FIVE-HUNDRED SEVENTEEN DOLLARS AND 64/100) and other good and valuable consideration, the receipt and sufficiency of which is hereby acknowledged, Grantor does hereby Grant to Grantee an easement for temporary construction over and across those identified portions of the Grantor parcel.
- Grantor represents and warrants that they are the owner of the property described in Exhibit A1 and depicted on the map in Exhibit B1 attached hereto and made a part hereof, and that Grantor has the exclusive right to grant the temporary construction easement.
- 3. This temporary construction easement is necessary for the purpose of constructing the Northside School Class I Bike Path Phase 1 (SR193) Project #72304 (Project). Specifically, this temporary construction easement shall allow Grantee or its agents, employees, and contractors the right of ingress and egress as may be reasonably necessary for construction purposes, inclusive of such repairs, replacements, and removals as may be from time to time required as well as for other purposes incidental to construction of the project, including any staging, stockpiling, and parking of construction vehicles or equipment. This temporary construction easement shall not be revoked and shall not expire until the recordation of the Notice of Completion of

the Project. Included within this temporary construction easement is the right of ingress and egress of Grantee, its agents, employees, and contractors for warranty repairs and the correction of defects in the work within the first year following completion of construction. This right during the one-year warranty period survives the expiration of this easement.

- 4. Compensation under this temporary construction easement covers the construction period estimated to be 24 (Twenty-Four) months of construction, together with the one-year warranty period. In the event that construction of the Project is not completed within 24 (Twenty-Four) months of commencement of construction, Grantor shall be entitled to additional compensation as follows: For each month thereafter, the sum of \$21.57 (Twenty-One Dollars and Fifty-Seven Cents) monthly will be paid to the Grantor, until construction is completed.
- 5. Grantee agrees to indemnify and hold harmless Grantor from and against any liability arising out of the entry onto the property by Grantee or its agents, employees, and contractors during the term of this temporary construction easement. In the event of property damage, Grantee, at its sole option, may either repair the damage or pay the estimated costs for the repair.

# RONALD W. GUIRE AND ALICE L. GUIRE, TRUSTEES OF THE GUIRE FAMILY TRUST DATED SEPTEMBER 23, 2008

Exec	uted on:,	2012
Ву:		
	Ronald W. Guire, Trustee	
Ву:	Alice L. Guire, Trustee	

(A Notary Public Must Acknowledge All Signatures)

### Exhibit 'A4' (36167-7)

All that certain real property situate in Section 17 and Section 18, Township 12 North, Range 9 East, M.D.M., El Dorado County, State of California, being a portion of Parcel 1 of that particular Parcel Map filed in Book 44 of Maps at Page 80, official records said county and state more particularly described as follows:

Beginning at a point from which the southwesterly corner of said parcel 1 bears the following three (3) courses: 1) South 08° 06' 37" East 9.54 feet; 2) South 81° 53' 23" West 250.57 feet to the beginning of a curve to the left having radius of 10,048.51 feet; and 3) along said curve through a central angle of 00° 32′ 34" an arc length of 95.20 feet, said curve being subtended by a chord which bears South 81° 37′ 06" West 95.20 feet; thence from said POINT OF BEGINNING North 08° 06' 37" West 18.94 feet; thence North 75° 38' 11" East 145.28 feet; thence North 85° 04' 24" East 196.16 feet; thence South 05° 06' 04" East 20.26 feet; thence South 86° 04' 14" West 14.82 feet; thence South 85° 04' 24" West 179.75 feet; thence South 75° 38' 11" West 130.73 feet; thence South 80° 06' 35" West 15.01 feet to the POINT OF BEGINNING, containing 6,811 square feet or 0.16 acres more or less. See Exhibit B4, attached hereto and made a part hereof.

### **END OF DESCRIPTION**

The basis of bearing for this description is CCS Zone 2 NAD83 grid north. All distances shown are grid distances. Divide distances by 0.9998518 to obtain ground distances.

The purpose of this description is to describe that portion of said parcel for construction easement purposes.

Loren A. Massaro

P.L.S. 8117

Associate Land Surveyor El Dorado County D.O.T.

Dated: 10.16.2012

1 of 1

No. 8117

Exp. 12-31- 17

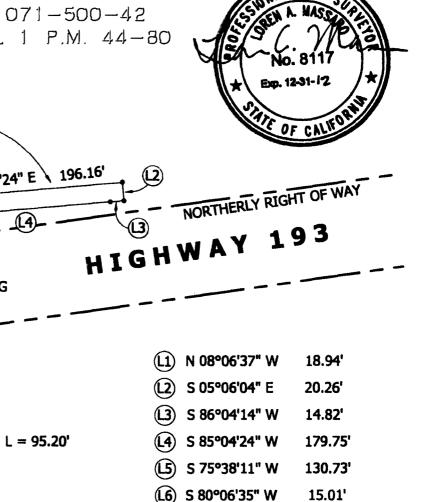
## **EXHIBIT 'B4'**

Situate in Sections 17 and 18 Township 12 North, Range 9 East, M.D.M. Being a portion of Parcel 1 P.M. 44-80 El Dorado County State of California



36167 - 7 **CONSTRUCTION EASEMENT** AREA = 6811 + - SQ. FT.,0.16 ACRES+-

GUIRE TRUST DOC NO. 2008-60136 APN 071-500-42 PARCEL 1 P.M. 44-80



RECORDING REQUESTED BY AND
WHEN RECORDED, RETURN TO:

County of El Dorado
Board of Supervisors
330 Fair Lane
Placerville, CA 95667

### CERTIFICATE OF ACCEPTANCE

This is to certify that the interest								
Construction Easement dated	OF Topted	THE d by	GUIRE order of t	FAMI he Cou	ILY nty o	TRI of El	UST Dorac	<b>DATED</b> do Board
APN: 071-500-42								
Dated this day of	, 2	2012.						
		CO	UNTY O	F EL D	OR.	ADO	•	
В	Зу:						, Chai	 r
ATTEST:		Воа	ırd of Sup	ervisors	S	,	, Cirai	
James S. Mitrisin Clerk of the Board of Supervisors								
By:								