Project # 72306

Escrow #: 205-14079

ACQUISITION AGREEMENT FOR PUBLIC PURPOSES

This Agreement ("Agreement") is made by and between THE COUNTY OF EL DORADO, a political

subdivision of the State of California ("County"), and RICHARD E. FIESELER AND KRISTINE

FIESELER, TRUSTEES OF THE FIESELER FAMILY TRUST DATED APRIL 6, 2010, referred

to herein as ("Sellers"), with reference to the following facts:

RECITALS

A. Sellers own that certain real property located in the unincorporated area of the County of El

Dorado, California, a legal description of which is attached hereto as Exhibit A (the "Property").

B. Sellers desire to sell and County desires to acquire for public purposes, a portion of the Property,

in fee by Grant Deed as described and depicted in Exhibit B and the exhibits thereto, and a

Temporary Construction Easement as described and depicted in Exhibit C and the exhibits

thereto, all of which are attached hereto and collectively referred to hereinafter as "the

Acquisition Properties", on the terms and conditions herein set forth.

NOW, THEREFORE, in consideration of the mutual covenants and conditions herein contained, the

parties hereto agree as follows:

AGREEMENT

1. ACQUISITION

Sellers hereby agree to sell to County and County, upon approval by Board of Supervisors, hereby

agree to acquire from Sellers, the Acquisition Properties, as described and depicted in the attached

1

Exhibits B, and C and the exhibits thereto.

Seller's Initials RY, RY

12-1386 B 1 of 32

Project # 72306

Escrow #: 205-14079

2. JUST COMPENSATION

The just compensation for the Acquisition Properties is in the amount of \$2,088.50 for the fee title,

damages of \$4,190.00 and \$599.00 for the Temporary Construction Easement, for a total amount

of \$6,877.50 rounded to \$6,890.00 (Six-thousand Eight-hundred Ninety Dollars, exactly). Sellers

and County hereby acknowledge that the total amount of just compensation to the Sellers is \$6,890.00.

3. ESCROW

The acquisition of the Acquisition Properties shall be consummated by means of Escrow No. 205-

14079, which has been opened at Placer Title Company ("Escrow Holder"), 3860 El Dorado Hills Blvd.,

#502, El Dorado Hills, CA 95762; Attention: Becky Slak. This Agreement shall, to the extent possible,

act as escrow instructions. The parties shall execute all further escrow instructions required by Escrow

Holder. All such further escrow instructions, however, shall be consistent with this Agreement, which

shall control. The "Close of Escrow" is defined to be the recordation of the Grant Deed and Temporary

Construction Easement from Sellers to County for the Acquisition Properties. Sellers and County agree

to deposit in escrow all instruments, documents, and writings identified or reasonably required to close

escrow. The escrow must be closed no later than May 30, 2013, unless the closing date is extended by

mutual agreement of the parties pursuant to the terms of this Agreement.

4. ESCROW AND OTHER FEES

County shall pay:

A. The Escrow Holder's fees; and

B. Recording fees, if applicable; and

C. The premium for the policy of title insurance; and

Seller's Initials Ry. 37

Project # 72306

Escrow #: 205-14079

D. Documentary transfer tax, if any; and

E. All costs of executing and delivering the Grant Deed and Temporary Construction Easement.

5. TITLE

Sellers shall by Grant Deed and Temporary Construction Easement convey to the County, the

Acquisition Properties free and clear of title defects, liens, encumbrances, taxes, and deeds of trust.

Title to the Acquisition Properties shall vest in the County subject only to:

A. Covenants, conditions, restrictions and reservations of record, if any; and

B. Easements or rights of way over the land for public or quasi-public utility or public road

purposes, as contained in Placer Title Company Preliminary Report Order No. 205-14079, if

any; and

C. Exceptions numbered 1, 2, 3 and 4 paid current, and subject to item 5, 6, 7 and 10 as listed in

said preliminary title report.

Sellers agree all other exceptions to title will be removed prior to Close of Escrow. County will obtain a

California Land Title Association standard policy of title insurance in the amount of the Purchase Price

showing title vested in the County, insuring that title to the Acquisition Properties is vested in County

free and clear of all title defects, liens, encumbrances, conditions, covenants, restrictions, and other

adverse interests of record or known to Sellers, subject only to those exceptions set forth hereinabove.

6. AGREEMENT DECLARING RESTRICTIVE COVENANTS (ADRC)

Sellers acknowledges that County will use federal funds for the acquisition of the land rights for this

Project. County has entered into a Master Agreement, Administering Agency – State Agreement for

Federal Aid Projects, Agreement No. 03-5925R, effective February 14, 2007. County has agreed to

3

Seller's Initials R F F

Sellers: Fieseler

APN: 071-390-09

Project # 72306

Escrow #: 205-14079

comply with the terms and conditions of that Agreement, which include compliance with all Fair

Employment Practices and with all Nondiscrimination Assurances as are contained in said Master

Agreement, including the addition of certain covenants as contained in the Easement Deed being

conveyed by Sellers, and as shown in Exhibit B and the exhibits thereto, attached hereto and

incorporated by reference herein.

7. WARRANTIES

Sellers warrant that:

A. Sellers own the Property, free and clear of all liens, licenses, claims, encumbrances, easements,

and encroachments on the Property from adjacent properties, encroachments by improvements

on the Property onto adjacent properties, and rights of way of any nature, not disclosed by the

public record.

B. Sellers have no knowledge of any pending litigation involving the Property.

C. Sellers have no knowledge of any violations of, or notices concerning defects or noncompliance

with, any applicable code statute, regulation, or judicial order pertaining to the Property.

D. All warranties, covenants, and other obligations described in this contract section and elsewhere

in this Agreement shall survive delivery of the deed.

8. PRORATION OF TAXES

All real property taxes shall be prorated in accordance with Revenue and Taxation Code Section 4986

as of the Close of Escrow. Sellers authorizes Escrow Holder to deduct and pay from the just

compensation any amount necessary to satisfy any delinquent taxes due, together with penalties and

interest thereon, which shall be cleared from the title to the Property prior to Close of Escrow. Escrow

4

Seller's Initials (1 3 1

Project # 72306

Escrow #: 205-14079

Holder shall deduct and pay from the just compensation any pro-ration credits due to County for real

property taxes and assessments directly to the County of El Dorado Tax Collector's Office in lieu of

refunding such amounts to County through escrow.

9. ASSESSMENTS

It is agreed that Sellers shall be responsible for the payment of any assessments, bonds, charges, or liens

imposed upon the Property by any federal, state, or local government agency, including AT&T and

Pacific Gas & Electric Company. Sellers agree to indemnify and hold County harmless from any claim

arising there from. Sellers authorize Escrow Holder to deduct and pay from the just compensation any

amount necessary to satisfy any delinquent assessments, bonds, charges, or liens, together with penalties

and interest thereon, which shall be cleared from the title to the Property prior to Close of Escrow.

10. NO ENVIRONMENTAL VIOLATIONS

Sellers represent that, to the best of Sellers's knowledge, Sellers know of no fact or circumstance which

would give rise to a claim or administrative proceeding that the Property is in violation of any federal,

state, or local law, ordinance, or regulation relating to the environmental conditions on, under, or about

the Property, including, but not limited to, soil and groundwater contamination.

11. POSSESSION

It is agreed and confirmed by the parties hereto that notwithstanding other provisions in this Agreement,

the right to possession and use of the Acquisition Properties by the County or County's contractors or

authorized agents, for the purpose of performing activities related to and incidental to the construction

of improvements incidental to Northside School Class I Bike Path Phase 2 Project #72306, inclusive of

the right to remove and dispose of any existing improvements, shall commence upon the last date of

Seller's Initials Ry. 37

Project # 72306

Escrow #: 205-14079

execution of this Agreement by Sellers and County. The amount of the just compensation shown in

Section 2 herein includes, but is not limited to, full payment for such possession and use, including

damages, if any, from said date.

12. COUNTERPARTS

This Agreement may be executed in one or more counterparts, each of which shall be an original and all

of which together shall constitute one and the same instrument.

13. <u>REAL ESTATE BROKER</u>

Sellers have not employed a broker or sales agent in connection with the sale of the Acquisition

Properties, and Sellers shall indemnify, defend and hold the County free and harmless from any action

or claim arising out of a claimed agreement by Sellers to pay any commission or other compensation to

any broker or sales agent in connection with this transaction.

14. ITEMS TO BE DELIVERED AT CLOSE OF ESCROW

A. Sellers shall execute and deliver to Escrow Holder the Grant Deeds for the Acquisition

Properties prior to the Close of Escrow, for delivery to the County at Close of Escrow.

B. County shall deliver to Escrow Holder prior to the Close of Escrow, for delivery or

disbursement at Close of Escrow, funds in an amount equal to those shown in Section 2,

together with County's Certificates of Acceptance to be attached to and recorded with the Grant

Deed and Temporary Construction Easement.

C. Escrow Holder shall:

(i) Record the Grant Deed and Temporary Construction Easement for the Acquisitions,

(ii) Properties described and depicted in Exhibit B and C and the exhibits thereto,

6

Seller's Initial 2. 3.7

12-1386 B 6 of 32

Project # 72306

Escrow #: 205-14079

together with County's Certificates of Acceptance.

(iii) Cause the policy of title insurance to be issued.

(iv) Deliver the just compensation to Sellers.

15. TIME IS OF THE ESSENCE

Time is of the essence to this Agreement. This Agreement may not be extended, modified, altered, or

changed except in writing signed by County and Sellers.

16. BEST EFFORTS

County and Sellers shall act in good faith and use their best efforts after the effective date hereof to

ensure that their respective obligations hereunder are fully and punctually performed. County and

Sellers shall perform any further acts and execute and deliver any other documents or instruments that

may be reasonably necessary to carry out the provisions of this Agreement.

17. NOTICES

All communications and notices required or permitted by this Agreement shall be in writing and shall be

deemed to have been given on the earlier of the date when actually delivered to Sellers or County by the

other or three (3) days after being deposited in the United States mail, postage prepaid, and addressed as

follows, unless and until either of such parties notifies the other in accordance with this paragraph of a

change of address:

SELLERS:

Richard E. Fieseler and Kristine Fieseler

3170 State Hwy. 49

Cool, CA 95614

Seller's Initials of

Sellers: Fieseler APN: 071-390-09 Project # 72306

Escrow #: 205-14079

COUNTY: County of El Dorado

Board of Supervisors

Attention: Clerk of the Board

330 Fair Lane

Placerville, CA 95667

COPY TO: County of El Dorado

Department of Transportation

Attn: R/W Unit 2850 Fairlane Court Placerville, CA 95667

18. BINDING EFFECT

This Agreement shall be binding on and inure to the benefit of the parties to this Agreement, their heirs, personal representatives, successors, and assigns except as otherwise provided in this Agreement.

19. GOVERNING LAW

This Agreement and the legal relations between the parties shall be governed by and construed in accordance with the laws of the State of California.

20. HEADINGS

The headings of the articles and sections of this Agreement are inserted for convenience only. They do not constitute part of this Agreement and shall not be used in its construction.

21. WAIVER

The waiver by any party to this Agreement of a breach of any provision of this Agreement shall not be deemed a continuing waiver or a waiver of any subsequent breach of that or any other provision of this Agreement.

22. ATTORNEY'S FEES

In any action or proceeding at law or in equity brought to enforce any provision of this Agreement, the

Project # 72306

Escrow #: 205-14079

prevailing party shall be entitled to all reasonable attorney's fees, costs, and expenses incurred in said

action or proceeding.

23. <u>LEASE WARRANTY PROVISION</u>

Sellers warrants that there are no oral or written leases on all or any portion of the property exceeding a

period of one month.

24. CONSTRUCTION CONTRACT WORK

County or County's contractors or authorized agents shall, at the time of construction, perform the

following construction work on the Sellers's remaining property:

A. County or County's contractor or authorized agent will give Sellers at least 30

days notice when any fencing work is to be performed. Should a gate post be

removed, replacement post must be of like kind able to support a 14-foot gate.

B Existing trees and bushes in conflict with project will be removed by Sellers.

(See attached Exhibit D)

C During the period of time when fencing work is not being performed by County

or County's contractor or authorized agent, County's contractor or authorized

agent will not open Seller's gates, drop fencing or deposit on Seller's property

construction materials.

D. Sellers to be listed as additional insured by County or County's contractor or

authorized agent during performance of construction contract work.

All work done under this Agreement shall conform to all applicable building, fire and sanitary laws,

ordinances, and regulations relating to such work, and shall be done in a good and workmanlike manner.

Seller's Initials RY, 37

Sellers: Fieseler

APN: 071-390-09 Project # 72306

Escrow #: 205-14079

All structures, improvements or other facilities, when removed and relocated, or reconstructed by

County, shall be left in as good a condition as found.

25. PERMISSION TO ENTER FOR CONSTRUCTION PURPOSES

Permission is hereby granted to County, the County's contractor or its authorized agent to enter Sellers's

Property, (Assessor's Parcel Number 071-390-09) where necessary, to perform the work as described in

Section 24 of this Agreement. Seller understands and agrees that after completion of the work described

in Section 24, said facilities, except utility facilities, will be considered Seller's sole property and Seller

will be responsible for their maintenance and repair.

26. EFFECTIVE DATE

This Agreement shall be subject to the approval of the County's Board of Supervisors after due notice

and in accordance with the provisions of applicable law.

27. ENTIRE AGREEMENT

This Agreement constitutes the entire agreement between the parties pertaining to the subject matter

hereof. No amendment, supplement, modification, waiver, or termination of this Agreement shall be

binding unless executed in writing by the party to be bound thereby.

Seller's Initials R L. 34

Sellers: Fieseler APN: 071-390-09 Project # 72306 Escrow #: 205-14079

SELLERS: RICHARD E. FIESELER AND KRISTINE FIESELER, TRUSTEES OF THE FIESELER FAMILY TRUST DATED APRIL 6, 2010

Date: <u>-23-2013</u> By:	Richard E. Fieseler Trustee	
Date: <u>/-23-20/3</u> By:	Bristine Fieseler, Trustee	
COUNTY OF EL DORADO:		
D. (
Date:	By: , Chair	VIII TATALON AND AND AND AND AND AND AND AND AND AN
	Board of Supervisors	
ATTEST:		
James S. Mitrisin		
Clerk of the Board of Supervisors		
Ву:		
Denuty Clerk		

Seller's Initials R J.

EXHIBIT "A" LEGAL DESCRIPTION

THE LAND DESCRIBED HEREIN IS SITUATED IN THE STATE OF CALIFORNIA, COUNTY OF ELDORADO, UNINCORPORATED AREA, AND IS DESCRIBED AS FOLLOWS:

A PORTION OF THE SOUTH 1/2 OF SECTION 18 AND A PORTION OF THE WEST 1/2 OF SECTION 19, TOWNSHIP 12 NORTH, RANGE 9 EAST, M.D.M., MORE PARTICULARLY DESCRIBED AS FOLLOWS:

PARCEL 1, AS SHOWN ON THE PARCEL MAP, FILED NOVEMBER 29, 1988 IN BOOK 39, OF PARCEL MAPS AT PAGE 145, EL DORADO COUNTY RECORDS.

A.P.N. 071-390-09-100

EXHIBIT "B"

RECORDING REQUESTED BY AND WHEN RECORDED MAIL TO:

El Dorado County Board of Supervisors 330 Fair Lane Placerville, CA 95667 APN: 071-390-10

Above section for Recorder's use

Mail Tax Statements to above. Exempt from Documentary Transfer Tax Per Revenue and Taxation Code 11922

GRANT DEED

FOR VALUABLE CONSIDERATION, receipt of which is hereby acknowledged, RICHARD E. FIESELER AND KRISTINE FIESELER, TRUSTEES OF THE FIESELER FAMILY TRUST DATED APRIL 6, 2010, hereinafter referred to as "Grantor", grant to the COUNTY OF EL DORADO, a political subdivision of the State of California, all that certain real property, in fee, situate in the unincorporated area of the County of El Dorado, State of California,

DESCRIBED IN EXHIBIT "A" AND AS DEPICTED IN EXHIBIT "B" ATTACHED HERETO AND MADE A PART HEREOF, WHICH DESCRIPTION IS BY THIS REFERENCE INCORPORATED HEREIN.

TO HAVE AND TO HOLD said lands and interests therein unto COUNTY OF EL DORADO and its successors forever, subject, however, to the covenant, conditions, restrictions and reservations herein contained as follows, which will remain in effect for the period during which the real property or structures are used for a purpose for which federal financial assistance is extended or for another purpose involving the provision of similar services or benefits and shall be binding on COUNTY OF EL DORADO, its successors and assigns.

COUNTY OF EL DORADO, does hereby covenant and agree as a covenant running with the land for itself, successors and assigns, that

- (a) no person shall on the grounds of race, color, sex, national origin, religion, age or disability, be excluded from participation in, be denied the benefits of, or be otherwise subjected to discrimination with regard to any facility located wholly or in part on, over, or under such lands hereby conveyed; and
- (b) COUNTY OF EL DORADO shall use the lands and interests in land so conveyed, in compliance with all requirements imposed by or pursuant to Title 49, Code of Federal Regulations, Department of Transportation, Subtitle A, Office of the Secretary, Part 21, Non-discrimination in federally-assisted programs of the Department of Transportation Effectuation of Title VI of the Civil Rights Act of 1964, and as Regulations may be amended; and
- (c) in the event of breach of any of the above-mentioned nondiscrimination conditions, and only after determination that it is necessary in order to effectuate the

EXHIBIT "B"

purposes of Title VI of the Civil Rights Act of 1964, the U.S. Department of Transportation shall have a right to re-enter said lands and facilities on said land, and the above-described land and facilities shall thereon revert to and vest in and become the absolute property of the U.S. Department of Transportation and its assigns as such interest existed upon COUNTY OF EL DORADO's acquisition.

day of	OF , Grantor has herein subscribed their names on this, 2013.
	DE. FIESELER AND KRISTINE FIESELER, TRUSTEES MILY TRUST DATED APRIL 6, 2010
Date:By	: Richard E. Fieseler, Trustee
Date:By	: Kristine Fieseler, Trustee

Notary Acknowledgements To Follow

Exhibit 'A' (36171-2)

All that certain real property situate in the West One-Half of Section 19, Township 12 North, Range 9 East, M.D.M., El Dorado County, State of California, being a portion of Parcel 1 of that particular Parcel Map filed in Book 39 of Parcel Maps at Page 145, official records said county and state more particularly described as follows:

Beginning at the northeast comer of said Parcel 1, and the beginning of a curve to the right having a radius of 1,949.71 feet; thence from said POINT OF BEGINNING along said curve and the westerly right of way line of Highway 49, said county and state, through a central angle of 08° 01' 05" an arc length of 272.84 feet, said curve being subtended by a chord which bears South 21° 00' 35" West 272.62 feet; thence South 25° 01' 07" West 285.99 feet to the southeast corner of said Parcel 1; thence leaving said right of way along the southerly line of said Parcel 1 South 89° 22' 46" West 4.19 feet; thence leaving said southerly line North 16° 47' 45" East 29.53 feet; thence North 25° 01' 07" East 258.58 feet; thence North 23° 27' 58" East 141.06 feet; thence North 20° 12' 52" East 129.78 feet to the northerly line of said Parcel 1; thence along said northerly line South 89° 00' 23" East 3.98 feet to the POINT OF BEGINNING. Containing 4,177 square feet more or less. See Exhibit 'B', attached hereto and made a part hereof.

Together with, underlying fee interest, if any, contiguous to the above-described property in and to the adjoining public way.

END OF DESCRIPTION

The basis of bearing for this description is CCS Zone 2 NAD83 grid north. All distances shown are grid distances. Divide distances by 0.9998518 to obtain ground distances.

The purpose of this description is to describe that portion of said parcel for right of way purposes.

Inren A Massaro

P.L.S. 8117

Dated: 09.26.20n

Loft

EXHIBIT 'B'

Situate in the West One-Half of Section 19, Township 12 North, Range 9 East, M.D.M. Being a portion of Parcel 1, P.M. 39-145 El Dorado County State of California

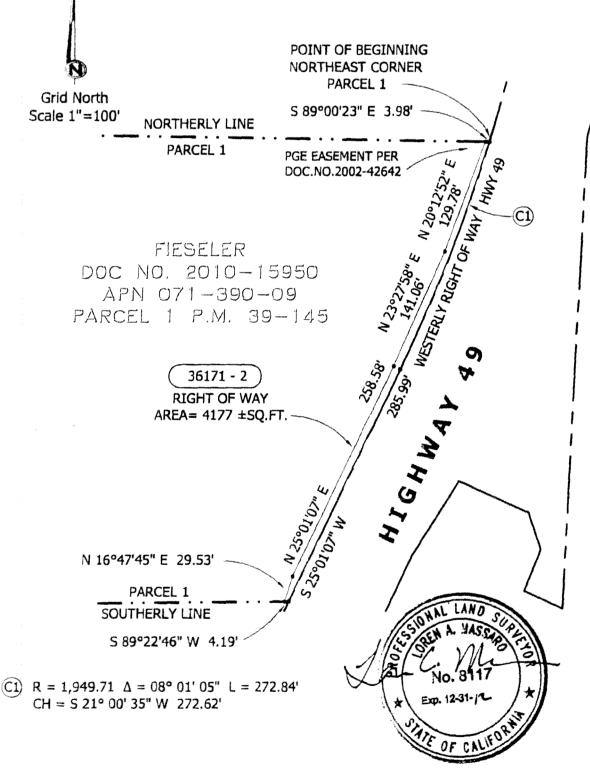


EXHIBIT "C"

RECORDING REQUESTED BY AND WHEN RECORDED MAIL TO: County of El Dorado Department of Transportation Board of Supervisors 330 Fair Lane Placerville, CA 95667

APN: 071-390-09

Project: Northside School Class Bike Path Project

SPACE ABOVE THIS LINE FOR RECORDERS USE ONLY

TEMPORARY CONSTRUCTION EASEMENT

RICHARD E. FIESELER AND KRISTINE FIESELER, TRUSTES OF THE FIESELER FAMILY TRUST DATED APRIL 6, 2010, hereinafter referred to as "Grantor", grant to the COUNTY OF EL DORADO, a political subdivision of the State of California, hereinafter referred to as "Grantee", a temporary construction easement over, upon, and across a portion of that real property in the unincorporated area of the County of El Dorado, State of California, described as:

See Exhibits "A1" and "B1" attached hereto and by reference is made a part hereof.

This temporary construction easement is granted under the express conditions listed below:

- In consideration of \$599.00 (FIVE HUNDRED NINTEY-NINE DOLLARS AND NO/100) and other good and valuable consideration, the receipt and sufficiency of which is hereby acknowledged, Grantor does hereby Grant to Grantee an easement for temporary construction over and across those identified portions of the Grantor parcel.
- Grantor represents and warrants that they are the owner of the property described in Exhibit A and depicted on the map in Exhibit B attached hereto and made a part hereof, and that Grantor has the exclusive right to grant the temporary construction easement.
- 3. This temporary construction easement is necessary for the purpose of constructing the Northside School Class I Bike Path Phase 2 Project #72306 (Project). Specifically, this temporary construction easement shall allow Grantee or its agents, employees, and contractors the right of ingress and egress as may be reasonably necessary for construction purposes, inclusive of such repairs, replacements, and removals as may be from time to time required as well as for other purposes incidental to construction of the project. No stockpiling or parking of vehicles or equipment are allowed to take place in this area. This temporary construction easement shall not be revoked and shall not expire until the recordation of the Notice of Completion of the Project. Included within

EXHIBIT "C"

this temporary construction easement is the right of ingress and egress of Grantee, its agents, employees, and contractors for warranty repairs and the correction of defects in the work within the first year following completion of construction. This right during the one-year warranty period survives the expiration of this easement.

- 4. Compensation under this temporary construction easement covers the construction period estimated to be 24 (Twenty-Four) months of construction, together with the one-year warranty period. In the event that construction of the Project is not completed within 24 (Twenty-Four) months of commencement of construction, Grantor shall be entitled to additional compensation as follows: For each month thereafter, the sum of \$25.00 (TWENTY FIVE DOLLARS Exactly) monthly will be paid to the Grantor, until construction is completed.
- 5. Grantee agrees to indemnify and hold harmless Grantor from and against any liability arising out of the entry onto the property by Grantee or its agents, employees, and contractors during the term of this temporary construction easement. In the event of property damage, Grantee, at its sole option, may either repair the damage or pay the estimated costs for the repair.

RICHARD E. FIESELER AND KRISTINE FIESLER, TRUSTEES OF THE FIESELER FAMILY TRUST DATED APRIL 6, 2010

Exec	cuted on:,	2013
Ву:	Dishard F. Figgalar, Truston	
_	Richard E. Fieseler, Trustee	
Ву:	Kristine Fiesler, Trustee	

(A Notary Public Must Acknowledge All Signatures)

Exhibit 'A1' (36171-1)

All that certain real property situate in the West One-Half of Section 19, Township 12 North, Range 9 East, M.D.M., El Dorado County, State of California, being a portion of Parcel 1 of that particular Parcel Map filed in Book 39 of Parcel Maps at Page 145, official records said county and state more particularly described as follows:

Beginning on the northerly line of said Parcel 1 from which the Northeast corner thereof bears South 89° 00' 23" East 3.98 feet; thence from said POINT OF BEGINNING South 20° 12' 52" West 129.78 feet; thence South 23° 27' 58" West 141.06 feet; thence South 25° 01' 07" West 258.58 feet; thence South 16° 47' 45" West 29.53 feet to the southerly line of said Parcel 1; thence along said southerly line South 89° 22' 46" West 10.45 feet; thence leaving said southerly line North 16° 44' 34" East 33.38 feet; thence North 25° 01' 07" East 201.81 feet; thence North 64° 58' 53" West 10.00 feet; thence North 25° 01' 07" East 40.00 feet; thence South 64° 58' 53" East 10.00 feet; thence North 25° 01' 07" East 17.36 feet; thence North 23° 27' 58" East 140.64 feet; thence North 20° 12' 52" East 126.01 feet to the northerly line of said Parcel 1; thence along said northerly line South 89° 00' 23" East 10.59 feet to the POINT OF BEGINNING. Containing 5990 square feet more or less. See Exhibit 'B1', attached hereto and made a part hereof.

END OF DESCRIPTION

The basis of bearing for this description is CCS Zone 2 NAD83 grid north. All distances shown are grid distances. Divide distances by 0.9998518 to obtain ground distances.

The purpose of this description is to describe that portion of said parcel as an easement for construction purposes.

Loren A. Massaro

P.L.S. 8117

Dated: 09.20.202

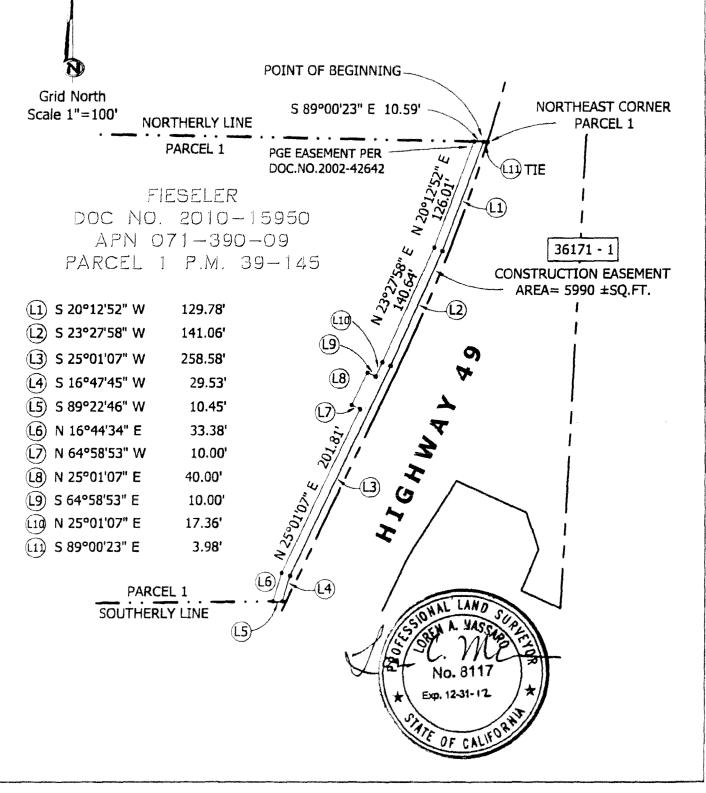
lon a. Ma

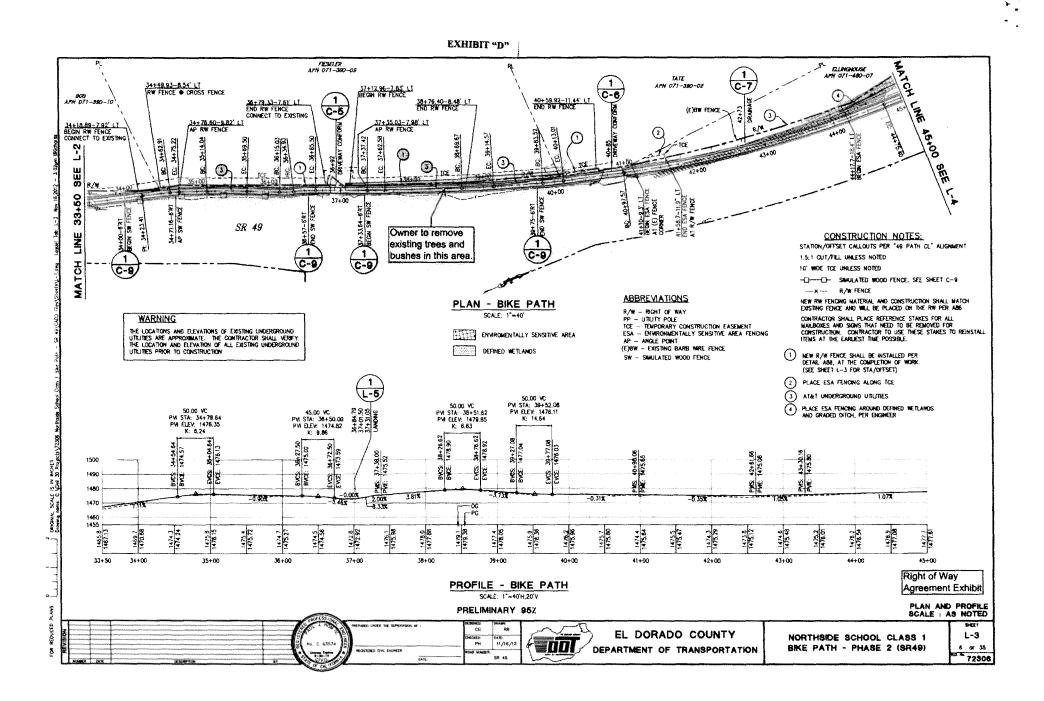
1 of 1

No. 8117 Exp. 12-31-12

EXHIBIT 'B1'

Situate in the West One-Half of Section 19, Township 12 North, Range 9 East, M.D.M. Being a portion of Parcel 1, P.M. 39-145 El Dorado County State of California





RECORDING REQUESTED BY AND WHEN RECORDED MAIL TO:

El Dorado County Board of Supervisors 360 Fair Lane Placerville, CA 95667 APN: 071-390-09

Above section for Recorder's use

Mail Tax Statements to above.

Exempt from Documentary Transfer Tax

Per Revenue and Taxation Code 11922

GRANT DEED

FOR VALUABLE CONSIDERATION, receipt of which is hereby acknowledged, RICHARD E. FIESELER AND KRISTINE FIESELER, TRUSTEES OF THE FIESELER FAMILY TRUST DATED APRIL 6, 2010, hereinafter referred to as "Grantor", grant to the COUNTY OF EL DORADO, a political subdivision of the State of California, all that certain real property, in fee, situate in the unincorporated area of the County of El Dorado, State of California,

DESCRIBED IN EXHIBIT "A" AND AS DEPICTED IN EXHIBIT "B" ATTACHED HERETO AND MADE A PART HEREOF, WHICH DESCRIPTION IS BY THIS REFERENCE INCORPORATED HEREIN.

TO HAVE AND TO HOLD said lands and interests therein unto COUNTY OF EL DORADO and its successors forever, subject, however, to the covenant, conditions, restrictions and reservations herein contained as follows, which will remain in effect for the period during which the real property or structures are used for a purpose for which federal financial assistance is extended or for another purpose involving the provision of similar services or benefits and shall be binding on COUNTY OF EL DORADO, its successors and assigns.

COUNTY OF EL DORADO, does hereby covenant and agree as a covenant running with the land for itself, successors and assigns, that

- (a) no person shall on the grounds of race, color, sex, national origin, religion, age or disability, be excluded from participation in, be denied the benefits of, or be otherwise subjected to discrimination with regard to any facility located wholly or in part on, over, or under such lands hereby conveyed; and
- (b) COUNTY OF EL DORADO shall use the lands and interests in land so conveyed, in compliance with all requirements imposed by or pursuant to Title 49, Code of Federal Regulations, Department of Transportation, Subtitle A, Office of the Secretary, Part 21, Non-discrimination in federally-assisted programs of the Department of Transportation Effectuation of Title VI of the Civil Rights Act of 1964, and as Regulations may be amended; and
- (c) in the event of breach of any of the above-mentioned nondiscrimination conditions, and only after determination that it is necessary in order to effectuate the

purposes of Title VI of the Civil Rights Act of 1964, the U.S. Department of Transportation shall have a right to re-enter said lands and facilities on said land, and the above-described land and facilities shall thereon revert to and vest in and become the absolute property of the U.S. Department of Transportation and its assigns as such interest existed upon COUNTY OF EL DORADO's acquisition.

IN WITNESS day of		Grantor has herein subscribed their names on this, 2013.
		E. FIESELER AND KRISTINE FIESELER, TRUSTEES ILY TRUST DATED APRIL 6, 2010
Date:	Ву:	Richard E. Fieseler, Trustee
Date:	By:	Kristine Fieseler, Trustee

Notary Acknowledgements To Follow

Exhibit 'A' (36171-2)

All that certain real property situate in the West One-Half of Section 19, Township 12 North, Range 9 East, M.D.M., El Dorado County, State of California, being a portion of Parcel 1 of that particular Parcel Map filed in Book 39 of Parcel Maps at Page 145, official records said county and state more particularly described as follows:

Beginning at the northeast corner of said Parcel 1, and the beginning of a curve to the right having a radius of 1,949.71 feet; thence from said POINT OF BEGINNING along said curve and the westerly right of way line of Highway 49, said county and state, through a central angle of 08° 01' 05" an arc length of 272.84 feet, said curve being subtended by a chord which bears South 21° 00' 35" West 272.62 feet; thence South 25° 01' 07" West 285.99 feet to the southeast corner of said Parcel 1; thence leaving said right of way along the southerly line of said Parcel 1 South 89° 22' 46" West 4.19 feet; thence leaving said southerly line North 16° 47' 45" East 29.53 feet; thence North 25° 01' 07" East 258.58 feet; thence North 23° 27' 58" East 141.06 feet; thence North 20° 12' 52" East 129.78 feet to the northerly line of said Parcel 1; thence along said northerly line South 89° 00' 23" East 3.98 feet to the POINT OF BEGINNING. Containing 4,177 square feet more or less. See Exhibit 'B', attached hereto and made a part hereof.

Together with, underlying fee interest, if any, contiguous to the above-described property in and to the adjoining public way.

END OF DESCRIPTION

The basis of bearing for this description is CCS Zone 2 NAD83 grid north. All distances shown are grid distances. Divide distances by 0.9998518 to obtain ground distances.

The purpose of this description is to describe that portion of said parcel for right of way purposes.

Loren A. Massaro

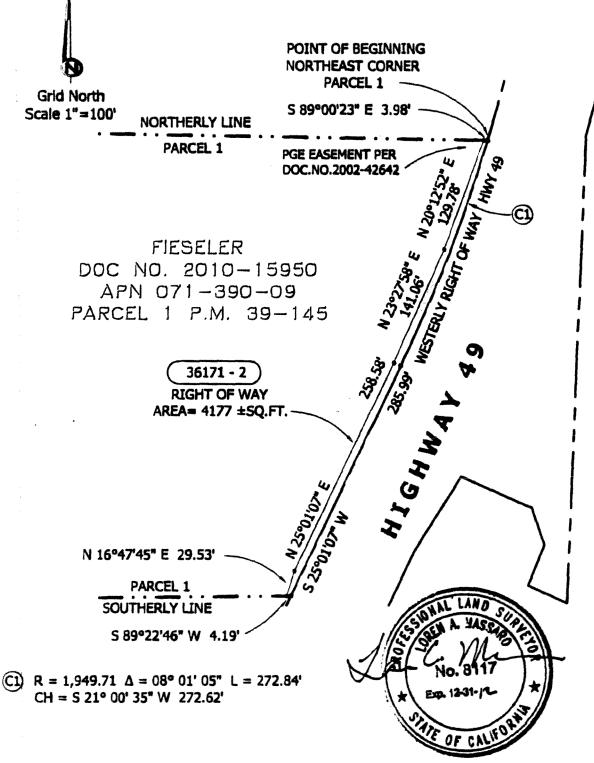
P.L.S. 8117

Dated: 09.26. 20n

I of I

EXHIBIT 'B'

Situate in the West One-Half of Section 19, Township 12 North, Range 9 East, M.D.M. Being a portion of Parcel 1, P.M. 39-145 El Dorado County State of California



RECORDING REQUESTED BY AND WHEN RECORDED MAIL TO:
County of El Dorado
Department of Transportation
Board of Supervisors
360 Fair Lane
Placerville, CA 95667

APN: 071-390-09

Project: Northside School Class Bike Path Project

SPACE ABOVE THIS LINE FOR RECORDERS USE ONLY

TEMPORARY CONSTRUCTION EASEMENT

RICHARD E. FIESELER AND KRISTINE FIESELER, TRUSTEES OF THE FIESELER FAMILY TRUST DATED APRIL 6, 2010, hereinafter referred to as "Grantor", grant to the COUNTY OF EL DORADO, a political subdivision of the State of California, hereinafter referred to as "Grantee", a temporary construction easement over, upon, and across a portion of that real property in the unincorporated area of the County of El Dorado, State of California, described as:

See Exhibits "A1" and "B1" attached hereto and by reference is made a part hereof.

This temporary construction easement is granted under the express conditions listed below:

- In consideration of \$599.00 (FIVE HUNDRED NINTEY-NINE DOLLARS AND NO/100) and other good and valuable consideration, the receipt and sufficiency of which is hereby acknowledged, Grantor does hereby Grant to Grantee an easement for temporary construction over and across those identified portions of the Grantor parcel.
- Grantor represents and warrants that they are the owner of the property described in Exhibit A and depicted on the map in Exhibit B attached hereto and made a part hereof, and that Grantor has the exclusive right to grant the temporary construction easement.
- 3. This temporary construction easement is necessary for the purpose of constructing the Northside School Class I Bike Path Phase 2 Project #72306 (Project). Specifically, this temporary construction easement shall allow Grantee or its agents, employees, and contractors the right of ingress and egress as may be reasonably necessary for construction purposes, inclusive of such repairs, replacements, and removals as may be from time to time required as well as for other purposes incidental to construction of the project. No stockpiling or parking of vehicles or equipment are allowed to take place in this area. This temporary construction easement shall not be revoked and shall not expire until the recordation of the Notice of Completion of the Project. Included within

this temporary construction easement is the right of ingress and egress of Grantee, its agents, employees, and contractors for warranty repairs and the correction of defects in the work within the first year following completion of construction. This right during the one-year warranty period survives the expiration of this easement.

- 4. Compensation under this temporary construction easement covers the construction period estimated to be 24 (Twenty-Four) months of construction, together with the one-year warranty period. In the event that construction of the Project is not completed within 24 (Twenty-Four) months of commencement of construction, Grantor shall be entitled to additional compensation as follows: For each month thereafter, the sum of \$25.00 (TWENTY FIVE DOLLARS Exactly) monthly will be paid to the Grantor, until construction is completed.
- 5. Grantee agrees to indemnify and hold harmless Grantor from and against any liability arising out of the entry onto the property by Grantee or its agents, employees, and contractors during the term of this temporary construction easement. In the event of property damage, Grantee, at its sole option, may either repair the damage or pay the estimated costs for the repair.

RICHARD E. FIESELER AND KRISTINE FIESLER, TRUSTEES OF THE FIESELER FAMILY TRUST DATED APRIL 6, 2010

Exec	euted on:,	2013
Ву:	Richard E. Fieseler, Trustee	
Ву:	Kristine Fiesler, Trustee	

(A Notary Public Must Acknowledge All Signatures)

Exhibit 'A1' (36171-1)

All that certain real property situate in the West One-Half of Section 19, Township 12 North, Range 9 East, M.D.M., El Dorado County, State of California, being a portion of Parcel 1 of that particular Parcel Map filed in Book 39 of Parcel Maps at Page 145, official records said county and state more particularly described as follows:

Beginning on the northerly line of said Parcel 1 from which the Northeast corner thereof bears South 89° 00' 23" East 3.98 feet; thence from said POINT OF BEGINNING South 20° 12' 52" West 129.78 feet; thence South 23° 27' 58" West 141.06 feet; thence South 25° 01' 07" West 258.58 feet; thence South 16° 47' 45" West 29.53 feet to the southerly line of said Parcel 1; thence along said southerly line South 89° 22' 46" West 10.45 feet; thence leaving said southerly line North 16° 44' 34" East 33.38 feet; thence North 25° 01' 07" East 201.81 feet; thence North 64° 58' 53" West 10.00 feet; thence North 25° 01' 07" East 40.00 feet; thence South 64° 58' 53" East 10.00 feet; thence North 25° 01' 07" East 17.36 feet; thence North 23° 27' 58" East 140.64 feet; thence North 20° 12' 52" East 126.01 feet to the northerly line of said Parcel 1; thence along said northerly line South 89° 00' 23" East 10.59 feet to the POINT OF BEGINNING. Containing 5990 square feet more or less. See Exhibit 'B1', attached hereto and made a part hereof.

END OF DESCRIPTION

The basis of bearing for this description is CCS Zone 2 NAD83 grid north. All distances shown are grid distances. Divide distances by 0.9998518 to obtain ground distances.

The purpose of this description is to describe that portion of said parcel as an easement for construction purposes.

Loren A. Massaro

P.L.S. 8117

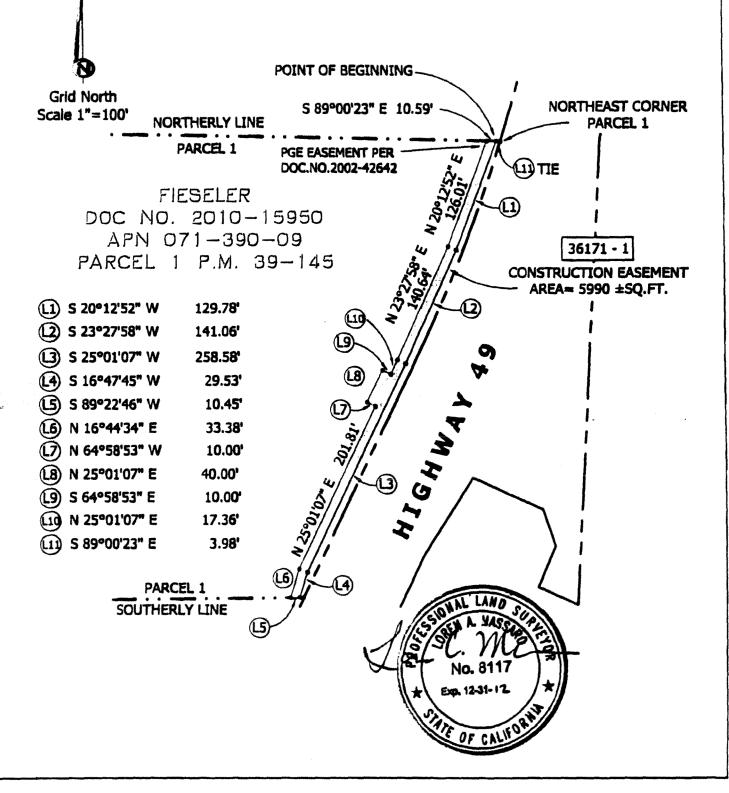
Dated: 09.26.202

1 of 1

No. 8117

EXHIBIT 'B1'

Situate in the West One-Half of Section 19, Township 12 North, Range 9 East, M.D.M. Being a portion of Parcel 1, P.M. 39-145 El Dorado County State of California



[-3 . ° X 72308 PLAN AND PROPLE SCALE : AS NOTED Right of Way Agreement Exhibit 45,00 BEE L-4 NEW PER PENCHAL MARENA, AND CONSTRUCTION SHALL MAYOUD ENGINEE FEMILE AND WILL RE, PLACED ON THE RIP FOR ARE -O-O- SMAATD WOOD FORCE, SEE SHEET C-8 CHITACIDE SAAL PLACE REFERENCE STARES FOR ALL
ALLEGRACES AND SIGNE NATH REED TO BE REAVED FOR
CHESTRUCION. CONFINATION TO LEST NEWE STARES TO IN
TENS AT THE LANGEST THE POSSIBLE. STANDA CONSTRUCTION NOTES. MORTHBOE SCHOOL CLASS 1 BIKE PATH - PHASE 2 (SP46) 2) PLACE ESA FENCING ALDNG TRE

3) ATAT LINGEDGROUNG UTILIES

4) PLACE ESA FENCING ANDING DEPHE **87///1** PLAZ ESA FENCHIG ARGUNO DEP AND GRACED DITCH, PER ENCHED CEL CUT/PIL UMESS HOTED 10" WERE TO'S UMARENS MOTED 14 Y = 7 (1) N. Kill 1 NAMES OF Θ **** } ර \oplus PME 1475.06 DEPARTMENT OF TRANSPORTATION 21 V/91 EL DORADO COUNTY R/W - INGHT OF WAY
PP - UILLITY POLE
PP - UILLITY POLE
ESA - BRANDONEDITALLY SCHECTTO
RP - ANGLE POUT
(E)PW - DISTING BAND WEE FOR
SR - SMALKED WOOD FONCE 5.771 3 ANY OFF-MO-ON **ABBREMATIONS** 4.5(5) 0 77.77 E 2521 Ę ENMONDIALY SDISTINE ANEA MAN S PROFILE - BIKE PATH PLAN - BIKE PATH Tezet DEPINED NETANDS SCALE: 1"-401.20"V PRELIMINARY 962 1 A A **6** EXHIBIT "D" 848 \$0.2(\$) E MHAST PA STA MASLES PA DEN HAMB R ALS misting trees and THE STATE OF cehes in this an 8 882451 10(1) 10-08-170 km 1977) B PA STA: MHSO.00 PM BEY HYALD E. R.S. 87/11 (a) (O) DAY NA 17-761' LT DAO NY FEDROS COMMEET TO EMSTRA THE LOCATIONS AND BENATIONS OF ENSING UNDERSOLAD THE LOCATION AND BENATION OF ALL ENSING UNDERSOLAR UNDERSORATION TO CONSTRUCTION 化初 皇 200 \$ 8 4500 MI TOKE • CHOS FORE PA STA 34-764 PA GEY 147-15 FE GA 17/11 STEEL STATE 27 SEP 33 1577 H MELCAN RW FUNC CONNECT TO ENSTA Š. 33 200 WYTCH LINE 33+60

RECORDING REQUESTED BY AND
WHEN RECORDED, RETURN TO:

County of El Dorado
Board of Supervisors
360 Fair Lane
Placerville, CA 95667

CERTIFICATE OF ACCEPTANCE

This is to certify that the intere								
Construction Easement dated								
AND KRISTINE FIESELER, TR								
DATED APRIL 6, 2010, is hereby								
of Supervisors and the grantee consortions.	ents to	me r	есога	anon	tnered	or by it	s aui	y authorized
officer.								
APN: 071-390-09								
Dated this day of		2013	•					
		CO	UNT	Y OI	ELD	ORAI	00	
	By:							
							, C	hair
		Boa	ard of	Supe	rvisors	3		
ATTEST:								
James S. Mitrisin								
Clerk of the Board of Supervisors								
D								
By:								