COUNTY OF EL DORADO

DEPARTMENT OF TRANSPORTATION



MAINTENANCE DIVISION 2441 Headington Road Placerville, CA 95667 Phone: (530) 642-4909 (530) 642-9238

KIMBERLY A. KERR Interim Director of Transportation

Internet Web Site: http://edcgov.us/dot

MAIN OFFICE 2850 Fairlane Court Placerville, CA 95667 Phone: (530) 621-5900

Fax: (530) 626-0387



September 14, 2012

To:

John Knight, Supervisor, District 1 Ray Nutting, Supervisor, District 2 Jack Sweeney, Supervisor, District 3 Ron Briggs, Supervisor, District 4 Norma Santiago, Supervisor, District 5

From: Claudia Wade, Senior Civil Engineer, Transportation Planning and Land

Development Division

Subject:

2012 Traffic Impact Mitigation Fee Funded Capital Improvement Program

Projects

At the August 28, 2012 Board of Supervisors hearing, staff was directed to provide a list of Traffic Impact Mitigation (TIM) Fee projects and a map that correlates to the list. The County roadway projects will be analyzed using the Travel Demand Model (TDM). The roadways will be discussed at the September 25, 2012 Board of Supervisors hearing as part of the TDM update.

As part of the discussion of the County roadway projects, the Department of Transportation (DOT) has provided four maps of TIM Fee funded projects in the 2012 Capital Improvement Program (CIP).

The 2012 TIM Fee funded maps identify:

- Map 1: All TIM fee projects in the 20 year CIP
- Map 2: Projects currently in construction or scheduled to be completed in the 5-Year CIP work plan;
- Map 3: Projects scheduled to be completed within the next 6 to 10 years; and
- Map 4: Projects scheduled to be completed within the following 11 to 20 years

Tables have been included, both in alphabetical and project number order, to describe these projects in further detail. The tables include the following information:

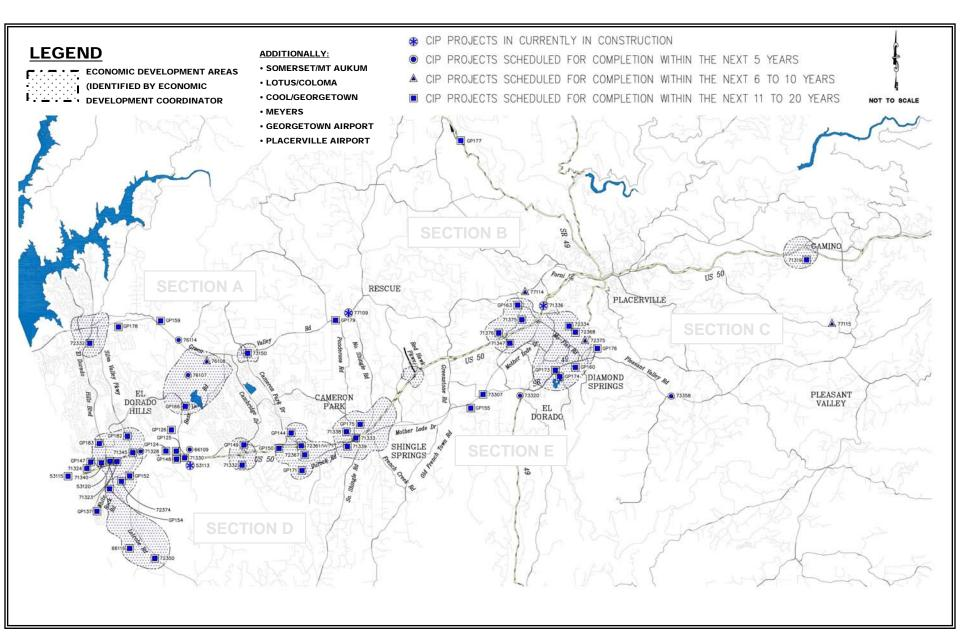
- Project name
- Project number
- Project type
- Existing and year 2025 lane configurations
- Road segment limits for applicable projects
 - Widening projects
 - **New Roads**
- Project cost in millions
- General location of the project

On Monday, staff will release another map and an additional table that correlate Figure TC-1 (the circulation map as adopted in the 2004 General Plan) to Exhibit B (the complete list of projects in the TIM Fee Program).

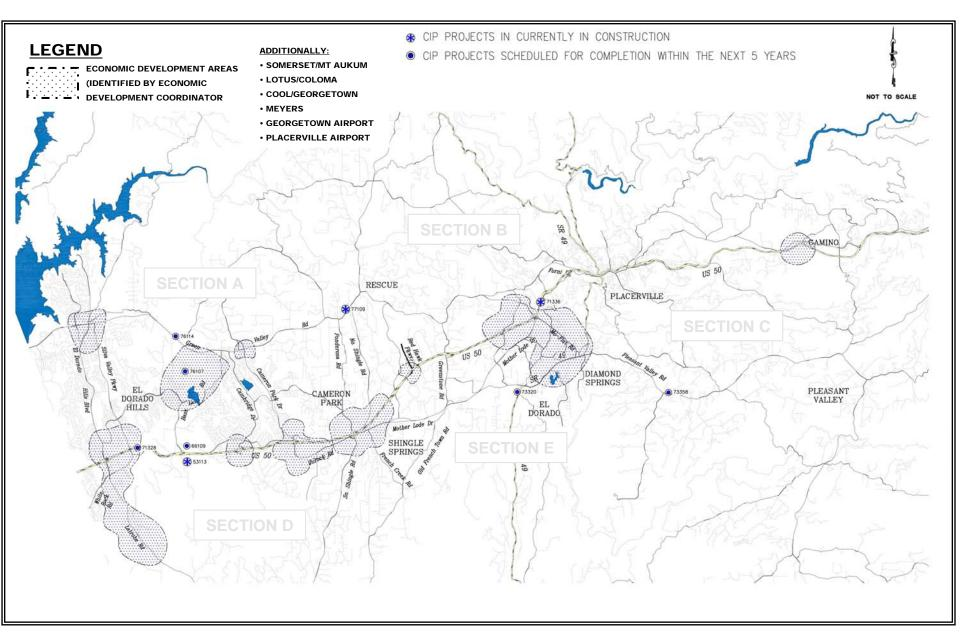
Kim Kerr, Interim Director, Department of Transportation CC: Steve Kooyman, Acting Deputy Director, Transportation Planning and Land

Development Division

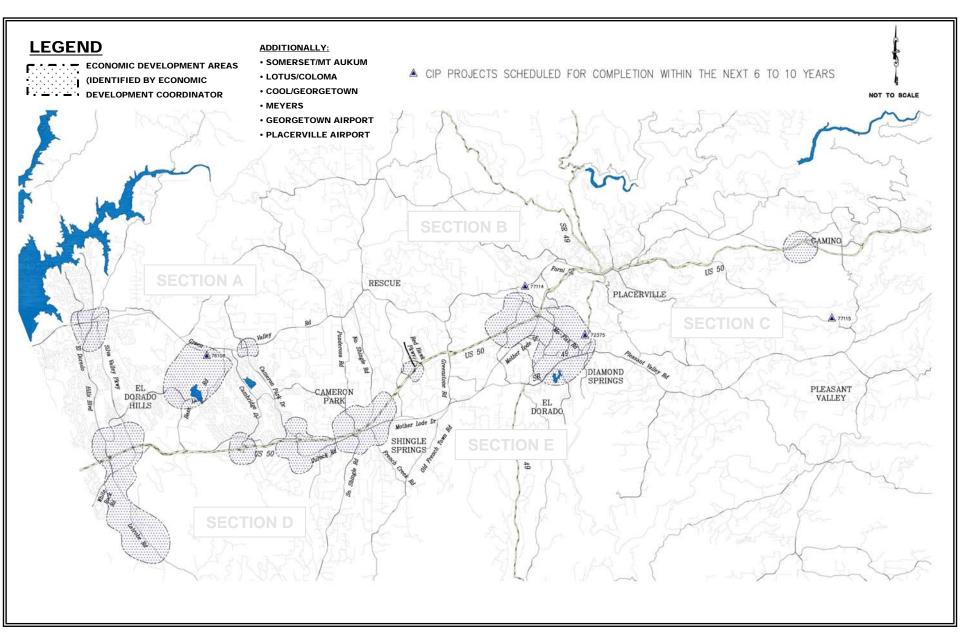
2012 TIM FEE FUNDED CIP PROJECT MAP



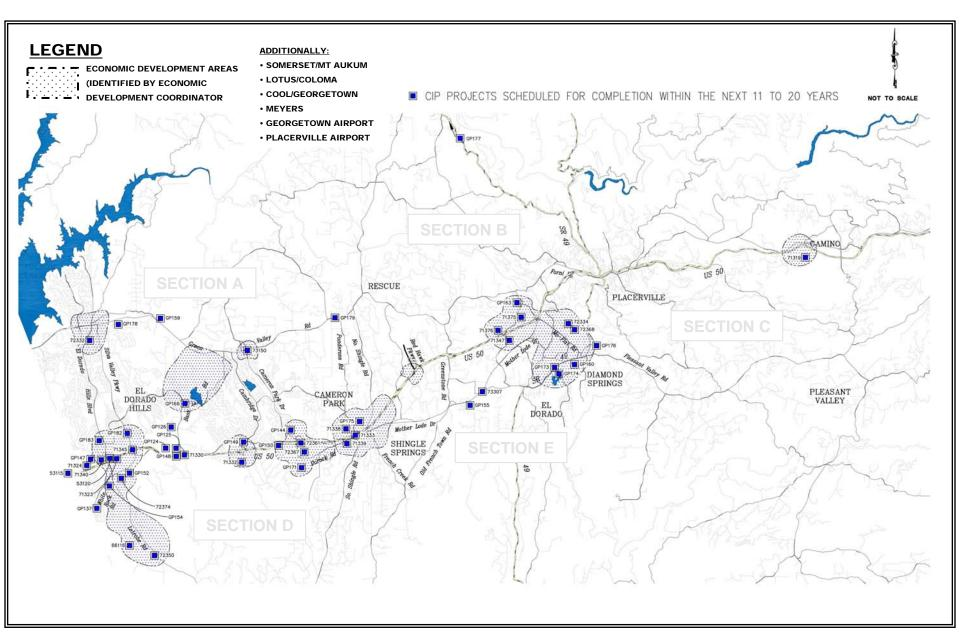
2012 TIM FEE FUNDED CIP PROJECT MAP – Current and 5 Year



2012 TIM FEE FUNDED CIP PROJECT MAP - 6 to 10 Year



2012 TIM FEE FUNDED CIP PROJECT MAP – 11 to 20 Year



			Existing Lane			Cost in	
Project Name	Project #	Туре	Configuration	Configuration	Road Segment Limits	Millions	Area
Bass Lake Road Full Improvements - Phase 1A	66109	Widening	2	2	US 50 to Hollow Oak Rd	\$ 7.4	EDH
Bass Lake Road Widening - U.S. 50 to Silver Springs Parkway, Phase 1B	GP166	Widening	2	4	US 50 to Silver Springs Phase 1B	\$ 15.4	EDH
Cameron Park Drive Widening - Palmer Drive to Meder Road	GP144	Widening	2	4	Palmer Drive to Meder Road	\$ 12.5	CMPK
Cameron Park Drive/Green Valley Road Intersection Improvements	73150	Intersection Improvement				\$ 7.0	CMPK
Cameron Park Widening - Durock Road to Coach Lane	72367	Widening	3	5	Robin Lane to Coach Lane	\$ 7.3	CMPK
Country Club Drive Ext West Bass Lake Hills SP Boundary to Silver Dove Rd	GP125	New Road	0	2	West Bass Lake Hills SP Boundary to Silver Dove Road	\$ 5.7	CMPK
Country Club Drive Extension - Silver Dove Road to Bass Lake Road	GP124	New Road	0	2	Silver Dove to Bass Lake Rd.	\$ 1.2	CMPK
Country Club Drive Realignment - Bass Lake Road to east Bass Lake Hills Specific Plan Boundary	GP126	New Road	0	2	Bass Lake Road to E. Bass Lake Hills Specific Plan Boundary	\$ 5.4	CMPK
Diamond Springs Parkway - Phase 1A - SR-49 Realignment	72375	Realignment			·	\$ 5.9	D SPGS
Diamond Springs Parkway - Phase 1B	72334	New Road	0	2	Missouri Flat Road @ railroad corridor to SR 49	\$ 24.1	D SPGS
Diamond Springs Parkway - Phase 2	72368	New Road	0	4	Missouri Flat Road @ railroad corridor to SR 49/Pleasant Valley Road	\$ 1.4	D SPGS
Durock Road Widening - Robin Lane to South Shingle Road		Turn Lane	2	3 (2 way left	Robin Lane to South Shingle Road		
El Dorado Hills Boulevard Widening - Lassen Lane to Park Drive	GP183	Widening	5	6	Lassen Lane to Park Drive	\$ 1.1	EDH
El Dorado Hills Boulevard/Francisco Drive Intersection Alignment	72332	Intersection Improvement				\$ 9.5	EDH
Green Valley Road at Tennessee Creek - Bridge Replacement	77109	Bridge Replacement				\$ 6.4	RESCUE
Green Valley Road at Weber Creek - Bridge Replacement	77114	Bridge Replacement				\$ 10.6	PVILLE

			Existing Lane	2025 Lane		Cost in	
Project Name	Project #	Type			Road Segment Limits	Millions	
Green Valley Road Widening - Deer Valley Road East to	,	,,		Ţ,			
Lotus Road	GP179	Widening	2	2	Deer Valley Road to Lotus Road	\$ 4.8	RESCUE
Green Valley Road Widening - Francisco to Salmon Falls							
Road	GP178	Widening	2	4	Francisco to Salmon Falls Road	\$ 1.9	EDH
Green Valley Road Widening from Salmon Falls Road to					Salmon Falls Road to Deer Valley		
Deer Valley Road	GP159	Widening	2	4	Rd.	\$ 12.6	EDH
Green Valley Road/Deer Valley Road West Intersection		Intersection					
Improvements	76114	Improvement				\$ 1.3	RESCUE
Headington Road Extension - Missouri Flat Road to El	74075	5			Missouri Flat Road to El Dorado	A 400	D) /// L E
Dorado Road	71375	New Road	0	2	Road	\$ 10.3	PVILLE
Latrobe Road Widening (2 to 4 lanes) - Golden Foothill	70050	\	2	4	Golden Foothill Parkway (South)	Ф 0.5	EDII
Parkway (south) to Investment Boulevard	72350	Widening	2	4	to Investment Boulevard	\$ 3.5	EDH
Latrobe Road Widening (4 to 6 lanes) - White Rock Road to	CD4E4	Midonina	4	6	White Rock Road to Carson	Ф 00	EDII
Carson Creek (Suncast Lane)	GP154	Widening	4	6	Creek	\$ 9.0	EDH
Latrobe Road/White Rock Road Connector (New Road)	66116	New Road	0	4	EDH Business Park to West	\$ 19.4	EDH
Missouri Flat Road Two-Way Left Turn Lane - El Dorado			-		Missouri Flat Road from El Dorado		
Road to Headington Road	GP163	Turn Lane	2	turn lane)	Road to Headington Road		PVILLE
Mother Lode Drive - Greenstone Road to Pleasant Valley				3 (2 way left	<u> </u>		
Road	GP155	Turn Lane	2	turn lane)	Greenstone to Pleasant Valley	\$ 3.9	PVILLE
Mother Lode Drive/Pleasant Valley Road Intersection		Intersection					
Improvements	73307	Improvement				\$ 7.8	PVILLE
Pleasant Valley Road (SR 49)/Patterson Drive Intersection		Intersection					
Signalization	73320	Improvement				\$ 4.1	D SPGS
Pleasant Valley Road at Oak Hill Road Intersection		Intersection					
Improvements	73358	Improvement		- /-		\$ 1.1	D SPGS
Pleasant Valley Road Widening - Pearl Place to Big Cut	00470	- .		3 (2 way left	D 151 1 51 0 15 1	Φ 0.7	D 0000
Road in Diamond Springs	GP173	Turn Lane	2	turn lane)	Pearl Place to Big Cut Road	\$ 2.7	D SPGS
Pleasant Valley Road Widening from Big Cut Road to Cedar	00474	Toma Dealer		7 left turn	Dia Cutta Cada Da isa	Ф 00	D 0000
Ravine Road	GP174	Turn Pockets	2	pockets	Big Cut to Cedar Ravine	\$ 2.3	D SPGS
Pleasant Valley Road Widening from El Dorado Road to	CD400	Turn Lon-	0	3 (2 way left	El Davada Baad to CD 40	* 4.4	D 0D00
State Route 49 Danderson Road Widening from North Shingle Road to	GP160	Turn Lane	2	•	El Dorado Road to SR 49	\$ 1.1	D SPGS
Ponderosa Road Widening from North Shingle Road to	GP175	Turn Pockets	2	4 left turn	North Shingle Road to Meder Road	6 20	c cpcc
Meder Road	GP1/5	Turri Pockets		pockets	Nuau	ֆ ∠.ၓ	S SPGS

			Existing Lane	2025 Lane		Cost in	
Project Name	Project #	Type			Road Segment Limits	Millions	
·	•	Roadway	<u> </u>	J	County Line to existing Saratoga		
Saratoga Way Extension - Phase 1	71324	Improvement	0	2	Way	\$ 11.5	EDH
Saratoga Way Extension - Phase 2	GP147	New Road	0	4	County Line to EDH Blvd	\$ 4.6	EDH
Silva Valley Parkway/Golden Eagle Lane Intersection		Intersection					
Signalization	GP182	Improvement				\$ 0.8	EDH
Silver Springs Pkwy to Bass Lake Rd (south segment)	76108	Realignment			Silver Springs to Bass Lake Road	\$ 7.2	FDH
Silver Springs Pkwy to Green Valley Rd (north	10100	Intersection			enver opringe to base bane rioda	Ψ	2511
segment)/Green Vly Rd Intersection Signalization	76107	Improvement				\$ 7.7	EDH
Sly Park Road at Clear Creek Crossing - Bridge		Bridge					
Replacement	77115	Replacement				\$ 5.4	P PINES
State Route 49 Passing Lanes from SR193 (in Cool) to the				4 (2 passing	SR 193 (Cool) to Northern County		
northern County Line	GP177	Passing Lane	2		Line	\$ 3.5	COOL
State Route 49 Widening from Pleasant Valley Road to				` •	Pleasant Valley Road to Missouri		
Missouri Flat Road	GP176	Turn Pocket	2	turn pocket)	Flat Road	\$ 7.9	D SPGS
U.S. 50 Auxiliary Lane Eastbound - Cambridge to		Auxilliary					
Ponderosa	GP150	Lane			Cambridge Road to Ponderosa	\$ 10.4	CMPK
U.S. 50 Auxiliary Lane Westbound - El Dorado Hills		Auxilliary					
Boulevard to Empire Ranch Road	53115	Lane			El Dorado Hills to Empire Ranch	\$ 2.8	EDH
U.S. 50 HOV Lanes (Phase 2A) - Bass Lake Road to					Bass Lake Road to Cameron Park		
Cameron Park Drive	53113	HOV Lane			Drive	\$ 19.3	CMPK
	50400	Auxilliary			Silva Valley Interchange to Empire		
U.S. 50 Mainline Widening at El Dorado Hills	53120	Lane			Ranch	\$ 2.2	EDH
U.S. 50/Bass Lake Road Interchange Improvements - Phase 1	71220	Interchange				6.40 5	EDII
212.2	71330	Improvement				\$ 16.5	EDH
U.S. 50/Bass Lake Road Interchange Improvements - Phase 2	GP148	Interchange Improvement				\$ 19.1	EDH
U.S. 50/Cambridge Road Interchange Improvements -	GF 140	Interchange				φ 19.1	СОП
Phase 1	71332	Improvement				\$ 7.8	CMPK
U.S. 50/Cambridge Road Interchange Improvements -	7 1002	Interchange			-	Ψ 1.0	CIVII IX
Phase 2	GP149	Improvement				\$ 11.9	CMPK
	0. 110	Interchange				ψ 11.0	JIVII IX
U.S. 50/Cameron Park Drive Interchange Improvements	72361	Improvement				\$ 47.6	CMPK
						,	

Project Name	Project #	Type	Existing Lane Configuration		Road Segment Limits	Cost in Millions	
U.S. 50/Camino Area Parallel Capacity/Safety Study	71319	Study				\$ 2.0	CAMINO
U.S. 50/El Dorado Hills Blvd Interchange - Pedestrian Overcrossing	71340	Interchange/ Pedestrian Overcrossing				\$ 6.8	EDH
U.S. 50/El Dorado Hills Boulevard Interchange Improvements - Phase 2B	71323	Interchange Improvement				\$ 5.9	EDH
U.S. 50/El Dorado Road Interchange Improvements - Phase 1	71347	Interchange Improvement				\$ 2.9	PVILLE
U.S. 50/El Dorado Road Interchange Phase 2	71376	Interchange Improvement				\$ 5.9	PVILLE
U.S. 50/Missouri Flat Road Interchange Improvements - Phase 1B	71336	Interchange Improvement/ Realignment				\$ 42.0	PVILLE
U.S. 50/Ponderosa Rd Interchange - Durock Rd Realignment	71338	Interchange Improvement/ Realignment			Realignment of Durock and South Shingle Road	\$ 7.2	S SPGS
U.S. 50/Ponderosa Rd Interchange - N. Shingle Rd Realignment	71339	Interchange Improvement				\$ 5.0	S SPGS
U.S. 50/Ponderosa Rd/So. Shingle Rd Interchange Improvements	71333	Interchange Improvement				\$ 16.3	S SPGS
U.S. 50/Silva Valley Parkway Interchange - Phase 1	71328	Interchange Improvement				\$ 46.3	EDH
U.S. 50/Silva Valley Parkway Interchange - Phase 2 - On Ramps and Auxiliary Lanes on U.S. 50	71345	Auxilliary Lane			Planning phase	\$ 12.0	EDH
White Rock Road Widening - 4 to 6 Lanes, Latrobe Road to US50/Silva Valley Parkway Interchange	GP152	Widening	4	6	Latrobe Road to US 50/ Silva Valley Parkway Interchange	\$ 6.1	EDH
White Rock Road Widening (2 to 4 lanes) - Manchester Drive to Sacramento County Line	GP137	Widening	2	4	Manchester Drive to Sacramento County	\$ 3.3	EDH
White Rock Road Widening (2 to 4 lanes) - Monte Verde Drive to US 50/Silva Valley Parkway Interchange	72374	Widening	2	4	Monte Verde Drive to US 50 Silva Valley Interchange	\$ 19.1	EDH

			Existing Lane	2025 Lane		Cost	in	
Project #	Project Name	Туре			Road Segment Limits	Million		Area
i rojoot n	U.S. 50 HOV Lanes (Phase 2A) - Bass Lake Road to Cameron	Туро	Comigaration		Bass Lake Road to Cameron	TVIIIIOI		7 11 0 4
53113	Park Drive	HOV Lane			Park Drive	\$ 19	9.3	CMPK
	U.S. 50 Auxiliary Lane Westbound - El Dorado Hills Boulevard	Auxilliary				•		
53115	to Empire Ranch Road	Lane			El Dorado Hills to Empire Ranch	\$ 2	2.8	EDH
	·	Auxilliary			Silva Valley Interchange to			
53120	U.S. 50 Mainline Widening at El Dorado Hills	Lane			Empire Ranch	\$ 2	2.2	EDH
66109	Bass Lake Road Full Improvements - Phase 1A	Widening	2	2	US 50 to Hollow Oak Rd	\$ 7	7.4	EDH
66116	Latrobe Road/White Rock Road Connector (New Road)	New Road	0	4	EDH Business Park to West	\$ 19	9.4	EDH
74040	110 50/0 : A B III O :: /0 / / 0: I	0. 1						
71319	U.S. 50/Camino Area Parallel Capacity/Safety Study	Study				\$ 2	2.0	CAMINO
71222	U.S. 50/El Dorado Hills Boulevard Interchange Improvements -	Interchange				φ		- DII
71323	Phase 2B	Improvement Roadway			County Line to existing Saratoga	\$ 5	0.9	EDH
71324	Saratoga Way Extension - Phase 1	Improvement	0		Way	\$ 11	5	EDH
7 1024	Saratoga way Extension - 1 hase 1	Interchange	U	2	vvay	ψι		LDII
71328	U.S. 50/Silva Valley Parkway Interchange - Phase 1	Improvement				\$ 46	3.3	FDH
7 1020	erer corema rancy ranking interestange i maco i	Interchange				Ψ	,.0	
71330	U.S. 50/Bass Lake Road Interchange Improvements - Phase 1	Improvement				\$ 16	6.5	EDH
	0 1	Interchange						
71332	U.S. 50/Cambridge Road Interchange Improvements - Phase 1	Improvement				\$ 7	7.8	CMPK
	U.S. 50/Ponderosa Rd/So. Shingle Rd Interchange	Interchange						
71333	Improvements	Improvement				\$ 16	6.3	S SPGS
		Interchange						
	U.S. 50/Missouri Flat Road Interchange Improvements - Phase	Improvement/						
71336	1B	Realignment				\$ 42	2.0	PVILLE
		Interchange						
		Improvement/			Realignment of Durock and			
	U.S. 50/Ponderosa Rd Interchange - Durock Rd Realignment	Realignment			South Shingle Road	\$ 7	7.2	S SPGS
	U.S. 50/Ponderosa Rd Interchange - N. Shingle Rd	Interchange						
71339	Realignment	Improvement				\$ 5	5.0	S SPGS

			Existing Lane	2025 Lane		Cost in	
Project #	Project Name	Type			Road Segment Limits	Millions	Area
	,	Interchange/P	Ü	J	<u> </u>		
	U.S. 50/El Dorado Hills Blvd Interchange - Pedestrian	edestrian					
71340	Overcrossing	Overcrossing				\$ 6.8	EDH
	U.S. 50/Silva Valley Parkway Interchange - Phase 2 - On	Auxilliary					
71345	Ramps and Auxiliary Lanes on U.S. 50	Lane			Planning phase	\$ 12.0	EDH
		Interchange			<u> </u>	·	
71347	U.S. 50/El Dorado Road Interchange Improvements - Phase 1	Improvement				\$ 2.9	PVILLE
	Headington Road Extension - Missouri Flat Road to El Dorado				Missouri Flat Road to El Dorado		
71375	Road	New Road	0	2	Road	\$ 10.3	PVILLE
		Interchange					
71376	U.S. 50/El Dorado Road Interchange Phase 2	Improvement				\$ 5.9	PVILLE
	El Dorado Hills Boulevard/Francisco Drive Intersection	Intersection					
72332	Alignment	Improvement				\$ 9.5	EDH
					Missouri Flat Road @ railroad		
72334	Diamond Springs Parkway - Phase 1B	New Road	0		corridor to SR 49	\$ 24.1	D SPGS
	Latrobe Road Widening (2 to 4 lanes) - Golden Foothill				Golden Foothill Parkway (South)		
72350	Parkway (south) to Investment Boulevard	Widening	2	4	to Investment Boulevard	\$ 3.5	EDH
		Interchange					
72361	U.S. 50/Cameron Park Drive Interchange Improvements	Improvement				\$ 47.6	CMPK
72367	Cameron Park Widening - Durock Road to Coach Lane	Widening	3		Robin Lane to Coach Lane	\$ 7.3	CMPK
					Missouri Flat Road @ railroad		
					corridor to SR 49/Pleasant		
72368	Diamond Springs Parkway - Phase 2	New Road	0		Valley Road	\$ 1.4	D SPGS
	White Rock Road Widening (2 to 4 lanes) - Monte Verde Drive		_		Monte Verde Drive to US 50		
72374	to US 50/Silva Valley Parkway Interchange	Widening	2		Silva Valley Interchange	\$ 19.1	EDH
					Pleasant Valley Road to Lime		
72375	Diamond Springs Parkway - Phase 1A - SR-49 Realignment	Realignment			Kiln	\$ 5.9	D SPGS
70470	Cameron Park Drive/Green Valley Road Intersection	Intersection					0.45:
73150	Improvements	Improvement				\$ 7.0	CMPK
70007	Mother Lode Drive/Pleasant Valley Road Intersection	Intersection					
73307	Improvements	Improvement				\$ 7.8	EL DOR
70000	Pleasant Valley Road (SR 49)/Patterson Drive Intersection	Intersection				φ 44	EL DOE
73320	Signalization	Improvement				\$ 4.1	EL DOR

			Existing Lane	2025 Lane		Cost i	,
Project #	Project Name	Type			Road Segment Limits	Million	
	Pleasant Valley Road at Oak Hill Road Intersection	Intersection	Comigaration	Comigaration	Troda Cogment Emile	IVIIIIOII	riica
	Improvements	Improvement				\$ 1	1 D SPGS
	Silver Springs Pkwy to Green Valley Rd (north segment)/Green	Intersection				Ψ	1 2 01 00
	Vly Rd Intersection Signalization	Improvement				\$ 7	7 EDH
10101	Try tra microsocion orginalization	improvement.			Silver Springs to Bass Lake	Ψ ,	, 2011
76108	Silver Springs Pkwy to Bass Lake Rd (south segment)	Realignment			Road	\$ 7	2 EDH
	Green Valley Road/Deer Valley Road West Intersection	Intersection			. 100.0	Ψ .	
	Improvements	Improvement				\$ 1	3 RESCUE
		Bridge				Ţ .	
77109	Green Valley Road at Tennessee Creek - Bridge Replacement	Replacement				\$ 6	4 RESCUE
	, , , , , , , , , , , , , , , , , , , ,	Bridge					
77114	Green Valley Road at Weber Creek - Bridge Replacement	Replacement				\$ 10	6 PVILLE
	, J	Bridge					
77115	Sly Park Road at Clear Creek Crossing - Bridge Replacement	Replacement				\$ 5	4 CAMINO
	Country Club Drive Extension - Silver Dove Road to Bass Lake	·					
GP124	Road	New Road	0	2	Silver Dove to Bass Lake Rd.	\$ 1	2 EDH
	Country Club Drive Ext West Bass Lake Hills SP Boundary to				West Bass Lake Hills SP		
GP125	Silver Dove Rd	New Road	0	2	Boundary to Silver Dove Road	\$ 5	7 EDH
	Country Club Drive Realignment - Bass Lake Road to east				Lake Hills Specific Plan		
GP126	Bass Lake Hills Specific Plan Boundary	New Road	0	2	Boundary	\$ 5	4 EDH
	White Rock Road Widening (2 to 4 lanes) - Manchester Drive				Manchester Drive to		
GP137	to Sacramento County Line	Widening	2	4	Sacramento County	\$ 3	3 EDH
GP144	Cameron Park Drive Widening - Palmer Drive to Meder Road	Widening	2	4	Palmer Drive to Meder Road	\$ 12	5 CMPK
GP147	Saratoga Way Extension - Phase 2	New Road	0	4	County Line to EDH Blvd	\$ 4	6 EDH
		Interchange					
GP148	U.S. 50/Bass Lake Road Interchange Improvements - Phase 2	Improvement				\$ 19	1 EDH
		Interchange					
GP149	U.S. 50/Cambridge Road Interchange Improvements - Phase 2	Improvement				\$ 11	9 CMPK
		Auxilliary					
	U.S. 50 Auxiliary Lane Eastbound - Cambridge to Ponderosa	Lane			Cambridge Road to Ponderosa	\$ 10	4 CMPK
	White Rock Road Widening - 4 to 6 Lanes, Latrobe Road to				Latrobe Road to US 50/ Silva		
GP152	US50/Silva Valley Parkway Interchange	Widening	4	6	Valley Parkway Interchange	\$ 6	1 EDH

			Existing Lane	2025 Lane		Cos	st in	
Project #	Project Name	Type	Configuration	Configuration	Road Segment Limits	Millio	ons	Area
	Latrobe Road Widening (4 to 6 lanes) - White Rock Road to	•			White Rock Road to Carson			
GP154	Carson Creek (Suncast Lane)	Widening	4	6	Creek	\$	9.0	EDH
	· ·			3 (2 way left				
GP155	Mother Lode Drive - Greenstone Road to Pleasant Valley Road	Turn Lane	2	turn lane)	Greenstone to Pleasant Valley	\$	3.9	EL DOR
	Green Valley Road Widening from Salmon Falls Road to Deer			,	Salmon Falls Road to Deer			
GP159	Valley Road	Widening	2	4	Valley Rd.	\$	12.6	EDH
	Pleasant Valley Road Widening from El Dorado Road to State			3 (2 way left	·			
GP160	Route 49	Turn Lane	2	turn lane)	El Dorado Road to SR 49	\$	1.1	D SPGS
	Missouri Flat Road Two-Way Left Turn Lane - El Dorado Road			3 (2 way left	Dorado Road to Headington			
GP163	to Headington Road	Turn Lane	2	turn lane)	Road	\$	1.2	PVILLE
	Bass Lake Road Widening - U.S. 50 to Silver Springs Parkway,			,	US 50 to Silver Springs Phase			
GP166	Phase 1B	Widening	2	4	1B	\$	15.4	EDH
				3 (2 way left	Robin Lane to South Shingle			
GP171	Durock Road Widening - Robin Lane to South Shingle Road	Turn Lane	2	turn lane)	Road	\$	7.2	S SPGS
	Pleasant Valley Road Widening - Pearl Place to Big Cut Road			3 (2 way left				
GP173	in Diamond Springs	Turn Lane	2	turn lane)	Pearl Place to Big Cut Road	\$	2.7	D SPGS
	Pleasant Valley Road Widening from Big Cut Road to Cedar			7 left turn	-			
GP174	Ravine Road	Turn Pockets	2	pockets	Big Cut to Cedar Ravine	\$	2.3	D SPGS
	Ponderosa Road Widening from North Shingle Road to Meder			4 left turn	North Shingle Road to Meder			
GP175	Road	Turn Pockets	2	pockets	Road	\$	2.8	S SPGS
	State Route 49 Widening from Pleasant Valley Road to			3 (2 way left	Pleasant Valley Road to			
GP176	Missouri Flat Road	Turn Pocket	2	turn pocket)	Missouri Flat Road	\$	7.9	D SPGS
	State Route 49 Passing Lanes from SR193 (in Cool) to the			4 (2 passing	SR 193 (Cool) to Northern			
GP177	northern County Line	Passing Lane	2	lanes)	County Line	\$	3.5	COOL
GP178	Green Valley Road Widening - Francisco to Salmon Falls Road	Widening	2	4	Francisco to Salmon Falls Road	\$	1.9	EDH
	Green Valley Road Widening - Deer Valley Road East to Lotus							
	Road	Widening	2	2	Deer Valley Road to Lotus Road	\$	4.8	RESCUE
	Silva Valley Parkway/Golden Eagle Lane Intersection	Intersection						
	Signalization	Improvement				\$	8.0	EDH
	El Dorado Hills Boulevard Widening - Lassen Lane to Park							
GP183	Drive	Widening	5	6	Lassen Lane to Park Drive	\$	1.1	EDH