Travel Demand Model Update

El Dorado County Board of Supervisors September 25, 2012

On August 28, 2012, the Board:

Stated a dose of reality was needed:

The Board wants to provide input on the roadway network based on existing conditions rather than relying solely on the Travel Demand Model (TDM)

Directed staff to provide:

- a list of Traffic Impact Mitigation (TIM) Fee projects
- a map that correlates to these projects

Agenda

Background

Roadway parameters for Travel Demand Model

Next Steps

Roadway Network

The Roadway Network includes major County roadways and is an essential part of the TDM. These uses include serving as the:

- Basis for estimating travel time between Traffic Analysis
 Zones
- Basis for traffic assignments
- Tool to facilitate an understanding of how trips are distributed, and
- Tool for displaying the level of traffic congestion associated with different land use scenarios

TDM feeds Capital Improvement Program (CIP) and TIM:

Travel Demand Model Forecast

• Improvements will be needed based on growth

TIM Fee Program

(Funding Mechanism)

- -Measure Y
- -State Laws
- -Impacts Development
- -Consistent with General Plan

CIP

(Construction Mechanism)

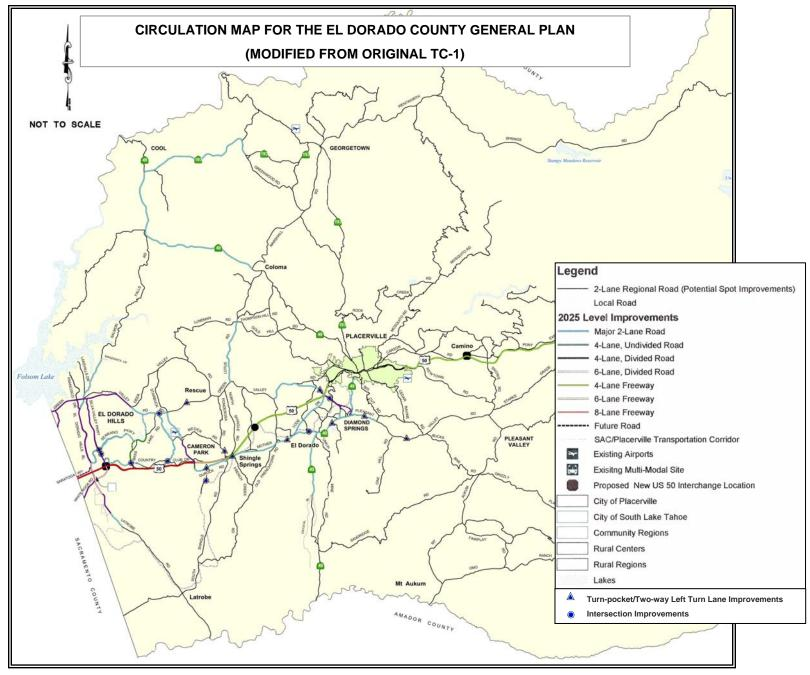
- Updated yearly
- 5 Year Program
- 10 and 20 year future programs

Agenda

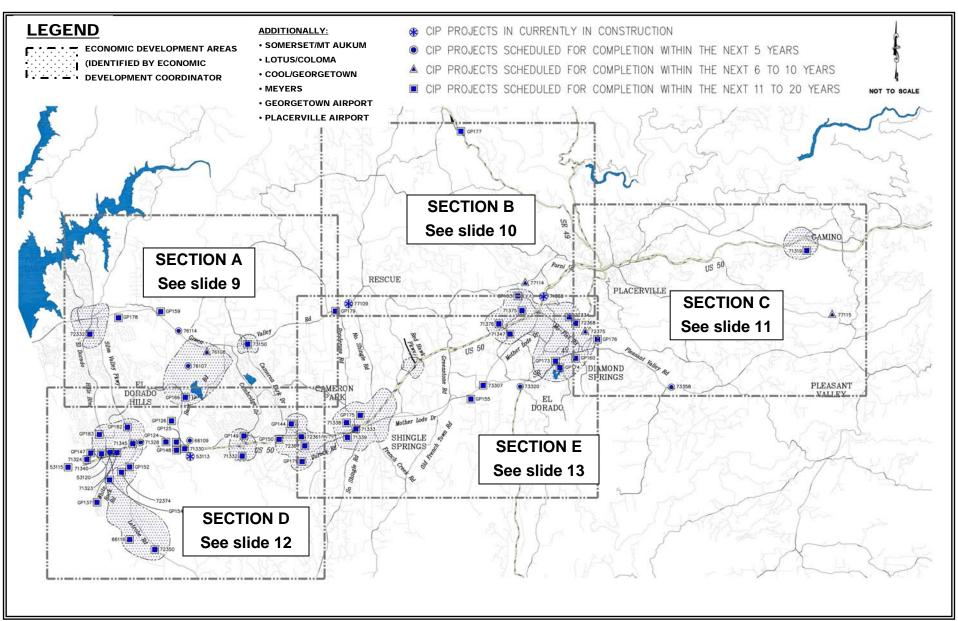
Background

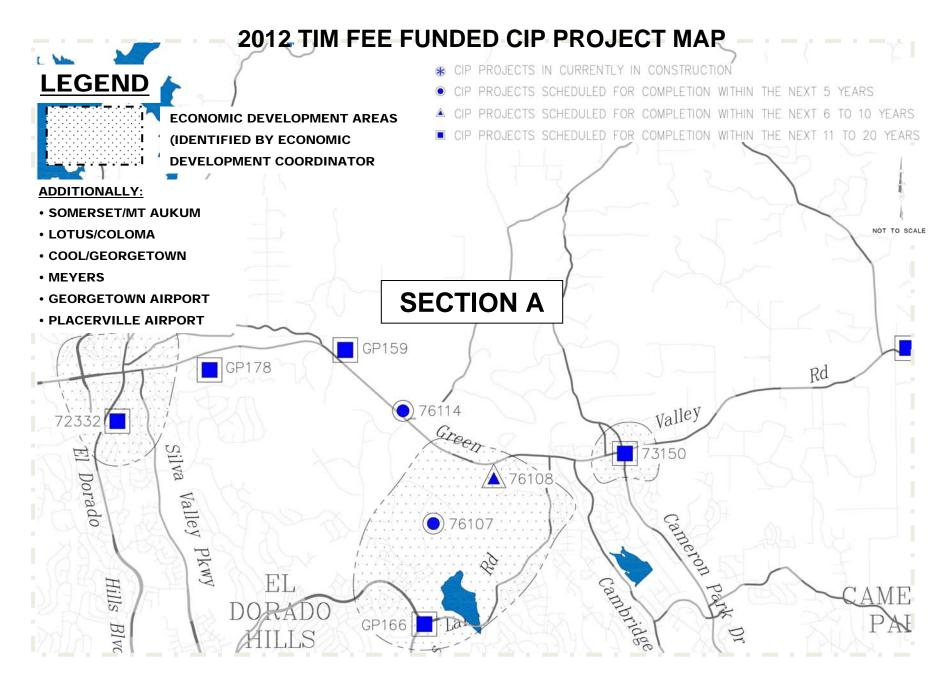
Roadway parameters for Travel Demand Model

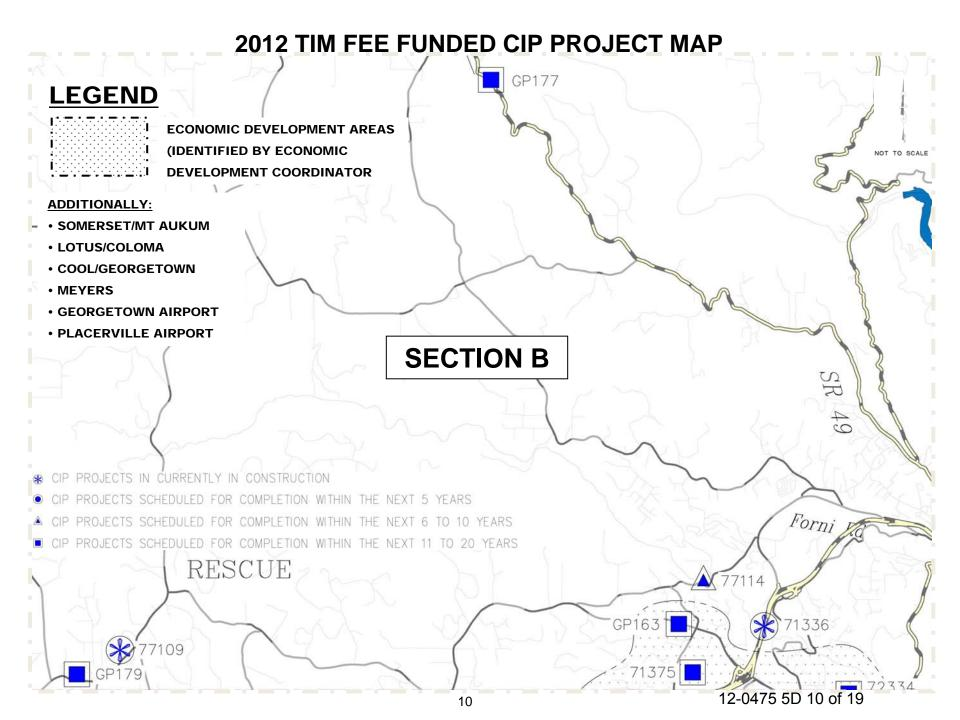
Next Steps



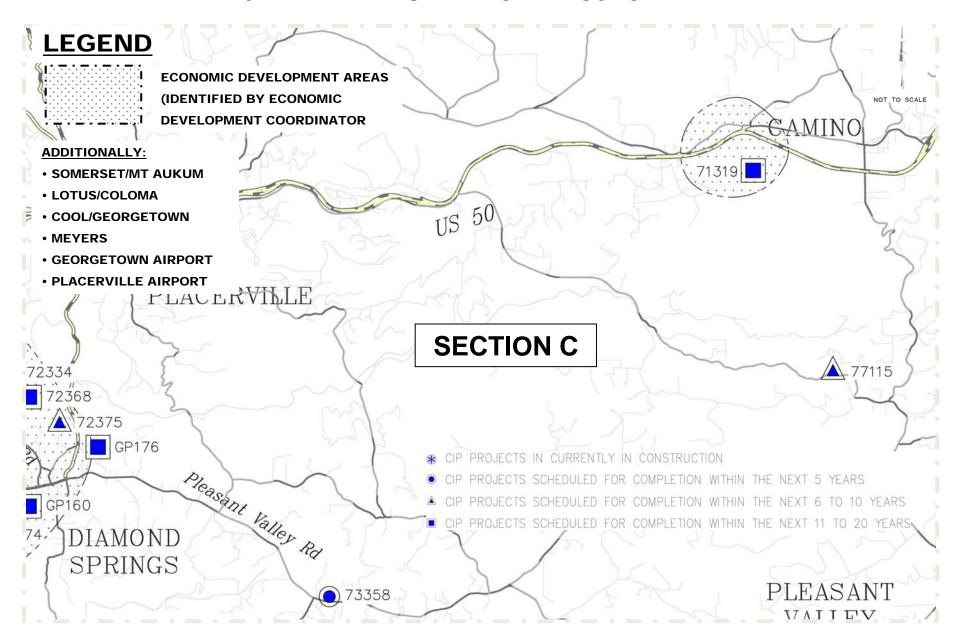
2012 TIM FEE FUNDED CIP PROJECT MAP - OVERALL



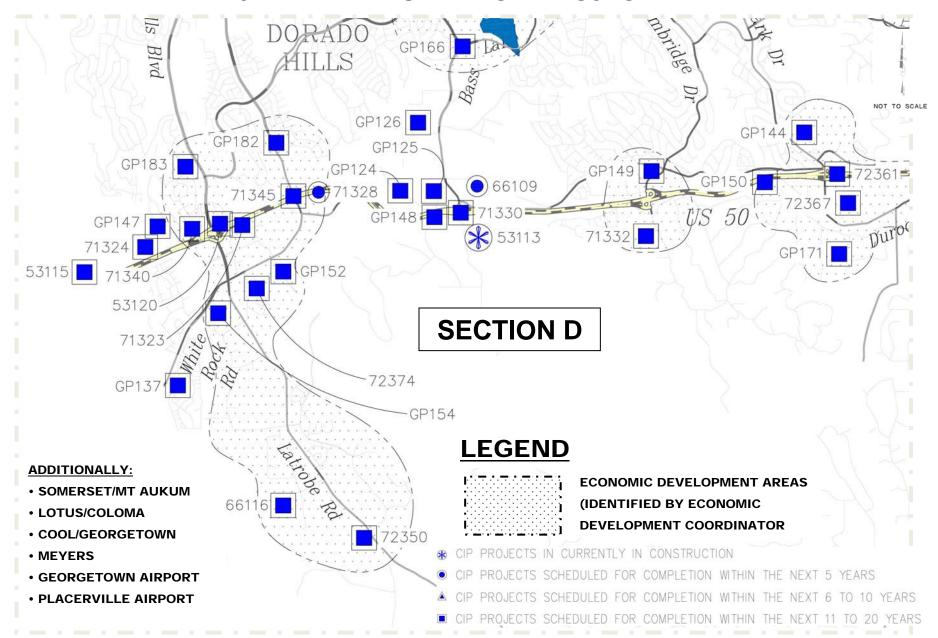




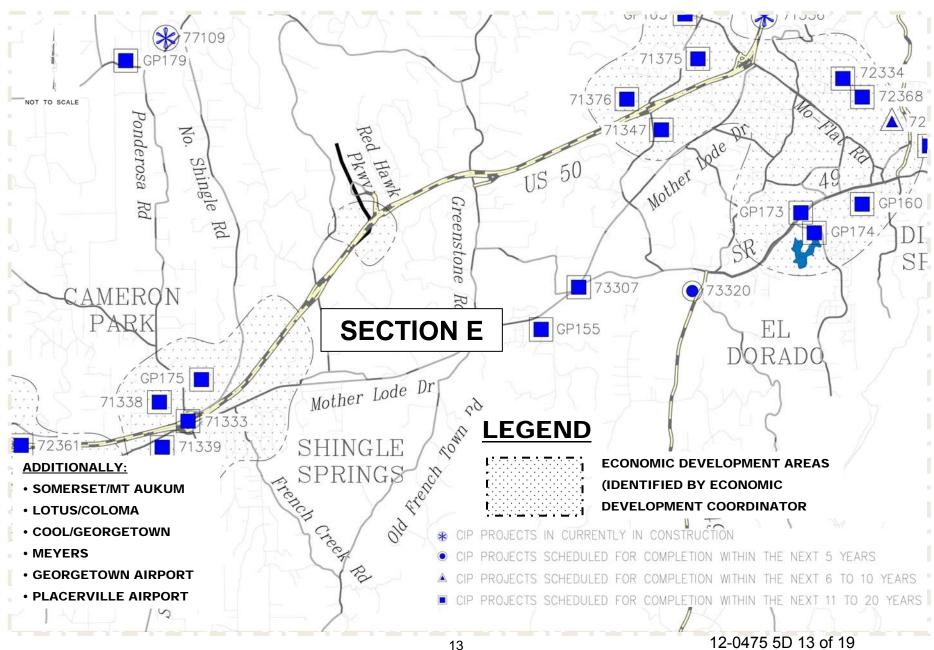
2012 TIM FEE FUNDED CIP PROJECT MAP



2012 TIM FEE FUNDED CIP PROJECT MAP



2012 TIM FEE FUNDED CIP PROJECT MAP



12-0475 5D 13 of 19

Bass Lake Road Widening - U.S. 50 to Silver Springs Parkway, Phase 1B GP166 Widening 2 4 US 50 to Silver Springs Phase 1B \$ 1.5.4 EDH Parkway, Phase 1B GP166 Widening 2 4 Palmer Drive to Meder Road GP144 Widening 2 4 Palmer Drive to Meder Road \$ 1.2.5 CMPK Cameron Park Drive Widening - Palmer Drive to Meder Road Intersection Improvements T73150 Improvement S T80 Improvement T73150 Improvement T80								
Bass Lake Road Full Improvements - Phase 1A 66109 Widening 2 2 US 50 to Hollow Oak Rd \$7.4 EDH Bass Lake Road Widening - U.S. 50 to Silver Springs Parkway, - Phase 1B GP125 New Road 0 2 Silver Dove to Bass Lake Road to Country Club Drive Ext Sex 549 Realignment 72335 New Road 0 2 Silver Dove to Bass Lake Road to Enass Lake Hills Specific Plan Boundary Springs Parkway - Phase 1B 72368 New Road 0 2 Corridor to SR 49/Pleasant Valley Road (SP145 Durock Road Widening - Robin Lane to South Shingle Road (SP145 Turn Lane 12 Country Club Drive Springs Parkway - Phase 1B 72368 New Road 0 3 (SP145 Turn Lane 12 Country Club Boulevard Widening - Robin Lane to South Shingle Road (SP146 Turn Lane 12 Country Club Price Star Durock Road Widening - Robin Lane to South Shingle Road (SP147 Turn Lane 12 Country Club Drive Springs Parkway - Phase 1B 72368 New Road 0 2 Country Club Drive Springs Parkway - Phase 1B 72368 New Road 0 2 Country Club Drive Springs Parkway - Phase 1B 72368 New Road 0 2 Country Club Drive Springs Parkway - Phase 1B 72368 New Road 0 2 Country Club Drive Springs Parkway - Phase 1B 72368 New Road 0 2 Country Club Drive Springs Parkway - Phase 1B 72368 New Road 0 2 Country Club Drive Springs Parkway - Phase 1B 72368 New Road 0 2 Country Club Drive Springs Parkway - Phase 1B 72368 New Road 0 2 Country Club Price Springs Parkway - Phase 1B 72368 New Road 0 2 Country Club Club Club Club Club Club Club Club								
Bass Lake Road Full Improvements - Phase 1A 66109 Widening 2 2 US 50 to Hollow Oak Rd \$ 7.4 EDH Bass Lake Road Widening - U.S. 50 to Silver Springs Parkway, Phase 1B Cameron Park Drive Widening - Palmer Drive to Meder Road GP166 Widening 2 4 US 50 to Silver Springs Phase 1B \$ 15.4 EDH Cameron Park Drive Widening - Palmer Drive to Meder Road GP164 Widening 2 4 Palmer Drive to Meder Road \$ 12.5 CMPK Cameron Park Drive Widening - Durock Road Intersection Improvements 73150 Improvement \$ 7.0 CMPK Cameron Park Widening - Durock Road to Coach Lane 72367 Widening 3 5 Robin Lane to Coach Lane 8 7.3 CMPK Country Club Drive Ext West Bass Lake Hills SP Boundary to Silver Dove Road 5 5.7 CMPK Country Club Drive Extension - Silver Dove Road 5 5.7 CMPK Country Club Drive Extension - Silver Dove Road 5 5.7 CMPK Country Club Drive Realignment - Bass Lake Road to east Bass Lake Hills Specific Plan Boundary 5 5.4 CMPK Diamond Springs Parkway - Phase 1A - SR-49 Realignment 72375 Realignment Pleasant Valley Road to Lime Kiln 8 5.9 D SPGS Diamond Springs Parkway - Phase 1B 7234 New Road 0 2 corridor to SR 49 Seal Pleasant Valley Road 5 5.7 CMPK Diamond Springs Parkway - Phase 1 6 72368 New Road 0 2 corridor to SR 49 Seal Pleasant Valley Road 5 5.7 CMPK Diamond Springs Parkway - Phase 1 6 72368 New Road 0 2 corridor to SR 49 Seal Pleasant Valley Road 5 5.9 D SPGS Diamond Springs Parkway - Phase 1 6 72368 New Road 0 2 corridor to SR 49 Seal Pleasant Valley Road 5 5.7 CMPK Diamond Springs Parkway - Phase 1 6 72368 New Road 0 2 corridor to SR 49 Seal Pleasant Valley Road 5 5.7 CMPK Diamond Springs Parkway - Phase 1 6 72368 New Road 0 2 corridor to SR 49 Seal Pleasant Valley Road 5 5.7 CMPK Diamond Springs Parkway - Phase 1 72368 New Road 0 2 corridor to SR 49 Seal Pleasant Valley Road 5 5.7 CMPK Diamond Springs Parkway - Phase 1 72368 New Road 0 2 corridor to SR 49 Seal Pleasant Valley Road 5 5.7 CMPK Diamond Springs Parkway - Phase 1 72368 New Road 0 2 corridor to SR 49 Seal Pleasant Valley Road 5 5.7 CMPK Diamond Springs Parkway			_					
Bass Lake Road Widening - U.S. 50 to Silver Springs Parkway, Phase 1B GP166 Widening 2 4 US 50 to Silver Springs Phase 1B \$ 15.4 EDH Cameron Park Drive Widening - Palmer Drive to Meder Road GP144 Widening 2 4 Palmer Drive to Meder Road \$ 12.5 CMPK Cameron Park Drive Widening - Palmer Drive to Meder Road Intersection Improvements T73150 Intersection Improvements T73150 Intersection Improvements T73150 Intersection Improvement T73150 Intersection Intersection Improvement T73150 Intersection Improvement T73150 Intersection Improvement T73150 Intersection Intersection Improvement T73150 Intersection Imp	Project Name	Project #	Туре	Configuration	Configuration	Road Segment Limits	Millions	Area
Parkway, Phase 1B GP166 Widening 2 4 US 50 to Silver Springs Phase 1B \$ 15.4 EDH Cameron Park Drive Widening - Palmer Drive to Meder Road GP144 Widening 2 4 Palmer Drive to Meder Road \$ 12.5 CMPK Cameron Park Drive/Green Valley Road Intersection Improvements 73150 Intersection Improvement	Bass Lake Road Full Improvements - Phase 1A	66109	Widening	2	2	US 50 to Hollow Oak Rd	\$ 7.4	EDH
Cameron Park Drive Widening - Palmer Drive to Meder Road GP144 Widening 2 4 Palmer Drive to Meder Road \$ 12.5 CMPK Cameron Park Drive/Green Valley Road Intersection Improvements 73150 Intersection Improvements 73150 Intersection Improvement	Bass Lake Road Widening - U.S. 50 to Silver Springs							
Road Gereat Gereat Widening 2 4 Palmer Drive to Meder Road \$ 12.5 CMPK Cameron Park Drive/Green Valley Road Intersection Improvements 73150 Improvement		GP166	Widening	2	4	US 50 to Silver Springs Phase 1B	\$ 15.4	EDH
Cameron Park Drive/Green Valley Road Intersection Improvements Table 1 Table 2 Table 3 Table 3 Table 3 Table 4 Ta	•							
Improvements 73150 Improvement \$7.0 CMPK Cameron Park Widening - Durock Road to Coach Lane 72367 Widening 3 5 Robin Lane to Coach Lane \$7.3 CMPK Country Club Drive Ext West Bass Lake Hills SP Boundary to Silver Dove Rd		GP144		2	4	Palmer Drive to Meder Road	\$ 12.5	CMPK
Cameron Park Widening - Durock Road to Coach Lane Country Club Drive Ext West Bass Lake Hills SP Boundary to Silver Dove Rd Country Club Drive Extension - Silver Dove Road to Bass Lake Road Country Club Drive Extension - Silver Dove Road to Bass Lake Road Country Club Drive Extension - Silver Dove Road to Bass Lake Road Country Club Drive Realignment - Bass Lake Road to east Bass Lake Hills Specific Plan Boundary Diamond Springs Parkway - Phase 1A - SR-49 Realignment Diamond Springs Parkway - Phase 1B Diamond Springs Parkway - Phase 2 Diamond Springs Parkway - Phase 1B Diamond Springs Parkwa								
Country Club Drive Ext West Bass Lake Hills SP Boundary to Silver Dove Rd Country Club Drive Extension - Silver Dove Road to Bass Lake Road GP124 New Road GP125 New Road GP124 New Road GP124 New Road GP125 New Road GP125 New Road GP126 New Roa	Improvements	73150	Improvement				\$ 7.0	CMPK
Boundary to Silver Dove Rd Country Club Drive Extension - Silver Dove Road to Bass Lake Road GP124 New Road 0 2 Silver Dove to Bass Lake Rd. Country Club Drive Realignment - Bass Lake Road to east Bass Lake Hills Specific Plan Boundary GP126 New Road 0 2 Silver Dove to Bass Lake Rd. Bass Lake Road to E. Bass Lake Bass Lake Road to E. Bass Lake Bass Lake Road to E. Bass Lake Bass Lake Road to Lime Kiln Specific Plan Boundary Foundation of Springs Parkway - Phase 1A - SR-49 Realignment Foundation of Springs Parkway - Phase 1B Foundation of Springs Parkway - Phase 1B Foundation of Springs Parkway - Phase 1B Foundation of Springs Parkway - Phase 2 Foundation of Springs Parkway - Phase 1B Foundation of Spri	Cameron Park Widening - Durock Road to Coach Lane	72367	Widening	3	5	Robin Lane to Coach Lane	\$ 7.3	CMPK
Country Club Drive Extension - Silver Dove Road to Bass Lake Road Country Club Drive Realignment - Bass Lake Road to east Bass Lake Hills Specific Plan Boundary Diamond Springs Parkway - Phase 1A - SR-49 Realignment Diamond Springs Parkway - Phase 1B T2375 Diamond Springs Parkway - Phase 1B T2334 New Road T2354 New Road T2355 New Road T2368 New Road T3368 New Road T368 T378 T378 New Road T378						West Bass Lake Hills SP		
Lake Road Country Club Drive Realignment - Bass Lake Road to east Bass Lake Hills Specific Plan Boundary GP126 New Road GP126 GP126 New Road GP126 GP1	Boundary to Silver Dove Rd	GP125	New Road	0	2	Boundary to Silver Dove Road	\$ 5.7	CMPK
Country Club Drive Realignment - Bass Lake Road to east Bass Lake Hills Specific Plan Boundary Diamond Springs Parkway - Phase 1A - SR-49 Realignment Diamond Springs Parkway - Phase 1B Diamond Springs Parkway - Phase 1B Diamond Springs Parkway - Phase 1B Diamond Springs Parkway - Phase 2 Diamond Springs Parkway - Phase 2 Tasasa New Road Diamond Springs Parkway - Phase 2 Tasasa New Road Diamond Springs Parkway - Phase 2 Tasasa New Road Diamond Springs Parkway - Phase 2 Tasasa New Road Diamond Springs Parkway - Phase 2 Tasasa New Road Diamond Springs Parkway - Phase 2 Tasasa New Road Diamond Springs Parkway - Phase 2 Tasasa New Road Diamond Springs Parkway - Phase 2 Tasasa New Road Diamond Springs Parkway - Phase 2 Tasasa New Road Diamond Springs Parkway - Phase 2 Tasasa New Road Diamond Springs Parkway - Phase 2 Tasasa New Road Diamond Springs Parkway - Phase 2 Tasasa New Road Diamond Springs Parkway - Phase 2 Tasasa New Road Diamond Springs Parkway - Phase 1B Tasasa New Road Diamond Springs Parkway - Phase 1B Tasasa New Road Diamond Springs Parkway - Phase 1B New Roa	1							
Bass Lake Hills Specific Plan Boundary GP126 New Road 0 2 Hills Specific Plan Boundary \$ 5.4 CMPK Diamond Springs Parkway - Phase 1A - SR-49 Realignment 72375 Realignment Diamond Springs Parkway - Phase 1B 72334 New Road 0 2 corridor to SR 49 \$ 24.1 D SPGS Diamond Springs Parkway - Phase 1B 72334 New Road 0 2 corridor to SR 49 \$ 24.1 D SPGS Diamond Springs Parkway - Phase 2 72368 New Road 0 4 Road Corridor to SR 49/Pleasant Valley Road Co		GP124	New Road	0	2		\$ 1.2	CMPK
Diamond Springs Parkway - Phase 1A - SR-49 Realignment T2375 Realignment Diamond Springs Parkway - Phase 1B T2334 New Road Diamond Springs Parkway - Phase 1B T2334 New Road Diamond Springs Parkway - Phase 1B Diamond Springs Parkway - Phase 2 T2384 New Road Diamond Springs Parkway - Phase 2 T2385 New Road Diamond Springs Parkway - Phase 2 T2386 New Road Diamond Springs Parkway - Phase 2 T2386 New Road Diamond Springs Parkway - Phase 2 T2386 New Road Diamond Springs Parkway - Phase 2 T2388 New Road Diamond Springs Parkway - Phase 2 T2388 New Road Diamond Springs Parkway - Phase 1B T2334 New Road Diamond Springs Parkway - Phase 1B T2334 New Road Diamond Springs Parkway - Phase 1B T2334 New Road Diamond Springs Parkway - Phase 1B Take Road Diamond Springs Parkway - Phase 1B Take Road Springs Road (Spring) Take Robin Lane to South Shingle Road T2332 Springs T2332 New Road Take Robin Lane to South Shingle Road T2332 Springs T2332 New Road Diamond Springs Parkway - Phase 1B Take Road Take Robin Lane to South Shingle Road T2332 Springs T2332 New Road Diamond Springs Parkway - Phase 1B Take Road Take Robin Lane to South Shingle Road T2332 Springs T2332 New Road Take Robin Lane to South Shingle Road T2332 Springs T2332 New Road Take Robin Lane to South Shingle Road T2332 Springs T2332 New Road Take Robin Lane to South Shingle Road T2332 Springs T2341 D Springs T2342 New Road T244 New Road T244 New								
Diamond Springs Parkway - Phase 1B 72334 New Road 0 2 Corridor to SR 49 \$ 24.1 D SPGS Missouri Flat Road @ railroad corridor to SR 49 \$ 24.1 D SPGS Missouri Flat Road @ railroad corridor to SR 49 \$ 24.1 D SPGS Missouri Flat Road @ railroad corridor to SR 49 \$ 24.1 D SPGS Missouri Flat Road @ railroad corridor to SR 49/Pleasant Valley Road \$ 1.4 D SPGS Durock Road Widening - Robin Lane to South Shingle Road GP171 Turn Lane 2 3 (2 way left turn lane) Burock Road Widening - Robin Lane to South Shingle Road \$ 7.2 S SPGS El Dorado Hills Boulevard Widening - Lassen Lane to Park Drive GP183 Widening 5 6 Lassen Lane to Park Drive \$ 1.1 EDH El Dorado Hills Boulevard/Francisco Drive Intersection Alignment 72332 Improvement Green Valley Road at Tennessee Creek - Bridge Replacement Fridge Replacement Fridge Resonance Creek - Bridge Replacement Fridge Replacement Resonance Creek - Bridge Replacement Fridge Replacement Resonance Creek - Bridge Replacement Replac	Bass Lake Hills Specific Plan Boundary	GP126	New Road	0	2	Hills Specific Plan Boundary	\$ 5.4	CMPK
Diamond Springs Parkway - Phase 1B 72334 New Road 0 2 corridor to SR 49 \$ 24.1 D SPGS Missouri Flat Road @ railroad corridor to SR 49/Pleasant Valley Road \$ 1.4 D SPGS Missouri Flat Road @ railroad corridor to SR 49/Pleasant Valley Road	Diamond Springs Parkway - Phase 1A - SR-49 Realignment	72375	Realignment				\$ 5.9	D SPGS
Diamond Springs Parkway - Phase 2 72368 New Road 0 4 Road S 1.4 D SPGS Durock Road Widening - Robin Lane to South Shingle Road El Dorado Hills Boulevard Widening - Lassen Lane to Park Drive GP183 Widening GP183 Widening GP183 Widening For Durock Road Widening - Lassen Lane to Park Drive El Dorado Hills Boulevard/Francisco Drive Intersection Alignment Green Valley Road at Tennessee Creek - Bridge Replacement Rissouri Flat Road @ railroad corridor to SR 49/Pleasant Valley Road \$ 1.4 D SPGS \$ 3 (2 way left turn lane) Robin Lane to South Shingle Road \$ 7.2 S SPGS Lassen Lane to Park Drive \$ 1.1 EDH Intersection Improvement Green Valley Road at Tennessee Creek - Bridge Replacement Fidge Replacement Bridge Replacement								
Diamond Springs Parkway - Phase 2 Table 1	Diamond Springs Parkway - Phase 1B	72334	New Road	0	2		\$ 24.1	D SPGS
Diamond Springs Parkway - Phase 2 72368 New Road 0 4 Road \$ 1.4 D SPGS Durock Road Widening - Robin Lane to South Shingle Road GP171 Turn Lane 2 3 (2 way left turn lane) Robin Lane to South Shingle Road \$ 7.2 S SPGS El Dorado Hills Boulevard Widening - Lassen Lane to Park Drive GP183 Widening 5 6 Lassen Lane to Park Drive \$ 1.1 EDH El Dorado Hills Boulevard/Francisco Drive Intersection Alignment 72332 Improvement Green Valley Road at Tennessee Creek - Bridge Replacement Fridge Replacement Sridge Re								
Durock Road Widening - Robin Lane to South Shingle Road GP171 Turn Lane 2 turn lane) Robin Lane to South Shingle Road \$ 7.2 S SPGS El Dorado Hills Boulevard Widening - Lassen Lane to Park Drive GP183 Widening 5 6 Lassen Lane to Park Drive \$ 1.1 EDH El Dorado Hills Boulevard/Francisco Drive Intersection Alignment 72332 Improvement Green Valley Road at Tennessee Creek - Bridge Replacement 77109 Replacement Bridge								
Durock Road Widening - Robin Lane to South Shingle Road GP171 Turn Lane 2 turn lane) Robin Lane to South Shingle Road \$ 7.2 S SPGS El Dorado Hills Boulevard Widening - Lassen Lane to Park Drive GP183 Widening 5 6 Lassen Lane to Park Drive \$ 1.1 EDH El Dorado Hills Boulevard/Francisco Drive Intersection Alignment 72332 Improvement Green Valley Road at Tennessee Creek - Bridge Replacement 77109 Replacement Bridge	Diamond Springs Parkway - Phase 2	72368	New Road	0		Road	\$ 1.4	D SPGS
El Dorado Hills Boulevard Widening - Lassen Lane to Park Drive GP183 Widening 5 6 Lassen Lane to Park Drive \$ 1.1 EDH El Dorado Hills Boulevard/Francisco Drive Intersection Alignment Green Valley Road at Tennessee Creek - Bridge Replacement T109 Replacement Bridge Replacement Bridge T109 Replacement Bridge T109 Replacement Bridge T109 Replacement Bridge T109 Replacement Bridge	Duncal Bood Widenian Behin Lone to Couth Chinal Book	OD474	Town Laws	0		Dahin Lana ta Cauth Chinala Danil	Φ 70	0.0000
Drive GP183 Widening 5 6 Lassen Lane to Park Drive \$ 1.1 EDH El Dorado Hills Boulevard/Francisco Drive Intersection Alignment 72332 Improvement Green Valley Road at Tennessee Creek - Bridge Replacement 77109 Replacement Bridge 8 Fidge 8 Fidg		GP1/1	Turn Lane	2	turn lane)	Robin Lane to South Sningle Road	\$ 7.2	SSPGS
El Dorado Hills Boulevard/Francisco Drive Intersection Alignment Green Valley Road at Tennessee Creek - Bridge Replacement		CD102	Widonina	_	6	Laccon Lano to Bark Drive	¢ 11	EDH
Alignment 72332 Improvement \$ 9.5 EDH Green Valley Road at Tennessee Creek - Bridge Replacement 77109 Replacement \$ 6.4 RESCUE	=	GF 103		ວ	О	Lassen Lane to Park Drive	φ 1.T	בטח
Green Valley Road at Tennessee Creek - Bridge Replacement		72222					¢ 0.5	EDH
Replacement 77109 Replacement \$ 6.4 RESCUE Bridge		12332					ψ 5.5	LDU
Bridge Bridge	,	77100	•				\$ 61	RESCUE
	Теріасепіені	11109					ψ 0.4	INLOCUE
Green valley road at weber Greek - Dridge Replacement 1 / / 114 Replacement 15 10.6 IPVILLE	Green Valley Road at Weber Creek - Bridge Replacement	77114	Replacement				\$ 10.6	PVILLE

				00051		0	
Draiget Name	Droinet #	T. m.a	Existing Lane		Road Segment Limits	Cost in	
Project Name Green Valley Road Widening - Deer Valley Road East to	Project #	Туре	Corniguration	Corniguration	Road Segment Limits	Millions	Area
Lotus Road	GP179	Widening	2	2	Door Valley Bood to Latus Bood	ф 40	RESCUE
Green Valley Road Widening - Francisco to Salmon Falls	GP179	widening	2	2	Deer Valley Road to Lotus Road	\$ 4.8	RESCUE
Road	GP178	Widening	2	4	Francisco to Salmon Falls Road	\$ 1.9	EDH
Green Valley Road Widening from Salmon Falls Road to					Salmon Falls Road to Deer Valley		
Deer Valley Road	GP159	Widening	2	4	Rd.	\$ 12.6	EDH
Green Valley Road/Deer Valley Road West Intersection		Intersection					
Improvements	76114	Improvement				\$ 1.3	RESCUE
Headington Road Extension - Missouri Flat Road to El					Missouri Flat Road to El Dorado		
Dorado Road	71375	New Road	0	2	Road	\$ 10.3	PVILLE
Latrobe Road Widening (2 to 4 lanes) - Golden Foothill					Golden Foothill Parkway (South)		
Parkway (south) to Investment Boulevard	72350	Widening	2	4	to Investment Boulevard	\$ 3.5	EDH
Latrobe Road Widening (4 to 6 lanes) - White Rock Road to					White Rock Road to Carson		
Carson Creek (Suncast Lane)	GP154	Widening	4	6	Creek	\$ 9.0	EDH
Latrobe Road/White Rock Road Connector (New Road)	66116	New Road	0	4	EDH Business Park to West	\$ 19.4	EDH
Missouri Flat Road Two-Way Left Turn Lane - El Dorado				3 (2 way left	Missouri Flat Road from El Dorado		
Road to Headington Road	GP163	Turn Lane	2	turn lane)	Road to Headington Road	\$ 1.2	PVILLE
Mother Lode Drive - Greenstone Road to Pleasant Valley				3 (2 way left			
Road	GP155	Turn Lane	2	turn lane)	Greenstone to Pleasant Valley	\$ 3.9	PVILLE
Mother Lode Drive/Pleasant Valley Road Intersection		Intersection					
Improvements	73307	Improvement				\$ 7.8	PVILLE
Pleasant Valley Road (SR 49)/Patterson Drive Intersection		Intersection					
Signalization	73320	Improvement				\$ 4.1	D SPGS
Pleasant Valley Road at Oak Hill Road Intersection		Intersection					
Improvements	73358	Improvement				\$ 1.1	D SPGS
Pleasant Valley Road Widening - Pearl Place to Big Cut				3 (2 way left			
Road in Diamond Springs	GP173	Turn Lane	2	turn lane)	Pearl Place to Big Cut Road	\$ 2.7	D SPGS
Pleasant Valley Road Widening from Big Cut Road to Cedar				7 left turn			
Ravine Road	GP174	Turn Pockets	2	pockets	Big Cut to Cedar Ravine	\$ 2.3	D SPGS
Pleasant Valley Road Widening from El Dorado Road to				3 (2 way left			
State Route 49	GP160	Turn Lane	2	turn lane)	El Dorado Road to SR 49	\$ 1.1	D SPGS
Ponderosa Road Widening from North Shingle Road to				4 left turn	North Shingle Road to Meder		
Meder Road	GP175	Turn Pockets	2	pockets	Road	\$ 2.8	S SPGS

Project Name	Project #	Type	Existing Lane Configuration		Road Segment Limits	Cost in Millions	
Saratoga Way Extension - Phase 1	71324	Roadway Improvement	0	2	County Line to existing Saratoga Way	\$ 11.5	EDH
Saratoga Way Extension - Phase 2	GP147	New Road	0	4	County Line to EDH Blvd	\$ 4.6	EDH
Silva Valley Parkway/Golden Eagle Lane Intersection Signalization	GP182	Intersection Improvement				\$ 0.8	EDH
Silver Springs Pkwy to Bass Lake Rd (south segment)	76108	Realignment			Silver Springs to Bass Lake Road	\$ 7.2	EDH
Silver Springs Pkwy to Green Valley Rd (north segment)/Green Vly Rd Intersection Signalization	76107	Intersection Improvement				\$ 7.7	EDH
Sly Park Road at Clear Creek Crossing - Bridge Replacement	77115	Bridge Replacement				\$ 5.4	P PINES
State Route 49 Passing Lanes from SR193 (in Cool) to the northern County Line	GP177	Passing Lane	2	lanes)	SR 193 (Cool) to Northern County Line	\$ 3.5	COOL
State Route 49 Widening from Pleasant Valley Road to Missouri Flat Road	GP176	Turn Pocket	2	3 (2 way left turn pocket)	Pleasant Valley Road to Missouri Flat Road	\$ 7.9	D SPGS
U.S. 50 Auxiliary Lane Eastbound - Cambridge to Ponderosa	GP150	Auxilliary Lane			Cambridge Road to Ponderosa	\$ 10.4	CMPK
U.S. 50 Auxiliary Lane Westbound - El Dorado Hills Boulevard to Empire Ranch Road	53115	Auxilliary Lane			El Dorado Hills to Empire Ranch	\$ 2.8	EDH
U.S. 50 HOV Lanes (Phase 2A) - Bass Lake Road to Cameron Park Drive	53113	HOV Lane			Bass Lake Road to Cameron Park Drive	\$ 19.3	CMPK
U.S. 50 Mainline Widening at El Dorado Hills	53120	Auxilliary Lane			Silva Valley Interchange to Empire Ranch	\$ 2.2	EDH
U.S. 50/Bass Lake Road Interchange Improvements - Phase 1	71330	Interchange Improvement				\$ 16.5	EDH
U.S. 50/Bass Lake Road Interchange Improvements - Phase 2	GP148	Interchange Improvement				\$ 19.1	EDH
U.S. 50/Cambridge Road Interchange Improvements - Phase 1	71332	Interchange Improvement				\$ 7.8	CMPK
U.S. 50/Cambridge Road Interchange Improvements - Phase 2	GP149	Interchange Improvement				\$ 11.9	СМРК
U.S. 50/Cameron Park Drive Interchange Improvements	72361	Interchange Improvement				\$ 47.6	CMPK

			Existing Lane			Cost in	
Project Name	Project #	Type	Configuration	Configuration	Road Segment Limits	Millions	Area
U.S. 50/Camino Area Parallel Capacity/Safety Study	71319	Study				\$ 2.0	CAMINO
		Interchange/					
U.S. 50/El Dorado Hills Blvd Interchange - Pedestrian		Pedestrian					
Overcrossing	71340	Overcrossing				\$ 6.8	EDH
U.S. 50/El Dorado Hills Boulevard Interchange		Interchange					
Improvements - Phase 2B	71323	Improvement				\$ 5.9	EDH
U.S. 50/El Dorado Road Interchange Improvements - Phase		Interchange					
1	71347	Improvement				\$ 2.9	PVILLE
		Interchange					
U.S. 50/El Dorado Road Interchange Phase 2	71376	Improvement				\$ 5.9	PVILLE
		Interchange					
U.S. 50/Missouri Flat Road Interchange Improvements -		Improvement/					
Phase 1B	71336	Realignment				\$ 42.0	PVILLE
III C. 50/D-radovena Del lateration and Deliveration Del		Interchange			Daalian man at Duna da and Cauth		
U.S. 50/Ponderosa Rd Interchange - Durock Rd	74000	Improvement/			Realignment of Durock and South	ф 7 0	0.0000
Realignment	71338	Realignment			Shingle Road	\$ 7.2	S SPGS
U.S. 50/Ponderosa Rd Interchange - N. Shingle Rd	74000	Interchange				Ф го	0.0000
Realignment	71339	Improvement				\$ 5.0	S SPGS
U.S. 50/Ponderosa Rd/So. Shingle Rd Interchange	74000	Interchange				ф 40 O	0.0000
Improvements	71333	Improvement				\$ 16.3	S SPGS
LLC FO/Cilvo Valloy Parkway Interchange - Phone 1	71328	Interchange				Ф 4C O	EDII
U.S. 50/Silva Valley Parkway Interchange - Phase 1 U.S. 50/Silva Valley Parkway Interchange - Phase 2 - On	11328	Improvement				\$ 46.3	EDH
	71345	Auxilliary Lane			Diagning phase	Ф 40 O	
Ramps and Auxiliary Lanes on U.S. 50 White Rock Road Widening - 4 to 6 Lanes, Latrobe Road to	11343	Lane			Planning phase Latrobe Road to US 50/ Silva	\$ 12.0	בטח
US50/Silva Valley Parkway Interchange	GP152	Widening	4	6	Valley Parkway Interchange	\$ 6.1	EDH
White Rock Road Widening (2 to 4 lanes) - Manchester	GF 132	vvideriirig	4	U	Manchester Drive to Sacramento	ψ 0.1	בטוו
Drive to Sacramento County Line	GP137	Widening	2	4	County	\$ 3.3	EDH
White Rock Road Widening (2 to 4 lanes) - Monte Verde	31 137	vvideriirig		7	Monte Verde Drive to US 50 Silva	ψ 3.3	ווטו
Drive to US 50/Silva Valley Parkway Interchange	72374	Widening	2	4	Valley Interchange	\$ 19.1	FDH
- mail and a sample and an angle		,	_	•		Ψ 10.1	

Agenda

Background

Roadway parameters for Travel Demand Model

Next Steps

Next Steps

•Based on input provided by the Board, staff will return with TDM scenarios during workshops to be scheduled at a future date.