#### POSSESSION AND USE AGREEMENT

		Nove	DATE
	ED	50	1.07/2.40
	CO	RTE	POST
ED APN 122-720-05	****	03-1E290	0300000258
PARCEL NO.		P. AUTH.	PROJECT ID NO.

### **RECITALS**

- A. County requires immediate possession and use of Owner's real property to construct the Silva Valley Parkway Interchange highway project. Owner's property is located in El Dorado County, California, legally described in the attached Exhibit "A" and identified on the Right of Way Key map in the attached Exhibit "B" as Property 4.
- B. Property is designated by County as County Assessor's Parcel No. 122-720-05 (the "Parcel"), located north of US Hwy. 50. The legal descriptions(s) of the portion of the Parcel to be acquired are shown in the attached Exhibit "C". The Parcel is required for the purpose of constructing the US Hwy. 50 / Silva Valley Parkway Interchange Project on State Highway Route 50 (the "Project"). The purpose of this Agreement is to allow the County to proceed with construction of the Project without delay.
- C. The Parties acknowledge and agree that any delay in the start of construction of the Project is contrary to public interest. It is the intent of County to offer fair-market compensation to Owner for permission to enter the Parcel and to construct the Project, and as consideration for the rights set forth in the paragraph entitled "Possession," below. County has made a firm written offer to pay the total sum of \$147,393 (One-hundred forty-seven thousand Three-hundred ninety-three Dollars) to Owner and any other persons having an interest in the Parcel. This amount does not include compensation for any loss of business goodwill, pre-condemnation damages, loss of rent or any other claims for just compensation except for the County's appraised fair market value of the Parcel (and, if applicable, severance damages). This amount does not include reimbursement for relocation benefits which will be handled pursuant to state and federal regulations and policies. The Owner has not accepted this offer.

## **OPERATIVE PROVISIONS**

In consideration of the sum to be paid to Owner and in consideration of the foregoing recitals and the promises, covenants and any other conditions set forth in this Agreement, County and Owner agree as follows:

### **Possession**

1. Owner grants to County and its contractors, agents, representatives, employees and all others deemed necessary by State of California Department of Transportation (Caltrans) and County, the irrevocable right to exclusive possession and use of the Parcel, including but not limited to, the right to remove and dispose of any and all improvements within and/or straddling the right of way. In consideration for this irrevocable grant of possession and use, County will tender into escrow the sum of \$147,393.00, and County shall have the right to possess the Parcel and begin construction of the Project on the date the sum is paid into escrow.

# POSSESSION AND USE AGREEMENT (Cont.) (Form #)

#### **Just Compensation and Appraisal**

2. Owner acknowledges that the sum referenced in paragraph 1 represents the full amount of the County-approved appraisal of what County believes is just compensation owed for the acquisition of the Parcel. Should the Parties fail to reach a settlement and it becomes necessary for County to file a condemnation action to acquire the Parcel, the Parties agree the amount deposited into escrow shall not be admissible as evidence of value in such condemnation proceeding. The Parties agree that the deposit and payment under this Agreement shall be equivalent to a deposit and payment under California Code of Civil Procedure section 1255.010 and that the basis for such deposit and payment, including but not limited to any appraisal, shall be governed by Code of Civil Procedure section 1255.060. Accordingly, the Parties agree that the amount deposited or withdrawn under this Agreement may not be given in evidence or referred to in any trial on the issue of compensation and further agree that any appraiser who prepared any report or statement concerning the deposit may not be called to testify at any such trial.

#### Escrow

- 3. This transaction will be handled through an escrow with Placer Title Company, Escrow No. 205-10789. County shall pay all escrow fees incurred in this transaction. Owner shall be entitled to interim disbursement of \$147,393.00 from the sum referred to in paragraph 1, less any amounts payable to any other persons having an interest in the Parcel. Any unearned rents will be prorated in escrow and County shall be credited with any outstanding security deposits. Owner shall not be entitled to receive any proceeds until:
  - a. All holders of liens and encumbrances on the Parcel have received full payment for all principal and interest due to them and have executed a reconveyance of their interests in the Parcel; and
  - b. All other parties having interests in the Parcel have received payment or have consented to a payment to Owner; and
  - c. County have acknowledged in writing that it concurs that all other parties having interests in the Parcel have received full payment or have consented to Owner's withdrawal.
- 4. This escrow shall remain open until either a final settlement, or until termination of this Agreement, or until a Final Order of Condemnation under section 1268.030 of the California Code of Civil Procedure is entered by the court and recorded by State and County. Any sum disbursed to Owner from this escrow shall be deducted from the ultimate amount received by Owner as a result of any settlement, award, or verdict of just compensation for the Parcel.

### **Effective Date**

5. This Agreement is effective as of November 15, 2012 (the "Effective Date"). From and after the Effective Date, Owner shall not assign, sell, encumber or otherwise transfer all or any portion of their interest in the Parcel, or the property, without first obtaining County's prior written consent.

# **Taxes**

6. Owner agrees to submit payment, when due, to the County tax collector for all taxes and special assessments on the Parcel that are due during the period from the date of possession (as set forth in paragraph 1 of this Agreement) to the date title transfers to the County. Title transfers to the County on the date the Grant Deed or Final Order of Condemnation is recorded in the office of the County Recorder. Owner shall not be required to pay taxes or special assessments on the Parcel on or after the date title transfers to the County. After the date title transfers to the County will request that the County tax collector cancel taxes and/or special assessments for the period from the date of possession to the date title transferred to the County. After the tax cancellation request is made by the County, Owner may file a claim with the County tax collector for a refund of any tax overpayment. Notwithstanding any other provision of this Agreement, no cancellation shall be made of all or any portion of any taxes that were due prior to the date of possession but which were unpaid; escrow shall pay in a timely manner all delinquent property taxes due from the sums deposited into escrow. (California Revenue and Taxation Code section 5084.)

# **Eminent Domain Proceedings**

- 7. This Agreement is made with the understanding that County will continue to negotiate in good faith with Owner to acquire its interest in the Parcel by direct purchase. It is further understood that in the event an agreement for purchase is not reached within 6 (six) months of the Effective Date of this Agreement, such failure will be an acknowledgement that the negotiations to acquire the Parcel have proved futile, and County shall have the right to file a complaint in eminent domain to acquire title to the Parcel. Such complaint shall be filed within a reasonable time after the time period provided in this paragraph has expired.
- 8. If County begins proceedings in eminent domain, it is understood and agreed that this Agreement shall continue in effect until either a settlement is reached or a Final Order of Condemnation under section 1268.030 of the California Code of Civil Procedure is entered by the court and recorded by the County.

### Waiver Notice Pursuant to Code of Civil Procedure Section 1245.235

9. Section 1245.235 of the California Code of Civil Procedure requires the State of California, Department of Transportation, to give each person whose property is to be acquired by eminent domain notice and a reasonable opportunity to appear before the California Transportation Commission and be heard on the matters referred to in section 1240.030 of the Code of Civil Procedure, which provides:

The power of eminent domain may be exercised to acquire property for a proposed project only if all of the following are established:

- a. The public interest and necessity require the project.
- b. The project is planned or located in the manner that will be most compatible with the greatest public good and the least private injury.
- c. The property sought to be acquired is necessary for the project.
- d. The offer required by section 7267.2 of the Government Code has been made to the Owner or others of record.
- 10. By granting this irrevocable right to possession and use of the Parcel to State and County, Owner agrees to the following:
- a. Owner specifically waives the notice required by Code of Civil Procedure section 1245.235 of the hearing on the matters referred to in Code of Civil Procedure section 1240.030, and Owner shall not object to the adoption of the resolution of necessity by the California Transportation Commission authorizing the taking of the property described in Exhibit "A."
- b. Owner shall not object to the filing of an eminent domain proceeding to acquire the property described in Exhibit "A."
- c. In any eminent domain action filed by County to acquire the property described in Exhibit "A," Owner shall not challenge County's right to acquire such property, and the only issue shall be the amount of just compensation for the property.

(Form #)

**EXHIBIT** 8-EX-25 (REV 9/2011) Page 4 of 6

# Refund

Owner agrees that in the event the ultimate amount of any settlement, award, or verdict is less than the total of the sums paid to and withdrawn by Owner, the Owner shall refund the difference including interest at the apportionment rate of interest as provided in Code of Civil Procedure section 1268.350 to State.

### Waiver

Owner waives any right to challenge County's right to possess and use the Parcel in any subsequent eminent domain proceedings filed by County. Owner also waives all claims and defenses in its favor in any subsequent eminent domain proceeding, except a claim for greater compensation.

### **Date of Valuation**

In the event proceedings in eminent domain are begun, the date of valuation for determining the amount of just compensation for the Parcel shall be the date the County takes possession of the parcel.

### Interest

Compensation awarded in an eminent domain proceeding shall draw interest as prescribed by section 1268.350 of the 14. California Code of Civil Procedure. Owner shall be entitled to receive interest on any sum received as compensation for its interest in the Parcel, whether pursuant to this Agreement, a subsequent settlement or court judgment, beginning on the date County takes possession of the Parcel pursuant to this Agreement and ending on the earliest of the dates as provided in Code of Civil Procedure section 1268.320.

### Hazardous Materials

If any hazardous materials or waste (as defined by California Health and Safety Code section 25100, et. seq., and/or 42 U.S.C. §960 I, et. seq.) are present on the Parcel on the date County takes possession of the Parcel, Owner shall be responsible for and bear the entire cost of all removal, disposal, cleanup and decontamination which may be required because of these hazardous materials.

Owner shall further hold County and the State of California, its officers and employees harmless from all responsibility, liability and claims for damages to persons or property resulting from the existence or use of hazardous materials which are present on the Parcel on the date County takes possession under this Agreement.

### Abandonment of Proceeding

Under section 1268.510 of the California Code of Civil Procedure, at any time after the commencement of proceedings in 16. eminent domain, County reserves the right to abandon the proceeding in whole or in part.

#### Authority to Execute and Bind

Each of the Parties represents and warrants that each of the persons executing this Agreement has full and complete legal authority to do so and thereby binds the party to this Agreement.

## EXHIBIT 8-EX-25 (REV 9/2011) Page 5 of 6

#### **Entire Agreement**

18. This Agreement reflects the entire agreement between the Parties and shall supersede all prior or contemporaneous oral or written understandings, statements, representations or promises between the Parties concerning the matters contained herein.

### **Governing Law**

19. This Agreement is made and entered into in the State of California, and shall in all respects be interpreted, enforced and governed under the laws of said state. The language of all parts of this Agreement shall in all cases be construed as a whole, according to its fair meaning and not strictly for or against any of the Parties.

### **Successors in Interest**

20. This Agreement shall be binding upon and inure to the benefit of the heirs, devisees, executors, administrators, legal representatives, successors and assigns of the Parties.

### **Understanding of Agreement**

21. This Agreement has been negotiated in good faith and each party warrants and represents that in executing this Agreement, they are not relying upon any representation, promise, inducement or statement made in negotiation that has not been included in the terms of this Agreement.

### **Fees and Costs**

22. Except as otherwise provided in this Agreement, each party shall bear all costs (including expert and appraisal fees) (excluding appraisal fees not to exceed \$5,000 pursuant to section 1263.025 of the California Code of Civil Procedure) and attorneys' fees individually incurred in connection with negotiating the matters described in this Agreement.

## Severability

23. In case any part, term, portion or provision of this Agreement is determined to be illegal, invalid or unenforceable, the remaining parts, terms, portions and provisions shall remain valid, enforceable, and in full force and effect.

### **Amendment to Agreement**

24. This Agreement may only be amended by written agreement, executed by all Parties.

### **Counterparts**

25. This Agreement may be executed in one or more counterparts, each of which shall be deemed an original, but all of which together shall constitute one and the same instrument.

# POSSESSION AND USE AGREEMENT (Cont.) (Form #)

# Memorandum of Agreement

County shall record a memorandum of this Agreement. 26.

DATED: Nov. 14,2012	Presbytery of Sacramenta
	By: Marie 68 Legen Its: Leasure
DATED: NOWWAY 28, 2012	By: Retex M. Feild Right of Way Agent
DATED:	By:  Kimberly Kerr, Interim Director El Dorado County Department of Transportation
APPROVED BY: COUNTY OF EL DORADO	
DATED:	By:
ATTEST:	
James S. Mitrisin, Clerk of the Board of Supervisors	
Ву:	
Deputy Clerk	

Order No. 205-10789 UPDATE Version 5

# EXHIBIT "A" LEGAL DESCRIPTION

THE LAND DESCRIBED HEREIN IS SITUATED IN THE STATE OF CALIFORNIA, COUNTY OF EL DORADO, UNINCORPORATED AREA, AND IS DESCRIBED AS FOLLOWS:

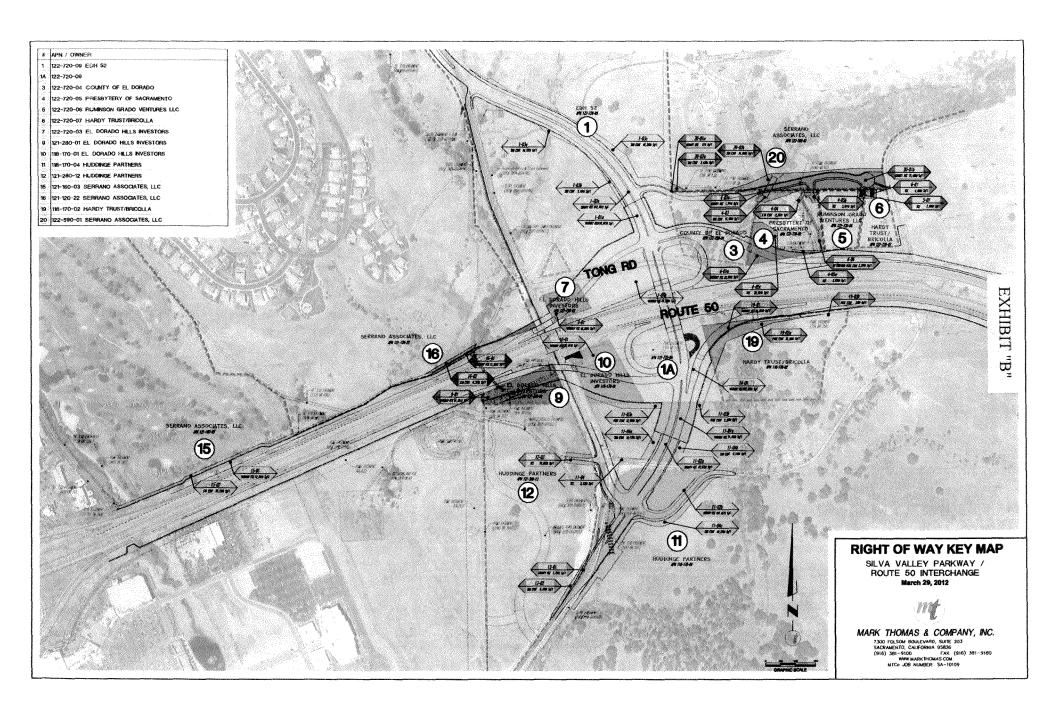
ALL THAT PORTION OF THE SOUTHWEST QUARTER OF SECTION 1, TOWNSHIP 9 NORTH, RANGE 8 EAST, M.D.B.& M., DESCRIBED AS FOLLOWS:

BEGINNING AT THE SOUTHWEST CORNER OF THE PARCEL HEREIN DESCRIBED FROM WHICH THE NORTHWEST CORNER OF THE SOUTHEAST QUARTER OF THE SOUTHWEST QUARTER OF SECTION 1, TOWNSHIP 9 NORTH, RANGE 8 EAST, M.D.B.& M., BEARS THE FOLLOWING (3) COURSES AND DISTANCES: (1) NORTH 81 DEGREES 22 MINUTES 06 SECONDS WEST 424.03 FEET; (2) NORTH 15 DEGREES 29 MINUTES 53 SECONDS WEST 433.11 FEET; (3) NORTH 89 DEGREES 25 MINUTES 51 SECONDS EAST 25.08 FEET; THENCE FROM THE POINT OF BEGINNING NORTH 80 DEGREES 25 MINUTES 40 SECONDS EAST 482.82 FEET; THENCE ON A CURVE TO THE RIGHT WITH A RADIUS OF 2,340.00 FEET AN ARC DISTANCE OF 44.73 FEET; THENCE NORTHWESTERLY TO A POINT FROM WHICH THE NORTHWEST CORNER OF THE SOUTHEAST QUARTER OF THE SOUTHWEST QUARTER OF SAID SECTION 12 BEARS SOUTH 89 DEGREES 25 MINUTES 51 SECONDS WEST 986.43 FEET; THENCE SOUTH 89 DEGREES 35 MINUTES 51 SECONDS WEST 393.00 FEET; THENCE SOUTHERLY TO THE POINT OF BEGINNING.

ASSESSOR PARCEL NO.:122-720-05-100

**CLTA Preliminary Report** 

PRE. LEGAL



# **EXHIBIT "C"**

The following Exhibit "A" legal descriptions and Exhibit "B" depictions are those portions of APN 122-720-05, that are to be acquired for right of way purposes, and include fee and slope and drainage easements.

# APN 122-720-05 LEGAL DESCRIPTION

All that property situate in the County of El Dorado, State of California, being a portion of the Parcel described in the CORPORATION GRANT DEED from Triumphant Life Church to Presbytery of Sacramento, recorded October 16, 2002 in Document Number 2002-0078796, El Dorado County Records, more particularly described as follows:

### FEE

All that portion of said property lying south and southwesterly of the following described line:

Commencing at a 6"x 6" concrete monument with brass pin marking the southwesterly corner of last said Parcel, also being the southwesterly corner of TRACT 1, as shown on the map titled "RECORD OF SURVEY", filed in Book 18 of Record of Surveys, at Page 97, El Dorado County Records; thence along the westerly line of last said Parcel, North 09°45'04" East, 182.68 feet to the **Point of Beginning**; thence leaving last said westerly line, South 68°07'43" East, 134.83 feet to the beginning of a curve concave northeasterly, having a radius of 700.00 feet and a chord bearing South 83°17'50" East 366.32 feet; thence southeasterly through a central angle of 30°20'14", 370.64 feet along said curve to the southeast corner of last said TRACT 1 and a 3/4" Iron Pipe stamped RCE 20329-1991, as shown on last said Record of Survey and the **Point of Termination**.

Containing 32,910 square feet or 0.76 acres, more or less.

See Exhibit "B", attached hereto and made a part hereof.

Page 1 of 2

This conveyance is made for the purpose of a freeway and the grantor hereby releases and relinquishes to the grantee any and all abutter's rights of access, appurtenant to grantor's remaining property, in and to said freeway.

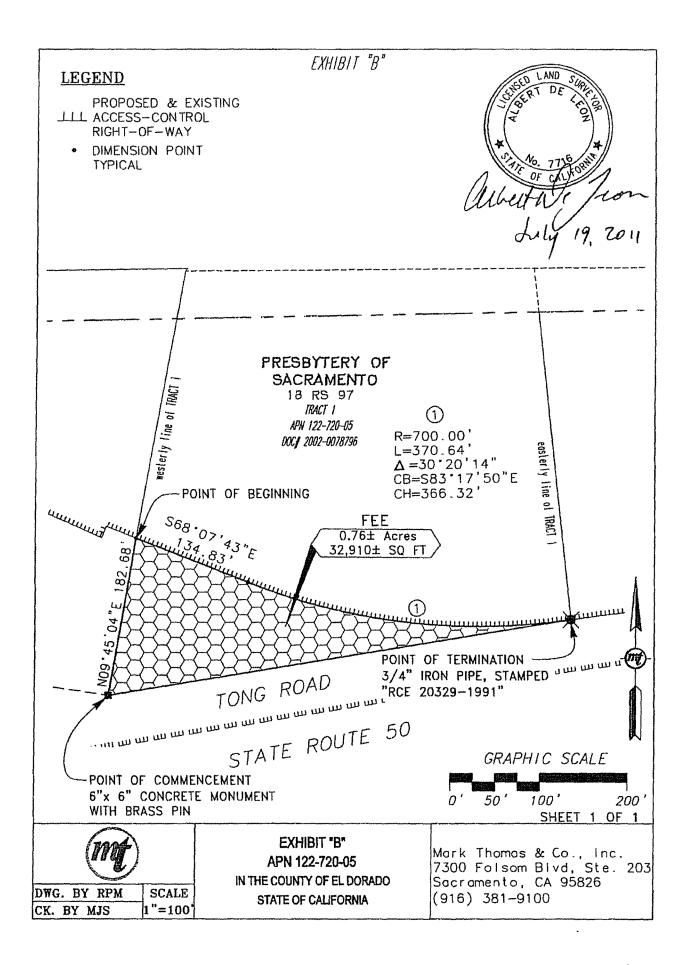
Bearings used in the above description(s) are based upon CCS83 Zone 2, Epoch 1991.35. Grid distances shown are in US Survey feet, divide the distances shown above by 0.99991 to obtain ground level distances.

This real property description has been prepared at Mark Thomas & Company, Inc., by me, or under my direction, in conformance with the Professional Land Surveyors Act.

Albert DeLeon, LS 7716

License expires 3-31-13

uly 19, 2011



# APN 122-720-05 LEGAL DESCRIPTION

All that property situate in the County of El Dorado, State of California, being a portion of the Parcel described in the CORPORATION GRANT DEED from Triumphant Life Church to Presbytery of Sacramento, recorded October 16, 2002 in Document Number 2002-0078796, El Dorado County Records, more particularly described as follows:

#### FEE

Commencing at a 6"x 6" concrete monument with brass pin marking the southwesterly corner of last said Parcel, also being the southwesterly corner of TRACT 1, as shown on the map titled "RECORD OF SURVEY", filed in Book 18 of Record of Surveys, at Page 97, El Dorado County Records; thence along the westerly line of last said Parcel, North 09°45'04" East 471.28 feet to the **Point of Beginning**; thence continuing along last said westerly line, North 09°45'04" East 22.91 feet to the northerly line of last said TRACT 1; thence leaving last said westerly line and along last said northerly line, North 89°27'14" East 107.71 feet; thence leaving last said northerly line, South 78°03'15" West 114.06 feet to the **Point of Beginning**.

Containing 1,214 square feet or 0.03 acres, more or less.

See Exhibit "B", attached hereto and made a part hereof.

Bearings used in the above description(s) are based upon CCS83 Zone 2, Epoch 1991.35. Grid distances shown are in US Survey feet, divide the distances shown above by 0.99991 to obtain ground level distances.

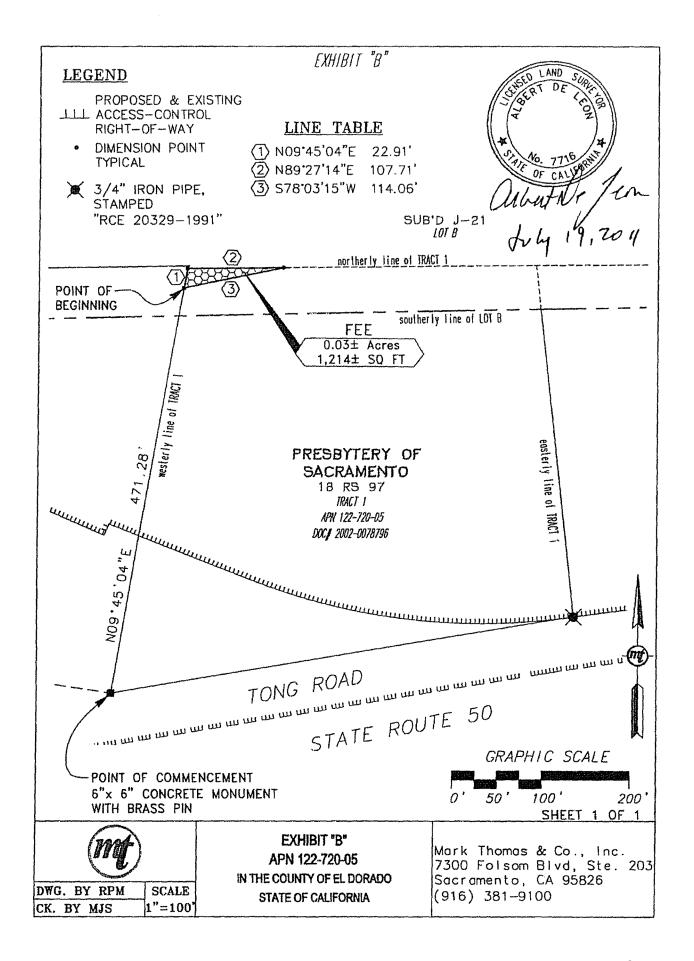
This real property description has been prepared at Mark Thomas & Company, Inc., by me, or under my direction, in conformance with the Professional Land Surveyors Act.

Albert DeLeon, LS 7016

License expires 3-31-13

July 19, 2011

Date



# APN 122-720-05 LEGAL DESCRIPTION

All that property situate in the County of El Dorado, State of California, being a portion of the Parcel described in the CORPORATION GRANT DEED from Triumphant Life Church to Presbytery of Sacramento, recorded October 16, 2002 in Document Number 2002-0078796, El Dorado County Records, more particularly described as follows:

### SLOPE & DRAINAGE EASEMENT

Commencing at a 6"x 6" concrete monument with brass pin marking the southwesterly corner of last said Parcel, also being the southwesterly corner of TRACT 1, as shown on the map titled "RECORD OF SURVEY", filed in Book 18 of Record of Surveys, at Page 97, El Dorado County Records; thence along the westerly line of last said Parcel, North 09°45'04" East 426.75 feet to the **Point of Beginning**; thence continuing along last said westerly line, North 09°45'04" East 44.53 feet; thence leaving last said westerly line, North 78°03'15" East 114.06 feet to the northerly line of last said TRACT 1; thence along last said northerly line, North 89°27'14" East 171.45 feet; thence leaving last said northerly line, South 71°26'15" West 247.41 feet; thence North 80°14'56" West 56.86 feet to the **Point of Beginning**.

Containing 11,384 square feet or 0.26 acres, more or less.

See Exhibit "B", attached hereto and made a part hereof.

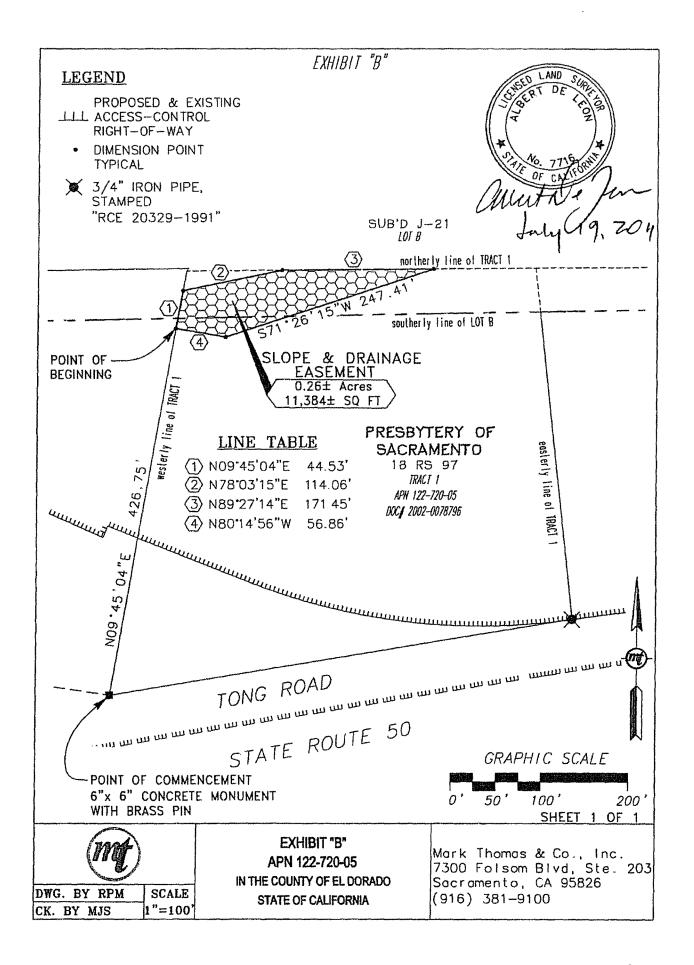
Bearings used in the above description(s) are based upon CCS83 Zone 2, Epoch 1991.35. Grid distances shown are in US Survey feet, divide the distances shown above by 0.99991 to obtain ground level distances.

This real property description has been prepared at Mark Thomas & Company, Inc., by me, or under my direction, in conformance with the Professional Land Surveyors Act.

Albert DeLeon, LS 77/16

License expires 3-31-13

July 19, 2011



# APN 122-720-05 LEGAL DESCRIPTION

All that property situate in the County of El Dorado, State of California, being a portion of the Parcel described in the CORPORATION GRANT DEED from Triumphant Life Church to Presbytery of Sacramento, recorded October 16, 2002 in Document Number 2002-0078796, El Dorado County Records, more particularly described as follows:

#### EID EASEMENT

Commencing at a 6"x 6" concrete monument with brass pin marking the southwesterly corner of said Parcel, also being the southwesterly corner of TRACT 1, as shown on the map titled "RECORD OF SURVEY", filed in Book 18 of Record of Surveys, at Page 97, El Dorado County Records; thence along the westerly line of said Parcel, North 09°45'04" East 494.19 feet to the northerly line of said TRACT 1; thence along said northerly line, North 89°27'14" East 365.26 feet to the **Point of Beginning**; thence continuing along said northerly line, North 89°27'14" East 20.00 feet; thence leaving said northerly line, South 00°41'45" East 37.57 feet; thence South 89°18'15" West 83.71 feet; thence South 33°03'15" West 53.43 feet to the northeasterly line of the GRANT OF EASEMENT to the EL DORADO IRRIGATION DISTRICT, recorded September 12, 1996 in Book 4767 of Deeds, Page 244, El Dorado County Records; thence along said northeasterly line, North 51°09'05" West 20.10 feet; thence leaving said northeasterly line, North 33°03'15" East 62.09 feet; thence North 89°18'15" East 74.40 feet; thence North 00°41'45" West 17.63 feet to the **Point of Beginning**.

Containing 3,288 square feet or 0.08 acres, more or less.

See Exhibit "B", attached hereto and made a part hereof.

Bearings used in the above description(s) are based upon CCS83 (CORS96), Zone 2, Epoch 1991.35. Grid distances shown are in US Survey feet, divide the distances shown above by 0.99991 to obtain ground level distances.

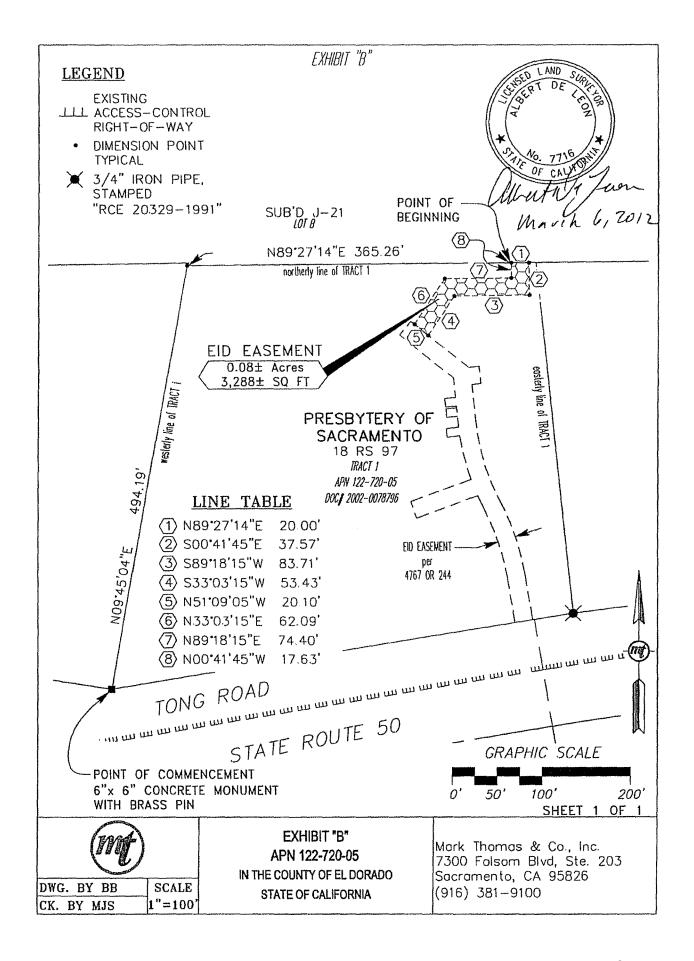
This real property description has been prepared at Mark Thomas & Company, Inc., by me, or under my direction, in conformance with the Professional Land Surveyors Act.

Albert DeLeon, LS/1716

License expires 3-31-13

March 6, 2012





# APN 122-720-05 LEGAL DESCRIPTION

All that property situate in the County of El Dorado, State of California, being a portion of the Parcel described in the CORPORATION GRANT DEED from Triumphant Life Church to Presbytery of Sacramento, recorded October 16, 2002 in Document Number 2002-0078796, El Dorado County Records, more particularly described as follows:

#### PG&E EASEMENT

Being a 20.00 foot wide strip of land, the centerline of which is described as follows:

Commencing at a 6"x 6" concrete monument with brass pin marking the southwesterly corner of last said Parcel, also being the southwesterly corner of said Parcel, as shown on the Map titled "AMENDED RECORD OF SURVEY", filed August 30, 2011 in Book 33 of Record of Surveys, at Page 3, El Dorado County Records; thence along the westerly line of last said Parcel, North 09°45'04" East, 182.68 feet; thence leaving last said westerly line, South 68°07'43" East, 134.83 feet to the beginning of a curve concave northeasterly, having a radius of 700.00 feet and a chord bearing South 82°20'25" East 343.70 feet; thence southeasterly through a central angle of 28°25'23", 347.25 feet along said curve to the Point of Beginning; thence North 06°47'46" West 141.23 feet to a point herein after referred to as Point "A"; thence North 27°39'09" West 230.90 feet; thence North 03°38'25" West 61.14 feet to the Point of Termination on the North line of the "TITLE OVERLAP", as shown on last said "AMENDED RECORD OF SURVEY", which bears along last said North line, South 89°27'14" West 107.75 feet from a 3/4" pipe with cast-iron cap stamped "RCE 20329 1991", as shown on last said "AMENDED RECORD OF SURVEY"

**Together with** a 20.00 foot wide strip of land, the centerline of which is described as follows:

Page 1 of 2

Beginning at the hereinabove described Point "A"; thence North 37°46'18" East 36.18 feet to the Point of Termination on the easterly line of last said Parcel, which bears along last said easterly line, South 06°06'25" East 239.33 feet from last said 3/4" pipe.

The side lines of said strip shall be lengthened or shortened to extend to the northerly and easterly lines of last said Parcel and last said 700.00 foot radius curve.

Together containing 9,173 square feet or 0.21 acres, more or less.

See Exhibit "B", attached hereto and made a part hereof.

Bearings used in the above description(s) are based upon CCS83 Zone 2, Epoch 1991.35. Grid distances shown are in US Survey feet, as shown on the Map titled "AMENDED RECORD OF SURVEY", filed August 30, 2011 in Book 33 of Record of Surveys, at Page 3, El Dorado County Records. Divide the distances shown above by 0.99991 to obtain ground level distances.

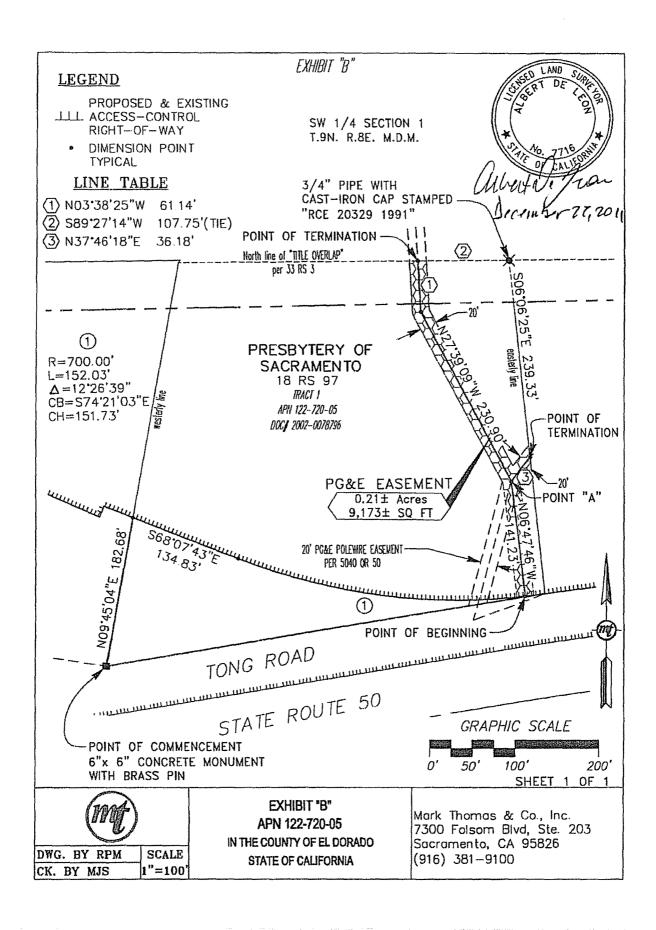
This real property description has been prepared at Mark Thomas & Company, Inc., by me, or under my direction, in conformance with the Professional Land Surveyors Act.

Albert DeLeon, LS 7716

December 27, 2011

Date





# APN 122-720-05 LEGAL DESCRIPTION

All that property situate in the County of El Dorado, State of California, being a portion of the Parcel described in the CORPORATION GRANT DEED from Triumphant Life Church to Presbytery of Sacramento, recorded October 16, 2002 in Document Number 2002-0078796, El Dorado County Records, more particularly described as follows:

# TEMPORARY CONSTRUCTION EASEMENT

Commencing at a 6"x 6" concrete monument with brass pin marking the southwesterly corner of last said Parcel, also being the southwesterly corner of TRACT 1, as shown on the map titled "RECORD OF SURVEY", filed in Book 18 of Record of Surveys, at Page 97, El Dorado County Records; thence along the westerly line of last said Parcel, North 09°45'04" East 494.19 feet to the northerly line of last said TRACT 1; thence along last said northerly line, North 89°27'14" East 303.89 feet to the Point of Beginning; thence continuing along last said northerly line, North 89°27'14" East 89.11 feet to the northeast corner of last said TRACT 1; thence leaving last said northerly line and along the easterly line of last said TRACT 1, South 06°06'25" East 80.38 feet; thence leaving last said easterly line, South 89°27'14" West 46.69 feet to the beginning of a non-tangent curve concave to the southwest, having a radius of 37.61 feet and a chord bearing North 47°42'36" West 57.16 feet; thence northwesterly through a central angle of 98°54'02", 64.92 feet along said curve; thence North 11°56'45" West 41.97 feet to the Point of Beginning.

Containing 5,611 square feet or 0.13 acres, more or less.

See Exhibit "B", attached hereto and made a part hereof.

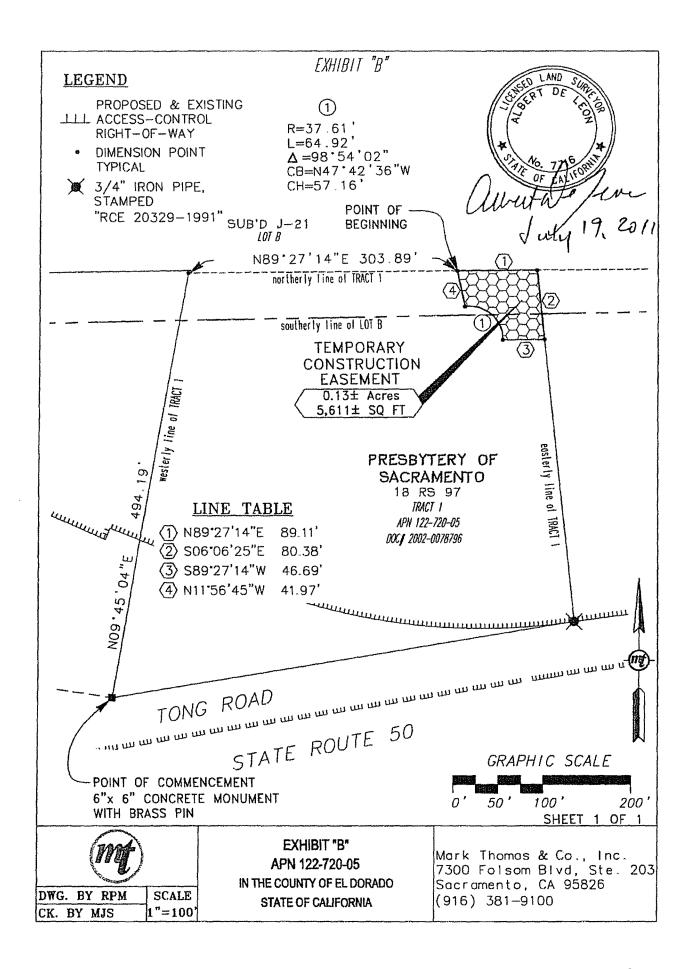
Bearings used in the above description(s) are based upon CCS83 Zone 2, Epoch 1991.35. Grid distances shown are in US Survey feet, divide the distances shown above by 0.99991 to obtain ground level distances.

This real property description has been prepared at Mark Thomas & Company, Inc., by me, or under my direction, in conformance with the Professional Land Surveyors Act.

Albert DeLeon, LS 7/116

License expires 3-31-13

July 19, 2011



# APN 122-720-05 LEGAL DESCRIPTION

All that property situate in the County of El Dorado, State of California, being a portion of the Parcel described in the CORPORATION GRANT DEED from Triumphant Life Church to Presbytery of Sacramento, recorded October 16, 2002 in Document Number 2002-0078796, El Dorado County Records, more particularly described as follows:

### TEMPORARY CONSTRUCTION EASEMENT

Commencing at a 6"x 6" concrete monument with brass pin marking the southwesterly corner of last said Parcel, also being the southwesterly corner of TRACT 1, as shown on the map titled "RECORD OF SURVEY", filed in Book 18 of Record of Surveys, at Page 97, El Dorado County Records; thence along the westerly line of last said Parcel, North 09°45'04" East, 182.68 feet; thence leaving last said westerly line, South 68°07'43" East, 134.83 feet to the beginning of a curve concave northeasterly, having a radius of 700.00 feet and a chord bearing South 74°21'03" East 151.73 feet; thence southeasterly through a central angle of 12°26'39", 152.03 feet along said curve to the **Point of Beginning**; thence continuing along last said 700.00 foot radius curve, southeasterly through a central angle of 15°46'34", 192.74 feet; thence North 01°31'26" West 15.06 feet to the beginning of a non-tangent curve concave to the north, having a radius of 685.00 feet and a chord bearing North 88°27'41" West 190.51 feet; thence westerly through a central angle of 15°59'13", 191.13 feet along said curve; thence South 04°38'36" West 15.05 feet to the **Point of Beginning**.

Containing 2,879 square feet or 0.07 acres, more or less.

See Exhibit "B", attached hereto and made a part hereof.

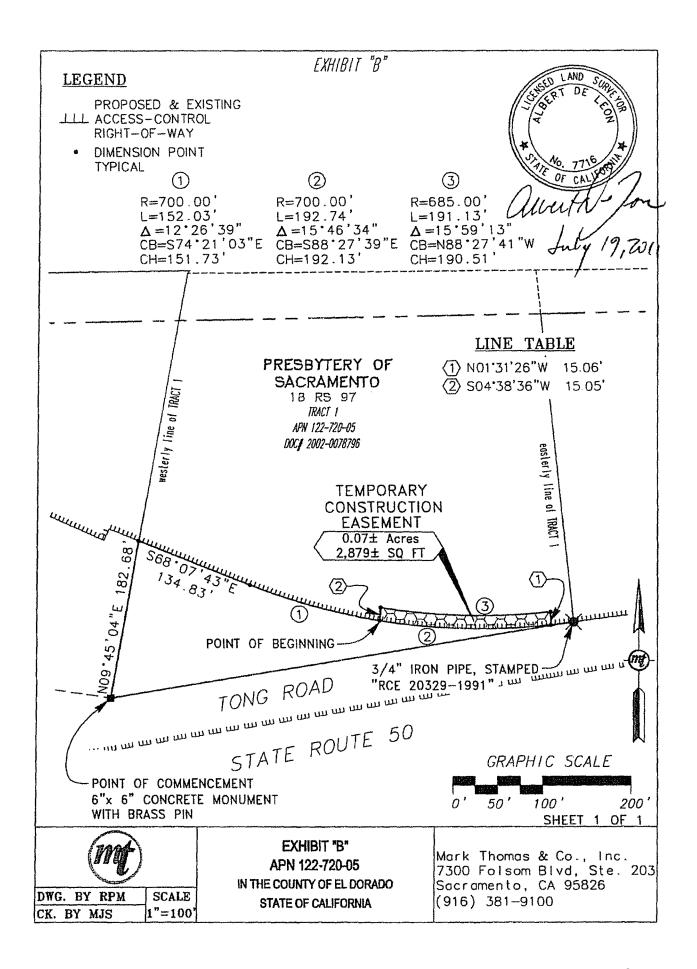
Bearings used in the above description(s) are based upon CCS83 Zone 2, Epoch 1991.35. Grid distances shown are in US Survey feet, divide the distances shown above by 0.99991 to obtain ground level distances.

This real property description has been prepared at Mark Thomas & Company, Inc., by me, or under my direction, in conformance with the Professional Land Surveyors Act.

Albert DeLeon, LS 7716

License expires 3-31-13

July 19, 2011



# APN 122-720-05 LEGAL DESCRIPTION

All that property situate in the County of El Dorado, State of California, being a portion of the Parcel described in the CORPORATION GRANT DEED from Triumphant Life Church to Presbytery of Sacramento, recorded October 16, 2002 in Document Number 2002-0078796, El Dorado County Records, more particularly described as follows:

### TEMPORARY CONSTRUCTION EASEMENT

Commencing at a 6"x 6" concrete monument with brass pin marking the southwesterly corner of last said Parcel, also being the southwesterly corner of said Parcel, as shown on the Map titled "AMENDED RECORD OF SURVEY", filed August 30, 2011 in Book 33 of Record of Surveys, at Page 3, El Dorado County Records; thence along the westerly line of last said Parcel, North 09°45'04" East, 182.68 feet to the Point of Beginning; thence leaving said westerly line, South 68°07'43" East, 134.83 feet to the beginning of a curve concave northeasterly, having a radius of 700.00 feet and a chord bearing South 70°26'57" East 56.68 feet; thence southeasterly through a central angle of 04°38'27", 56.70 feet along said curve; thence North 112.66 feet; thence North 60°00'00" West 113.51 feet; thence West 63.01 feet to last said westerly line; thence along last said westerly line, South 09°45'04" West 101.69 feet to the Point of Beginning.

Containing 20,593 square feet or 0.473 acres, more or less.

See Exhibit "B", attached hereto and made a part hereof.

Bearings used in the above description(s) are based upon CCS83 (CORS96), Zone 2, Epoch 1991.35. Grid distances shown are in US Survey feet, divide the distances shown above by 0.99991 to obtain ground level distances.

This real property description has been prepared at Mark Thomas & Company, Inc., by me, or under my direction, in conformance with the Professional Land Surveyors Act.

Albert DeLeon, LS 7816

License expires 3-31-13

March 22, 2012

