APN: 325-450-01 Project # 77114

Escrow #: 201-39442

ACQUISITION AGREEMENT FOR PUBLIC PURPOSES

This Agreement ("Agreement") is made by and between THE COUNTY OF EL DORADO, a political

subdivision of the State of California ("County"), and Kyle Ignaitis and Colleen Nicholls, Husband and

Wife As Joint Tenants, referred to herein as ("Sellers"), with reference to the following facts:

RECITALS

A. Sellers own that certain real property located in the unincorporated area of the County of El

Dorado, California, a legal description of which is attached hereto as Exhibit A (the "Property").

B. Sellers desire to sell and County desires to acquire for public purposes, a portion of the Property,

in fee by Grant Deed, as described and depicted in Exhibit B, and the exhibits thereto, and a

Utility Easement as described and depicted in Exhibit C, and the exhibits thereto, a Slope and

Drainage Easement as described and depicted in Exhibit D, and the exhibits thereto, and a

Temporary Construction Easement as described and depicted in Exhibit E, and the exhibits

thereto, all of which are attached hereto and collectively referred to hereinafter as "the

Acquisition Properties", on the terms and conditions herein set forth.

NOW, THEREFORE, in consideration of the mutual covenants and conditions herein contained, the

parties hereto agree as follows:

AGREEMENT

1. ACQUISITION

Sellers hereby agree to sell to County and County, upon approval by Board of Supervisors, hereby

agrees to acquire from Sellers, the Acquisition Properties, as described and depicted in the attached

Exhibits B, C, D and E, and the exhibits thereto. The terms of the Temporary Construction Easement

APN: 325-450-01

Project # 77114 Escrow #: 201-39442

shall be the terms set forth in Exhibit E, which is attached hereto and hereby incorporated by reference

and made a part hereof.

2. <u>JUST COMPENSATION</u>

The just compensation for the Acquisition Properties is in the amount of \$2,703.00 for fee title,

\$1,047.00 for the Utility Easement, \$777.00 for the Slope and Drainage Easement and \$55.00 for the

Temporary Construction Easement, for a total amount of \$4,582.00 rounded to \$4,600.00 (Four

thousand six hundred dollars exactly) which represents the total amount of compensation to Sellers.

3. ESCROW

The acquisition of the Acquisition Properties shall be consummated by means of Escrow No. 201-39442

which has been opened at Placer Title Company ("Escrow Holder"). This Agreement shall, to the extent

possible, act as escrow instructions. The parties shall execute all further escrow instructions required by

Escrow Holder. All such further escrow instructions, however, shall be consistent with this Agreement,

which shall control. The "Close of Escrow" is defined to be the recordation of the Grant Deed, Grants

of Public Utility, Slope and Drainage, and Temporary Construction Easements from Sellers to County

for the Acquisition Properties. Sellers and County agree to deposit in escrow all instruments,

documents, and writings identified or reasonably required to close escrow. The escrow must be closed

no later than July 31, 2013, unless the closing date is extended by mutual agreement of the parties

pursuant to the terms of this Agreement.

4. ESCROW AND OTHER FEES

County shall pay:

A. The Escrow Holder's fees; and

Seller's Initials CP IN

APN: 325-450-01

Project # 77114 Escrow #: 201-39442

B. Recording fees, if applicable; and

C. The premium for the policy of title insurance; and

D. Documentary transfer tax, if any; and

E. All costs of executing and delivering the Grant Deed, Grants of Public Utility, Slope and

Drainage, Temporary Construction Easements;

and

F. All costs of any partial reconveyances of deeds of trust, if any.

5. TITLE

Sellers shall by Grant Deed, Grants of Public Utility, Slope and Drainage, and Temporary Construction Easements, convey to the County, the Acquisition Properties free and clear of title defects, liens, encumbrances, taxes, and deeds of trust. Title to the Acquisition Properties shall vest in the County

subject only to:

A. Covenants, conditions, restrictions and reservations of record, if any; and

B. Easements or rights of way over the land for public or quasi-public utility or public road

purposes, as contained in Placer Title Company Preliminary Report Order No.201-39442

dated February 3, 2012, if any; and

C. Exceptions numbered 1, 2 and 3 paid current, and subject to items 4, 5, 6, 7, 8, 9, 10 and 11,

as listed in said preliminary title report.

Sellers agree all other exceptions to title will be removed prior to Close of Escrow. County will obtain a

California Land Title Association standard policy of title insurance in the amount of the Purchase Price

showing title vested in the County, insuring that title to the Acquisition Properties is vested in County

Seller's Initials M _ CPN

APN: 325-450-01

Escrow #: 201-39442

Project # 77114

free and clear of all title defects, liens, encumbrances, conditions, covenants, restrictions, and other

adverse interests of record or known to Sellers, subject only to those exceptions set forth hereinabove.

6. AGREEMENT DECLARING RESTRICTIVE COVENANTS (ADRC)

Sellers acknowledge that County will use federal funds for the acquisition of the land rights for this

Project. County has entered into a Master Agreement, Administering Agency – State Agreement for

Federal Aid Projects, Agreement No. 03-5925R, effective February 14, 2007. County has agreed to

comply with the terms and conditions of that Agreement, which include compliance with all Fair

Employment Practices and with all Nondiscrimination Assurances as are contained in said Master

Agreement, including the addition of certain covenants as contained in the Easement Deeds being

conveyed by Sellers, and as shown in Exhibit B, C, D and E and the exhibits thereto, attached hereto

and incorporated by reference herein.

7. WARRANTIES

Sellers warrant that:

A. Sellers own the Property, free and clear of all liens, licenses, claims, encumbrances, easements,

and encroachments on the Property from adjacent properties, encroachments by improvements

on the Property onto adjacent properties, and rights of way of any nature, not disclosed by the

public record.

B. Sellers have no knowledge of any pending litigation involving the Property.

C. Sellers have no knowledge of any violations of, or notices concerning defects or noncompliance

with, any applicable code statute, regulation, or judicial order pertaining to the Property.

Seller's Initials CPM

APN: 325-450-01

Project # 77114

Escrow #: 201-39442 D. All warranties, covenants, and other obligations described in this contract section and elsewhere

in this Agreement shall survive delivery of the deed.

8. PRORATION OF TAXES

All real property taxes shall be prorated in accordance with Revenue and Taxation Code Section 4986

as of the Close of Escrow. Sellers authorize Escrow Holder to deduct and pay from the just

compensation any amount necessary to satisfy any delinquent taxes due, together with penalties and

interest thereon, which shall be cleared from the title to the Property prior to Close of Escrow. Escrow

Holder shall deduct and pay from the just compensation any pro-ration credits due to County for real

property taxes and assessments directly to the County of El Dorado Tax Collector's Office in lieu of

refunding such amounts to County through escrow.

9. ASSESSMENTS

It is agreed that Sellers shall be responsible for the payment of any assessments, bonds, charges, or liens

imposed upon the Property by any federal, state, or local government agency, including AT&T and

Pacific Gas & Electric Company. Sellers agree to indemnify and hold County harmless from any claim

arising there from. Sellers authorize Escrow Holder to deduct and pay from the just compensation any

amount necessary to satisfy any delinquent assessments, bonds, charges, or liens, together with penalties

and interest thereon, which shall be cleared from the title to the Property prior to Close of Escrow.

10. NO ENVIRONMENTAL VIOLATIONS

Sellers represent that, to the best of Sellers's knowledge, Sellers know of no fact or circumstance which

would give rise to a claim or administrative proceeding that the Property is in violation of any federal,

Seller's Initials K

APN: 325-450-01 Project # 77114

Escrow #: 201-39442

state, or local law, ordinance, or regulation relating to the environmental conditions on, under, or about

the Property, including, but not limited to, soil and groundwater contamination.

11. POSSESSION

It is agreed and confirmed by the parties hereto that notwithstanding other provisions in this Agreement,

the right to possession and use of the Acquisition Properties by the County or County's contractors or

authorized agents, for the purpose of performing activities related to and incidental to the construction

of improvements adjacent to Green Valley Road, inclusive of the right to remove and dispose of any

existing improvements, shall commence upon the last date of execution of this Agreement by Sellers

and County. The amount of the just compensation shown in Section 2 herein includes, but is not limited

to, full payment for such possession and use, including damages, if any, from said date.

12. COUNTERPARTS

This Agreement may be executed in one or more counterparts, each of which shall be an original and all

of which together shall constitute one and the same instrument.

13. REAL ESTATE BROKER

Sellers have not employed a broker or sales agent in connection with the sale of the Acquisition

Properties, and Sellers shall indemnify, defend and hold the County free and harmless from any action

or claim arising out of a claimed agreement by Sellers to pay any commission or other compensation to

any broker or sales agent in connection with this transaction.

14. <u>ITEMS TO BE DELIVERED AT CLOSE OF ESCROW</u>

A. Sellers shall execute and deliver to Escrow Holder the Grant Deed and Grants of Easements for

the Acquisition Properties prior to the Close of Escrow, for delivery to the County at Close of

Seller's Initials CPI

APN: 325-450-01 Project # 77114

Escrow #: 201-39442

Escrow.

B. County shall deliver to Escrow Holder prior to the Close of Escrow, for delivery or

disbursement at Close of Escrow, funds in an amount equal to those shown in Section 2,

together with County's Certificates of Acceptance to be attached to and recorded with the Grant

Deed, Grants of Public Utility, Slope and Drainage, and Temporary Construction Easements.

C. Escrow Holder shall:

(i) Record the Grant Deed, Grants of Public Utility, Slope and Drainage, and

Temporary Construction Easements for the Acquisition Properties described and

depicted in Exhibit B, C, D and E and the exhibits thereto, together with County's

Certificates of Acceptance.

(ii) Cause the policy of title insurance to be issued.

(iii) Deliver the just compensation to Sellers.

15. TIME IS OF THE ESSENCE

Time is of the essence to this Agreement. This Agreement may not be extended, modified, altered, or

changed except in writing signed by County and Sellers.

16. BEST EFFORTS

County and Sellers shall act in good faith and use their best efforts after the effective date hereof to

ensure that their respective obligations hereunder are fully and punctually performed. County and

Sellers shall perform any further acts and execute and deliver any other documents or instruments that

may be reasonably necessary to carry out the provisions of this Agreement.

Seller's Initials CP

APN: 325-450-01 Project # 77114

Escrow #: 201-39442

17. NOTICES

All communications and notices required or permitted by this Agreement shall be in writing and shall be deemed to have been given on the earlier of the date when actually delivered to Sellers or County by the other or three (3) days after being deposited in the United States mail, postage prepaid, and addressed as follows, unless and until either of such parties notifies the other in accordance with this paragraph of a change of address:

SELLERS: Kyle Ignaltis

Colleen Nicholls

7240 Green Valley Road Placerville, CA 95667

COUNTY: County of El Dorado

Board of Supervisors

Attention: Clerk of the Board

330 Fair Lane

Placerville, CA 95667

COPY TO: County of El Dorado

Department of Transportation

Attn: R/W Unit 2850 Fairlane Court Placerville, CA 95667

18. BINDING EFFECT

This Agreement shall be binding on and inure to the benefit of the parties to this Agreement, their heirs, personal representatives, successors, and assigns except as otherwise provided in this Agreement.

19. GOVERNING LAW

This Agreement and the legal relations between the parties shall be governed by and construed in accordance with the laws of the State of California.

APN: 325-450-01 Project # 77114

Escrow #: 201-39442

20. <u>HEADINGS</u>

The headings of the articles and sections of this Agreement are inserted for convenience only. They do

not constitute part of this Agreement and shall not be used in its construction.

21. WAIVER

The waiver by any party to this Agreement of a breach of any provision of this Agreement shall not be

deemed a continuing waiver or a waiver of any subsequent breach of that or any other provision of this

Agreement.

22. ATTORNEY'S FEES

In any action or proceeding at law or in equity brought to enforce any provision of this Agreement, the

prevailing party shall be entitled to all reasonable attorney's fees, costs, and expenses incurred in said

action or proceeding.

23. LEASE WARRANTY PROVISION

Sellers warrant that there are no oral or written leases on all or any portion of the property exceeding a

period of one month.

24. CONSTRUCTION CONTRACT WORK

A. County or County's contractors or authorized agents shall, at the time of construction,

perform the following construction work on the Sellers's remaining property:

(i) County or County's contractor or authorized agent will remove any trees, shrubs

or landscape improvements in conflict with the proposed road improvements to

be constructed within the new right of way limits. Any trees that are 4 inches in

Seller's Initials CP

APN: 325-450-01

Project # 77114 Escrow #: 201-39442

diameter or greater will be removed and placed within the new property line for

Sellers to use as firewood.

(ii) County or County's contractor or authorized agent will remove existing fence

and replace with new fencing of a like-kind material at approximately five feet

past top of cut of slope, where applicable.

All work done under this Agreement shall conform to all applicable building, fire and sanitary laws,

ordinances, and regulations relating to such work, and shall be done in a good and workmanlike manner.

All fencing, when removed and relocated, or reconstructed by County, shall be left in as good a

condition as found. Sellers understand and agree that after completion of the work, said fencing, will be

considered Sellers's sole property and Sellers will be responsible for their maintenance and repair.

25. PERMISSION TO ENTER FOR CONSTRUCTION PURPOSES

Permission is hereby granted to County, the County's contractor or its authorized agent to enter Sellers's

Property, (Assessor's Parcel Number 325-450-01) where necessary, to perform the work as described in

Section 24 of this Agreement.

26. EFFECTIVE DATE

This Agreement shall be subject to the approval of the County's Board of Supervisors after due notice

and in accordance with the provisions of applicable law.

Seller's Initials CPN

APN: 325-450-01 Project # 77114

Escrow #: 201-39442

27. ENTIRE AGREEMENT

This Agreement constitutes the entire agreement between the parties pertaining to the subject matter hereof. No amendment, supplement, modification, waiver, or termination of this Agreement shall be binding unless executed in writing by the party to be bound thereby.

SELLERS: Kyle Ignaitis and Colleen Nicholls, Husband and Wife As Joint Tenants

Date: 2/25/13	By:	KYLE IGNAITIS
	Ву:	Colleen Nicholls Colleen Nicholls
COUNTY OF EL DORADO:		
Date:	By:	Ron Briggs, Chair Board of Supervisors
ATTEST:		
James S. Mitrisin		
Clerk of the Board of Supervisors		
By:		

EXHIBIT "A" LEGAL DESCRIPTION

THE LAND DESCRIBED HEREIN IS SITUATED IN THE STATE OF CALIFORNIA, COUNTY OF EL DORADO, UNINCORPORATED AREA, AND IS DESCRIBED AS FOLLOWS:

ALL THAT PORTION OF SECTION 14, TOWNSHIP 10 NORTH, RANGE 10 EAST, M.D.B.&M. DESCRIBED AS FOLLOWS:

COMMENCING AT AT THE MOST NORTHERLY AND EASTERLY CORNER OF THE PARCEL HEREIN DESCRIBED. A POINT IN THE CENTERLINE OF THE BRIDGE IN THE GREEN VALLEY ROAD SPANNING WEBER CREEK. FROM WHICH POINT THE NORTHEAST CORNER OF SAID SECTION 14, BEARS NORTH 38 DEG 53' EAST 3916.8 FEET; THENCE FROM SAID POINT OF COMMENCEMENT FOLLOWING THE THREAD OF WEBER CREEK SOUTH 54 DEG 27' EAST 229.10 FEET TO THE MOST EASTERLY CORNER OF THE PARCEL HEREIN CONVEYED: THENCE SOUTH 89 DEG 23' WEST 269.03 FEET TO A 1 INCH IRON PIPE SET IN THE GROUND: THENCE CONTINUING SOUTH 89 DEG 23' WEST 798.50 FEET TO A POINT IN THE UPPER BANK OF THE FARMERS FREE DITCH, FROM WHICH POINT A 1 INCH IRON PIPE MARKED "MC-1", BEARS SOUTH 89 DEG 23' WEST 9.28 FEET; THENCE NORTH 2 DEG 10' EAST 153.05 FEET TO A 1 INCH IRON BAR SET IN FENCE LINE: NORTH 1 DEG 01' WEST 31.77 FEET TO A RAILROAD SPIKE SET IN THE CENTERLINE OF GREEN VALLEY ROAD, AS RELOCATED AND THE NORTHWEST CORNER OF THE PARCEL HEREIN DESCRIBED; THENCE EASTERLY ALONG THE CENTERLINE OF SAID ROAD FROM POINT OF POINT AS FOLLOWS: SOUTH 82 DEG 08' 30" EAST 130.17 FEET; NORTH 85 DEG 52' EAST 60.42 FEET; NORTH 65 DEG 17' 30" EAST 166.62 FEET: NORTH 79 DEG 12' 30" EAST 50.0 FEET: SOUTH 85 DEG 49' EAST 50.0 FEET; SOUTH 61 DEG 17' EAST 337.19 FEET; SOUTH 76 DEG 53' EAST 50.0 FEET; NORTH 75 DEG 19' EAST 50.0 FEET; NORTH 41 DEG 46' EAST 50.0 FEET AND NORTH 31 DEG 13' EAST 25.25 FEET TO THE POINT OF COMMENCEMENT.

SAVING AND EXCEPTING THEREFROM ALL PORTION OF THE NORTH 1/2 OF SECTION 14, TOWNSHIP 10 NORTH, RANGE 10 EAST, M.D.B.&M. DESCRIBED AS FOLLOWS:

COMMENCING AT THE MOST NORTHERLY CORNER OF THE PARCEL HEREIN DESCRIBED, A POINT IN THE CENTERLINE OF THE BRIDGE IN THE GREEN VALLEY ROAD SPANNING WEBER CREEK, FROM WHICH POINT THE NORTHEAST CORNER OF SAID SECTION 14 BEARS NORTH 38 DEG 53' EAST 3915.8 FEET; THENCE FROM POINT OF COMMENCEMENT FOLLOWING THE THREAD OF WEBER CREEK, SOUTH 54 DEG 27' EAST 229.10 FEET TO THE MOST EASTERLY CORNER OF THE PARCEL HEREIN CONVEYED; THENCE SOUTH 89 DEG 23' WEST 243.34 FEET TO A POINT IN THE CENTERLINE OF THE OLD COUNTY ROAD NOW ABANDONED AND THE MOST WESTERLY CORNER OF THE PARCEL HEREIN DESCRIBED, FROM WHICH POINT A 1 INCH IRON PIPE BEARS SOUTH 89 DEG 23' WEST 25.69 FEET; THENCE NORTH 2 DEG 23' EAST 44.69 FEET TO A SQUARE HEADED BOLT SET IN THE CENTERLINE OF SAID OLD COUNTY ROAD; THENCE NORTH 31 DEG 13' EAST 106.67 FEET TO THE POINT OF COMMENCEMENT.

ALSO SAVING AND EXCEPTING THEREFROM ALL MINERALS AND ALL VEINS, LODES AND LEDGES BEARING GOLD OR OTHER VALUABLE MINERALS AND ALL ORES AND MINERAL DEPOSITS LYING BENEATH THE SURFACE OF THE HEREINABOVE DESCRIBED PROPERTY, AS RESERVED IN THE DEED FROM PLACERVILLE MINING COMPANY, RECORDED SEPTEMBER 10, 1947 IN BOOK 242 OFFICIAL RECORDS AT PAGE 430.

PRE. LEGAL

EXHIBIT "A" LEGAL DESCRIPTION continued

A.P.N. 325-450-01-100 (NEW)

LEGAL.

EXHIBIT "B" RECORDING REQUESTED BY AND WHEN RECORDED MAIL TO: County of El Dorado **Board of Supervisors** 360 Fair Lane Placerville, CA 95667 APN: 325-450-01 Mail Tax Statements to above. Above section for Recorder's use Exempt from Documentary Tax Transfer Per Revenue and Taxation Code 11922 **GRANT DEED** FOR VALUABLE CONSIDERATION, receipt of which is hereby acknowledged, KYLE IGNAITIS AND COLLEEN NICHOLLS, HUSBAND AND WIFE AS JOINT TENANTS, hereinafter referred to as "Grantor", grants to the COUNTY OF EL DORADO, a political subdivision of the State of California, in fee, all that certain real property situate in the unincorporated area of the County of El Dorado, State of California, Described in Exhibit 'A' and depicted in Exhibit 'B' attached hereto and made a part hereof, which description is by this reference incorporated herein. **IN WITNESS WHEREOF**, Grantor has herein subscribed its name on this day of _____, 2013.

(All signatures must be acknowledged by a Notary Public)

GRANTOR

KYLE IGNAITIS

COLLEEN NICHOLLS

Exhibit 'A'

All that certain real property situate in Section 14, Township 10 North, Range 10 East, M.D.M., El Dorado County, State of California, being a portion of that particular parcel described in that certain document number 2010-63976 official records said county and state more particularly described as follows:

Tract 1

Beginning at the southeast corner of said parcel; thence from said POINT OF BEGINNING along the southerly boundary of said parcel South 88° 48' 57" West 19.51 feet; thence leaving said southerly boundary North 08° 19' 40" West 8.68 feet to the beginning of a curve to the left having a radius of 34.00 feet; thence along said curve through a central angle of 55° 13' 23" an arc length of 32.77 feet, said curve being subtended by a chord which bears North 35° 56' 22" West 31.52 feet; thence North 63° 33' 03" West 64.61 feet to the beginning of a nontangent curve to the right having a radius of 66.00 feet; thence along said curve through a central angle of 41° 46' 06" an arc length of 48.11 feet, said curve being subtended by a chord which bears North 42° 40' 00" West 47.06 feet to the northerly boundary of said parcel, said point hereinafter referred to as Point 'A'; thence along said boundary South 61° 51' 03" East 47.30 feet; thence South 77° 27' 03" East 50.02 feet; thence North 74° 44' 57" East 9.94 feet; thence leaving said boundary South 63° 33' 03" East 5.32 feet to the beginning of a non-tangent curve to the right having a radius of 68.00 feet; thence along said curve through a central angle of 28° 19' 43" an arc length of 33.62 feet, said curve being subtended by a chord which bears South 49° 23' 12" East 33.28 feet to the easterly boundary of said parcel; thence along said boundary South 01° 32' 37" West 42.50 feet to the POINT OF BEGINNING, containing 3,614 square feet or 0.08 acres more or less. See Exhibit 'B' sheets 1 thru 3 attached hereto and made a part hereof.

Together with:

Tract 2

Beginning in the northerly boundary of said parcel from which the aforementioned **Point 'A'** bears South 61° 51' 03" East 44.14 feet; thence from said POINT OF BEGINNING, leaving said boundary along a non-tangent curve to the right having a radius of 317.00 feet; thence along said curve through a central angle of 16° 20' 04" an arc length of 90.37 feet, said curve being subtended by a chord which bears North 74° 21' 45" West 90.07 feet; thence North 66° 11' 43" West 134.53 feet to the beginning of a non-tangent curve to the left having a radius of 123.00 feet; thence along said curve through a central angle of 09° 09' 07" an arc length of 19.65 feet, said curve being subtended by a

chord which bears North 70° 46' 16" West 19.63 feet; thence North 14° 39' 10" East 32.21 feet to the northerly boundary of said parcel; thence along said boundary South 86° 23' 03" East 3.43 feet; thence South 61° 51' 03" East 245.86 feet to said POINT OF BEGINNING, containing 5,078 square feet or 0.12 acres more or less. See Exhibit 'B' sheets 1 thru 3 attached hereto and made a part hereof.

End of Description

The basis of bearing for this description is identical to that of Record of Survey book 31 page 86 official records said county and state and is grid north. All distances shown are grid distances. Divide distances by 0.999868 to obtain ground distances.

The purpose of this description is to describe that portion of said parcel for right of way acquisition purposes.

Loren A. Massaro

P.L.S. 8117

Associate Land Surveyor El Dorado County

Transportation Division

Dated: __01. 29.2013

Pm a. Me

No. 8117

Exp. 12-31-14

EXHIBIT 'B'

Situate in Section 14, Township 10 North, Range 10 East, M.D.M. El Dorado County State of California

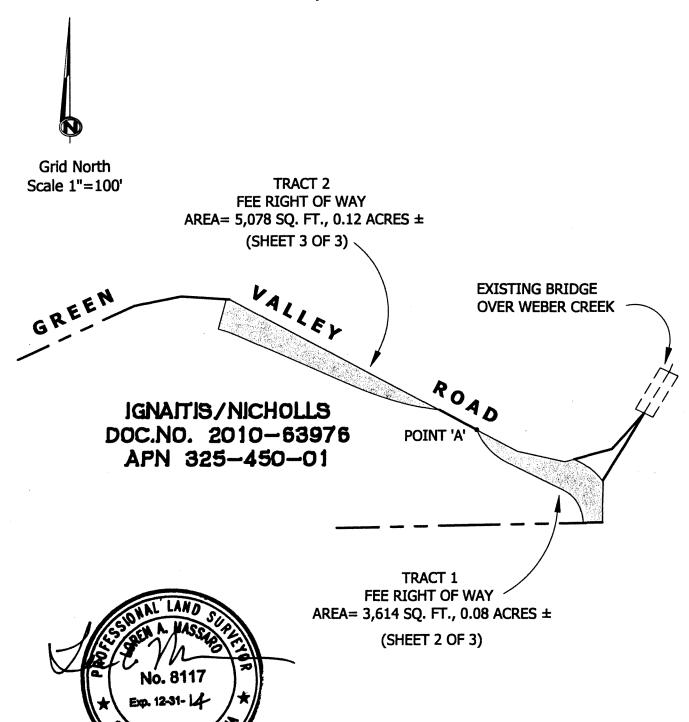
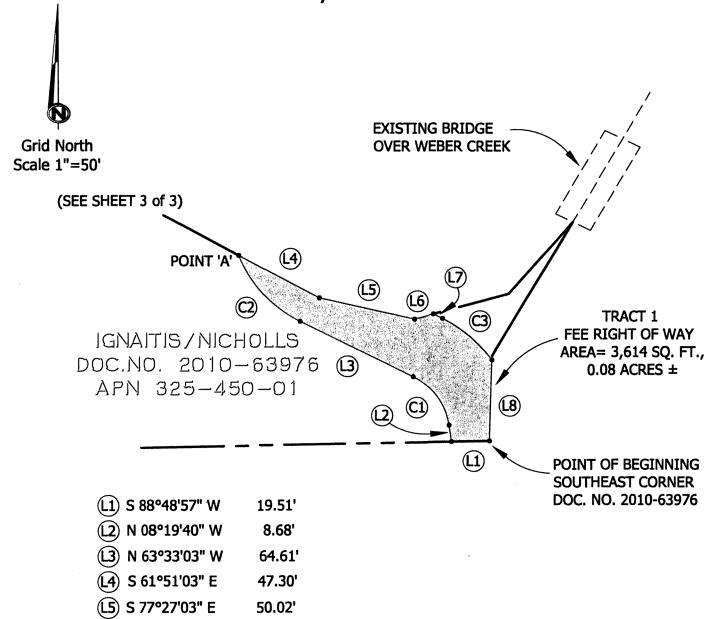


EXHIBIT 'B'

Situate in Section 14, Township 10 North, Range 10 East, M.D.M. El Dorado County State of California



©1 R = 34.00' Δ = 55°13'23" L = 32.77' CH = N 35°56'22" W 31.52' (Non-tangent)

9.94'

5.32'

42.50'

(L6) N 74°44'57" E

L7) S 63°33'03" E

(L8) S 01°32'37" W

- (2) $R = 66.00' \Delta = 41^{\circ}46'06'' L = 48.11'$ $CH = N 42^{\circ}40'00'' W 47.06' (Non-tangent)$
- (C3) R = 68.00' Δ = 28°19'43" L = 33.62' CH = S 49°23'12" E 33.28' (Non-tangent)

SHEET 2 OF 3

EXHIBIT 'B'

Situate in Section 14, Township 10 North, Range 10 East, M.D.M. El Dorado County State of California

Grid North Scale 1"=50' TRACT 2 S 61°51'03"E FEE RIGHT OF WAY AREA= 5,078 SQ. FT. ,0.12 ACRES \pm GREEN VALLEY ROAD ^{245,86}, POINT OF BEGINNING TRACT 2 **(C1)** IGNAITIS/NICHOLLS DOC.NO. 2010-63976 POINT 'A' APN 325-450-01

(SEE SHEET 2 of 3)

- (1) N 14°39'10" E 32.21'
- **(2)** S 86°23'03" E 3.43'
- C1 R = 317.00' Δ = 16°20'04" L = 90.37' CH = N 74°21'45" W 90.07' (Non-tangent)
- R = 123.00' Δ = 09°09'07" L = 19.65' CH = N 70°46'16" W 19.63' (Non-tangent)

SHEET 3 OF 3

"EXHIBIT C"

RECORDING REQUESTED BY AND WHEN RECORDED MAIL TO: El Dorado County Board of Supervisors 360 Fair Lane Placerville, CA 95667 APN 325-450-01

Above section	for Recorder's use	
ADDAC SCCHOL	IOI NECOLUCI S USC	

Mail Tax Statements to above: Exempt from Documentary Transfer Tax Per Revenue & Taxation Code 11922

GRANT OF PUBLIC UTILITY EASEMENT

FOR VALUABLE CONSIDERATION, receipt of which is hereby acknowledged, KYLE IGNAITIS AND COLLEEN NICHOLLS, HUSBAND AND WIFE AS JOINT TENANTS, hereinafter referred to as "Grantor", grants to the COUNTY OF EL DORADO, a political subdivision of the State of California, a public utility easement over, upon, under, and across a portion of all that certain real property situate in the unincorporated area of the County of El Dorado, State of California,

DESCRIBED IN EXHIBIT 'A1' AND DEPICTED IN EXHIBIT 'B1' ATTACHED HERETO AND MADE A PART HEREOF, WHICH DESCRIPTION IS BY THIS REFERENCE INCORPORATED HEREIN.

Said public utility easement shall include rights of way for water, sewer and gas, and for poles, guy wires, anchors, overhead and underground wires and conduits for electric, telephone and television cable services, with the right to trim and remove trees, tree limbs, and brush, together with any and all appurtenances appertaining thereto, over, under and across said parcel.

TO HAVE AND TO HOLD said lands and interests therein unto COUNTY OF EL DORADO and its successors forever, subject, however, to the covenant, conditions, restrictions and reservations herein contained as follows, which will remain in effect for the period during which the real property or structures are used for a purpose for which federal financial assistance is extended or for another purpose involving the provision of similar services or benefits and shall be binding on COUNTY OF EL DORADO, its successors and assigns.

COUNTY OF EL DORADO, does hereby covenant and agree as a covenant running with the land for itself, successors and assigns, that

- (a) no person shall on the grounds of race, color, sex, national origin, religion, age or disability, be excluded from participation in, be denied the benefits of, or be otherwise subjected to discrimination with regard to any facility located wholly or in part on, over, or under such lands hereby conveyed; and
- (b) COUNTY OF EL DORADO shall use the lands and interests in land so conveyed, in compliance with all requirements imposed by or pursuant to Title 49, Code

"EXHIBIT C"

of Federal Regulations, Department of Transportation, Subtitle A, Office of the Secretary, Part 21, Non-discrimination in federally-assisted programs of the Department of Transportation – Effectuation of Title VI of the Civil Rights Act of 1964, and as Regulations may be amended; and

(c) in the event of breach of any of the above-mentioned nondiscrimination conditions, and only after determination that it is necessary in order to effectuate the purposes of Title VI of the Civil Rights Act of 1964, the U.S. Department of Transportation shall have a right to re-enter said lands and facilities on said land, and the above-described land and facilities shall thereon revert to and vest in and become the absolute property of the U.S. Department of Transportation and its assigns as such interest existed upon COUNTY OF EL DORADO's acquisition.

IN WITNESS WHEREOF, G		subscribed their names on this
	•	
GRANTOR		
Date:	Ву:	KYLE IGNAITIS
Date:	Ву:	COLLEEN NICHOLS

Notary Acknowledgments Follow

Exhibit 'A1'

All that certain real property situate in Section 14, Township 10 North, Range 10 East, M.D.M., El Dorado County, State of California, being a portion of that particular parcel described in that certain document number 2010-63976 official records said county and state more particularly described as follows:

Beginning on the southerly boundary of said parcel from which the southeast corner thereof bears North 88° 48' 57" East 19.51 feet; thence from said POINT OF BEGINNING along said boundary South 88° 48' 57" West 28.11 feet; thence leaving said boundary North 46° 06' 17" West 55.33 feet; thence North 54° 33' 42" West 155.45 feet to the beginning of a non-tangent curve to the left having a radius of 317.00 feet; thence along said curve through a central angle of 08° 32' 22" an arc length of 47.25 feet, said curve being subtended by a chord which bears South 78° 15' 36" East 47.20 feet to the northerly boundary of said parcel; thence along said boundary South 61° 51' 03" East 8.10 feet; thence leaving said boundary South 54° 33' 42" East 44.12 feet to the beginning of a non-tangent curve to the left having a radius of 66.00 feet; thence along said curve through a central angle of 33° 28' 40" an arc length of 38.56 feet, said curve being subtended by a chord which bears South 46° 48' 43" East 38.02 feet; thence South 63° 33' 03" East 28.63 feet; thence South 46° 01' 52" East 72.21 feet to the POINT OF BEGINNING, containing 3,707 square feet or 0.08 acres more or less. See Exhibit 'B1' attached hereto and made a part hereof.

End of Description

The basis of bearing for this description is identical to that of Record of Survey book 31 page 86 official records said county and state and is grid north. All distances shown are grid distances. Divide distances by 0.999868 to obtain ground distances.

The purpose of this description is to describe that portion of said parcel for utility easement purposes.

Loren A. Massaro

P.L.S. 8117

Associate Land Surveyor

El Dorado County

Transportation Division

Dated: 01.29.2013



EXHIBIT 'B1'

Situate in Section 14, Township 10 North, Range 10 East, M.D.M. El Dorado County State of California

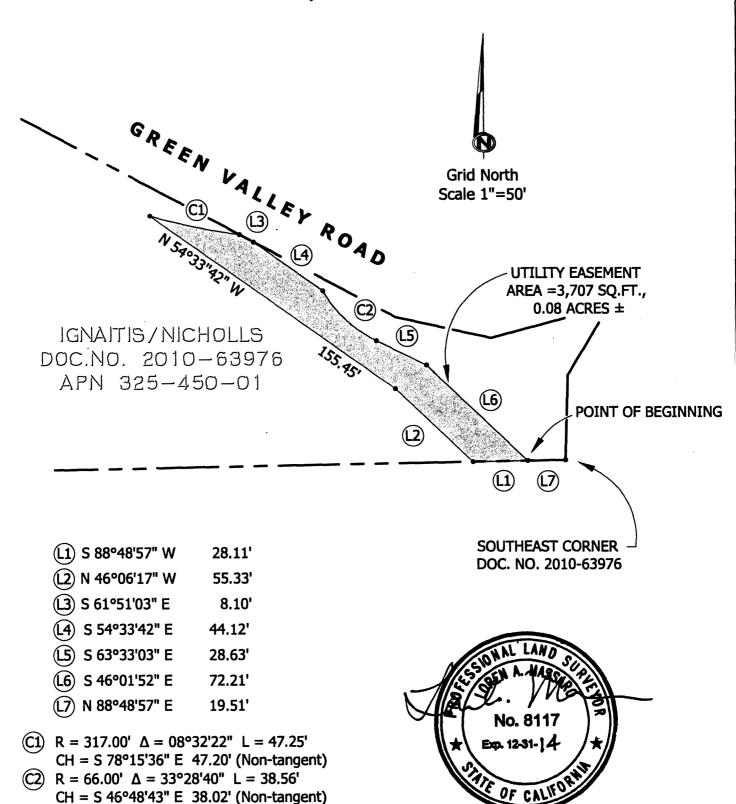


EXHIBIT "D

RECORDING REQUESTED BY AND WHEN RECORDED RETURN TO: El Dorado County Board of Supervisors 360 Fair Lane Placerville, CA 95667

APN 325-450-01

Above section for Recorder's use

Mail Tax Statements to above. Exempt from Documentary Transfer Tax Per Revenue and Taxation Code 11922

GRANT OF SLOPE AND DRAINAGE EASEMENT

FOR VALUABLE CONSIDERATION, receipt of which is hereby acknowledged, KYLE INGNAITIS AND COLLEEN NICHOLLS, HUSBAND AND WIFE AS JOINT TENANTS, hereinafter referred to as "Grantor", grants to the COUNTY OF EL DORADO, a political subdivision of the State of California, a slope and drainage easement for construction and maintenance of slope and drainage facilities together with any and all appurtenances appertaining thereto, to points five feet beyond top of cut slopes and toe of fill slopes, over, under, upon, and across a portion of all that certain real property situate in the unincorporated area of the County of El Dorado, State of California,

Described in Exhibits 'A2' and 'B2' attached hereto and made a part hereof, which description is by this reference incorporated herein.

IN WITNESS WHEREOF, Grantor has he	erein subscribed his name on this	day
of, 2013.		
GRANTOR:		
KYLE IGNAITIS		
COLLEEN NICHOLLS		

(All signatures must be acknowledged by a Notary Public)

Exhibit 'A2'

All that certain real property situate in Section 14, Township 10 North, Range 10 East, M.D.M., El Dorado County, State of California, being a portion of that particular parcel described in that certain document number 2010-63976 official records said county and state more particularly described as follows:

Tract 1

Beginning on the southerly boundary of said parcel from which the southeast corner thereof bears North 88° 48' 57" East 19.51 feet; thence from said POINT OF BEGINNING along said boundary South 88° 48' 57" West 7.05 feet; thence leaving said boundary North 08° 19' 40" West 7.81 feet to the beginning of a curve to the left having a radius of 27.00 feet; thence along said curve through a central angle of 55° 13' 23" an arc length of 26.03 feet, said curve being subtended by a chord which bears North 35° 56' 22" West 25.03 feet; thence North 63° 33' 03" West 10.52 feet; thence South 26° 26' 57" West 10.00 feet; thence North 63° 33' 03" West 54.09 feet to the beginning of a non-tangent curve to the right having a radius of 83.00 feet; thence along said curve through a central angle of 46° 29' 19" an arc length of 67.34 feet, said curve being subtended by a chord which bears North 40° 18' 23" West 65.51 feet; thence South 72° 56' 16" West 8.00 feet to the beginning of a non-tangent curve to the right having a radius of 91.00 feet; thence along said curve through a central angle of 09° 21' 05" an arc length of 14.85 feet, said curve being subtended by a chord which bears North 12° 23' 12" West 14.84 feet; thence North 69° 07' 09" West 34.29 feet to the beginning of a non-tangent curve to the left having a radius of 317.00 feet; thence along said curve through a central angle of 04° 01' 57" an arc length of 22.31 feet, said curve being subtended by a chord which bears South 80° 30' 49" East 22.31 feet to the northerly boundary of said parcel; thence along said boundary South 61° 51' 03" East 44.14 feet to the beginning of a non-tangent curve to the left having a radius of 66.00 feet; thence leaving said boundary along said curve through a central angle of 41° 46' 06" an arc length of 48.11 feet, said curve being subtended by a chord which bears South 42° 40' 00" East 47.06 feet; thence South 63° 33' 03" East 64.61 feet to the beginning of a curve to the right having a radius of 34.00 feet; thence along said curve through a central angle of 55° 13' 23" an arc length of 32.77 feet said curve being subtended by a chord which bears South 35° 56' 22" East 31.52 feet; thence South 08° 19' 40" East 8.68 feet to the POINT OF BEGINNING. containing 2,544 square feet or 0.06 acres more or less. See Exhibit 'B2' sheets 1 thru 3 attached hereto and made a part hereof.

Together with:

Tract 2

Beginning on the easterly boundary of said parcel from which the southeast corner thereof bears South 01° 32' 37" West 42.50 feet; thence from said POINT OF BEGINNING leaving said boundary along a non-tangent curve to the left having a radius of 68.00 feet through central angle of 28° 19' 43" an arc length of 33.62 feet, said curve being subtended by a chord which bears North 49° 23' 12" West 33.28 feet; thence North 63° 33' 03" West 5.32 feet to the northerly boundary of said parcel; thence along said boundary North 74° 44' 57" East 24.12 feet to the beginning of a non-tangent curve to the right having a radius of 85.00 feet; thence leaving said boundary along said curve through a central angle of 13° 57' 46" an arc length of 20.71 feet, said curve being subtended by a chord which bears South 47° 59' 07" East 20.66 feet to said easterly boundary; thence along said boundary South 30° 38' 57" West 16.75 feet; thence South 01° 32' 37" West 2.14 feet to the POINT OF BEGINNING; containing 494 square feet more or less. See Exhibit 'B2' sheets 1 thru 3 attached hereto and made a part hereof.

End of Description

The basis of bearing for this description is identical to that of Record of Survey book 31 page 86 official records said county and state and is grid north. All distances shown are grid distances. Divide distances by 0.999868 to obtain ground distances.

The purpose of this description is to describe those portions of said parcel for slope and drainage easement purposes.

Loren A. Massaro

P.L.S. 8117

Associate Land Surveyor

El Dorado County

Transportation Division

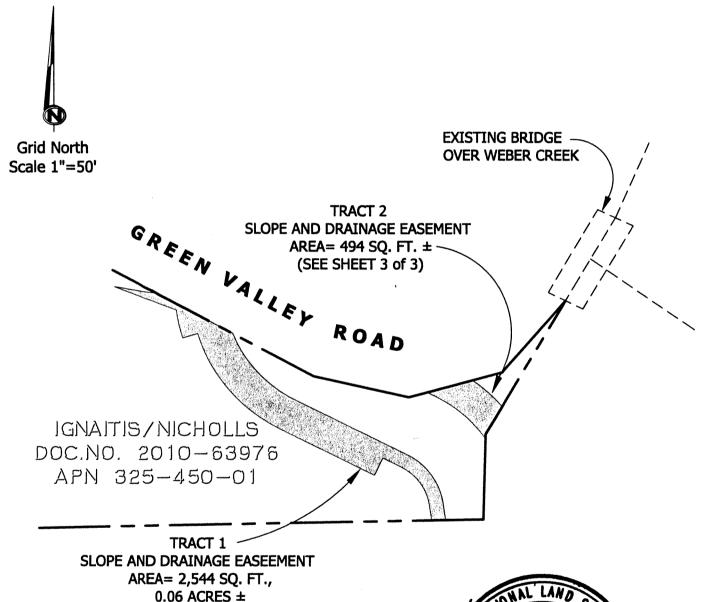
Dated:

01.29.2013



EXHIBIT 'B2'

Situate in Section 14, Township 10 North, Range 10 East, M.D.M. El Dorado County State of California



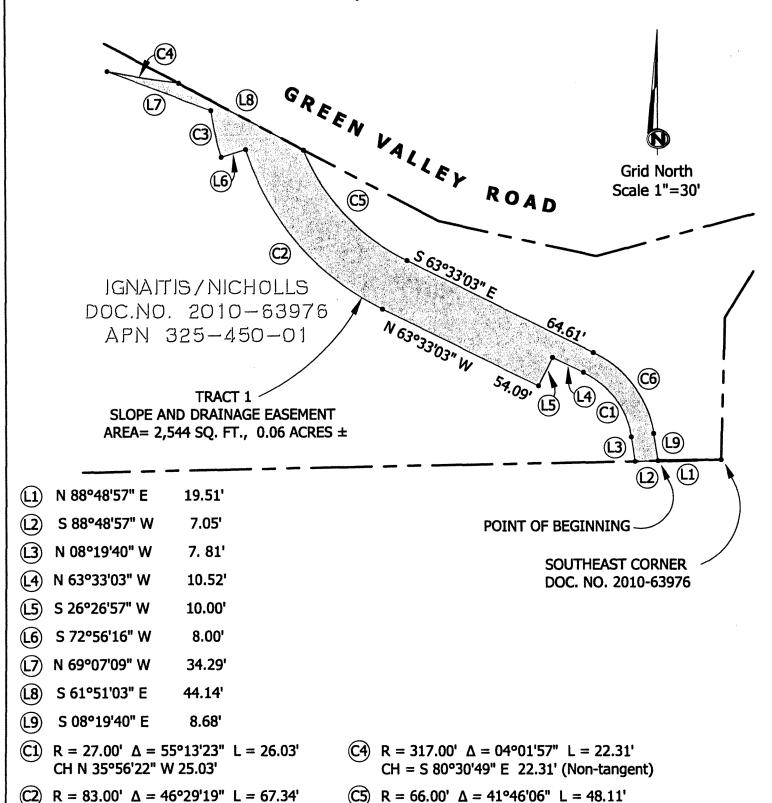
0.06 ACRES ± (SEE SHEET 2 of 3)



SHEET 1 OF 3

EXHIBIT 'B2'

Situate in Section 14, Township 10 North, Range 10 East, M.D.M. El Dorado County State of California



(C3) R = 91.00' Δ = 09°21'05" L = 14.85' (C6) R = 34.00' Δ = 55°13'23" L = 32.77' CH = N 12°23'12" W 14.84' (Non-tangent) CH = S 35°56'22" E 31.52'

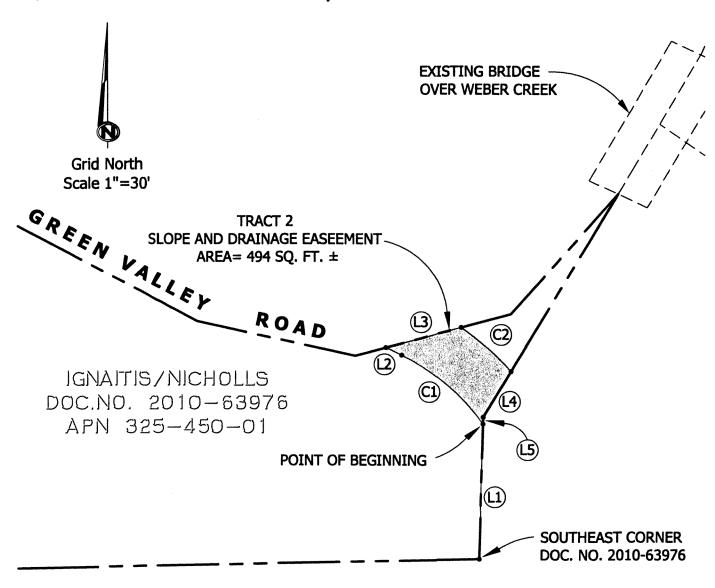
 $CH = N 40^{\circ}18'23'' W 65.51' (Non-tangent)$

SHEET 2 OF 3

 $CH = S 42^{\circ}40'00'' E 47.06' (Non-tangent)$

EXHIBIT 'B2'

Situate in Section 14, Township 10 North, Range 10 East, M.D.M. El Dorado County State of California



(L1)	S	019	32	37"	W	42.50'
-------------	---	-----	----	-----	---	--------

- (L2) N 63°33'03" W 5.32'
- (3) N 74°44'57" E 24.12'
- (L4) S 30°38'57" W 16.75'
- (L5) S 01°32'37" W 2.14'
- C1 R = 68.00' Δ =28°19'43" L =33.62' CH = N 49°23'12"W 33.28' (Non-tangent)
- C2) R = 85.00' Δ = 13°57'46" L = 20.71' CH = S 47°59'07" E 20.66' (Non-tangent)

SHEET 3 OF 3

EXHIBIT "E"

RECORDING REQUESTED BY AND WHEN RECORDED MAIL TO: County of El Dorado Department of Transportation Board of Supervisors 360 Fair Lane Placerville, CA 95667

APN: 325-450-01

Project: #77114 Green Valley Rd/Weber Crk.

SPACE ABOVE THIS LINE FOR RECORDERS USE ONLY

GRANT OF TEMPORARY CONSTRUCTION EASEMENT

KYLE IGNAITIS AND COLLEEN NICHOLLS, HUSBAND AND WIFE AS JOINT TENANTS, hereinafter referred to as "Grantor", grant to the COUNTY OF EL DORADO, a political subdivision of the State of California, hereinafter referred to as "Grantee", a temporary construction easement over, upon, and across a portion of that real property in the unincorporated area of the County of El Dorado, State of California, described as:

See Exhibits "A3" and "B3" attached hereto and by reference is made a part hereof.

This temporary construction easement is granted under the express conditions listed below:

- In consideration of \$55.00 (FIFTY-FIVE DOLLARS AND NO/100) and other good and valuable consideration, the receipt and sufficiency of which is hereby acknowledged, Grantor does hereby Grant to Grantee an easement for temporary construction over and across those identified portions of the Grantor parcel.
- 2. Grantor represents and warrants that they are the owner of the property described in Exhibit A3 and depicted on the map in Exhibit B3 attached hereto and made a part hereof, and that Grantor has the exclusive right to grant the temporary construction easement.
- 3. This temporary construction easement is necessary for the purpose of constructing the Green Valley Road and Weber Creek Project #77114 (Project). Specifically, this temporary construction easement shall allow Grantee or its agents, employees, and contractors the right of ingress and egress as may be reasonably necessary for construction purposes, inclusive of such repairs, replacements, and removals as may be from time to time required as well as for other purposes incidental to construction of the project, including any staging, stockpiling, and parking of construction vehicles or equipment. This temporary construction easement shall not be revoked and shall not expire until the recordation of the Notice of Completion of the Project. Included within this temporary construction easement is the right of ingress and egress

EXHIBIT "E"

of Grantee, its agents, employees, and contractors for warranty repairs and the correction of defects in the work within the first year following completion of construction. This right during the one-year warranty period survives the expiration of this easement.

- 4. Compensation under this temporary construction easement covers the construction period estimated to be 24 (Twenty-Four) months of construction, together with the one-year warranty period. In the event that construction of the Project is not completed within 24 (Twenty-Four) months of commencement of construction, Grantor shall be entitled to additional compensation as follows: For each month thereafter, the sum of \$2.29 (Two Dollars and Twenty-Nine Cents) monthly will be paid to the Grantor, until construction is completed.
- 5. Grantee agrees to indemnify and hold harmless Grantor from and against any liability arising out of the entry onto the property by Grantee or its agents, employees, and contractors during the term of this temporary construction easement. In the event of property damage, Grantee, at its sole option, may either repair the damage or pay the estimated costs for the repair.

,	2013.
	-
	-

(A Notary Public Must Acknowledge All Signatures)

Exhibit 'A3'

All that certain real property situate in Section 14, Township 10 North, Range 10 East, M.D.M., El Dorado County, State of California, being a portion of that particular parcel described in that certain document number 2010-63976 official records said county and state more particularly described as follows:

Beginning on the easterly boundary of said parcel from which the southeast corner thereof bears the following two (2) courses, 1) South 30° 38′ 57" West 16.75 feet, and 2) South 01° 32′ 37" West 44.64 feet; thence from said POINT OF BEGINNING leaving said boundary along a non-tangent curve to the left having an 85.00 feet radius through a central angle of 13° 57' 46" an arc length of 20.71 feet, said curve being subtended by a chord which bears North 47° 59' 07" West 20.66 feet to the northerly boundary of said parcel; thence along said boundary North 74° 44' 57" East 15.95 feet; thence North 41° 11' 57" East 50.02 feet to the northeast corner of said parcel; thence along the easterly boundary of said parcel South 30° 38' 56" West 64.70 feet to the POINT OF BEGINNING, containing 426 square feet more or less. See Exhibit 'B3' attached hereto and made a part hereof.

End of Description

The basis of bearing for this description is identical to that of Record of Survey book 31 page 86 official records said county and state and is grid north. All distances shown are grid distances. Divide distances by 0.999868 to obtain ground distances.

The purpose of this description is to describe that portion of said parcel for temporary construction easement purposes.

Loren A. Massaro

P.L.S. 8117

Associate Land Surveyor

El Dorado County

Transportation Division

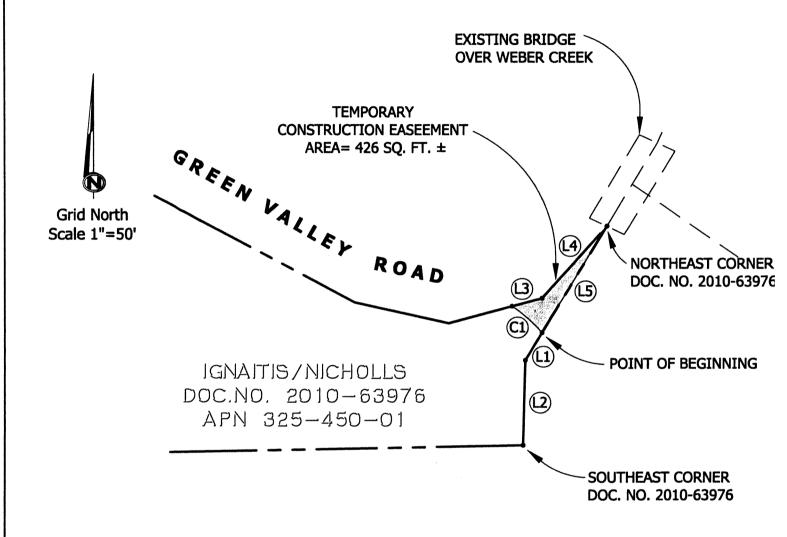
Dated: 01 · 29 · 2013

No. 8117

1 of 1

EXHIBIT 'B3'

Situate in Section 14, Township 10 North, Range 10 East, M.D.M. El Dorado County State of California



(L1) S 30°38'57" W	16.75'
--------------------	--------

(L2) S 01°32'37" W 44.64'

(L3) N 74°44'57" E 15.95'

(L4) N 41°11'57" E 50.02'

(L5) S 30°38'56" W 64.70'

C1) R = 85.00' Δ = 13°57'46" L = 20.71' CH = N 47°59'07" W 20.66' (Non-tangent)



RECORDING REQUESTED BY AND WHEN RECORDED MAIL TO:

County of El Dorado Board of Supervisors 360 Fair Lane Placerville, CA 95667

APN: 325-450-01

Mail Tax Statements to above. Exempt from Documentary Tax Transfer Per Revenue and Taxation Code 11922

Above section for Recorder's use

GRANT DEED

FOR VALUABLE CONSIDERATION, receipt of which is hereby acknowledged, KYLE IGNAITIS AND COLLEEN NICHOLLS, HUSBAND AND WIFE AS JOINT TENANTS, hereinafter referred to as "Grantor", grants to the COUNTY OF EL DORADO, a political subdivision of the State of California, in fee, all that certain real property situate in the unincorporated area of the County of El Dorado, State of California,

Described in Exhibit 'A' and depicted in Exhibit 'B' attached hereto and made a part hereof, which description is by this reference incorporated herein.

part hereof, which description is by this reference incorporated herein.	
IN WITNESS WHEREOF, Grantor has herein subscribed its name on this, 2013.	day of
GRANTOR	
KYLE IGNAITIS	
COLLEEN NICHOLLS	

(All signatures must be acknowledged by a Notary Public)

Exhibit 'A'

All that certain real property situate in Section 14, Township 10 North, Range 10 East, M.D.M., El Dorado County, State of California, being a portion of that particular parcel described in that certain document number 2010-63976 official records said county and state more particularly described as follows:

Tract 1

Beginning at the southeast corner of sald parcel; thence from said POINT OF BEGINNING along the southerly boundary of said parcel South 88° 48' 57" West 19.51 feet: thence leaving said southerly boundary North 08° 19' 40" West 8.68 feet to the beginning of a curve to the left having a radius of 34.00 feet; thence along said curve through a central angle of 55° 13' 23" an arc length of 32.77 feet, sald curve being subtended by a chord which bears North 35° 56' 22" West 31.52 feet; thence North 63° 33' 03" West 64.61 feet to the beginning of a nontangent curve to the right having a radius of 66.00 feet; thence along said curve through a central angle of 41° 46' 06" an arc length of 48.11 feet, said curve being subtended by a chord which bears North 42° 40' 00" West 47.06 feet to the northerly boundary of said parcel, said point hereinafter referred to as **Point** 'A': thence along said boundary South 61° 51' 03" East 47.30 feet; thence South 77° 27' 03" East 50.02 feet; thence North 74° 44' 57" East 9.94 feet; thence leaving said boundary South 63° 33' 03" East 5.32 feet to the beginning of a non-tangent curve to the right having a radius of 68.00 feet; thence along said curve through a central angle of 28° 19' 43" an arc length of 33.62 feet, said curve being subtended by a chord which bears South 49° 23' 12" East 33.28 feet to the easterly boundary of said parcel; thence along said boundary South 01° 32' 37" West 42.50 feet to the POINT OF BEGINNING, containing 3,614 square feet or 0.08 acres more or less. See Exhlbit 'B' sheets 1 thru 3 attached hereto and made a part hereof.

Together with:

Tract 2

Beginning in the northerly boundary of said parcel from which the aforementioned **Point 'A'** bears South 61° 51' 03" East 44.14 feet; thence from said POINT OF BEGINNING, leaving said boundary along a non-tangent curve to the right having a radius of 317.00 feet; thence along said curve through a central angle of 16° 20' 04" an arc length of 90.37 feet, said curve being subtended by a chord which bears North 74° 21' 45" West 90.07 feet; thence North 66° 11' 43" West 134.53 feet to the beginning of a non-tangent curve to the left having a radius of 123.00 feet; thence along said curve through a central angle of 09° 09' 07" an arc length of 19.65 feet, said curve being subtended by a

chord which bears North 70° 46' 16" West 19.63 feet; thence North 14° 39' 10" East 32.21 feet to the northerly boundary of said parcel; thence along said boundary South 86° 23' 03" East 3.43 feet; thence South 61° 51' 03" East 245.86 feet to said POINT OF BEGINNING, containing 5,078 square feet or 0.12 acres more or less. See Exhibit 'B' sheets 1 thru 3 attached hereto and made a part hereof.

End of Description

The basis of bearing for this description is identical to that of Record of Survey book 31 page 86 official records said county and state and is grid north. All distances shown are grid distances. Divide distances by 0.999868 to obtain ground distances.

The purpose of this description is to describe that portion of said parcel for right of way acquisition purposes.

Loren A. Massaro

P.L.S. 8117

Associate Land Surveyor

n a. Me

El Dorado County

Transportation Division

Dated: 1. 29.2013

2 of 2

EXHIBIT 'B'

Situate in Section 14, Township 10 North, Range 10 East, M.D.M. El Dorado County State of California

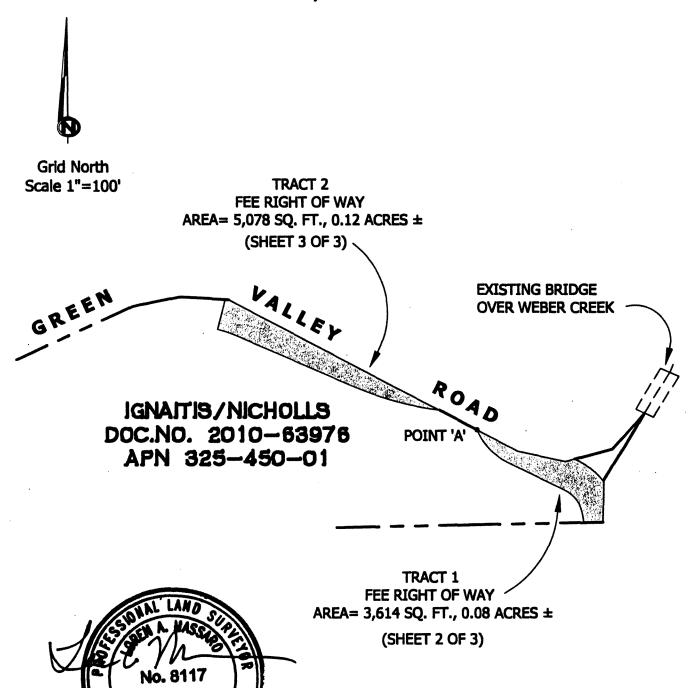
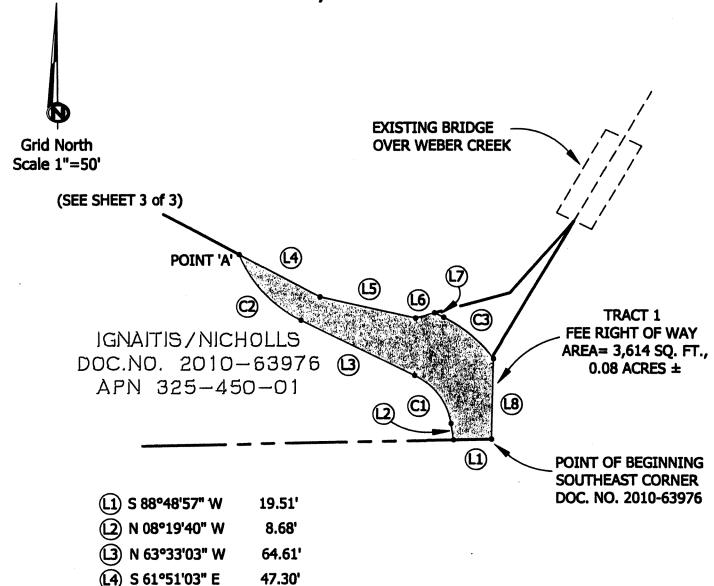


EXHIBIT 'B'

Situate in Section 14, Township 10 North, Range 10 East, M.D.M. El Dorado County State of California



©1 R = 34.00' Δ = 55°13'23" L = 32.77' CH = N 35°56'22" W 31.52' (Non-tangent)

50.02' 9.94'

5.32'

42.50'

(L5) S 77°27'03" E

L6) N 74°44'57" E

S 63°33'03" E

S 01°32'37" W

- R = 66.00' Δ = 41°46'06" L = 48.11' CH = N 42°40'00" W 47.06' (Non-tangent)
- C3 R = 68.00' Δ = 28°19'43" L = 33.62' CH = S 49°23'12" E 33.28' (Non-tangent)

EXHIBIT 'B'

Situate in Section 14, Township 10 North, Range 10 East, M.D.M. El Dorado County State of California

Grid North
Scale 1"=50'

TRACT 2

FEE RIGHT OF WAY

AREA = 5,078 SQ. FT. ,0.12 ACRES ±

GREEN

AREA = 5,078 SQ. FT. ,0.12 ACRES ±

GREEN

GREEN

FOUNT OF BEGINNING

TRACT 2

POINT OF BEGINNING

TRACT 2

APN 325-450-01

(SEE SHEET 2 of 3)

- (1) N 14°39'10" E 32.21'
- S 86°23'03" E 3.43'
- C1) R = 317.00' Δ = 16°20'04" L = 90.37' CH = N 74°21'45" W 90.07' (Non-tangent)
- R = 123.00' Δ = 09°09'07" L = 19.65' CH = N 70°46'16" W 19.63' (Non-tangent)

RECORDING REQUESTED BY AND
WHEN RECORDED, RETURN TO:

County of El Dorado
Board of Supervisors
360 Fair Lane
Placerville, CA 95667

CERTIFICATE OF ACCEPTANCE

· · · · · · · · · · · · · · · · · · ·		property conveyed by the Grant Deed dated NAITIS AND COLLEEN NICHOLLS,
HUSBAND AND WIFE AS JOIN County of El Dorado Board of Supe	T TE	NANTS, is hereby accepted by order of the s and the grantee consents to the recordation
thereof by its duly authorized officer.		
APN: 325-450-01		
Dated this day of	,	2013.
		COUNTY OF EL DORADO
	Ву:	
		Ron Briggs, Chair
ATTEST:		Board of Supervisors
James S. Mitrisin		
Clerk of the Board of Supervisors		
By:		
Deputy Clerk		

RECORDING REQUESTED BY AND WHEN RECORDED MAIL TO: El Dorado County
Board of Supervisors
360 Fair Lane
Placerville, CA 95667
APN 325-450-01

Above section for Recorder's use

Mail Tax Statements to above: Exempt from Documentary Transfer Tax Per Revenue & Taxation Code 11922

GRANT OF PUBLIC UTILITY EASEMENT

FOR VALUABLE CONSIDERATION, receipt of which is hereby acknowledged, KYLE IGNAITIS AND COLLEEN NICHOLLS, HUSBAND AND WIFE AS JOINT TENANTS, hereinafter referred to as "Grantor", grants to the COUNTY OF EL DORADO, a political subdivision of the State of California, a public utility easement over, upon, under, and across a portion of all that certain real property situate in the unincorporated area of the County of El Dorado, State of California,

DESCRIBED IN EXHIBIT 'A1' AND DEPICTED IN EXHIBIT 'B1' ATTACHED HERETO AND MADE A PART HEREOF, WHICH DESCRIPTION IS BY THIS REFERENCE INCORPORATED HEREIN.

Said public utility easement shall include rights of way for water, sewer and gas, and for poles, guy wires, anchors, overhead and underground wires and conduits for electric, telephone and television cable services, with the right to trim and remove trees, tree limbs, and brush, together with any and all appurtenances appertaining thereto, over, under and across said parcel.

TO HAVE AND TO HOLD said lands and interests therein unto COUNTY OF EL DORADO and its successors forever, subject, however, to the covenant, conditions, restrictions and reservations herein contained as follows, which will remain in effect for the period during which the real property or structures are used for a purpose for which federal financial assistance is extended or for another purpose involving the provision of similar services or benefits and shall be binding on COUNTY OF EL DORADO, its successors and assigns.

COUNTY OF EL DORADO, does hereby covenant and agree as a covenant running with the land for itself, successors and assigns, that

- (a) no person shall on the grounds of race, color, sex, national origin, religion, age or disability, be excluded from participation in, be denied the benefits of, or be otherwise subjected to discrimination with regard to any facility located wholly or in part on, over, or under such lands hereby conveyed; and
- (b) COUNTY OF EL DORADO shall use the lands and interests in land so conveyed, in compliance with all requirements imposed by or pursuant to Title 49, Code

of Federal Regulations, Department of Transportation, Subtitle A, Office of the Secretary, Part 21, Non-discrimination in federally-assisted programs of the Department of Transportation – Effectuation of Title VI of the Civil Rights Act of 1964, and as Regulations may be amended; and

(c) in the event of breach of any of the above-mentioned nondiscrimination conditions, and only after determination that it is necessary in order to effectuate the purposes of Title VI of the Civil Rights Act of 1964, the U.S. Department of Transportation shall have a right to re-enter said lands and facilities on said land, and the above-described land and facilities shall thereon revert to and vest in and become the absolute property of the U.S. Department of Transportation and its assigns as such interest existed upon COUNTY OF EL DORADO's acquisition.

IN WITNESS WHEREOF, Grarday of, 20	ntor has herein subscribed their names on this
GRANTOR	
Date:	By: KYLE IGNAITIS
Date:	By:COLLEEN NICHOLS

Notary Acknowledgments Follow

Exhibit 'A1'

All that certain real property situate in Section 14, Township 10 North, Range 10 East, M.D.M., El Dorado County, State of California, being a portion of that particular parcel described in that certain document number 2010-63976 official records said county and state more particularly described as follows:

Beginning on the southerly boundary of said parcel from which the southeast corner thereof bears North 88° 48' 57" East 19.51 feet; thence from said POINT OF BEGINNING along said boundary South 88° 48' 57" West 28.11 feet; thence leaving said boundary North 46° 06' 17" West 55.33 feet; thence North 54° 33' 42" West 155.45 feet to the beginning of a non-tangent curve to the left having a radius of 317.00 feet; thence along said curve through a central angle of 08° 32' 22" an arc length of 47.25 feet, said curve being subtended by a chord which bears South 78° 15' 36" East 47.20 feet to the northerly boundary of said parcel; thence along said boundary South 61° 51' 03" East 8.10 feet; thence leaving said boundary South 54° 33' 42" East 44.12 feet to the beginning of a non-tangent curve to the left having a radius of 66.00 feet; thence along said curve through a central angle of 33° 28' 40" an arc length of 38,56 feet, said curve being subtended by a chord which bears South 46° 48' 43" East 38.02 feet; thence South 63° 33' 03" East 28.63 feet; thence South 46° 01' 52" East 72.21 feet to the POINT OF BEGINNING, containing 3,707 square feet or 0.08 acres more or less. See Exhibit 'B1' attached hereto and made a part hereof.

End of Description

The basis of bearing for this description is identical to that of Record of Survey book 31 page 86 official records said county and state and is grid north. All distances shown are grid distances. Divide distances by 0.999868 to obtain ground distances.

The purpose of this description is to describe that portion of said parcel for utility easement purposes.

Loren A. Massaro

P.L.S. 8117

Associate Land Surveyor

El Dorado County

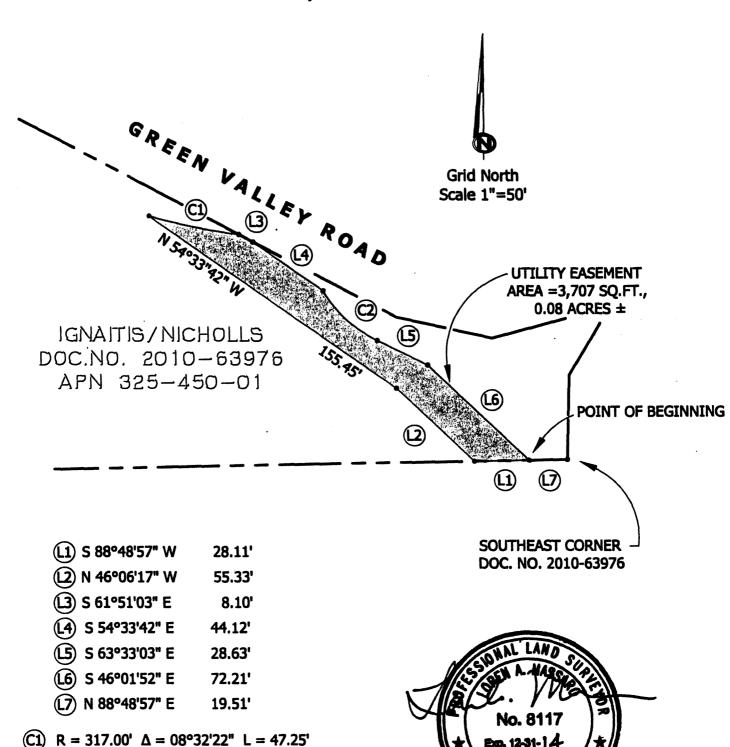
Transportation Division

Dated: 01.29.2013



EXHIBIT 'B1'

Situate in Section 14, Township 10 North, Range 10 East, M.D.M. El Dorado County State of California



CH = S 78°15'36" E 47.20' (Non-tangent)

 $CH = S 46^{\circ}48'43'' E 38.02' (Non-tangent)$

(C2) $R = 66.00' \Delta = 33^{\circ}28'40'' L = 38.56'$

RECORDING REQUESTED BY AND WHEN RECORDED, RETURN TO: County of El Dorado Board of Supervisors 360 Fair Lane Placerville, CA 95667

CERTIFICATE OF ACCEPTANCE

This is to certify that the interest in re					
Easement dated,201 NICHOLLS, HUSBAND AND WI order of the County of El Dorado Bo recordation thereof by its duly authori	FE A	AS JOINT Tof Supervisor	ENANTS, is	hereby	accepted by
APN: 325-450-01					
Dated this day of	;	2013			
		COUNTY	OF EL DO	RADO	
	Ву:	Ron Brigg Board of S			
ATTEST:		Doard of S	uper visors		
James S. Mitrisin					
Clerk of the Board of Supervisors					
By:					

RECORDING REQUESTED BY AND WHEN RECORDED RETURN TO: El Dorado County Board of Supervisors 360 Fair Lane Placerville, CA 95667

APN 325-450-01

Above section for Recorder's use

Mail Tax Statements to above. Exempt from Documentary Transfer Tax Per Revenue and Taxation Code 11922

GRANT OF SLOPE AND DRAINAGE EASEMENT

FOR VALUABLE CONSIDERATION, receipt of which is hereby acknowledged, KYLE INGNAITIS AND COLLEEN NICHOLLS, HUSBAND AND WIFE AS JOINT TENANTS, hereinafter referred to as "Grantor", grants to the COUNTY OF EL DORADO, a political subdivision of the State of California, a slope and drainage easement for construction and maintenance of slope and drainage facilities together with any and all appurtenances appertaining thereto, to points five feet beyond top of cut slopes and toe of fill slopes, over, under, upon, and across a portion of all that certain real property situate in the unincorporated area of the County of El Dorado, State of California,

Described in Exhibits 'A2' and 'B2' attached hereto and made a part hereof, which description is by this reference incorporated herein.

	OF , Grantor has herein subscribed his name on this, 2013.	day
GRANTOR:		
KYLE IGNAITIS		
COLLEEN NICHOLLS		

(All signatures must be acknowledged by a Notary Public)

Exhibit 'A2'

All that certain real property situate in Section 14, Township 10 North, Range 10 East, M.D.M., El Dorado County, State of California, being a portion of that particular parcel described in that certain document number 2010-63976 official records said county and state more particularly described as follows:

Tract 1

Beginning on the southerly boundary of said parcel from which the southeast corner thereof bears North 88° 48' 57" East 19.51 feet; thence from said POINT OF BEGINNING along said boundary South 88° 48' 57" West 7.05 feet; thence leaving said boundary North 08° 19' 40" West 7.81 feet to the beginning of a curve to the left having a radius of 27.00 feet; thence along said curve through a central angle of 55° 13' 23" an arc length of 26.03 feet, said curve being subtended by a chord which bears North 35° 56' 22" West 25.03 feet; thence North 63° 33' 03" West 10.52 feet; thence South 26° 26' 57" West 10.00 feet; thence North 63° 33' 03" West 54.09 feet to the beginning of a non-tangent curve to the right having a radius of 83.00 feet; thence along said curve through a central angle of 46° 29' 19" an arc length of 67.34 feet, said curve being subtended by a chord which bears North 40° 18' 23" West 65.51 feet; thence South 72° 56' 16" West 8.00 feet to the beginning of a non-tangent curve to the right having a radius of 91.00 feet; thence along said curve through a central angle of 09° 21' 05" an arc length of 14.85 feet, said curve being subtended by a chord which bears North 12° 23' 12" West 14.84 feet; thence North 69° 07' 09" West 34.29 feet to the beginning of a non-tangent curve to the left having a radius of 317.00 feet; thence along said curve through a central angle of 04° 01' 57" an arc length of 22.31 feet, said curve being subtended by a chord which bears South 80° 30' 49" East 22.31 feet to the northerly boundary of said parcel; thence along said boundary South 61° 51' 03" East 44.14 feet to the beginning of a non-tangent curve to the left having a radius of 66.00 feet; thence leaving said boundary along said curve through a central angle of 41° 46' 06" an arc length of 48.11 feet, said curve being subtended by a chord which bears South 42° 40' 00" East 47.06 feet; thence South 63° 33' 03" East 64.61 feet to the beginning of a curve to the right having a radius of 34.00 feet; thence along said curve through a central angle of 55° 13' 23" an arc length of 32.77 feet said curve being subtended by a chord which bears South 35° 56' 22" East 31.52 feet; thence South 08° 19' 40" East 8.68 feet to the POINT OF BEGINNING. containing 2,544 square feet or 0.06 acres more or less. See Exhibit 'B2' sheets 1 thru 3 attached hereto and made a part hereof.

Together with:

Tract 2

Beginning on the easterly boundary of said parcel from which the southeast corner thereof bears South 01° 32′ 37″ West 42.50 feet; thence from said POINT OF BEGINNING leaving said boundary along a non-tangent curve to the left having a radius of 68.00 feet through central angle of 28° 19′ 43″ an arc length of 33.62 feet, said curve being subtended by a chord which bears North 49° 23′ 12″ West 33.28 feet; thence North 63° 33′ 03″ West 5.32 feet to the northerly boundary of said parcel; thence along said boundary North 74° 44′ 57″ East 24.12 feet to the beginning of a non-tangent curve to the right having a radius of 85.00 feet; thence leaving said boundary along said curve through a central angle of 13° 57′ 46″ an arc length of 20.71 feet, said curve being subtended by a chord which bears South 47° 59′ 07″ East 20.66 feet to said easterly boundary; thence along said boundary South 30° 38′ 57″ West 16.75 feet; thence South 01° 32′ 37″ West 2.14 feet to the POINT OF BEGINNING; containing 494 square feet more or less. See Exhibit 'B2' sheets 1 thru 3 attached hereto and made a part hereof.

End of Description

The basis of bearing for this description is identical to that of Record of Survey book 31 page 86 official records said county and state and is grid north. All distances shown are grid distances. Divide distances by 0.999868 to obtain ground distances.

The purpose of this description is to describe those portions of said parcel for slope and drainage easement purposes.

Loren A. Massaro

P.L.S. 8117

Associate Land Surveyor

El Dorado County

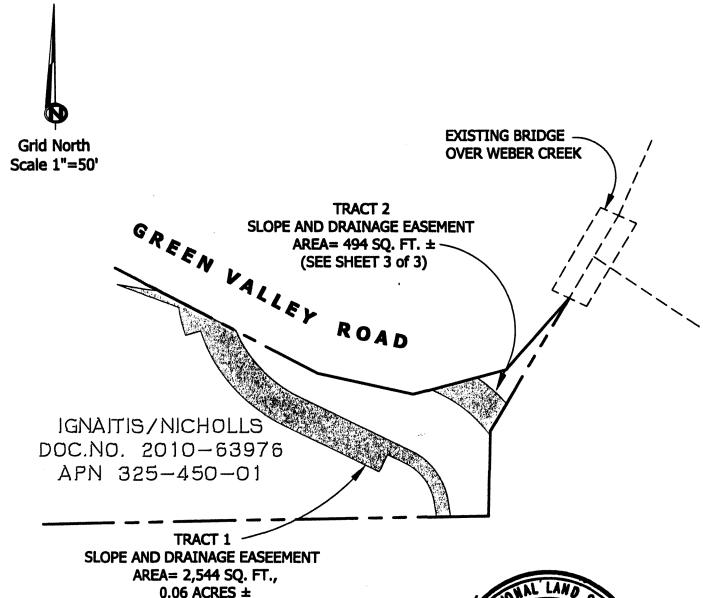
Transportation Division

01.29.2013



EXHIBIT 'B2'

Situate in Section 14, Township 10 North, Range 10 East, M.D.M. El Dorado County State of California



0.06 ACRES ± (SEE SHEET 2 of 3)



EXHIBIT 'B2'

Situate in Section 14, Township 10 North, Range 10 East, M.D.M. El Dorado County State of California

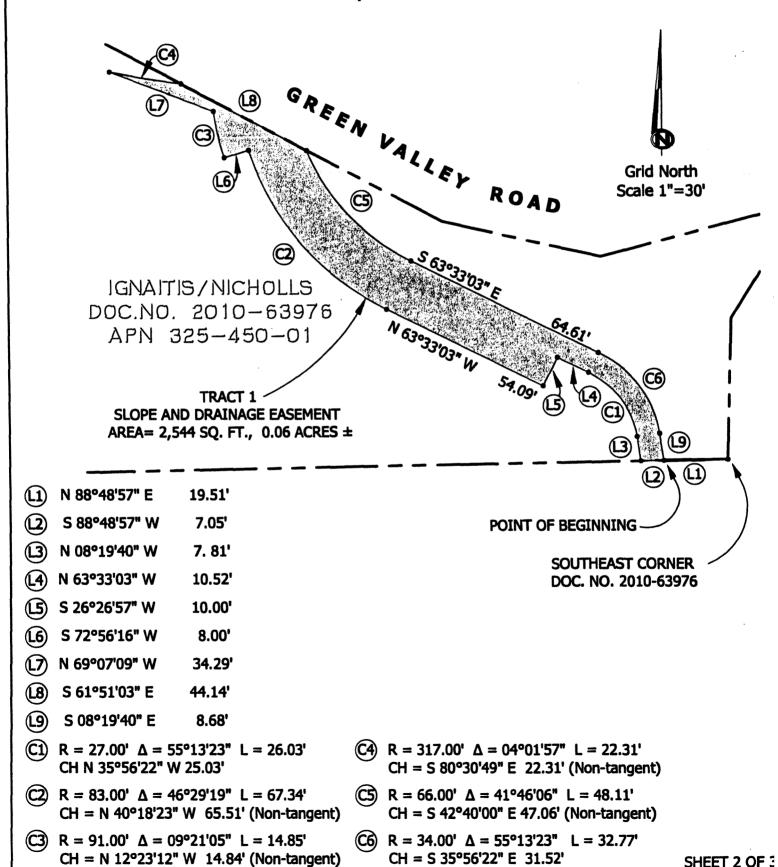
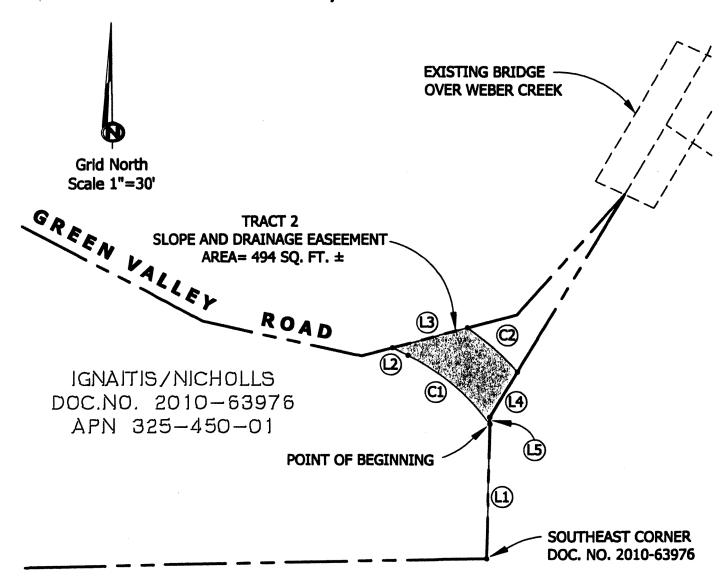


EXHIBIT 'B2'

Situate in Section 14, Township 10 North, Range 10 East, M.D.M. El Dorado County State of California



(1)	S 01	°32'37"	W	42.50'
------------	------	---------	---	--------

(2) N 63°33'03" W 5.32'

(L3) N 74°44'57" E 24.12'

(4) S 30°38'57" W 16.75'

(L5) S 01°32'37" W 2.14'

©1 R = 68.00' Δ =28°19'43" L =33.62' CH = N 49°23'12"W 33.28' (Non-tangent)

C2 R = 85.00' Δ = 13°57'46" L = 20.71' CH = S 47°59'07" E 20.66' (Non-tangent) WHEN RECORDED, RETURN TO:

County of El Dorado
Board of Supervisors
360 Fair Lane
Placerville, CA 95667

RECORDING REQUESTED BY AND

CERTIFICATE OF ACCEPTANCE

This is to certify that the interest in re-	eal propert	y convey	ed by the	Grant of Sl	ope and
Drainage Easement datedCOLLEEN NICHOLLS, HUSBAND	,201	3, from	KYLE	IGNAITIS	AND
accepted by order of the County of I			-	sors and the	grantee
consents to the recordation thereof by it	s duly auth	iorized of	ficer.		
APN: 325-450-01					
Dated this day of	, 2013.				
	COL	NTY OF	EL DOI	RADO	
В	y:				
	Ron	Briggs, C	hair		
	Boar	d of Supe	rvisors		
ATTEST:					
James S. Mitrisin					
Clerk of the Board of Supervisors					
By:					
Deputy Clerk					

RECORDING REQUESTED BY AND WHEN RECORDED MAIL TO:
County of El Dorado
Department of Transportation
Board of Supervisors
360 Fair Lane
Placerville, CA 95667

APN: 325-450-01

Project: #77114 Green Valley Rd /Weber Crk.

SPACE ABOVE THIS LINE FOR RECORDERS USE ONLY

GRANT OF TEMPORARY CONSTRUCTION EASEMENT

KYLE IGNAITIS AND COLLEEN NICHOLLS, HUSBAND AND WIFE AS JOINT TENANTS, hereinafter referred to as "Grantor", grant to the COUNTY OF EL DORADO, a political subdivision of the State of California, hereinafter referred to as "Grantee", a temporary construction easement over, upon, and across a portion of that real property in the unincorporated area of the County of El Dorado, State of California, described as:

See Exhibits "A3" and "B3" attached hereto and by reference is made a part hereof.

This temporary construction easement is granted under the express conditions listed below:

- In consideration of \$55.00 (FIFTY-FIVE DOLLARS AND NO/100) and other good and valuable consideration, the receipt and sufficiency of which is hereby acknowledged, Grantor does hereby Grant to Grantee an easement for temporary construction over and across those identified portions of the Grantor parcel.
- 2. Grantor represents and warrants that they are the owner of the property described in Exhibit A3 and depicted on the map in Exhibit B3 attached hereto and made a part hereof, and that Grantor has the exclusive right to grant the temporary construction easement.
- 3. This temporary construction easement is necessary for the purpose of constructing the Green Valley Road and Weber Creek Project #77114 (Project). Specifically, this temporary construction easement shall allow Grantee or its agents, employees, and contractors the right of ingress and egress as may be reasonably necessary for construction purposes, inclusive of such repairs, replacements, and removals as may be from time to time required as well as for other purposes incidental to construction of the project, including any staging, stockpiling, and parking of construction vehicles or equipment. This temporary construction easement shall not be revoked and shall not expire until the recordation of the Notice of Completion of the Project. Included within this temporary construction easement is the right of ingress and egress

of Grantee, its agents, employees, and contractors for warranty repairs and the correction of defects in the work within the first year following completion of construction. This right during the one-year warranty period survives the expiration of this easement.

- 4. Compensation under this temporary construction easement covers the construction period estimated to be 24 (Twenty-Four) months of construction, together with the one-year warranty period. In the event that construction of the Project is not completed within 24 (Twenty-Four) months of commencement of construction, Grantor shall be entitled to additional compensation as follows: For each month thereafter, the sum of \$2.29 (Two Dollars and Twenty-Nine Cents) monthly will be paid to the Grantor, until construction is completed.
- 5. Grantee agrees to indemnify and hold harmless Grantor from and against any liability arising out of the entry onto the property by Grantee or its agents, employees, and contractors during the term of this temporary construction easement. In the event of property damage, Grantee, at its sole option, may either repair the damage or pay the estimated costs for the repair.

Executed on:		2013
KYLE IGNAITIS	- Anna Anna Anna Anna Anna Anna Anna Ann	
COLLEEN NICHOLLS		-

(A Notary Public Must Acknowledge All Signatures)

Exhibit 'A3'

All that certain real property situate in Section 14, Township 10 North, Range 10 East, M.D.M., El Dorado County, State of California, being a portion of that particular parcel described in that certain document number 2010-63976 official records said county and state more particularly described as follows:

Beginning on the easterly boundary of said parcel from which the southeast corner thereof bears the following two (2) courses, 1) South 30° 38′ 57″ West 16.75 feet, and 2) South 01° 32′ 37″ West 44.64 feet; thence from said POINT OF BEGINNING leaving said boundary along a non-tangent curve to the left having an 85.00 feet radius through a central angle of 13° 57′ 46″ an arc length of 20.71 feet, said curve being subtended by a chord which bears North 47° 59′ 07″ West 20.66 feet to the northerly boundary of said parcel; thence along said boundary North 74° 44′ 57″ East 15.95 feet; thence North 41° 11′ 57″ East 50.02 feet to the northeast corner of said parcel; thence along the easterly boundary of said parcel South 30° 38′ 56″ West 64.70 feet to the POINT OF BEGINNING, containing 426 square feet more or less. See Exhibit 'B3' attached hereto and made a part hereof.

End of Description

The basis of bearing for this description is identical to that of Record of Survey book 31 page 86 official records said county and state and is grid north. All distances shown are grid distances. Divide distances by 0.999868 to obtain ground distances.

The purpose of this description is to describe that portion of said parcel for temporary construction easement purposes.

Loren A. Massaro

P.L.S. 8117

Associate Land Surveyor

El Dorado County

Transportation Division

Dated: __01 · 29 · 2013

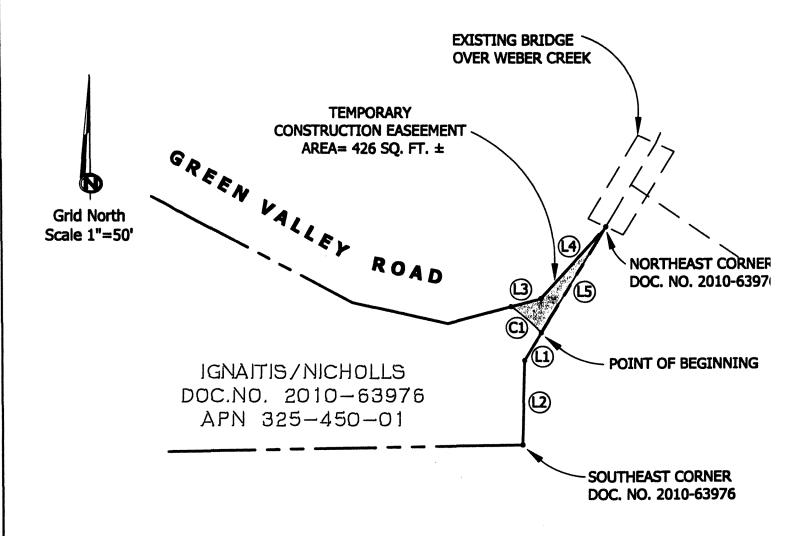
No. 8117

Exp. 12-31-14

A Control of CALIFORNIA

EXHIBIT 'B3'

Situate in Section 14, Township 10 North, Range 10 East, M.D.M. El Dorado County State of California



(1) S	30°38'57"	W	16.75'
-------	-----------	---	--------

(12) S 01°32'37" W 44.64'

(L3) N 74°44'57" E 15.95'

(L4) N 41°11'57" E 50.02'

(L5) S 30°38'56" W 64.70'

C1 R = 85.00' Δ = 13°57'46" L = 20.71' CH = N 47°59'07" W 20.66' (Non-tangent)



RECORDING REQUESTED BY AND WHEN RECORDED, RETURN TO:

County of El Dorado Board of Supervisors 360 Fair Lane Placerville, CA 95667

CERTIFICATE OF ACCEPTANCE

This is to certify that the interest in real property conveyed by the Temporary Construction Easement dated ,2013, from KYLE IGNAITIS AND COLLEEN NICHOLLS, HUSBAND AND WIFE AS JOINT TENANTS, is hereby accepted by order of the County of El Dorado Board of Supervisors and the grantee consents to the recordation thereof by its duly authorized officer. APN: 325-450-01 Dated this _____ day of ______, 2013. **COUNTY OF EL DORADO** By: Ron Briggs, Chair **Board of Supervisors** ATTEST: James S. Mitrisin Clerk of the Board of Supervisors Ву: __ Deputy Clerk