Project # 73320

Escrow #: 201-39433

ACQUISITION AGREEMENT FOR PUBLIC PURPOSES

This Agreement ("Agreement") is made by and between THE COUNTY OF EL DORADO, a political

subdivision of the State of California ("County"), and DAVID G. QUIGLEY AND SHERRY

QUIGLEY, HUSBAND AND WIFE, AS JOINT TENANTS, referred to herein as ("Sellers"), with

reference to the following facts:

RECITALS

A. Sellers own that certain real property located in the unincorporated area of the County of El

Dorado, California, a legal description of which is attached hereto as Exhibit A (the "Property").

B. Sellers desire to sell and County desires to acquire for public purposes, a portion of the Property,

in fee by Grant Deed as described and depicted in Exhibit B and the exhibits thereto, a Temporary

Construction Easement as described and depicted in Exhibit C and the exhibits thereto, all of

which are attached hereto and collectively referred to hereinafter as "the Acquisition Properties",

on the terms and conditions herein set forth.

NOW, THEREFORE, in consideration of the mutual covenants and conditions herein contained, the

parties hereto agree as follows:

AGREEMENT

1. ACQUISITION

Sellers hereby agree to sell to County, and County, upon approval by Board of Supervisors, hereby

agree to acquire from Sellers, the Acquisition Properties, as described and depicted in the attached

Exhibits B and C and the exhibits thereto.

Sellers' Initials _____

Project # 73320

Escrow #: 201-39433

2. JUST COMPENSATION

The just compensation for the Acquisition Properties is in the amount of \$15,853.00 for the fee title, and

\$672.00 for the Temporary Construction Easement, for a total amount of \$16,525.00 rounded to

\$16,600.00 (Sixteen-thousand Six-hundred Dollars, exactly) which represents the total amount of

compensation to Sellers.

3. ESCROW

The acquisition of the Acquisition Properties shall be consummated by means of Escrow No. 201-39433

which has been opened at Placer Title Company ("Escrow Holder"), 3860 El Dorado Hills Blvd. #502,

El Dorado Hills, CA 95762; Attention: Becky Slak. This Agreement shall, to the extent possible, act as

escrow instructions. The parties shall execute all further escrow instructions required by Escrow

Holder. All such further escrow instructions, however, shall be consistent with this Agreement, which

shall control. The "Close of Escrow" is defined to be the recordation of the Grant Deed and Easement

Deed from Sellers to County for the Acquisition Properties. Sellers and County agree to deposit in

escrow all instruments, documents, and writings identified or reasonably required to close escrow. The

escrow must be closed no later than August 30, 2013, unless the closing date is extended by mutual

agreement of the parties pursuant to the terms of this Agreement.

4. ESCROW AND OTHER FEES

County shall pay:

A. The Escrow Holder's fees; and

B. Recording fees, if applicable; and

C. The premium for the policy of title insurance; and

Sellers' Initials

Project # 73320

Escrow #: 201-39433

D. Documentary transfer tax, if any; and

E. All costs of executing and delivering the Grant Deed and Easement Deed.

5. TITLE

Sellers shall by Grant Deed and Easement Deed convey to the County, the Acquisition Properties free

and clear of title defects, liens, encumbrances, taxes, and deeds of trust. Title to the Acquisition

Properties shall vest in the County subject only to:

A. Covenants, conditions, restrictions and reservations of record, if any; and

B. Easements or rights of way over the land for public or quasi-public utility or public road

purposes, as contained in Placer Title Company Preliminary Report Order No. 201-39433, if

any; and

C. Exceptions numbered 1, 2 and 3 paid current, and subject to items 4, 5, 6, 7, 8, 9, 10, 11, 12,

13 and 14, as listed in said preliminary title report.

Sellers agree all other exceptions to title will be removed prior to Close of Escrow. County will obtain a

California Land Title Association standard policy of title insurance in the amount of the Purchase Price

showing title vested in the County, insuring that title to the Acquisition Properties is vested in County

free and clear of all title defects, liens, encumbrances, conditions, covenants, restrictions, and other

adverse interests of record or known to Sellers, subject only to those exceptions set forth hereinabove.

6. WARRANTIES

Sellers warrant that:

A. Sellers own the Property, free and clear of all liens, licenses, claims, encumbrances, easements,

and encroachments on the Property from adjacent properties, encroachments by improvements

Sellers' Initials _____

Project # 73320

Escrow #: 201-39433

on the Property onto adjacent properties, and rights of way of any nature, not disclosed by the

public record.

B. Sellers have no knowledge of any pending litigation involving the Property.

C. Sellers have no knowledge of any violations of, or notices concerning defects or noncompliance

with, any applicable code statute, regulation, or judicial order pertaining to the Property.

D. All warranties, covenants, and other obligations described in this contract section and elsewhere

in this Agreement shall survive delivery of the deed.

7. PRORATION OF TAXES

All real property taxes shall be prorated in accordance with Revenue and Taxation Code Section 4986

as of the Close of Escrow. Sellers authorize Escrow Holder to deduct and pay from the just

compensation any amount necessary to satisfy any delinquent taxes due, together with penalties and

interest thereon, which shall be cleared from the title to the Property prior to Close of Escrow. Escrow

Holder shall deduct and pay from the just compensation any pro-ration credits due to County for real

property taxes and assessments directly to the County of El Dorado Tax Collector's Office in lieu of

refunding such amounts to County through escrow.

8. ASSESSMENTS

It is agreed that Sellers shall be responsible for the payment of any assessments, bonds, charges, or liens

imposed upon the Property by any federal, state, or local government agency, including AT&T and

Pacific Gas & Electric Company. Sellers agree to indemnify and hold County harmless from any claim

arising there from. Sellers authorize Escrow Holder to deduct and pay from the just compensation any

amount necessary to satisfy any delinquent assessments, bonds, charges, or liens, together with penalties

Sellers' Initials____

Project # 73320

Escrow #: 201-39433

and interest thereon, which shall be cleared from the title to the Property prior to Close of Escrow.

9. NO ENVIRONMENTAL VIOLATIONS

Sellers represent that, to the best of Sellers' knowledge, Sellers know of no fact or circumstance which

would give rise to a claim or administrative proceeding that the Property is in violation of any federal,

state, or local law, ordinance, or regulation relating to the environmental conditions on, under, or about

the Property, including, but not limited to, soil and groundwater contamination.

10. POSSESSION

It is agreed and confirmed by the parties hereto that notwithstanding other provisions in this Agreement,

the right to possession and use of the Acquisition Properties by the County or County's contractors or

authorized agents, for the purpose of performing activities related to and incidental to the construction

of improvements incidental to Pleasant Valley Road (State Route 49)/Patterson Drive Intersection

Signalization Project #73320, inclusive of the right to remove and dispose of any existing

improvements, shall commence upon the last date of execution of this Agreement by Sellers and

County. The amount of the just compensation shown in Section 2 herein includes, but is not limited to,

full payment for such possession and use, including damages, if any, from said date.

11. COUNTERPARTS

This Agreement may be executed in one or more counterparts, each of which shall be an original and all

of which together shall constitute one and the same instrument.

12. REAL ESTATE BROKER

Sellers have not employed a broker or sales agent in connection with the sale of the Acquisition

Properties, and Sellers shall indemnify, defend and hold the County free and harmless from any action

Sellers' Initials_____

Project # 73320

Escrow #: 201-39433

or claim arising out of a claimed agreement by Sellers to pay any commission or other compensation to

any broker or sales agent in connection with this transaction.

13. ITEMS TO BE DELIVERED AT CLOSE OF ESCROW

A. Sellers shall execute and deliver to Escrow Holder the Grant Deed and Easement Deed for the

Acquisition Properties prior to the Close of Escrow, for delivery to the County at Close of

Escrow.

B. County shall deliver to Escrow Holder prior to the Close of Escrow, for delivery or

disbursement at Close of Escrow, funds in an amount equal to those shown in Section 2,

together with County's Certificates of Acceptance to be attached to and recorded with the Grant

and Easement Deed.

C. Escrow Holder shall:

(i) Record the Grant Deed and Easement Deed for the Acquisitions,

(ii) Properties described and depicted in Exhibit B and C and the exhibits thereto,

together with County's Certificates of Acceptance.

(iii) Cause the policy of title insurance to be issued.

(iv) Deliver the just compensation to Sellers.

14. TIME IS OF THE ESSENCE

Time is of the essence to this Agreement. This Agreement may not be extended, modified, altered, or

changed except in writing signed by County and Sellers.

15. BEST EFFORTS

County and Sellers shall act in good faith and use their best efforts after the effective date hereof to

6

Sellers' Initials____

Project # 73320

Escrow #: 201-39433

ensure that their respective obligations hereunder are fully and punctually performed. County and

Sellers shall perform any further acts and execute and deliver any other documents or instruments that

may be reasonably necessary to carry out the provisions of this Agreement.

16. NOTICES

All communications and notices required or permitted by this Agreement shall be in writing and shall be

deemed to have been given on the earlier of the date when actually delivered to Sellers or County by the

other or three (3) days after being deposited in the United States mail, postage prepaid, and addressed as

follows, unless and until either of such parties notifies the other in accordance with this paragraph of a

change of address:

SELLERS: David G. Quigley and Sherry Quigley

2614 Blue Cloud Road Helena, Montana 95601

COUNTY: County of El Dorado

Board of Supervisors

Attention: Clerk of the Board

330 Fair Lane

Placerville, CA 95667

COPY TO: County of El Dorado

Community Development Agency Transportation Division

Attn: R/W Unit 2850 Fairlane Court Placerville, CA 95667

17. BINDING EFFECT

This Agreement shall be binding on and inure to the benefit of the parties to this Agreement, their heirs,

personal representatives, successors, and assigns except as otherwise provided in this Agreement.

Sellers' Initials

Project # 73320

Escrow #: 201-39433

18. GOVERNING LAW

This Agreement and the legal relations between the parties shall be governed by and construed in

accordance with the laws of the State of California.

19. HEADINGS

The headings of the articles and sections of this Agreement are inserted for convenience only. They do

not constitute part of this Agreement and shall not be used in its construction.

20. WAIVER

The waiver by any party to this Agreement of a breach of any provision of this Agreement shall not be

deemed a continuing waiver or a waiver of any subsequent breach of that or any other provision of this

Agreement.

21. ATTORNEY'S FEES

In any action or proceeding at law or in equity brought to enforce any provision of this Agreement, the

prevailing party shall be entitled to all reasonable attorney's fees, costs, and expenses incurred in said

action or proceeding.

22. LEASE WARRANTY PROVISION

Sellers warrant that there are no oral or written leases on all or any portion of the property exceeding a

period of one month.

23. CONSTRUCTION CONTRACT WORK

County or County's contractors or authorized agents shall, at the time of construction, perform the

following construction work on the Sellers' remaining property:

A. County or County's contractor or authorized agent will remove existing fence,

Sellers' Initials _____

Project # 73320

Escrow #: 201-39433

and replace with new fencing of a like-kind material, where applicable.

B. County or County's contractor or authorized agent will remove any trees, tree

limbs, shrubs or landscape improvements in conflict with the proposed road

improvements to be constructed.

All work done under this Agreement shall conform to all applicable building, fire and sanitary laws,

ordinances, and regulations relating to such work, and shall be done in a good and workmanlike manner.

All fencing, when removed and relocated, or reconstructed by County, shall be left in as good a

condition as found. Sellers understand and agree that after completion of the work, said fencing, will be

considered Sellers' sole property and Sellers will be responsible for its maintenance and repair.

24. PERMISSION TO ENTER FOR CONSTRUCTION PURPOSES

Permission is hereby granted to County, the County's contractor or its authorized agent to enter

Sellers' Property, (Assessor's Parcel Number 329-280-15) where necessary, to perform the work as

described in Section 24 of this Agreement.

25. EFFECTIVE DATE

This Agreement shall be subject to the approval of the County's Board of Supervisors after due notice

and in accordance with the provisions of applicable law.

26. ENTIRE AGREEMENT

This Agreement constitutes the entire agreement between the parties pertaining to the subject matter

hereof. No amendment, supplement, modification, waiver, or termination of this Agreement shall be

9

binding unless executed in writing by the party to be bound thereby.

Sellers' Initials____

Sellers: Quigley APN: 329-280-15 Project # 73320 Escrow #: 201-39433

SELLERS: DAVID G. QUIGLEY AND SHERRY QUIGLEY, HUSBAND AND WIFE, AS JOINT TENANTS

Date:	By:	David G. Quig	gley	
Date:	By:	Sherry Quigle	у	
COUNTY OF EL DORADO	0:			
Date:		Ву:	Ron Briggs, Chair Board of Supervisors	
ATTEST:				
James S. Mitrisin				
Clerk of the Board of Superv	risors			
By:				

EXHIBIT "A" LEGAL DESCRIPTION

THE LAND DESCRIBED HEREIN IS SITUATED IN THE STATE OF CALIFORNIA, COUNTY OF EL DORADO, UNINCORPORATED AREA, AND IS DESCRIBED AS FOLLOWS:

ALL THAT PORTION OF SECTION 25, TOWNSHIP 10 NORTH, RANGE 10 EAST, M.D.B.&M. DESCRIBED AS FOLLOWS:

PARCEL A, AS SHOWN ON THAT CERTAIN PARCEL MAP FILED IN THE OFFICE OF THE COUNTY RECORDER, COUNTY OF EL DORADO, STATE OF CALIFORNIA ON OCTOBER 4, 2002, IN MAP BOOK 48 OF PARCEL MAPS AT PAGE 34.

A.P.N. 329-280-15-100

EXHIBIT "B"

RECORDING REQUESTED BY AND WHEN RECORDED MAIL TO:
County of El Dorado
Department of Transportation
Board of Supervisors
330 Fair Lane

Placerville, CA 95667 **APN: 329-280-15**

SPACE ABOVE THIS LINE FOR RECORDERS USE ONLY

Mail Tax Statements to above. Exempt from Documentary Transfer Tax Per Revenue and Taxation Code 11922

GRANT DEED

FOR VALUABLE CONSIDERATION, receipt of which is hereby acknowledged, DAVID G. QUIGLEY AND SHERRY QUIGLEY, HUSBAND AND WIFE, AS JOINT TENANTS, hereinafter referred to as "Grantor", grant to the COUNTY OF EL DORADO, a political subdivision of the State of California, all that certain real property, in fee, situate in the unincorporated area of the County of El Dorado, State of California,

DESCRIBED IN EXHIBIT "A" AND AS DEPICTED IN EXHIBIT "B" ATTACHED HERETO AND MADE A PART HEREOF, WHICH DESCRIPTION IS BY THIS REFERENCE INCORPORATED HEREIN.

TO HAVE AND TO HOLD said lands and interests therein unto COUNTY OF EL DORADO and its successors forever, subject, however, to the covenant, conditions, restrictions and reservations herein contained as follows, which will remain in effect for the period during which the real property or structures are used for a purpose for which federal financial assistance is extended or for another purpose involving the provision of similar services or benefits and shall be binding on COUNTY OF EL DORADO, its successors and assigns.

COUNTY OF EL DORADO, does hereby covenant and agree as a covenant running with the land for itself, successors and assigns, that

- (a) no person shall on the grounds of race, color, sex, national origin, religion, age or disability, be excluded from participation in, be denied the benefits of, or be otherwise subjected to discrimination with regard to any facility located wholly or in part on, over, or under such lands hereby conveyed; and
- (b) COUNTY OF EL DORADO shall use the lands and interests in land so conveyed, in compliance with all requirements imposed by or pursuant to Title 49, Code of Federal Regulations, Department of Transportation, Subtitle A, Office of the Secretary, Part 21, Non-discrimination in federally-assisted programs of the Department of Transportation Effectuation of Title VI of the Civil Rights Act of 1964, and as Regulations may be amended; and
 - (c) in the event of breach of any of the above-mentioned nondiscrimination

EXHIBIT "B"

conditions, and only after determination that it is necessary in order to effectuate the purposes of Title VI of the Civil Rights Act of 1964, the U.S. Department of Transportation shall have a right to re-enter said lands and facilities on said land, and the above-described land and facilities shall thereon revert to and vest in and become the absolute property of the U.S. Department of Transportation and its assigns as such interest existed upon COUNTY OF EL DORADO's acquisition.

IN WITNESS day of		, Grantor has herein subscribed their names on this, 2013.
GRANTOR: I WIFE, AS JOI		QUIGLEY AND SHERRY QUIGLEY, HUSBAND AND TS
Date:	By:	David G. Quigley
Date:	By:	Sherry Quigley

Notary Acknowledgements To Follow

Exhibit 'A' (36186-1)

All that certain real property situate in the Southwest One-Quarter of Section 25, Township 10 North, Range 10 East, M.D.M., El Dorado County, State of California, being a portion of Parcel A of that particular Parcel Map filed in book 48 of Parcel Maps at page 34, official records said county and state more particularly described as follows:

Beginning at the most easterly corner of said Parcel A; thence from said POINT OF BEGINNING along the easterly line of said Parcel A along a curve to the left having a radius of 3999.44 feet through a central angle of 04° 00' 42" an arc length of 280.03 feet, said curve being subtended by a chord which bears South 40° 52' 58" West 279.97 feet to the southeast corner of said Parcel A; thence along the southerly line of said Parcel A North 86° 20' 36" West 84.30 feet; to the beginning of a non-tangent curve to the right having a radius of 3560.00 feet; thence leaving said line along said curve through a central angle of 01° 24' 37" an arc length of 87.63 feet, said curve being subtended by chord which bears North 39° 31' 15" East 87.63 feet; thence North 40° 13' 33" East 103.48 feet to the beginning of a curve to the right having a radius of 2959.98 feet; thence along said curve through a central angle of 02° 47' 09" an arc length of 143.91 feet, said curve being subtended by a chord which bears North 41° 37' 08" East 143.90 feet to the northerly line of said Parcel A; thence along said line South 45° 46' 22" East 68.66 feet to the POINT OF BEGINNING. See Exhibit 'B' attached hereto and made a part hereof.

Together with, underlying fee interest, if any, contiguous to the above-described property in and to the adjoining public way.

END OF DESCRIPTION

The basis of bearing for this description is CCS Zone 2 NAD83 grid north. All distances shown are grid distances. Divide distances by 0.999860 to obtain ground distances.

The purpose of this description is to describe that portion of said parcel for right of way acquisition purposes.

Loren A. Massaro

P.L.S. 8117

Associate Land Surveyor

El Dorado County, Department of Transportation

Dated: 11.09.2012

1 of 1

No. 8117

Exp. 12-31-1-2

EXHIBIT 'B'

Situate in the Southwest One-Quarter of Section 25, T. 10 N., R. 10 E., M.D.M. County of El Dorado, State of California

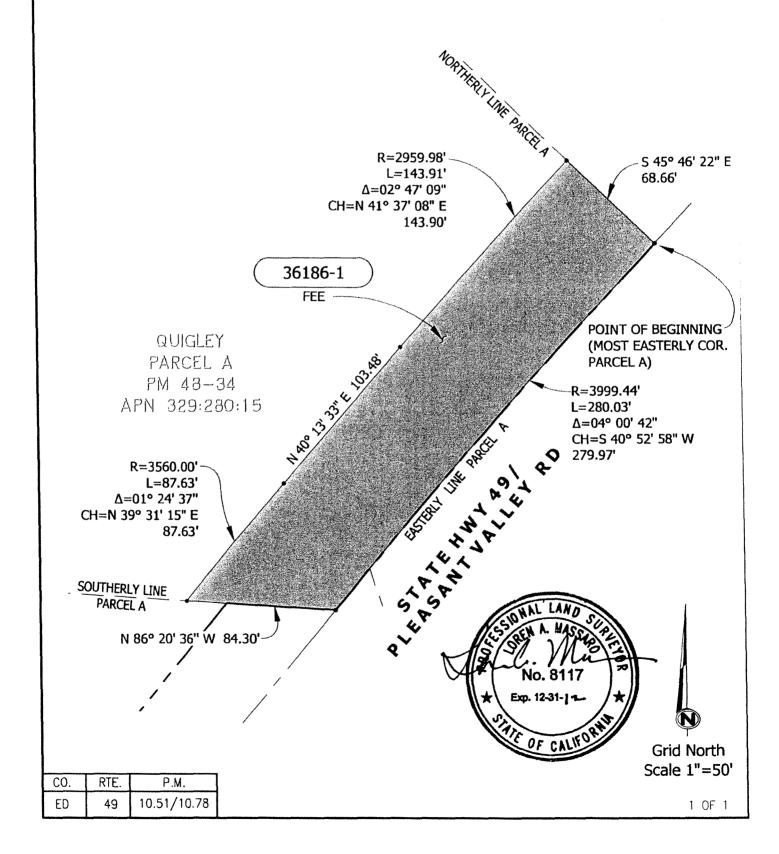


EXHIBIT "C"

RECORDING REQUESTED BY AND WHEN RECORDED MAIL TO: County of El Dorado Department of Transportation Board of Supervisors 330 Fair Lane Placerville, CA 95667

Placerville, CA 9566 APN: 329-280-15

Project: Pleasant Valley Road (State Route 49)/ Patterson Drive Intersection Signalization Project

SPACE ABOVE THIS LINE FOR RECORDERS USE ONLY

TEMPORARY CONSTRUCTION EASEMENT

DAVID G. QUIGLEY AND SHERRY QUIGLEY, HUSBAND AND WIFE, AS JOINT TENANTS, hereinafter referred to as "Grantor", grant to the COUNTY OF EL DORADO, a political subdivision of the State of California, hereinafter referred to as "Grantee", a temporary construction easement over, upon, and across a portion of that real property in the unincorporated area of the County of El Dorado, State of California, described as:

See Exhibits "A1" and "B1" attached hereto and by reference is made a part hereof.

This temporary construction easement is granted under the express conditions listed below:

- 1. In consideration of \$672.00 (SIX HUNDRED SEVENTY TWO DOLLARS EXACTLY) and other good and valuable consideration, the receipt and sufficiency of which is hereby acknowledged, Grantor does hereby Grant to Grantee an easement for temporary construction over and across those identified portions of the Grantor parcel.
- 2. Grantor represents and warrants that they are the owner of the property described in Exhibit A and depicted on the map in Exhibit B attached hereto and made a part hereof, and that Grantor has the exclusive right to grant the temporary construction easement.
- 3. This temporary construction easement is necessary for the purpose of constructing the Pleasant Valley Road (State Route 49)/Patterson Drive Intersection Signalization Project #73320 (Project). Specifically, this temporary construction easement shall allow Grantee or its agents, employees, and contractors the right of ingress and egress as may be reasonably necessary for construction purposes, inclusive of such repairs, replacements, and removals as may be from time to time required as well as for other purposes incidental to construction of the project, including any staging, stockpiling, and parking of construction vehicles or equipment. This temporary construction easement shall not be revoked and shall not expire until the recordation of the Notice of

EXHIBIT "C"

Completion of the Project. Included within this temporary construction easement is the right of ingress and egress of Grantee, its agents, employees, and contractors for warranty repairs and the correction of defects in the work within the first year following completion of construction. This right during the one-year warranty period survives the expiration of this easement.

- 4. Compensation under this temporary construction easement covers the construction period estimated to be 24 (Twenty-Four) months of construction, together with the one-year warranty period. In the event that construction of the Project is not completed within 24 (Twenty-Four) months of commencement of construction, Grantor shall be entitled to additional compensation as follows: For each month thereafter, the sum of \$28.00 (TWENTY-EIGHT dollars, exactly) monthly will be paid to the Grantor, until construction is completed.
- 5. Grantee agrees to indemnify and hold harmless Grantor from and against any liability arising out of the entry onto the property by Grantee or its agents, employees, and contractors during the term of this temporary construction easement. In the event of property damage, Grantee, at its sole option, may either repair the damage or pay the estimated costs for the repair.

GRANTOR: DAVID G. QUIGLEY AND SHERRY QUIGLEY, HUSBAND AND WIFE, AS JOINT TENANTS

	Executed on:		2013
By:		2.6	
, -	David G. Quigley		-
Ву:			_
-	Sherry Quigley		_

(A Notary Public Must Acknowledge All Signatures)

Exhibit 'A1' (36186-2)

All that certain real property situate in the Southwest One-Quarter of Section 25, Township 10 North, Range 10 East, M.D.M., El Dorado County, State of California, being a portion of Parcel A of that particular Parcel Map filed in book 48 of Parcel Maps at page 34, official records said county and state more particularly described as follows:

Beginning on the northerly line of said Parcel A from which the most easterly corner thereof bears South 45° 46' 22" East 68.66 feet; thence from said POINT OF BEGINNING along a curve to the left having a radius of 2959.98 feet through a central angle of 02° 47' 09" an arc length of 143.91 feet, said curve being subtended by a chord which bears South 41° 37' 08" West 143.90 feet; thence South 40° 13' 33" West 103.48 feet to the beginning of a curve to the left having a radius of 3560.00 feet; thence along said curve through a central angle of 01° 24' 37" an arc length of 87.63 feet, said curve being subtended by a chord which bears South 39° 31' 15" West 87.63 feet to the southerly line of said Parcel A; thence along said line North 86° 20' 36" West 12.22 feet; to the beginning of a non-tangent curve to the right having a radius of 3570.00 feet; thence leaving said southerly line along said curve through a central angle of 01° 31' 24" an arc length of 94.92 feet, said curve being subtended by a chord which bears North 39° 27' 51" East 94.91 feet; thence North 40° 13' 33" East 103.48 feet to the beginning of a curve to the right having a radius of 2970.13 feet; thence along said curve through a central angle of 02° 47' 23" an arc length of 144.61 feet, said curve being subtended by a chord which bears North 41° 37' 15" East 144.60 feet to the northerly line of said Parcel A; thence along said line South 45° 46' 22" East 10.00 feet to the POINT OF BEGINNING. See Exhibit 'B1' attached hereto and made a part hereof.

END OF DESCRIPTION

The basis of bearing for this description is CCS Zone 2 NAD83 grid north. All distances shown are grid distances. Divide distances by 0.999860 to obtain ground distances.

The purpose of this description is to describe that portion of said parcel as an easement for construction purposes.

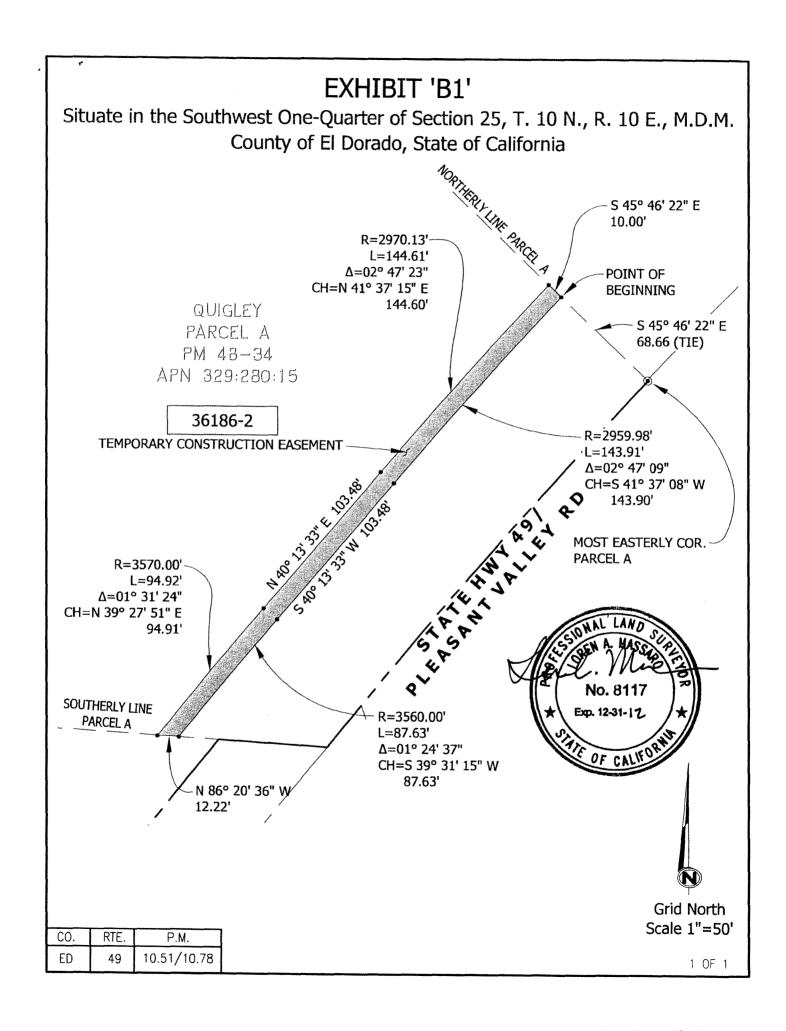
Loren A. Massaro

P.L.S. 8117

Associate Land Surveyor

El Dorado County, Department of Transportation

Dated: 11.09.2012



RECORDING REQUESTED BY AND WHEN RECORDED MAIL TO:
County of El Dorado
Department of Transportation
Board of Supervisors
330 Fair Lane
Placerville, CA 95667

APN: 329-280-15

SPACE ABOVE THIS LINE FOR RECORDERS USE ONLY

Mail Tax Statements to above. Exempt from Documentary Transfer Tax Per Revenue and Taxation Code 11922

GRANT DEED

FOR VALUABLE CONSIDERATION, receipt of which is hereby acknowledged, DAVID G. QUIGLEY AND SHERRY QUIGLEY, HUSBAND AND WIFE, AS JOINT TENANTS, hereinafter referred to as "Grantor", grant to the COUNTY OF EL DORADO, a political subdivision of the State of California, all that certain real property, in fee, situate in the unincorporated area of the County of El Dorado, State of California,

DESCRIBED IN EXHIBIT "A" AND AS DEPICTED IN EXHIBIT "B" ATTACHED HERETO AND MADE A PART HEREOF, WHICH DESCRIPTION IS BY THIS REFERENCE INCORPORATED HEREIN.

TO HAVE AND TO HOLD said lands and interests therein unto COUNTY OF EL DORADO and its successors forever, subject, however, to the covenant, conditions, restrictions and reservations herein contained as follows, which will remain in effect for the period during which the real property or structures are used for a purpose for which federal financial assistance is extended or for another purpose involving the provision of similar services or benefits and shall be binding on COUNTY OF EL DORADO, its successors and assigns.

COUNTY OF EL DORADO, does hereby covenant and agree as a covenant running with the land for itself, successors and assigns, that

- (a) no person shall on the grounds of race, color, sex, national origin, religion, age or disability, be excluded from participation in, be denied the benefits of, or be otherwise subjected to discrimination with regard to any facility located wholly or in part on, over, or under such lands hereby conveyed; and
- (b) COUNTY OF EL DORADO shall use the lands and interests in land so conveyed, in compliance with all requirements imposed by or pursuant to Title 49, Code of Federal Regulations, Department of Transportation, Subtitle A, Office of the Secretary, Part 21, Non-discrimination in federally-assisted programs of the Department of Transportation Effectuation of Title VI of the Civil Rights Act of 1964, and as Regulations may be amended; and
 - (c) in the event of breach of any of the above-mentioned nondiscrimination

conditions, and only after determination that it is necessary in order to effectuate the purposes of Title VI of the Civil Rights Act of 1964, the U.S. Department of Transportation shall have a right to re-enter said lands and facilities on said land, and the above-described land and facilities shall thereon revert to and vest in and become the absolute property of the U.S. Department of Transportation and its assigns as such interest existed upon COUNTY OF EL DORADO's acquisition.

day of		F, Grantor has herein subscribed their names on this, 2013.
GRANTOR: WIFE, AS JO		QUIGLEY AND SHERRY QUIGLEY, HUSBAND AND ITS
Date:	By:	David G. Quigley
Date:	By:	Sherry Quigley

Notary Acknowledgements To Follow

Exhibit 'A' (36186-1)

All that certain real property situate in the Southwest One-Quarter of Section 25, Township 10 North, Range 10 East, M.D.M., El Dorado County, State of California, being a portion of Parcel A of that particular Parcel Map filed in book 48 of Parcel Maps at page 34, official records said county and state more particularly described as follows:

Beginning at the most easterly corner of said Parcel A; thence from said POINT OF BEGINNING along the easterly line of said Parcel A along a curve to the left having a radius of 3999.44 feet through a central angle of 04° 00' 42" an arc length of 280.03 feet, said curve being subtended by a chord which bears South 40° 52' 58" West 279.97 feet to the southeast corner of said Parcel A; thence along the southerly line of said Parcel A North 86° 20' 36" West 84.30 feet; to the beginning of a non-tangent curve to the right having a radius of 3560.00 feet; thence leaving said line along said curve through a central angle of 01° 24' 37" an arc length of 87.63 feet, said curve being subtended by chord which bears North 39° 31' 15" East 87.63 feet; thence North 40° 13' 33" East 103.48 feet to the beginning of a curve to the right having a radius of 2959.98 feet; thence along said curve through a central angle of 02° 47' 09" an arc length of 143.91 feet, said curve being subtended by a chord which bears North 41° 37' 08" East 143.90 feet to the northerly line of said Parcel A; thence along said line South 45° 46' 22" East 68.66 feet to the POINT OF BEGINNING. See Exhibit 'B' attached hereto and made a part hereof.

Together with, underlying fee interest, if any, contiguous to the above-described property in and to the adjoining public way.

END OF DESCRIPTION

The basis of bearing for this description is CCS Zone 2 NAD83 grid north. All distances shown are grid distances. Divide distances by 0.999860 to obtain ground distances.

The purpose of this description is to describe that portion of said parcel for right of way acquisition purposes.

Loren A. Massaro

P.L.S. 8117

Associate Land Surveyor

El Dorado County, Department of Transportation

Dated: 11.09.2012

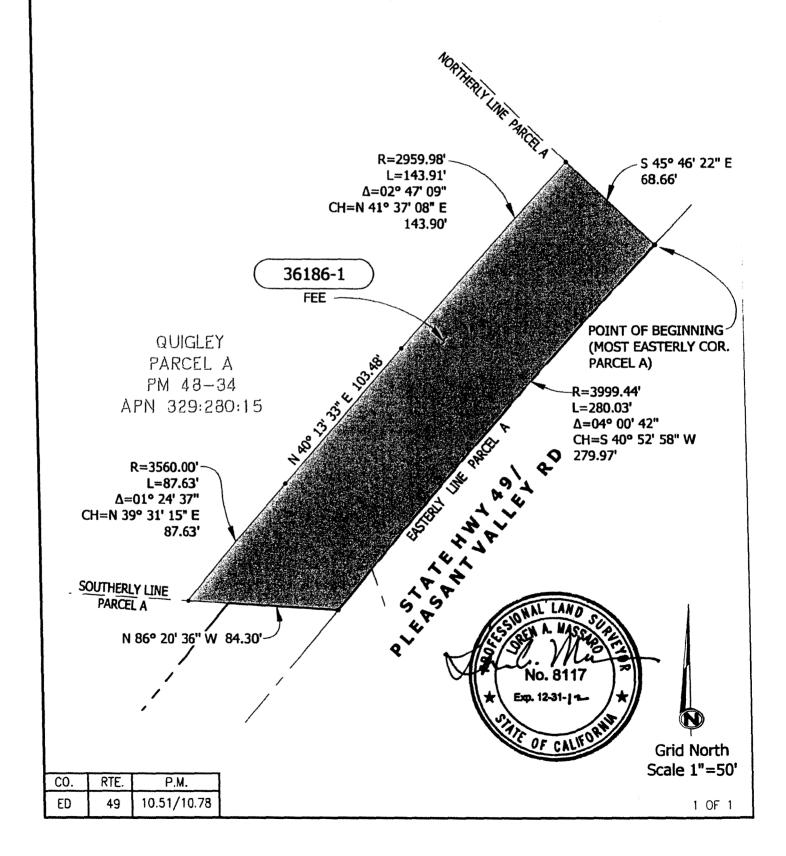
1 of 1

No. 8117

Exp. 12-31-17

EXHIBIT 'B'

Situate in the Southwest One-Quarter of Section 25, T. 10 N., R. 10 E., M.D.M. County of El Dorado, State of California



RECORDING REQUESTED BY AND WHEN RECORDED, RETURN TO:	
County of El Dorado Board of Supervisors 360 Fair Lane Placerville, CA 95667	
CERTIFICATE	OF ACCEPTANCE
HUSBAND AND WIFE, AS JOINT TH	property conveyed by the Grant Deed dated QUIGLEY AND SHERRY QUIGLEY. ENANTS, is hereby accepted by order of the res and the grantee consents to the recordation
APN: 329-280-15	
Dated this day of,	2013.
	COUNTY OF EL DORADO
By:	Ron Briggs, Chair Board of Supervisors
ATTEST:	
James S. Mitrisin	
Clerk of the Board of Supervisors	
By: Deputy Clerk	

RECORDING REQUESTED BY AND WHEN RECORDED MAIL TO:
County of El Dorado
Department of Transportation
Board of Supervisors
330 Fair Lane
Placerville, CA 95667

Placerville, CA 95667 APN: 329-280-15

Project: Pleasant Valley Road (State Route 49)/ Patterson Drive Intersection Signalization Project

SPACE ABOVE THIS LINE FOR RECORDERS USE ONLY

TEMPORARY CONSTRUCTION EASEMENT

DAVID G. QUIGLEY AND SHERRY QUIGLEY, HUSBAND AND WIFE, AS JOINT TENANTS, hereinafter referred to as "Grantor", grant to the COUNTY OF EL DORADO, a political subdivision of the State of California, hereinafter referred to as "Grantee", a temporary construction easement over, upon, and across a portion of that real property in the unincorporated area of the County of El Dorado, State of California, described as:

See Exhibits "A1" and "B1" attached hereto and by reference is made a part hereof.

This temporary construction easement is granted under the express conditions listed below:

- 1. In consideration of \$672.00 (SIX HUNDRED SEVENTY TWO DOLLARS EXACTLY) and other good and valuable consideration, the receipt and sufficiency of which is hereby acknowledged, Grantor does hereby Grant to Grantee an easement for temporary construction over and across those identified portions of the Grantor parcel.
- 2. Grantor represents and warrants that they are the owner of the property described in Exhibit A and depicted on the map in Exhibit B attached hereto and made a part hereof, and that Grantor has the exclusive right to grant the temporary construction easement.
- 3. This temporary construction easement is necessary for the purpose of constructing the Pleasant Valley Road (State Route 49)/Patterson Drive Intersection Signalization Project #73320 (Project). Specifically, this temporary construction easement shall allow Grantee or its agents, employees, and contractors the right of ingress and egress as may be reasonably necessary for construction purposes, inclusive of such repairs, replacements, and removals as may be from time to time required as well as for other purposes incidental to construction of the project, including any staging, stockpiling, and parking of construction vehicles or equipment. This temporary construction easement shall not be revoked and shall not expire until the recordation of the Notice of

Completion of the Project. Included within this temporary construction easement is the right of ingress and egress of Grantee, its agents, employees, and contractors for warranty repairs and the correction of defects in the work within the first year following completion of construction. This right during the one-year warranty period survives the expiration of this easement.

- 4. Compensation under this temporary construction easement covers the construction period estimated to be 24 (Twenty-Four) months of construction, together with the one-year warranty period. In the event that construction of the Project is not completed within 24 (Twenty-Four) months of commencement of construction, Grantor shall be entitled to additional compensation as follows: For each month thereafter, the sum of \$28.00 (TWENTY-EIGHT dollars, exactly) monthly will be paid to the Grantor, until construction is completed.
- 5. Grantee agrees to indemnify and hold harmless Grantor from and against any liability arising out of the entry onto the property by Grantee or its agents, employees, and contractors during the term of this temporary construction easement. In the event of property damage, Grantee, at its sole option, may either repair the damage or pay the estimated costs for the repair.

GRANTOR: DAVID G. QUIGLEY AND SHERRY QUIGLEY, HUSBAND AND WIFE, AS JOINT TENANTS

	Executed on:	 2013
Ву:	David G. Quigley	
Ву:	Sherry Quigley	 -

(A Notary Public Must Acknowledge All Signatures)

Exhibit 'A1' (36186-2)

All that certain real property situate in the Southwest One-Quarter of Section 25, Township 10 North, Range 10 East, M.D.M., El Dorado County, State of California, being a portion of Parcel A of that particular Parcel Map filed in book 48 of Parcel Maps at page 34, official records said county and state more particularly described as follows:

Beginning on the northerly line of said Parcel A from which the most easterly corner thereof bears South 45° 46' 22" East 68.66 feet; thence from said POINT OF BEGINNING along a curve to the left having a radius of 2959.98 feet through a central angle of 02° 47' 09" an arc length of 143.91 feet, said curve being subtended by a chord which bears South 41° 37' 08" West 143.90 feet; thence South 40° 13' 33" West 103.48 feet to the beginning of a curve to the left having a radius of 3560.00 feet; thence along said curve through a central angle of 01° 24' 37" an arc length of 87.63 feet, said curve being subtended by a chord which bears South 39° 31' 15" West 87.63 feet to the southerly line of said Parcel A: thence along said line North 86° 20' 36" West 12.22 feet; to the beginning of a non-tangent curve to the right having a radius of 3570.00 feet; thence leaving said southerly line along said curve through a central angle of 01° 31' 24" an arc length of 94.92 feet, said curve being subtended by a chord which bears North 39° 27' 51" East 94.91 feet; thence North 40° 13' 33" East 103.48 feet to the beginning of a curve to the right having a radius of 2970.13 feet; thence along said curve through a central angle of 02° 47' 23" an arc length of 144.61 feet, said curve being subtended by a chord which bears North 41° 37' 15" East 144.60 feet to the northerly line of said Parcel A; thence along said line South 45° 46' 22" East 10.00 feet to the POINT OF BEGINNING. See Exhibit 'B1' attached hereto and made a part hereof.

END OF DESCRIPTION

The basis of bearing for this description is CCS Zone 2 NAD83 grid north. All distances shown are grid distances. Divide distances by 0.999860 to obtain ground distances.

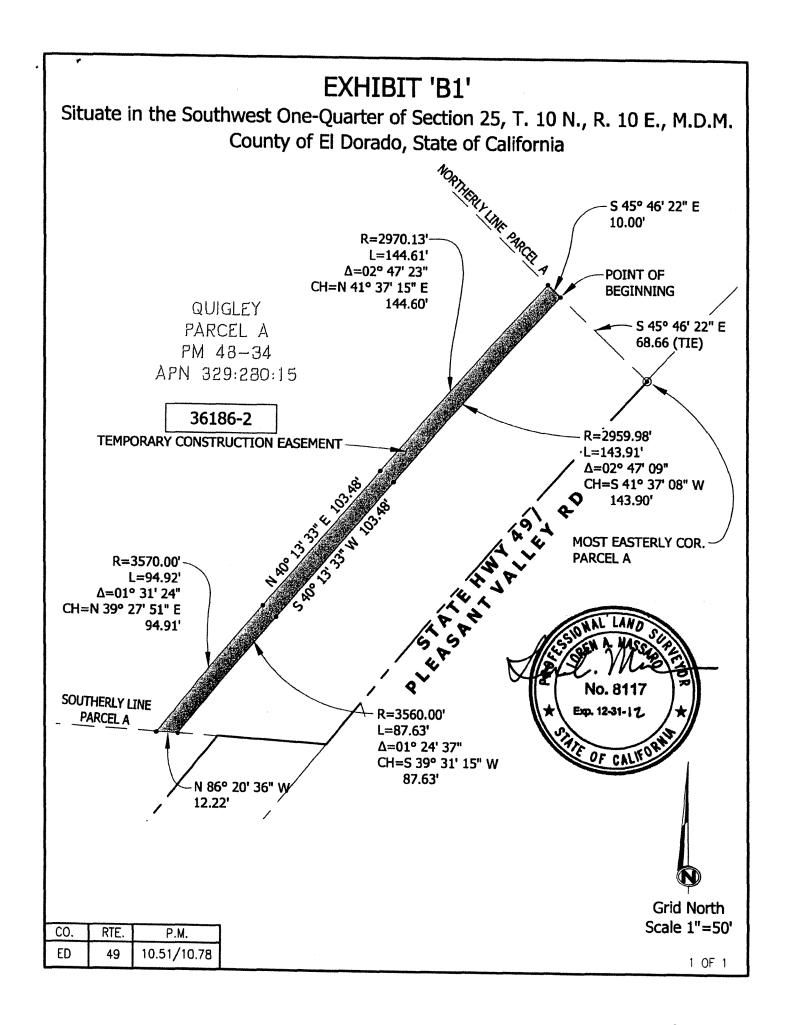
The purpose of this description is to describe that portion of said parcel as an easement for construction purposes.

Loren A. Massaro

P.L.S. 8117

Associate Land Surveyor

El Dorado County, Department of Transportation



RECORDING REQUESTED BY AND WHEN RECORDED, RETURN TO:	
County of El Dorado Board of Supervisors 360 Fair Lane Placerville, CA 95667	
CERTIFICATE (OF ACCEPTANCE
Construction Easement dated SHERRY QUIGLEY, HUSBAND AND	property conveyed by the Grant of Temporary, 2013, from DAVID G. QUIGLEY AND WIFE, AS JOINT TENANTS, is hereby borado Board of Supervisors and the grantee ly authorized officer.
APN: 329-280-15	
Dated this day of,	2013.
	COUNTY OF EL DORADO
By:	Ron Briggs, Chair Board of Supervisors
ATTEST:	
James S. Mitrisin	
Clerk of the Board of Supervisors	
By: Deputy Clerk	