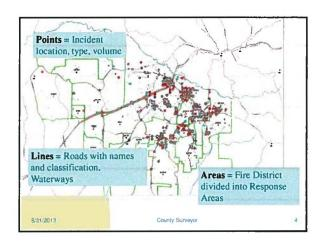
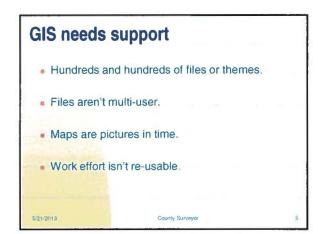



	-77		charc	

			14 7	_
		#1	-2-1	
		14.5		
The second secon			 enie aliano ex	

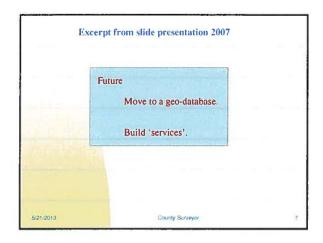


	1898	m1	VIZIO	O cou	
				1. 21th	
				To the	
			14		
AL .			-		
r'gan,	n Atlanta	de Plant	44.7	-	100





El Dorado County GIS - PRESENT

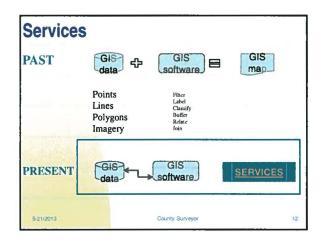



Geo-datak	pase PARCELS	
	 Parcels – everyone needs them, Planning, Assessor, Recorder all have different "views" of parcels. 	
	 Geo-database – update once pull out "view" 	
	 Supports history, can extract parcels by time period 	
	 Can be shared and updated at same time 	
5/21/2013	County Surveyor	8


Geo-database TRANSPORTATION Roads – everyone needs them, names, old and new, lanes 1, 2,3 4,5, 6, maybe 8. They get realigned, renamed, and re-addressed. Supports history, can extract roads by time period. Can be shared and updated at same time

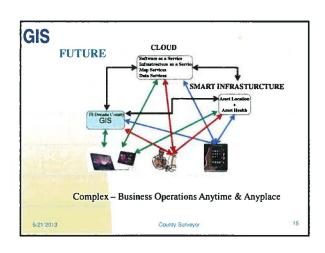
Geo-database JURISDICTIONS • EVERYONE IS IN ONE – City, CSA, ZOB, CSD, Fire, School, Utility, or Improvement districts. • We can extract a "view" by type of district and even service provided. • Supports history • Can be shared and updated at same time Geo-database




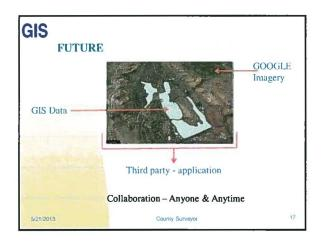


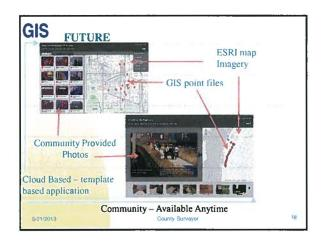














13-0586 A 8 of 8