# 2013 GENERAL PLAN ANNUAL PROGRESS REPORT





## **PURPOSE**

- An annual "check-up" on the status of implementing the General Plan
- This document assists County decision-makers with strategic planning to promote:
  - Orderly growth and development
  - Progress in meeting housing needs
  - Preservation and conservation of open-space land and natural resources
  - Efficient expenditure of public funds
  - Environmental Protection
- Compliance with Gov. Code §65400



### ANNUAL PROGRESS REPORT CONTENT

- 1. Purpose of Annual Progress Report
  - Strategic planning for the future
  - Compliance with Gov. Code §65400
- 2. Structure of General Plan
- 3. 2013 Major Planning Activities
- 4. General Plan Implementation
- 5. Land Inventory Monitoring (Policy 2.9.1.1)
- 6. 2014-2015 Annual Work Program

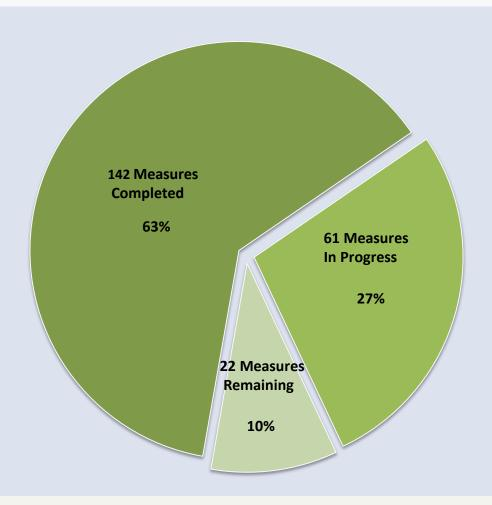


# 2013 MAJOR PLANNING ACTIVITIES

- General Plan Housing Element Update
- Targeted General Plan Amendment and Comprehensive Zoning Ordinance Update (TGPA-ZOU) including:
  - Sign Ordinance update
  - Update of Travel Demand Model
  - Airport Land Use Compatibility Plan
  - Biological Policies Update

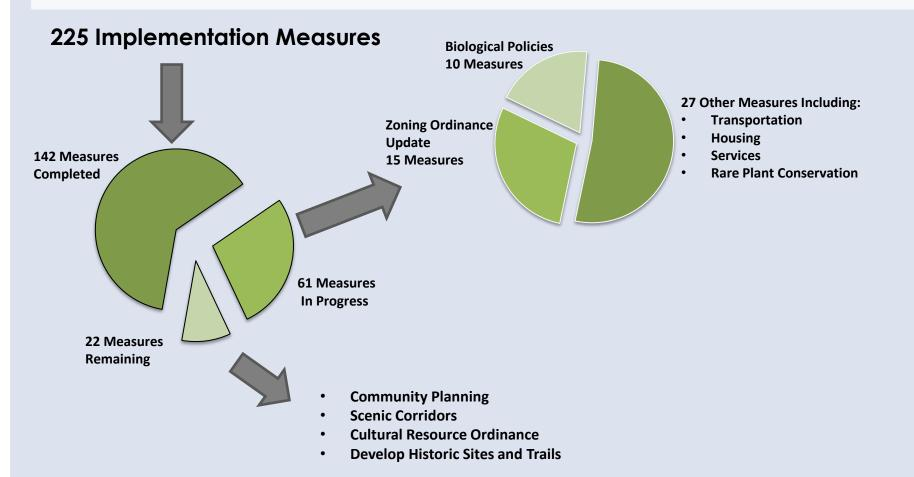


# STRATEGIC PLAN TO IMPLEMENT





# STRATEGIC PLAN TO IMPLEMENT





# STRATEGIC PLAN TO IMPLEMENT





Building On A Solid Foundation

14-0**8**29 C 7 of 16

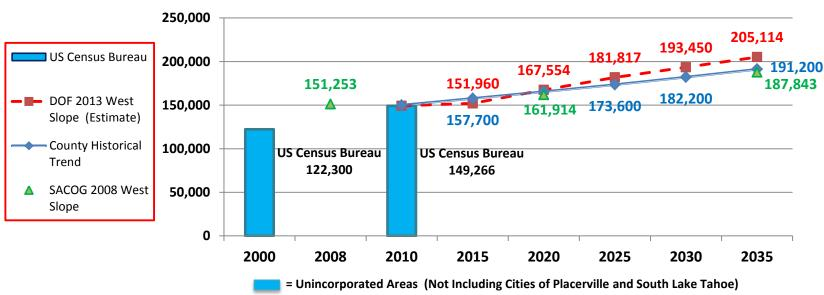
## MONITORING LAND INVENTORY

- Population
  - 2035 Projected Population est. 192,000
- Housing
  - 1999 Existing dwelling Units = 44,708
  - Total New Dwelling Units 1999-2013 = 15,060
  - Additional New Dwelling Units 2014-2035 = est. 17,500
- Commercial
  - Total New Non-Residential 1999-2013 = 7,253,184
     square feet
  - Estimated Jobs accommodated by new nonresidential development = est. 15,300

# **POPULATION**

#### El Dorado County Population Data and Forecasts Through 2035

(Excluding Tahoe Basin and City of Placerville)

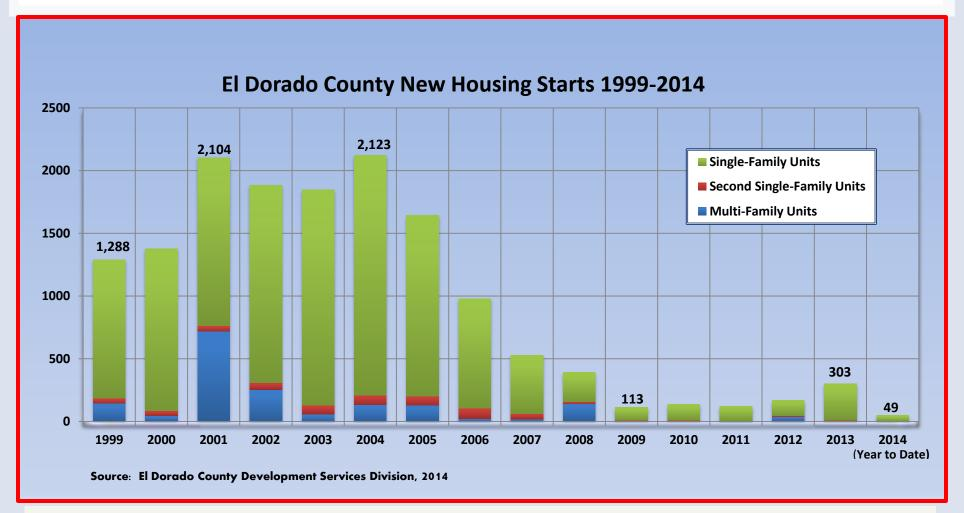


#### Sources:

- 1. CA Department of Finance (DOF) 2013. Population data From the cities of South Lake Tahoe and Placerville was manually deducted.
- 2. SACOG 2008 Regional Forecast
- 3. US Census Bureau- Dicennial Census 2000, 2010

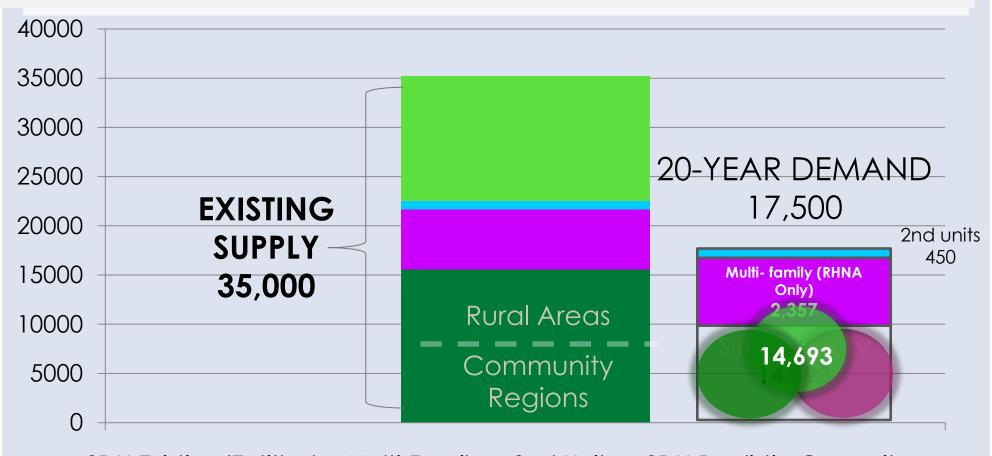


# HOUSING DEVELOPMENT





# HOUSING WEST SLOPE SUPPLY AND DEMAND FORECAST

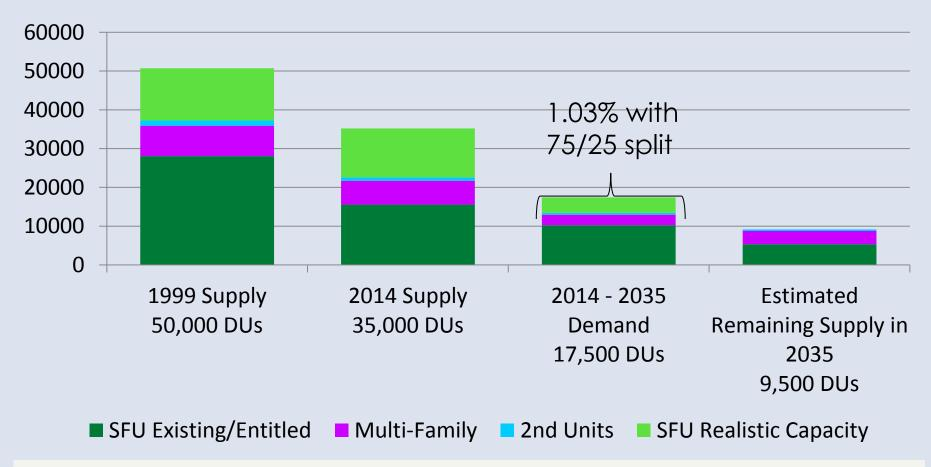






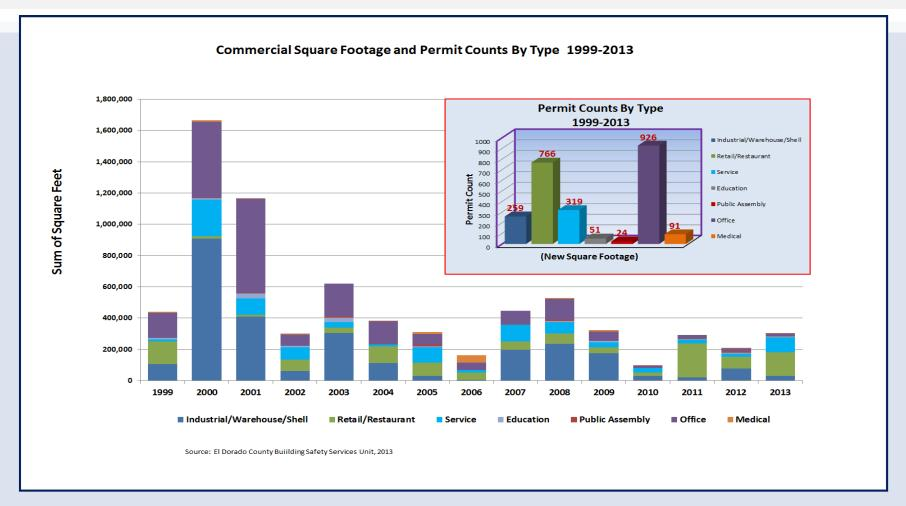
Proposed Residential Ge্যুভার প্রাণি 16 Amendments

# WEST SLOPE HOUSING SUPPLY (1999, 2014 & 2035) WITH 20-YEAR DEMAND FORECAST (2014-2035) WITHOUT LAND USE CHANGES





## COMMERCIAL DEVELOPMENT





Non-Residential Vacant and Underutilized Land Condition Survey underway. Report to be provided at 2016 5-year review! 4-0829 C 13 of 16

# ANNUAL PROGRESS REPORT PROCESS

- Board of Supervisors on June 24, 2014
- Planning Commission on July 10, 2014
- Submit to State (OPR and HCD) by October 1
  - As required by State law; Housing Element Annual Report completed and submitted to HCD by April 1



# 2014-2015 WORK PLAN

- Biological Policy Updates
- Sign Ordinance Update
- Community Planning
- West Slope Storm Water Management Program
- Major 5-year Update to CIP
- Kick-Off 2016 5-year review of General Plan
- Non Residential Commercial Vacant/Underutilized Land Inventory



