

RESOLUTION NO. _____ OF THE BOARD OF SUPERVISORS OF THE COUNTY OF EL DORADO

Resolution to Accept Irrevocable Offers Of Dedication #2014-03 SERRANO ASSOCIATES, LLC, a Delaware Limited Liability Company Sienna Ridge Road - APN# 123-570-02

WHEREAS, the authority to invoke the process of dedicating an easement over, under and/or across property by the County is established under Section 7050 of the California Government Code and Section 66475 of the Subdivision Map Act; and

WHEREAS, the authority to accept right of way, road, slope, drainage and public utilities easements by the County, at its discretion, is established under Section 7050 of the California Government Code and Section 66477.1 of the Subdivision Map Act; and

WHEREAS, SERRANO ASSOCIATES, LLC, a Delaware Limited Liability Company, has executed an Irrevocable Offer of Dedication to the County of El Dorado for a road right of way, including the underlying fee, and public service easement located within Lot 2, aka SIENNA RIDGE ROAD in El Dorado Hills, on the property identified as Assessor's Parcel Number 123-570-02; and

WHEREAS, said road right of way is described in Exhibit A, and depicted in Exhibit B, attached to said offer; and

WHEREAS, SERRANO ASSOCIATES, LLC, a Delaware Limted Liability Company, has additionally executed an Irrevocable Offer of Dedication to the County of El Dorado for a Grant of Public Utility Easement, located within 15' of the northerly and easterly portions of Lot 1, adjacent to SIENNA RIDGE ROAD in El Dorado Hills, on the property identified as Assessor's Parcel Number 123-570-01; and

WHEREAS, said Public Utility Easement is described in Exhibit A, and depicted in Exhibit B, attached to said offer; and

WHEREAS, SERRANO ASSOCIATES, LLC, a Delaware Limited Liability Company, has additionally executed an Irrevocable Offer of Dedication to the County of El Dorado for a Grant of Public Utility Easement, located within 15' of the southerly and westerly portions of Lot 3, adjacent to SIENNA RIDGE ROAD in El Dorado Hills, on the property identified as Assessor's Parcel Number 123-570-03; and

WHEREAS, said Public Utility Easement is described in Exhibit A, and depicted in Exhibit B, attached to said offer; and

WHEREAS, said offers are binding on all successor and/or assignees and shall remain in effect and run with the land until such time the County of El Dorado Board of Supervisors accepts said offers by Resolution; and

WHEREAS, the County of El Dorado Board of Supervisors has determined that it is in the public's best interest to accept said offers, at this time.

NOW, THEREFORE BE IT RESOLVED, that from and after the date this Resolution is recorded, said offer is hereby accepted, at this time, by the County of El Dorado Board of Supervisors.

PASSED AND ADOPTED by the Board of Supervisors of the County of El Dorado at a regular meeting of said Board, held on the ______ day of ______, 2014, by the following vote of said Board:

ATTEST

Clerk of the Board of Supervisors

Ayes: Noes: Absent:

Ву _____

Deputy Clerk

Chairman of the Board, Board of Supervisors

I CERTIFY THAT:

THE FOREGOING INSTRUMENT IS A CORRECT COPY OF THE ORIGINAL ON FILE IN THIS OFFICE.

DATE

ATTEST: Clerk of the Board of Supervisors of the County of El Dorado, State of California

Ву _____

Deputy Clerk

RECORDING REQUESTED BY AND WHEN RECORDED MAIL TO: County of El Dorado Board of Supervisors 330 Fair Lane Placerville, California 95667

APN: 123-570-02 SERRANO ASSOCIATES LLC

Mail Tax Statement to above. Exempt from Documentary Tax Transfer Per Revenue and Taxation Code 11922 SPACE ABOVE THIS LINE FOR RECORDER'S USE

IRREVOCABLE OFFER OF DEDICATION IN FEE OF ROAD RIGHT OF WAY AND PUBLIC SERVICE EASEMENT

SERRANO ASSOCIATES LLC, A DELWARE LIMITED LIABILITY COMPANY, hereinafter called GRANTOR, owner of the real property herein described, does hereby irrevocably offer for dedication to the COUNTY OF EL DORADO, a political subdivision of the State of California, a road right of way, in fee, and a public service easement, for any and all public purposes, over, under, upon, and across that certain real property situated in the unincorporated area of the County of El Dorado, State of California, described as:

See Exhibits "A" & "B", attached hereto and made a part hereof.

It is understood that this offer of dedication shall be binding on all successors and/or assignees and shall remain in effect and run with the land until such time as the County of El Dorado Board of Supervisors makes a finding of public necessity for public purposes and accepts said offer by resolution.

IN WITNESS WHEREOF, Grantor has hereunto subscribed its name this <u>24</u>th day of <u>Jure</u>, 2014.

GRANTOR:

SERRANO ASSOCIATES, LLC a Delaware Limited Liability Company

By:	Parker D a Califor	Development Company rnia Corporation, Its Managing Member		
	AHBY: Name:	William R. Parker		
	Title:	President		

Exhibit A Irrevocable Offer of Dedication Road Right-of-Way in Fee

All that real property situate in the County of El Dorado, State of California lying within Section 31, Township 10 North, Range 9 East, M.D.M., being Lot 2 as shown on the plat entitled "Plat of Serrano Villages J5 and J6", filed in the Recorder's office of said County in Book J of Maps at Page 118.

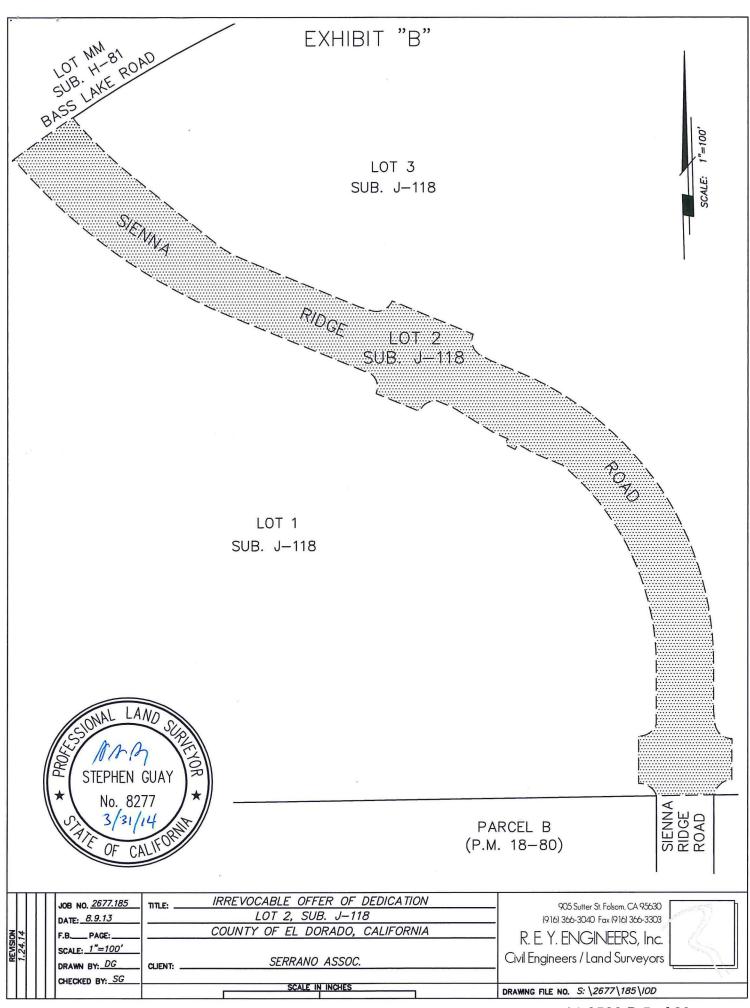
End of Description



Prepared by: **R.E.Y. Engineers, Inc.**

3/31/14

Stephen Guay P.L.S. 8277 Date



¹⁴⁻⁰⁵⁸⁰ B 5 of 23

CALIFORNIA ALL-PURPOSE ACKNOWLEDGMENT

State of California)				
County of <u>El Dorado</u>	J				
On <u>634-14</u> before me,	Florence Tanner, Notan Public Here Insert Name and Title of the Officer				
personally appeared					
	who proved to me on the basis of satisfacto evidence to be the person(s) whose name(s) is/a subscribed to the within instrument and acknowledge to me that he/she/they executed the same his/her/their authorized capacity(ies), and that b his/her/their signature(s) on the instrument th person(s), or the entity upon behalf of which th person(s) acted, executed the instrument.				
FLORENCE TANNER Commission # 2069011 Notary Public - California El Dorado County	I certify under PENALTY OF PERJURY under the laws of the State of California that the foregoin paragraph is true and correct.				
My Comm. Expires Jun 18, 2018	WITNESS my hand and official seal.				
Place Notary Seal Above	Signature: <u>Hulle Janner</u>				
(OPTIONAL				
and could prevent fraudulent rem	oval and reattachment of this form to another document.				
Title or Type of Document:	e offer of Dedication in Fee of Rightofway Service Easement				
Document Date: log 24-14					
Signer(s) Other Than Named Above:	-				
Capacity(ies) Claimed by Signer(s)					
Signer's Name: <u>William R-Parker</u>	Signer's Name:				
Corporate Officer — Title(s): Presider					
	JINBPRINT Individual RIGHT THUMBPRIN GNER OF SIGNER				
Partner — Limited General Top of the					
□ Attorney in Fact	□ Attorney in Fact				
□ Trustee					
Guardian or Conservator	□ Guardian or Conservator				
Other:	□ Other:				
Signer Is Representing: Servino Associates, Luc	Signer Is Representing:				

RECORDING REQUESTED BY AND WHEN RECORDED MAIL TO:

County of El Dorado Board of Supervisors 330 Fair Lane Placerville, CA 95667

F I

APN: 123-570-01 Project #: Serrano Associates LLC

Mail Tax Statements to above. Exempt from Documentary Tax Transfer Per Revenue and Taxation Code 11922

Above section for Recorder's use

IRREVOCABLE OFFER OF DEDICATION GRANT OF PUBLIC UTILITIES EASEMENT

FOR VALUABLE CONSIDERATION, receipt of which is hereby acknowledged, SERRANO ASSOCIATES, LLC., a Delaware Limited Liability Company, hereinafter referred to as "Grantor", grants to the COUNTY OF EL DORADO, a political subdivision of the State of California, a public utilities easement, for all public purposes, over, under, and across that certain real property situate in the unincorporated area of the County of El Dorado, State of California,

Described in Exhibit 'A' and depicted in Exhibit 'B' attached hereto and made a part hereof, which description is by this reference incorporated herein.

Said public utility easement shall include rights of way for water, sewer and gas, and for poles, guy wires, anchors, overhead and underground wires and conduits for electrical, telephone, and television cable services, with the right to trim and remove trees, tree limbs, and brush, together with any and all appurtenances appertaining thereto, over, under and across said parcel.

IN WITNESS WHEREOF, Grantor has herein subscribed its name on this $\frac{\partial \mathcal{Y}^{th}}{\partial u}$ day of $\frac{\partial \mathcal{Y}^{th}}{\partial u}$.

GRANTOR:

SERRANO ASSOCIATES, LLC a Delaware Limited Liability Company

By: Parker Development Company a California Corporation, Its Managing Member

44 William R. Parker Name: President Title:

All that real property situate in the County of El Dorado, State of California lying within the Section 31, Township 10 North, Range 9 East, M.D.M., being a portion of Lot 1 as shown on the plat entitled "Plat of Serrano Villages J5 and J6", filed in the Recorder's office of said County in Book J of Maps at Page 118, more particularly described as follows:

The Northerly and Easterly 15 feet of said Lot 1 lying contiguous to the line common to said Lots 1 and 2. The sidelines are to be lengthened or shorten to terminate on the Southerly and Northerly boundary of said Lot 1.

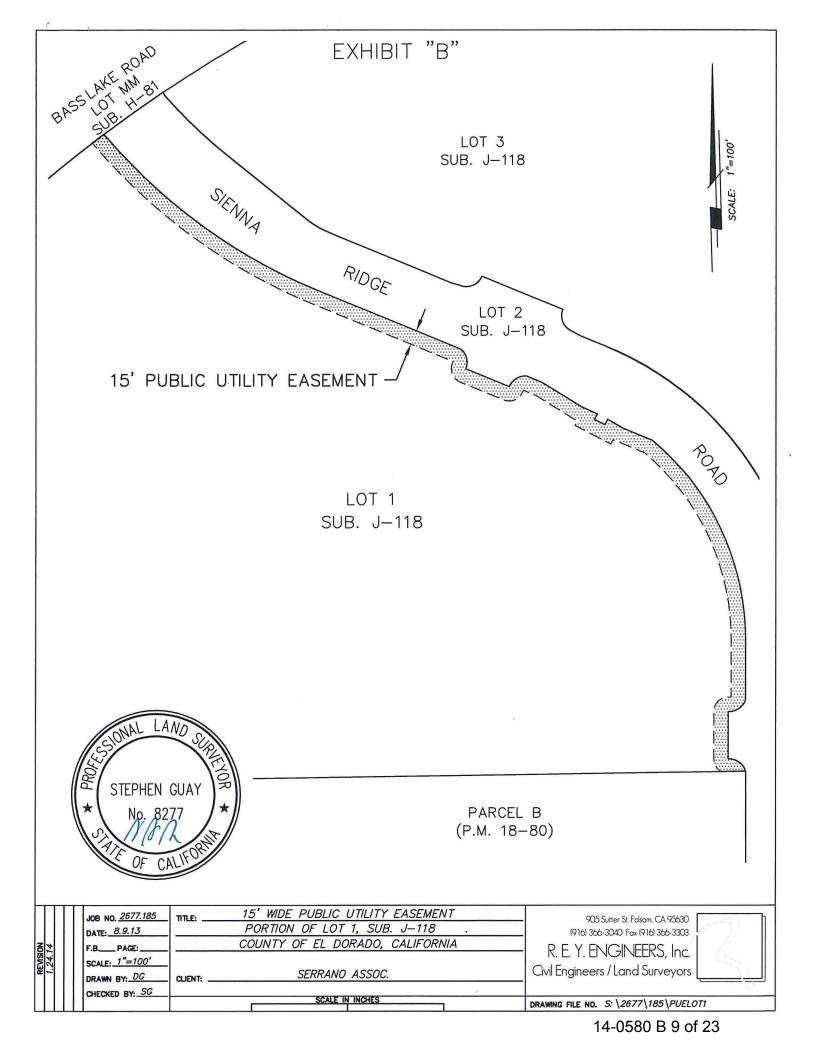
End of Description



Prepared by: **R.E.Y. Engineers, Inc.**

24/14

Stephen Guay P.L.S. 8277



CALIFORNIA ALL-PURPOSE ACKNOWLEDGMENT

r.

,

State of California County of <u>El Dovado</u>	}					
On <u>6-24-14</u> before me, <u>Florence Tanner</u> <u>Notan Public</u> , Here Insert Name and Title of the Officer personally appeared <u>William R. Parker</u>						
personally appeared Willia	m R. Parker					
Name(s) of Signer(s)						
	who proved to me on the basis of satisfactor, evidence to be the person(s) whose name(s) is/are subscribed to the within instrument and acknowledged to me that he/she/they executed the same in his/her/their authorized capacity(ies), and that by his/her/their signature(s) on the instrument the person(s), or the entity upon behalf of which the person(s)-acted, executed the instrument.					
FLORENCE TANNER Commission # 2069011 Notary Public - California El Dorado County	I certify under PENALTY OF PERJURY under the laws of the State of California that the foregoing paragraph is true and correct.					
My Comm. Expires Jun 18, 2018	WITNESS my hand and official seal.					
	Chi a Change					
Place Notary Seal Above	Signature: <u>Horence Janner</u>					
0	PTIONAL					
Though the information below is not required and could prevent fraudulent remo	d by law, it may prove valuable to persons relying on the document oval and reattachment of this form to another document.					
Description of Attached Document						
Title or Type of Document:	able offer of Dedication Grant of Public					
Document Date: 6-24-14 Utilit	able Offer of Dedication Grant of Public. es Easement					
Signer(s) Other Than Named Above:						
Capacity(ies) Claimed by Signer(s)						
Signer's Name: William R. Parker	Signer's Name:					
Corporate Officer - Title(s):	Corporate Officer — Title(s):					
Individual RIGHT THU OF SIG	MBPRINT Individual RIGHT THUMBPRINT					
Partner — Limited General Top of thur						
Attorney in Fact	□ Attorney in Fact					
□ Trustee	□ Trustee					
Guardian or Conservator	□ Guardian or Conservator					
Other:	□ Other:					
Signer Is Representing:	Signer Is Representing:					

© 2009 National Notary Association • NationalNotary.org • 1-800-US NOTARY (1-800-876-6827) Item #5907

RECORDING REQUESTED BY AND WHEN RECORDED MAIL TO:

County of El Dorado Board of Supervisors 330 Fair Lane Placerville, CA 95667

APN: 123-570-03 Project #: Serrano Associates LLC

Mail Tax Statements to above. Exempt from Documentary Tax Transfer Per Revenue and Taxation Code 11922 Above section for Recorder's use

IRREVOCABLE OFFER OF DEDICATION GRANT OF PUBLIC UTILITIES EASEMENT

FOR VALUABLE CONSIDERATION, receipt of which is hereby acknowledged, SERRANO ASSOCIATES, LLC., a Delaware Limited Liability Company, hereinafter referred to as "Grantor", grants to the COUNTY OF EL DORADO, a political subdivision of the State of California, a public utilities easement, for all public purposes, over, under, and across that certain real property situate in the unincorporated area of the County of El Dorado, State of California,

Described in Exhibit 'A' and depicted in Exhibit 'B' attached hereto and made a part hereof, which description is by this reference incorporated herein.

Said public utility easement shall include rights of way for water, sewer and gas, and for poles, guy wires, anchors, overhead and underground wires and conduits for electrical, telephone, and television cable services, with the right to trim and remove trees, tree limbs, and brush, together with any and all appurtenances appertaining thereto, over, under and across said parcel.

IN WITNESS WHEREOF, Grantor has herein subscribed its name on this 24th day of ________, 2014.

GRANTOR:

SERRANO ASSOCIATES, LLC a Delaware Limited Liability Company

By: Parker Development Company A California Corporation, Its Managing Member By: Name: <u>William R. Parker</u> Title: <u>President</u>

All that real property situate in the County of El Dorado, State of California lying within the Section 31, Township 10 North, Range 9 East, M.D.M., being a portion of Lot 3 as shown on the plat entitled "Plat of Serrano Villages J5 and J6", filed in the Recorder's office of said County in Book J of Maps at Page 118, more particularly described as follows:

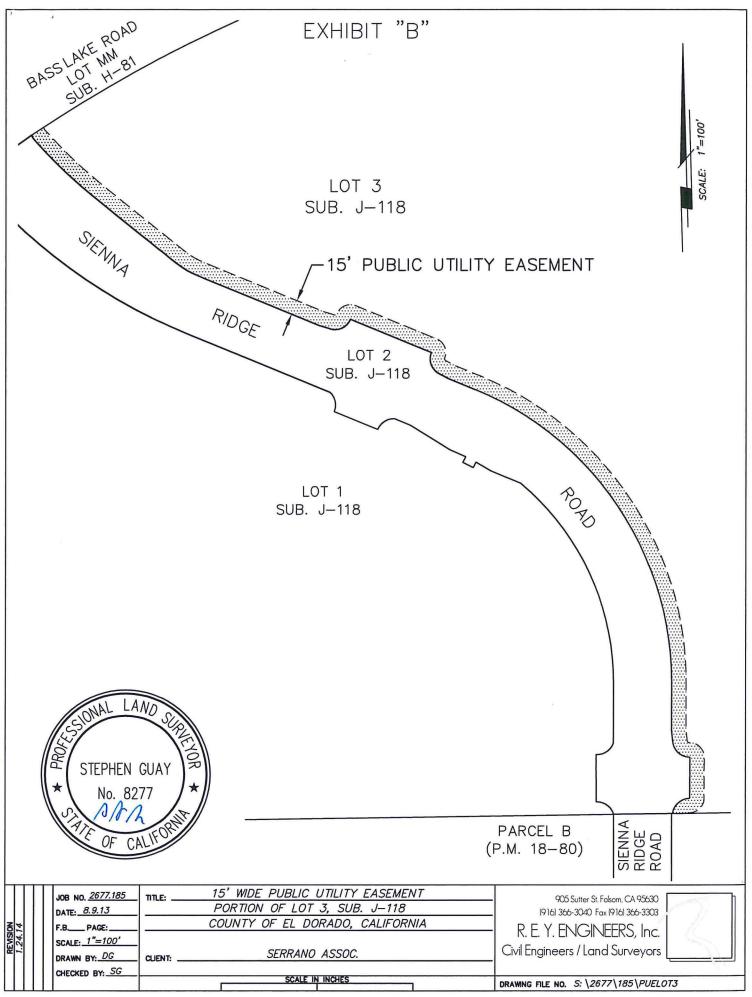
The Southerly and Westerly 15 feet of said Lot 3 lying contiguous to the line common to said Lots 3 and 2. The sidelines are to be lengthened or shorten to terminate on the Southerly and Northerly boundary of said Lot 3.

End of Description



Prepared by: **R.E.Y. Engineers, Inc.**

Stephen Guay P.L.S. 8277 Date



CALIFORNIA ALL-PURPOSE ACKNOWL

State of California	1
County of <u>El Dora do</u>	_}
On <u>674-14</u> before me, <u>Flor</u>	Cince Tanner, Notan Public,
personally appeared	R. Parker Name(s) of Signer(s)





<section-header><text><form><form>

© 2009 National Notary Association • NationalNotary.org • 1-800-US NOTARY (1-800-876-6827)

EXHIBIT "A"

RECORDING REQUESTED BY AND WHEN RECORDED MAIL TO: County of El Dorado Board of Supervisors 330 Fair Lane Placerville, California 95667

APN: 123-570-02 SERRANO ASSOCIATES LLC

Mail Tax Statement to above. Exempt from Documentary Tax Transfer Per Revenue and Taxation Code 11922 SPACE ABOVE THIS LINE FOR RECORDER'S USE

IRREVOCABLE OFFER OF DEDICATION IN FEE OF ROAD RIGHT OF WAY AND PUBLIC SERVICE EASEMENT

SERRANO ASSOCIATES LLC, A DELWARE LIMITED LIABILITY COMPANY, hereinafter called GRANTOR, owner of the real property herein described, does hereby irrevocably offer for dedication to the COUNTY OF EL DORADO, a political subdivision of the State of California, a road right of way, in fee, and a public service easement, for any and all public purposes, over, under, upon, and across that certain real property situated in the unincorporated area of the County of El Dorado, State of California, described as:

See Exhibits "A" & "B", attached hereto and made a part hereof.

It is understood that this offer of dedication shall be binding on all successors and/or assignees and shall remain in effect and run with the land until such time as the County of El Dorado Board of Supervisors makes a finding of public necessity for public purposes and accepts said offer by resolution.

IN WITNESS WHEREOF, Grantor has hereunto subscribed its name this ______ day of _____, 2014.

GRANTOR:

SERRANO ASSOCIATES, LLC a Delaware Limited Liability Company

By: Parker Development Company a California Corporation, Its Managing Member

By: _____

Name:_____

Title:

Exhibit A **Irrevocable Offer of Dedication Road Right-of-Way in Fee**

All that real property situate in the County of El Dorado, State of California lying within Section 31, Township 10 North, Range 9 East, M.D.M., being Lot 2 as shown on the plat entitled "Plat of Serrano Villages J5 and J6", filed in the Recorder's office of said County in Book J of Maps at Page 118.

End of Description



Prepared by: R.E.Y. Engineers, Inc.

3/31/14 Date Stephen Guay

P.L.S. 8277

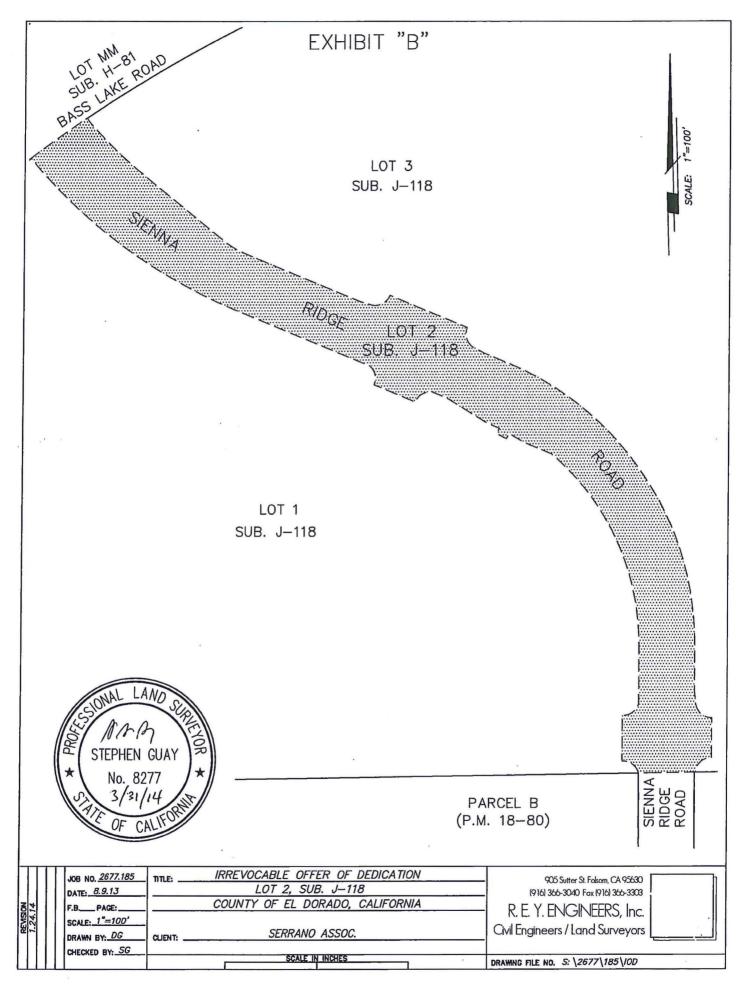


EXHIBIT "B"

RECORDING REQUESTED BY AND WHEN RECORDED MAIL TO:

County of El Dorado Board of Supervisors 330 Fair Lane Placerville, CA 95667

APN: 123-570-01 Project #: Serrano Associates LLC

Mail Tax Statements to above. Exempt from Documentary Tax Transfer Per Revenue and Taxation Code 11922 Above section for Recorder's use

IRREVOCABLE OFFER OF DEDICATION GRANT OF PUBLIC UTILITIES EASEMENT

FOR VALUABLE CONSIDERATION, receipt of which is hereby acknowledged, SERRANO ASSOCIATES, LLC., a Delaware Limited Liability Company, hereinafter referred to as "Grantor", grants to the COUNTY OF EL DORADO, a political subdivision of the State of California, a public utilities easement, for all public purposes, over, under, and across that certain real property situate in the unincorporated area of the County of El Dorado, State of California,

Described in Exhibit 'A' and depicted in Exhibit 'B' attached hereto and made a part hereof, which description is by this reference incorporated herein.

Said public utility easement shall include rights of way for water, sewer and gas, and for poles, guy wires, anchors, overhead and underground wires and conduits for electrical, telephone, and television cable services, with the right to trim and remove trees, tree limbs, and brush, together with any and all appurtenances appertaining thereto, over, under and across said parcel.

IN WITNESS WHEREOF, Grantor has herein subscribed its name on this _____ day of _____, 20___.

GRANTOR:

SERRANO ASSOCIATES, LLC a Delaware Limited Liability Company

By: Parker Development Company a California Corporation, Its Managing Member

By:	
Name:	
Title:	

All that real property situate in the County of El Dorado, State of California lying within the Section 31, Township 10 North, Range 9 East, M.D.M., being a portion of Lot 1 as shown on the plat entitled "Plat of Serrano Villages J5 and J6", filed in the Recorder's office of said County in Book J of Maps at Page 118, more particularly described as follows:

The Northerly and Easterly 15 feet of said Lot 1 lying contiguous to the line common to said Lots 1 and 2. The sidelines are to be lengthened or shorten to terminate on the Southerly and Northerly boundary of said Lot 1.

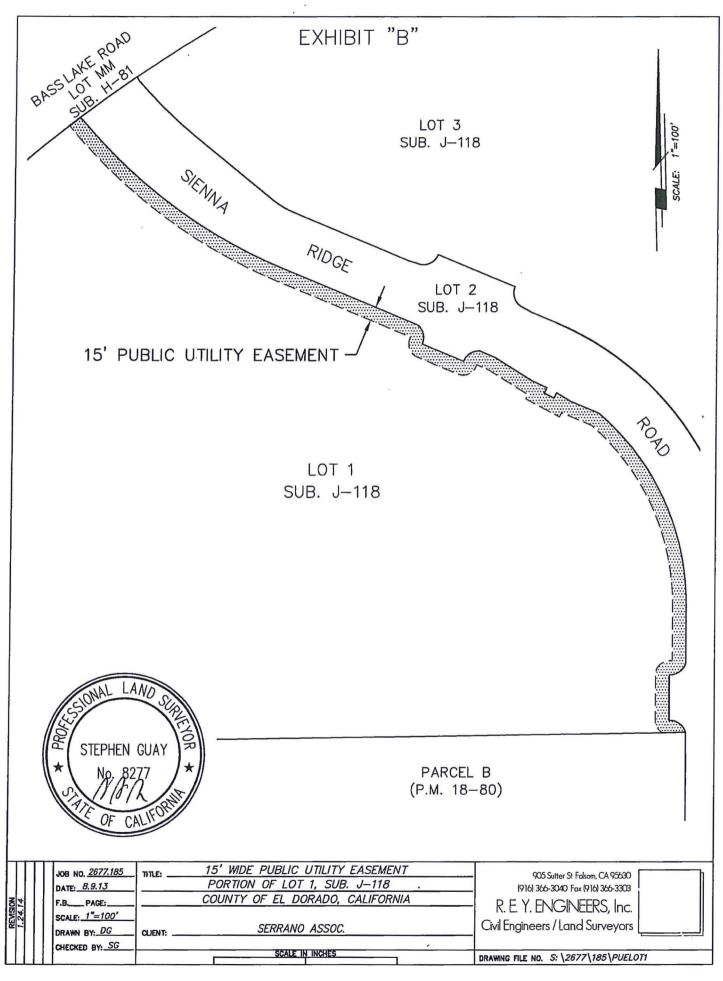
End of Description



Prepared by: R.E.Y. Engineers, Inc.

<u>2-4/14</u> Date

Stephen Guay P.L.S. 8277



RECORDING REQUESTED BY AND WHEN RECORDED MAIL TO:

County of El Dorado Board of Supervisors 330 Fair Lane Placerville, CA 95667

APN: 123-570-03 Project #: Serrano Associates LLC

Mail Tax Statements to above. Exempt from Documentary Tax Transfer Per Revenue and Taxation Code 11922 Above section for Recorder's use

IRREVOCABLE OFFER OF DEDICATION GRANT OF PUBLIC UTILITIES EASEMENT

FOR VALUABLE CONSIDERATION, receipt of which is hereby acknowledged, SERRANO ASSOCIATES, LLC., a Delaware Limited Liability Company, hereinafter referred to as "Grantor", grants to the COUNTY OF EL DORADO, a political subdivision of the State of California, a public utilities easement, for all public purposes, over, under, and across that certain real property situate in the unincorporated area of the County of El Dorado, State of California,

Described in Exhibit 'A' and depicted in Exhibit 'B' attached hereto and made a part hereof, which description is by this reference incorporated herein.

Said public utility easement shall include rights of way for water, sewer and gas, and for poles, guy wires, anchors, overhead and underground wires and conduits for electrical, telephone, and television cable services, with the right to trim and remove trees, tree limbs, and brush, together with any and all appurtenances appertaining thereto, over, under and across said parcel.

IN WITNESS WHEREOF, Grantor has herein subscribed its name on this _____ day of _____, 20___.

GRANTOR:

SERRANO ASSOCIATES, LLC a Delaware Limited Liability Company

By: Parker Development Company A California Corporation, Its Managing Member

By:	
Name:	
Title:	

All that real property situate in the County of El Dorado, State of California lying within the Section 31, Township 10 North, Range 9 East, M.D.M., being a portion of Lot 3 as shown on the plat entitled "Plat of Serrano Villages J5 and J6", filed in the Recorder's office of said County in Book J of Maps at Page 118, more particularly described as follows:

The Southerly and Westerly 15 feet of said Lot 3 lying contiguous to the line common to said Lots 3 and 2. The sidelines are to be lengthened or shorten to terminate on the Southerly and Northerly boundary of said Lot 3.



End of Description

Prepared by: R.E.Y. Engineers, Inc.

Stephen Guay P.L.S. 8277 Date

