Seller: HAWES

APN: 104-080-42 Project # 73362

Escrow #: 205-15202

EASEMENT ACQUISITION AGREEMENT FOR PUBLIC PURPOSES

This Agreement ("Agreement") is made by and between THE COUNTY OF EL DORADO, a

political subdivision of the State of California ("County"), and MICHAEL HAWES, AN

UNMARRIED MAN, referred to herein as ("Seller"), with reference to the following facts:

RECITALS

A. Seller owns that certain real property located in El Dorado County, California, a legal

description of which is attached hereto, as Exhibit A (the "Property").

B. County desires to purchase an interest in the Property as a Road and Public Utilities

Easement, as described and depicted in Exhibit B, and the exhibits thereto, and a Temporary

Construction Easement as described and depicted in Exhibit C, and the exhibits thereto, which

are attached hereto and referred to hereinafter as "the Easements", on the terms and

conditions herein set forth.

NOW, THEREFORE, in consideration of the mutual covenants and conditions herein contained,

the parties hereto agree as follows:

AGREEMENT

1. ACQUISITION

Seller hereby agrees to sell to County, and County, upon approval by Board of Supervisors, hereby

agrees to acquire from Seller, the Easements, as described and depicted in the attached Exhibit B

and C, and the exhibits thereto, which are attached hereto and hereby incorporated by reference and

made a part hereof.

Saller Initials

Seller: HAWES

APN: 104-080-42 Project # 73362

Escrow #: 205-15202

2. JUST COMPENSATION

The just compensation for the Easements is in the amount of \$1,286.00 rounded to \$1,300.00 (One

Thousand Three Hundred Dollars, exactly) which represents the total amount of compensation to

Seller.

3. ESCROW

The acquisition of the Easements shall be consummated by means of Escrow No. 205-15202 which

has been opened at Placer Title Company ("Escrow Holder"), 3860 El Dorado Hills Blvd. #502, El

Dorado Hills, CA 95762; Attention: Becky Slak. This Agreement shall, to the extent possible, act

as escrow instructions. The parties shall execute all further escrow instructions required by Escrow

Holder. All such further escrow instructions, however, shall be consistent with this Agreement,

which shall control. The "Close of Escrow" is defined to be the recordation of the Easements.

Seller and County agree to deposit in escrow all instruments, documents, and writings identified or

reasonably required to close escrow. The escrow must be closed no later than **December 31, 2014**,

unless the closing date is extended by mutual agreement of the parties pursuant to the terms of this

Agreement.

4. ESCROW AND OTHER FEES

County shall pay:

A. The Escrow Holder's fees; and

B. Recording fees, if applicable; and

C. The premium for the policy of title insurance, if applicable; and

D. Documentary transfer tax, if any; and

Seller Initials

Seller: HAWES APN: 104-080-42

Project # 73362

Escrow #: 205-15202

E. All costs of executing and delivering the Easements; and

F. All costs of any partial reconveyances of deeds of trust, if any.

5. TITLE

Seller shall grant to County the Easements, free and clear of title defects, liens, and encumbrances

that would render the Easements unsuitable for their intended purpose, as outlined herein.

6. AGREEMENT DECLARING RESTRICTIVE COVENANTS (ADRC)

Seller acknowledges that County will use federal funds for the acquisition of the land rights for this

Project. County has entered into a Master Agreement, Administering Agency - State Agreement for

Federal Aid Projects, Agreement No. 03-5925R, Effective February 14, 2007. County has agreed to

comply with the terms and conditions of that Agreement, which include compliance with all Fair

Employment Practices and with Nondiscrimination Assurances as are contained in said Master

Agreement, including the addition of certain covenants as contained in the Easements being

conveyed by Seller, and as shown in Exhibit B and the exhibits thereto, attached hereto and

incorporated by reference herein.

7. WARRANTIES

Seller warrants that:

A. Seller owns the Property free and clear of all liens, licenses, claims, encumbrances,

easements, and encroachments on the Property from adjacent properties, encroachments by

improvements on the Property onto adjacent properties, and rights of way of any nature, not

disclosed by the public record.

Seller Initials

Seller: HAWES APN: 104-080-42

Project # 73362

Escrow #: 205-15202

B. Seller has no knowledge of any pending litigation involving the Property, with the exception

only of Dissolution of Marriage proceedings, if any.

C. Seller has no knowledge of any violations of, or notices concerning defects or

noncompliance with, any applicable code statute, regulation, or judicial order pertaining to

the Property.

D. All warranties, covenants, and other obligations described in this Agreement section and

elsewhere in this Agreement shall survive delivery of the Easements.

8. POSSESSION

It is agreed and confirmed by the parties hereto that notwithstanding other provisions in this

Agreement, the right to possession and use of the Easements by the County or County's contractors

or authorized agents, for the purpose of performing activities related to and incidental to the

construction of improvements to the Salmon Falls Road South of Glenesk Lane Realignment

Project #73362 (Project), inclusive of the right to remove and dispose of any existing

improvements, shall commence upon the last date of execution of this Agreement by Seller and

County. The amount of the just compensation shown in Section 2 herein includes, but is not limited

to, full payment for such possession and use, including damages, if any, from said date.

9. WAIVER OF AND RELEASE OF CLAIMS

This Agreement is full consideration for all claims and damage that Seller may have relating to the

public project for which the Easements are conveyed and purchased, and Seller hereby waives any

and all claims of Seller relating to said project that may exist on the date of this Agreement.

Seller Initials

Seller: HAWES

APN: 104-080-42 Project # 73362

Escrow #: 205-15202

10. COUNTERPARTS

This Agreement may be executed in one or more counterparts, each of which shall be an original

and all of which together shall constitute one and the same instrument.

11. REAL ESTATE BROKER

Seller has not employed a broker or sales agent in connection with the sale of the Easements, and

Seller shall indemnify, defend and hold the County free and harmless from any action or claim

arising out of a claimed agreement by Seller to pay any commission or other compensation to any

broker or sales agent in connection with this transaction.

12. ITEMS TO BE DELIVERED AT CLOSE OF ESCROW

A. Seller shall execute and deliver to Escrow Holder the Easements prior to the Close of

Escrow, for delivery to the County at Close of Escrow.

B. County shall deliver to Escrow Holder prior to the Close of Escrow, for delivery or

disbursement at Close of Escrow, funds in an amount equal to those shown in Section 2,

together with County's Certificates of Acceptance to be attached to and recorded with the

Easements.

C. Escrow Holder shall:

(i) Record the Easements described and depicted in Exhibit B and C, and the

exhibits thereto, together with County's Certificates of Acceptance.

(ii) Deliver the just compensation to Seller.

Seller Initials

Seller: HAWES APN: 104-080-42

Project # 73362

Escrow #: 205-15202

13. TIME IS OF THE ESSENCE

Time is of the essence to this Agreement. This Agreement may not be extended, modified, altered,

or changed except in writing, signed by County and Seller.

14. BEST EFFORTS

County and Seller shall act in good faith and use their best efforts after the effective date hereof to

ensure that their respective obligations hereunder are fully and punctually performed. County and

Seller shall perform any further acts and execute and deliver any other documents or instruments

that may be reasonably necessary to carry out the provisions of this Agreement.

15. NOTICES

All communications and notices required or permitted by this Agreement shall be in writing and

shall be deemed to have been given on the earlier of the date when actually delivered to Seller or

County by the other or three (3) days after being deposited in the United States mail, postage

prepaid, and addressed as follows, unless and until either of such parties notifies the other in

accordance with this paragraph of a change of address:

SELLER:

Michael Hawes

5718 Avenida Robles Granite Bay, CA 95746

COUNTY:

County of El Dorado

Board of Supervisors

Attention: Clerk of the Board

330 Fair Lane

Placerville, CA 95667

COPY TO:

County of El Dorado, Community Development Agency

Transportation Division - Jeannette Lyon, Associate Right of Way Agent

2850 Fairlane Court Placerville, CA 95667

6

Seller Initials

Seller: HAWES APN: 104-080-42

Project # 73362

Escrow #: 205-15202

16. BINDING EFFECT

This Agreement shall be binding on and inure to the benefit of the parties to this Agreement, their

heirs, personal representatives, successors, and assigns except as otherwise provided in this

Agreement.

17. GOVERNING LAW

This Agreement and the legal relations between the parties shall be governed by and construed in

accordance with the laws of the State of California.

18. **HEADINGS**

The headings of the articles and sections of this Agreement are inserted for convenience only. They

do not constitute part of this Agreement and shall not be used in its construction.

19. WAIVER

The waiver by any party to this Agreement of a breach of any provision of this Agreement shall not

be deemed a continuing waiver or a waiver of any subsequent breach of that or any other provision

of this Agreement.

20. ATTORNEY'S FEES

In any action or proceeding at law or in equity brought to enforce any provision of this Agreement,

the prevailing party shall be entitled to all reasonable attorney's fees, costs, and expenses incurred

in said action or proceeding.

Seller Initials

Seller: HAWES

APN: 104-080-42 Project # 73362

Escrow #: 205-15202

21. LEASE WARRANTY PROVISION

Seller warrants that there are no oral or written leases on all or any portion of the Property

exceeding a period of one month.

22. CONSTRUCTION CONTRACT WORK

County or County's contractors or authorized agents shall, at the time of construction, perform the

following construction work on the Seller's remaining property:

A. County or County's contractor or authorized agent will remove existing fence

and replace with new fencing of a like-kind material similar to existing posts

which are currently Galvanized Water Pipe 2" Schedule 40 starting at

approximately Station 14+15 and ending at approximately Station

15+00. During construction, where applicable and as necessary, temporary

fencing will be provided.

B. County or County's contractor or authorized agent will remove any trees, tree

limbs, shrubs or landscape improvements in conflict with the proposed road

improvements to be constructed.

C. County will include a provision in their construction contract documents to

require Seller to be listed as additional insured by County's Contractor or

authorized agent during performance of construction contract work.

D. County or County's Contractor or authorized agent will reconstruct the

driveway in as good a condition as found from the Station 10 + 00 on Salmon

Falls Road to Station 10 + 60 on Glenesk Lane and after construction will

leave the driveway in as good or better condition as currently exists.

8

Seller Initials

Seller: HAWES

APN: 104-080-42 Project # 73362

Escrow #: 205-15202

E. County has included a provision in their construction contract documents to

require County's Contractor or authorized agent to perform Controlled

Blasting in accordance with the Initial Study/Mitigated Negative Declaration

for the Salmon Falls Road South of Glenesk Lane Realignment CEQA Report

(CEQA Report).

All work done under this Agreement shall conform to all applicable building, fire and sanitary laws,

ordinances, and regulations relating to such work, and shall be done in a good and workmanlike

manner. Seller understands and agrees that after completion of the work described above, said

driveway and fencing will be Seller's responsibility for maintenance and repair.

23. PERMISSION TO ENTER FOR CONSTRUCTION PURPOSES

Permission is hereby granted to County, the County's contractor or its authorized agent to enter

Seller's Property, (Assessor's Parcel Number 104-080-42) where necessary to perform the

replacement and/or reconstruction as described in Section 22 of this Agreement.

24. EFFECTIVE DATE

This Agreement shall be subject to the approval of the County's Board of Supervisors after due

notice and in accordance with the provisions of applicable law.

25. ENTIRE AGREEMENT

This Agreement constitutes the entire agreement between the parties pertaining to the subject matter

hereof. No amendment, supplement, modification, waiver, or termination of this Agreement shall

Seller Initials

Seller: HAWES APN: 104-080-42 Project # 73362 Escrow #: 205-15202

be binding unless executed in writing by the party to be bound thereby.

26. <u>AUTHORIZED SIGNATURES</u>

The parties to this Agreement represent that the undersigned individuals executing this Agreement on their respective behalf are fully authorized to do so by law or other appropriate instrument and to bind upon said parties the obligations set forth herein.

SELLER:	MICHAEL HAWES, A	N UNMA	RRIED MAN
Date: _//_	12/14	By:	
		/	Michael Hawes
COUNTY O	F EL DORADO:		
Date:		By:	
ATTEST:			Chair, Board of Supervisors
Clerk of the I	Board of Supervisors		
By:	Clerk		

Seller Initials

Order No. 205-15202 UPDATE Version 7

EXHIBIT "A" LEGAL DESCRIPTION

THE LAND DESCRIBED HEREIN IS SITUATED IN THE STATE OF CALIFORNIA, COUNTY OF EL DORADO, UNINCORPORATED AREA, AND IS DESCRIBED AS FOLLOWS:

TRACT B, AS SHOWN ON THAT CERTAIN MAP FILED IN THE OFFICE OF THE COUNTY RECORDER, COUNTY OF EL DORADO, STATE OF CALIFORNIA, ON MARCH 20, 1984, IN BOOK 12 OF RECORD OF SURVEYS, AT PAGE 85.

A.P.N. 104-080-42-100

PRE. LEGAL

EXHIBIT B

RECORDING REQUESTED BY AND WHEN RECORDED MAIL TO:
County of El Dorado
Board of Supervisors
330 Fair Lane
Placerville, CA 95667

APN 104-080-42 MICHAEL HAWES

Mail Tax Statements to above. Exempt from Documentary Tax Transfer Per Revenue and Taxation Code 11922

Above section for Recorder's use

GRANT OF ROAD AND PUBLIC UTILITIES EASEMENT

FOR VALUABLE CONSIDERATION, receipt of which is hereby acknowledged, MICHAEL HAWES, AN UNMARRIED MAN, hereinafter referred to as "Grantor", grant to the COUNTY OF EL DORADO, a political subdivision of the State of California, a road and public utilities easement, over, under, upon, and across a portion of all that certain real property situated in the unincorporated area of the County of El Dorado, State of California,

DESCRIBED IN EXHIBIT "A" AND DEPICTED IN EXHIBIT "B" ATTACHED HERETO AND MADE A PART HEREOF, WHICH DESCRIPTION IS BY THIS REFERENCE INCORPORATED HEREIN.

Said road and public utility easement shall include rights of way for road, drainage, slope, water, sewer and gas, and for poles, guy wires, anchors, overhead and underground wires and conduits for electrical, telephone and television cable services, with the right to trim and remove trees, tree limbs, and brush, together with any and all appurtenances appertaining thereto, over, under and across said parcel.

TO HAVE AND TO HOLD said lands and interests therein unto COUNTY OF EL DORADO and its successors forever, subject, however, to the covenant, conditions and restrictions and reservations herein contained as follows, which shall remain in effect for the period during which the real property or structures are used for a purpose for which federal financial assistance is extended or for another purpose involving the provision of similar services or benefits and shall be binding on COUNTY OF EL DORADO, its successors and assigns.

COUNTY OF EL DORADO, does hereby covenant and agree as a covenant running the land for itself, successors and assigns, that

EXHIBIT B

- (a) No person shall on the grounds of race, color, sex, national origin, religion, age or disability, be excluded from participation in, be denied the benefits of, or be otherwise subjected to discrimination with regard to any facility located wholly or in part on, over, or under such lands hereby conveyed; and
- (b) COUNTY OF EL DORADO shall use the lands and interests in land so conveyed, in compliance with all requirements imposed by or pursuant to Title 49, Code of Federal Regulations, Department of Transportation, Subtitle A, Office of the Secretary, Part 21, Non-discrimination in federally assisted programs of the Department of Transportation – Effectuation of Title VI of the Civil Rights Act of 1964, and as Regulations may be amended; and
- (c) In the event of breach of any of the above mentioned nondiscrimination conditions, and only after determination that it is necessary in order to effectuate the purposes of Title VI of the Civil Rights Act of 1964. The US Department of Transportation shall have a right to re-enter said lands and facilities on said land, and the above-described land and facilities shall thereon revert to and vest in and become the absolute property of the U.S. Department of Transportation and its assigns as such interest existed upon COUNTY OF EL DORADO'S acquisition.

,,	
	Date:
Michael Hawes	

(All signatures must be acknowledged by a Notary Public)

GRANTOR: MICHAEL HAWES, AN UNMARRIED MAN

Exhibit 'A'

All that certain real property situate in the West One-Half of Section 19, Township 11 North, Range 9 East, M.D.M., El Dorado County, State of California, being a portion of Tract B of that particular Record of Survey filed in Book 12 of Surveys at Page 85, official records said county and state being more particularly described as follows:

Beginning in the southwesterly line of said Tract B from which the southeasterly corner thereof bears South 42° 30′ 07″ East 1648.58 feet; thence from said POINT OF BEGINNING along said southwesterly line North 42° 30′ 07″ West 6.37 feet; thence North 27° 36′ 58″ West 64.51 feet; thence North 42° 03′ 18″ West 22.16 feet; thence leaving said line North 07° 22′ 47″ East 71.04 feet; thence North 10° 40′ 19″ East 70.47 feet; thence South 73° 24′ 48″ East 30.66 feet to the northeasterly line of said Tract B; thence along said line South 17° 57′ 07″ West 40.21 feet; thence South 01° 18′ 53″ East 60.49 feet; thence South 89° 41′ 33″ East 16.37 feet; thence leaving said line South 04° 04′ 12″ West 110.73 feet to the POINT OF BEGINNING, containing 6873 square feet or 0.16 acres more or less. See Exhibit 'B', attached hereto and made a part hereof.

End of Description

The basis of bearing for this description is grid north. All distances shown are grid distances. Divide distances by 0.999888 to obtain ground distances.

The purpose of this description is to describe that portion of said Tract as an easement for road and public utilities purposes.

Loren A. Massaro P.L.S. 811 Associate Land Surveyor

Transportation Division El Dorado County

Dated: _02.11.2013

No. 8117

Esp. 12-31-14

Total Control of California

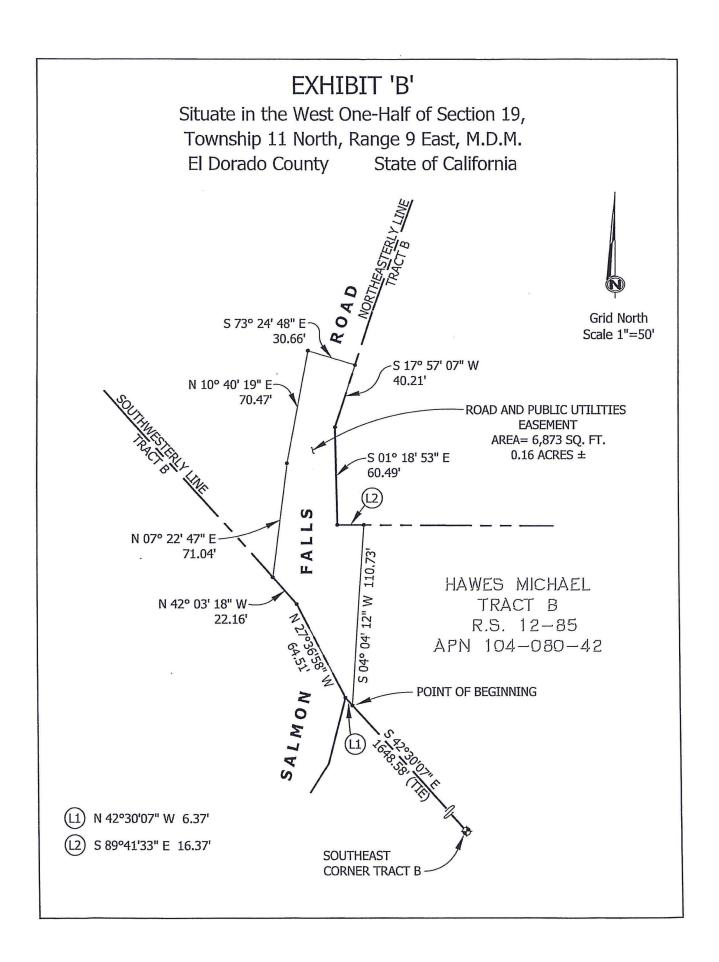


Exhibit C

RECORDING REQUESTED BY AND WHEN RECORDED MAIL TO:

County of El Dorado Board of Supervisors 330 Fair Lane Placerville, CA 95667

APN: 104-080-42 MICHAEL HAWES

SPACE ABOVE THIS LINE FOR RECORDERS USE ONLY

GRANT OF TEMPORARY CONSTRUCTION EASEMENT

MICHAEL HAWES, AN UNMARRIED MAN, hereinafter referred to as "Grantor," grant to the COUNTY OF EL DORADO, a political subdivision of the State of California, hereinafter referred to as "Grantee," a temporary construction easement over, upon, and across a portion of that real property in the unincorporated area of the County of El Dorado, State of California, described as:

See Exhibits A and B attached hereto and made a part hereof.

This temporary construction easement is granted under the express conditions listed below:

- 1. In consideration of \$105.00 (One Hundred Five Dollars, exactly) and other good and valuable consideration, the receipt and sufficiency of which is hereby acknowledged, Grantor does hereby grant to Grantee an easement for temporary construction over and across those identified portions of the Grantor parcel.
- Grantor represents and warrants that he is the owner of the property described in Exhibit A and depicted on the map in Exhibit B attached hereto and made a part hereof, and that Grantor has the exclusive right to grant the temporary construction easement.
- 3. This temporary construction easement is necessary for the purpose of constructing the Salmon Falls Road at Glenesk Lane Realignment Project #73362 (Project). Specifically, this temporary construction easement shall allow Grantee or its agents, employees, and contractors the right of ingress and egress as may be reasonably necessary for construction purposes, inclusive of such repairs, replacements, and removals as may be from time to time required as well as for other purposes incidental to construction of the project, including any staging, stockpiling, and parking of construction vehicles or equipment. This temporary construction easement shall not be revoked and shall not expire until the recordation of the Notice of Completion of the Project. Included within this temporary construction easement is the right of ingress and egress of Grantee, its agents, employees, and contractors for warranty repairs and the correction of defects in the work within the first year following completion of construction. This right during the one-year

Exhibit C

warranty period survives the expiration of this easement.

- 4. Compensation under this temporary construction easement covers the construction period estimated to be 4 (four) months of construction, together with the one-year warranty period. In the event that construction of the Project is not completed within 4 (four) months of commencement of construction, Grantor shall be entitled to additional compensation as follows: For each month thereafter, the sum of \$26.25 (Twenty Six Dollars and Twenty-Five Cents) monthly will be paid to Grantor, until construction is completed.
- 5. Grantee agrees to indemnify and hold harmless Grantor from and against any liability arising out of the entry onto the property by Grantee or its agents, employees, and contractors during the term of this temporary construction easement. In the event of property damage, Grantee, at its sole option, may either repair the damage or pay the estimated costs for the repair.

County will use federal/state/local funds for the acquisition of the land rights for this Project. County has entered into a Master Agreement, Administering Agency – State Agreement for Federal Aid Projects, Agreement No. 03-5925R, effective February 14, 2007. County has agreed to comply with the terms and conditions of that Agreement, which include compliance with all Fair Employment Practices and with all Nondiscrimination Assurances as are contained in said Master Agreement

TO HAVE AND TO HOLD said lands and interests therein unto COUNTY OF EL DORADO and its successors forever, subject, however, to the covenant, conditions, restrictions and reservations herein contained as follows, which will remain in effect for the period during which the real property or structures are used for a purpose for which federal financial assistance is extended or for another purpose involving the provision of similar services or benefits and shall be binding on COUNTY OF EL DORADO, its successors and assigns.

COUNTY OF EL DORADO, does hereby covenant and agree as a covenant running with the land for itself, successors and assigns, that:

- (a) no person shall on the grounds of race, color, sex, national origin, religion, age or disability, be excluded from participation in, be denied the benefits of, or be otherwise subjected to discrimination with regard to any facility located wholly or in part on, over, or under such lands hereby conveyed; and
- (b) COUNTY OF EL DORADO shall use the lands and interests in land so conveyed, in compliance with all requirements imposed by or pursuant to Title 49, Code of Federal Regulations, Department of Transportation, Subtitle A, Office of the Secretary, Part 21, Non-discrimination in federally-assisted programs of the Department of Transportation – Effectuation of Title VI of the Civil Rights Act of 1964, and as Regulations may be amended; and

Exhibit C

(c) in the event of breach of any of the above-mentioned nondiscrimination conditions, and only after determination that it is necessary in order to effectuate the purposes of Title VI of the Civil Rights Act of 1964, the U.S. Department of Transportation shall have a right to re-enter said lands and facilities on said land, and the abovedescribed land and facilities shall thereon revert to and vest in and become the absolute property of the U.S. Department of Transportation and its assigns as such interest existed upon COUNTY OF EL DORADO's acquisition.

GRANTOR: N	TOR: MICHAEL HAWES, AN UNMARRIED MAN	
Michael Hawes	Date:	
Mondonnawo		
	(All signatures must be acknowledged by a Notary Public)	

Exhibit 'A'

All that certain real property situate in the West One-Half of Section 19, Township 11 North, Range 9 East, M.D.M., El Dorado County, State of California, being a portion of Tract B of that particular Record of Survey filed in Book 12 of Surveys at Page 85, official records said county and state being more particularly described as follows:

Tract 1:

Beginning in the southwesterly line of said Tract B from which the southeast corner thereof bears along said line the following three (3) courses; 1) South 42° 03' 18" East 22.16 feet, 2) South 27° 36' 58" East 64.51 feet and 3) South 42° 30' 07" East 1654.96 feet; thence from said POINT OF BEGINNING along said line North 42° 03' 18" West 10.23 feet; thence leaving said line North 05° 24' 26" East 64.71 feet, thence North 10° 40' 19" East 71.79 feet; thence South 73° 24' 48" East 10.05 feet; thence South 10° 40' 19" West 70.47 feet; thence South 07° 22' 47" West 71.04 feet to the POINT OF BEGINNING, containing 1310 square feet or 0.03 acres more or less.

Together with:

Tract 2:

Beginning in the southwesterly line of said Tract B from which the southeast corner thereof bears South 42° 30' 07" East 1625.28 feet; thence from said POINT OF BEGINNING along said line North 42° 30' 07" West 23.30 feet; thence leaving said line North 04° 04' 12" East 110.73 feet to northeasterly line of said Tract B; thence leaving said line South 11° 49' 28" East 40.82 feet; thence South 02° 19' 10" East 49.14 feet; thence South 03° 39' 57" West 38.64 feet to the POINT OF BEGINNING, containing 1412 square feet or 0.03 acres more or less. See Exhibit 'B', attached hereto and made a part hereof.

End of Description

The basis of bearing for this description is grid north. All distances shown are grid distances. Divide distances by 0.999888 to obtain ground distances.

The purpose of this description is to describe those portions of said Tract as a temporary easement for construction purposes.

Loren A. Massaro

P.L.S. 8117

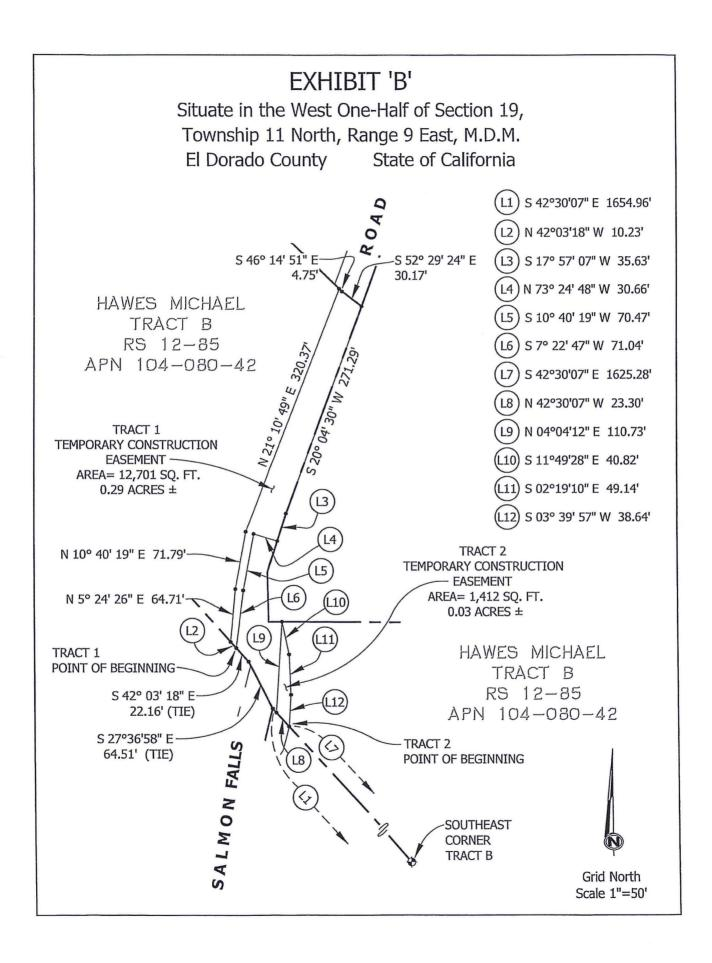
Associate Land Surveyor, Transportation Division

El Dorado County Dated: 02.11.2013

1 of 1

No. 8117

Exp. 12-31-14



CALIFORNIA ALL-PURPOSE ACKNOWLEDGMENT CIVIL CODE § 1189

	2/6/6/6/6/6/6/6/6/6/6/6/6/6/6/6/6/6/6/6
State of California County of Placer	
On November 7, 14 before me,	Jeannette Lyon, Notary Publi
personally appeared <u>Michael</u>	Name(s) of Signer(s)
JEANNETTE LYON Commission # 2081065 Notary Public - California El Dorado County My Comm. Expires Sep 8, 2018	who proved to me on the basis of satisfactory evidence to be the person whose name is subscribed to the within instrument and acknowledged to me that he/she/they executed the same in his/her/their authorized capacity) and that by his/her/their signature on the instrument the person acted, executed the instrument. I certify under PENALTY OF PERJURY under the laws
	of the State of California that the foregoing paragraph is true and correct. WITNESS my hand and official seal.
Place Notary Seal Above	Signature of Notary Public
Though this section is optional, completin	og this information can deter alteration of the document or of this form to an unintended document.
Description of Attached Document Title or Type of Document: FASLMCN Number of Pages: 20 Signer(s) Other Capacity(test) Claimed by Signer(s)	+ Aquisitiov Document Date: 11/7/2014 Pent Than Named Above:
Capacity(test) Claimed by Signer(st) Signer's Name: MIChael House Corporate Officer / Title(s): Partner — Dimited General Individual Attorney in Fact Guardian or Conservat Other:	Other:
Signer Is Representing: Self	Signer Is Representing:

14-1562 B 21 of 34

RECORDING REQUESTED BY AND WHEN RECORDED MAIL TO:
County of El Dorado
Board of Supervisors
330 Fair Lane
Placerville, CA 95667

APN 104-080-42 MICHAEL HAWES

Mail Tax Statements to above. Exempt from Documentary Tax Transfer Per Revenue and Taxation Code 11922 Above section for Recorder's use

GRANT OF ROAD AND PUBLIC UTILITIES EASEMENT

FOR VALUABLE CONSIDERATION, receipt of which is hereby acknowledged, MICHAEL HAWES, AN UNMARRIED MAN, hereinafter referred to as "Grantor", grant to the COUNTY OF EL DORADO, a political subdivision of the State of California, a road and public utilities easement, over, under, upon, and across a portion of all that certain real property situated in the unincorporated area of the County of El Dorado, State of California,

DESCRIBED IN EXHIBIT "A" AND DEPICTED IN EXHIBIT "B" ATTACHED HERETO AND MADE A PART HEREOF, WHICH DESCRIPTION IS BY THIS REFERENCE INCORPORATED HEREIN.

Said road and public utility easement shall include rights of way for road, drainage, slope, water, sewer and gas, and for poles, guy wires, anchors, overhead and underground wires and conduits for electrical, telephone and television cable services, with the right to trim and remove trees, tree limbs, and brush, together with any and all appurtenances appertaining thereto, over, under and across said parcel.

TO HAVE AND TO HOLD said lands and interests therein unto COUNTY OF EL DORADO and its successors forever, subject, however, to the covenant, conditions and restrictions and reservations herein contained as follows, which shall remain in effect for the period during which the real property or structures are used for a purpose for which federal financial assistance is extended or for another purpose involving the provision of similar services or benefits and shall be binding on COUNTY OF EL DORADO, its successors and assigns.

COUNTY OF EL DORADO, does hereby covenant and agree as a covenant running the land for itself, successors and assigns, that

- (a) No person shall on the grounds of race, color, sex, national origin, religion, age or disability, be excluded from participation in, be denied the benefits of, or be otherwise subjected to discrimination with regard to any facility located wholly or in part on, over, or under such lands hereby conveyed; and
- (b) COUNTY OF EL DORADO shall use the lands and interests in land so conveyed, in compliance with all requirements imposed by or pursuant to Title 49, Code of Federal Regulations, Department of Transportation, Subtitle A, Office of the Secretary, Part 21, Non-discrimination in federally assisted programs of the Department of Transportation – Effectuation of Title VI of the Civil Rights Act of 1964, and as Regulations may be amended; and
- (c) In the event of breach of any of the above mentioned nondiscrimination conditions, and only after determination that it is necessary in order to effectuate the purposes of Title VI of the Civil Rights Act of 1964. The US Department of Transportation shall have a right to re-enter said lands and facilities on said land, and the above-described land and facilities shall thereon revert to and vest in and become the absolute property of the U.S. Department of Transportation and its assigns as such interest existed upon COUNTY OF EL DORADO'S acquisition.

GRANTOR: MICHAEL HAWES, AN UNMARRIED MAN			
		Date:	11/5/14
	Michael Hawes		

(All signatures must be acknowledged by a Notary Public)

Exhibit 'A'

All that certain real property situate in the West One-Half of Section 19, Township 11 North, Range 9 East, M.D.M., El Dorado County, State of California, being a portion of Tract B of that particular Record of Survey filed in Book 12 of Surveys at Page 85, official records said county and state being more particularly described as follows:

Beginning in the southwesterly line of said Tract B from which the southeasterly corner thereof bears South 42° 30′ 07″ East 1648.58 feet; thence from said POINT OF BEGINNING along said southwesterly line North 42° 30′ 07″ West 6.37 feet; thence North 27° 36′ 58″ West 64.51 feet; thence North 42° 03′ 18″ West 22.16 feet; thence leaving said line North 07° 22′ 47″ East 71.04 feet; thence North 10° 40′ 19″ East 70.47 feet; thence South 73° 24′ 48″ East 30.66 feet to the northeasterly line of said Tract B; thence along said line South 17° 57′ 07″ West 40.21 feet; thence South 01° 18′ 53″ East 60.49 feet; thence South 89° 41′ 33″ East 16.37 feet; thence leaving said line South 04° 04′ 12″ West 110.73 feet to the POINT OF BEGINNING, containing 6873 square feet or 0.16 acres more or less. See Exhibit 'B', attached hereto and made a part hereof.

End of Description

The basis of bearing for this description is grid north. All distances shown are grid distances. Divide distances by 0.999888 to obtain ground distances.

The purpose of this description is to describe that portion of said Tract as an easement for road and public utilities purposes.

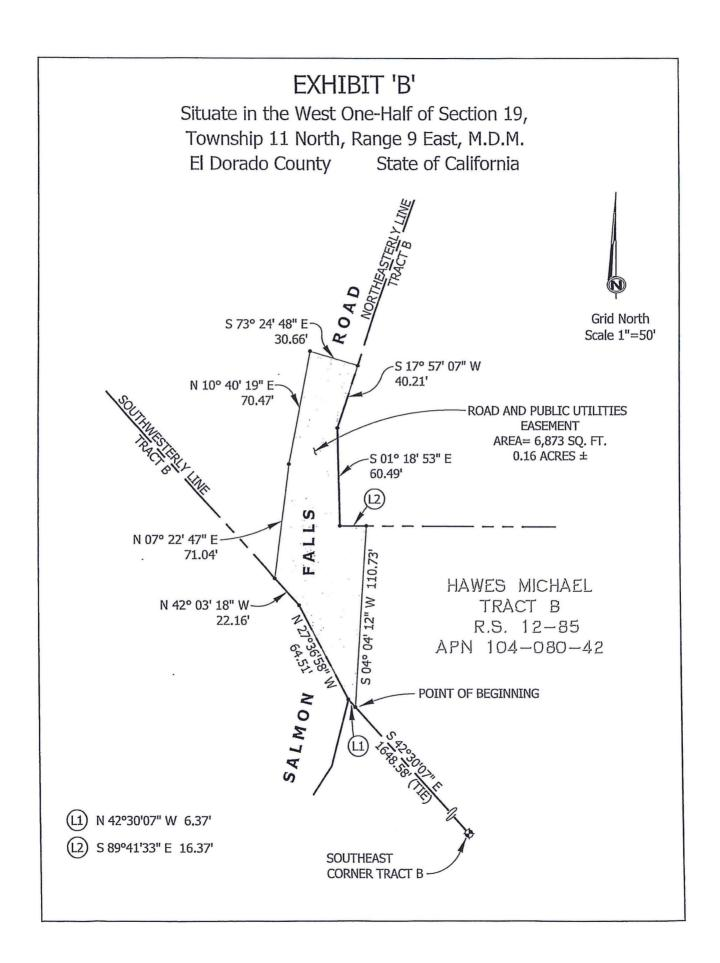
Loren A. Massaro P.L.S. 8117

Associate Land Surveyor Transportation Division El Dorado County

Dated: 02.11.2012

1 of 1

No. 8117 Exp. 12-31-14



CALIFORNIA ALL-PURPOSE ACKNOWLEDGMENT CIVIL CODE § 1189 State of California County of Placer Jeannette Lyon Name and Title of the Officer personally appeared Name(s) of Signer(s) who proved to me on the basis of satisfactory evidence to be the person whose name ware subscribed to the within instrument and acknowledged to me that (he/she/they executed the same in JEANNETTE LYON his/her/their authorized capacity(ies), and that by Commission # 2081065 his/her/their signature on the instrument the Notary Public - California person(s), or the entity upon behalf of which the **El Dorado County** person(s) acted, executed the instrument. Comm. Expires Sep 8, I certify under PENALTY OF PERJURY under the laws of the State of California that the foregoing paragraph is true and correct. WITNESS my hand and official seal. Place Notary Seal Above Signature Signature of Notary Public OPTIONAL Though this section is optional, completing this information can deter alteration of the document or fraudulent reattachment of this form to an unintended document. **Description of Attached Document** Title or Type of Document: (7 Document Date:

© 2013 National Notary Association • www.NationalNotary.org • 1-800-US NOTARY (1-800-876-6827) Item #5907

Signer's Name:

Individual

☐ Trustee

Other:

[] Corporate Officer

Partner — Limited

Signer Is Representing:

Title(s):

Attorney in Fact

General

Guardian or Conservator

Number of Pages:

☐ Partner -

☐ Trustee☐ Other:

□ Individual

Capacity(ies) Claimed by Signer(s)

Limited General

Attorney in Fact

Guardian or Conservator

Signer's Name: Michael

Signer Is Representing:

RECORDING REQUESTED BY AND WHEN RECORDED RETURN TO:

County of El Dorado Board of Supervisors 330 Fair Lane Placerville, CA 95667

APN: 104-080-42 MICHAEL HAWES

Above section for Recorder's use

CERTIFICATE OF ACCEPTANCE

This is to certify that the interest in real property conveyed by the Grant of Road and Public Utilities Easement dated, 2014 from MICHAEL HAWES, AN UNMARRIED MAN, to the County of El Dorado, a political subdivision of the State of California, is hereby accepted by order of the County of El Dorado Board of Supervisors and the Grantee consents to the recordation thereof by its duly authorized officer.		
Dated thisday of	, 2014.	
	COUNTY OF EL DORADO	
	By: Chairman of the Board Board of Supervisors	
ATTEST:		
Clerk of the Board of Supervisors	S	
By:		

RECORDING REQUESTED BY AND WHEN RECORDED MAIL TO:

County of El Dorado Board of Supervisors 330 Fair Lane Placerville, CA 95667

APN: 104-080-42 MICHAEL HAWES

SPACE ABOVE THIS LINE FOR RECORDERS USE ONLY

GRANT OF TEMPORARY CONSTRUCTION EASEMENT

MICHAEL HAWES, AN UNMARRIED MAN, hereinafter referred to as "Grantor," grant to the COUNTY OF EL DORADO, a political subdivision of the State of California, hereinafter referred to as "Grantee," a temporary construction easement over, upon, and across a portion of that real property in the unincorporated area of the County of El Dorado, State of California, described as:

See Exhibits A and B attached hereto and made a part hereof.

This temporary construction easement is granted under the express conditions listed below:

- 1. In consideration of \$105.00 (One Hundred Five Dollars, exactly) and other good and valuable consideration, the receipt and sufficiency of which is hereby acknowledged, Grantor does hereby grant to Grantee an easement for temporary construction over and across those identified portions of the Grantor parcel.
- 2. Grantor represents and warrants that he is the owner of the property described in Exhibit A and depicted on the map in Exhibit B attached hereto and made a part hereof, and that Grantor has the exclusive right to grant the temporary construction easement.
- 3. This temporary construction easement is necessary for the purpose of constructing the Salmon Falls Road at Glenesk Lane Realignment Project #73362 (Project). Specifically, this temporary construction easement shall allow Grantee or its agents, employees, and contractors the right of ingress and egress as may be reasonably necessary for construction purposes, inclusive of such repairs, replacements, and removals as may be from time to time required as well as for other purposes incidental to construction of the project, including any staging, stockpiling, and parking of construction vehicles or equipment. This temporary construction easement shall not be revoked and shall not expire until the recordation of the Notice of Completion of the Project. Included within this temporary construction easement is the right of ingress and egress of Grantee, its agents, employees, and contractors for warranty repairs and the correction of defects in the work within the first year following completion of construction. This right during the one-year warranty period survives the expiration of this easement.

- 4. Compensation under this temporary construction easement covers the construction period estimated to be 4 (four) months of construction, together with the one-year warranty period. In the event that construction of the Project is not completed within 4 (four) months of commencement of construction, Grantor shall be entitled to additional compensation as follows: For each month thereafter, the sum of \$26.25 (Twenty Six Dollars and Twenty-Five Cents) monthly will be paid to Grantor, until construction is completed.
- 5. Grantee agrees to indemnify and hold harmless Grantor from and against any liability arising out of the entry onto the property by Grantee or its agents, employees, and contractors during the term of this temporary construction easement. In the event of property damage, Grantee, at its sole option, may either repair the damage or pay the estimated costs for the repair.

County will use federal/state/local funds for the acquisition of the land rights for this Project. County has entered into a Master Agreement, Administering Agency – State Agreement for Federal Aid Projects, Agreement No. 03-5925R, effective February 14, 2007. County has agreed to comply with the terms and conditions of that Agreement, which include compliance with all Fair Employment Practices and with all Nondiscrimination Assurances as are contained in said Master Agreement

TO HAVE AND TO HOLD said lands and interests therein unto COUNTY OF EL DORADO and its successors forever, subject, however, to the covenant, conditions, restrictions and reservations herein contained as follows, which will remain in effect for the period during which the real property or structures are used for a purpose for which federal financial assistance is extended or for another purpose involving the provision of similar services or benefits and shall be binding on COUNTY OF EL DORADO, its successors and assigns.

COUNTY OF EL DORADO, does hereby covenant and agree as a covenant running with the land for itself, successors and assigns, that:

- (a) no person shall on the grounds of race, color, sex, national origin, religion, age or disability, be excluded from participation in, be denied the benefits of, or be otherwise subjected to discrimination with regard to any facility located wholly or in part on, over, or under such lands hereby conveyed; and
- (b) COUNTY OF EL DORADO shall use the lands and interests in land so conveyed, in compliance with all requirements imposed by or pursuant to Title 49, Code of Federal Regulations, Department of Transportation, Subtitle A, Office of the Secretary, Part 21, Non-discrimination in federally-assisted programs of the Department of Transportation – Effectuation of Title VI of the Civil Rights Act of 1964, and as Regulations may be amended; and
- (c) in the event of breach of any of the above-mentioned nondiscrimination conditions, and only after determination that it is necessary in order to effectuate the purposes

of Title VI of the Civil Rights Act of 1964, the U.S. Department of Transportation shall have a right to re-enter said lands and facilities on said land, and the above-described land and facilities shall thereon revert to and vest in and become the absolute property of the U.S. Department of Transportation and its assigns as such interest existed upon COUNTY OF EL DORADO's acquisition.

GRANTOR: MICHAEL HAWES, AN UNMARRI	IED MAN	
/ \///////////////////////////////////		
[[[[] [] [] [] [] [] [] [] [Date: _	11/5/14
Michael Hawes		

(All signatures must be acknowledged by a Notary Public)

Exhibit 'A'

All that certain real property situate in the West One-Half of Section 19, Township 11 North, Range 9 East, M.D.M., El Dorado County, State of California, being a portion of Tract B of that particular Record of Survey filed in Book 12 of Surveys at Page 85, official records said county and state being more particularly described as follows:

Tract 1:

Beginning in the southwesterly line of said Tract B from which the southeast corner thereof bears along said line the following three (3) courses; 1) South 42° 03' 18" East 22.16 feet, 2) South 27° 36' 58" East 64.51 feet and 3) South 42° 30' 07" East 1654.96 feet; thence from said POINT OF BEGINNING along said line North 42° 03' 18" West 10.23 feet; thence leaving said line North 05° 24' 26" East 64.71 feet, thence North 10° 40' 19" East 71.79 feet; thence South 73° 24' 48" East 10.05 feet; thence South 10° 40' 19" West 70.47 feet; thence South 07° 22' 47" West 71.04 feet to the POINT OF BEGINNING, containing 1310 square feet or 0.03 acres more or less.

Together with:

Tract 2:

Beginning in the southwesterly line of said Tract B from which the southeast corner thereof bears South 42° 30' 07" East 1625.28 feet; thence from said POINT OF BEGINNING along said line North 42° 30' 07" West 23.30 feet; thence leaving said line North 04° 04' 12" East 110.73 feet to northeasterly line of said Tract B; thence leaving said line South 11° 49' 28" East 40.82 feet; thence South 02° 19' 10" East 49.14 feet; thence South 03° 39' 57" West 38.64 feet to the POINT OF BEGINNING, containing 1412 square feet or 0.03 acres more or less. See Exhibit 'B', attached hereto and made a part hereof.

End of Description

The basis of bearing for this description is grid north. All distances shown are grid distances. Divide distances by 0.999888 to obtain ground distances.

The purpose of this description is to describe those portions of said Tract as a temporary easement for construction purposes.

Loren A. Massaro

P.L.S. 8117

Associate Land Surveyor, Transportation Division

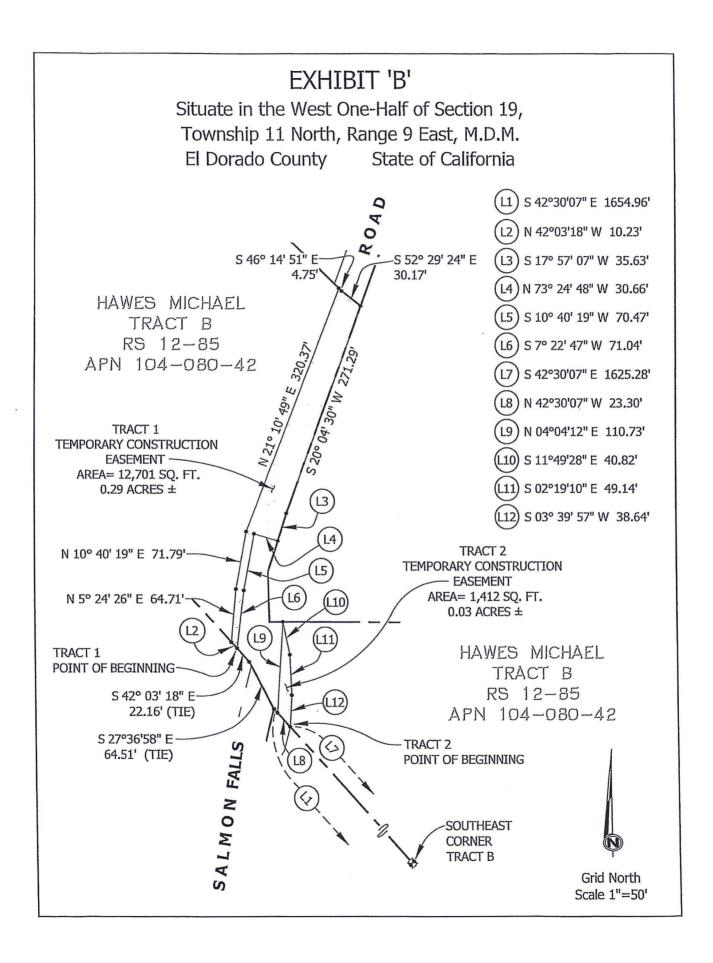
El Dorado County

Dated: 02.11.2013

1 of 1

No. 8117

Exp. 12-31-14



CALIFORNIA ALL-PURPOSE ACKNOWLEDGMENT CIVIL CODE § 1189

\\\\\\\\\\\\\\\\\\\\\\\\\\\\\\\\\\\\\\	\\(\alpha\al
State of California	}
County of Placer	
On Nov. 7, 2014 before me,	Teannette Lyon, Notary Public Name and Fittle of the Officer
personally appeared Michael He	iwes
	Name(s) of Signer(s)
·	
Commission # 2081065 Notary Public - California El Dorado County	who proved to me on the basis of satisfactory evidence to be the person whose name solve subscribed to the within instrument and acknowledged to me that he she/they executed the same in his/her/their authorized capacity has, and that by his/her/their signature on the instrument the person or the entity upon behalf of which the person acted, executed the instrument.
My Comm. Expires Sep 8, 2018	I certify under PENALTY OF PERJURY under the laws of the State of California that the foregoing paragraph is true and correct.
Place Notary Seal Above	Signature: Signature of Notary Public
Though this section is optional, completing this	TIONAL atteration of the document or some form to an unintended document.
Description of Attached Document	
Title or Type of Document: Grant of To Number of Pages: 5 Signer's Other Tha	emporany Document Date: 1172014
Capacity(ies) Claimed by Signer(s)	
Signer's Name: Michael Hawes	
☐ Corporate Officer — Title(s): ☐ Partner — ☐ Limited ☐ General	☐ Corporate Officer — Title(s):
☐ Individual ☐ Attorney in Fact	
☐ Individual	
Signer Is Representing: Self	Signer Is Representing:

© 2013 National Notary Association • www.NationalNotary.org • 1-800-US.NOTARY (1-800-876-6827) Item #5907

RECORDING REQUESTED BY AND WHEN RECORDED RETURN TO:

County of El Dorado Board of Supervisors 330 Fair Lane Placerville, CA 95667

APN: 104-080-42 MICHAEL HAWES

Above section for Recorder's use

CERTIFICATE OF ACCEPTANCE

This is to certify that the interest in real property conveyed by the Gran of Temporary Construction Easement dated, 2014 from MICHAEL HAWES, AN UNMARRIED MAN, to the County of El Dorado, a colitical subdivision of the State of California, is hereby accepted by order the County of El Dorado Board of Supervisors and the Grantee consents to the recordation thereof by its duly authorized officer.		
Dated thisday of	, 2014.	
	COUNTY OF EL DORADO	
	By: Chairman of the Board Board of Supervisors	
ATTEST:		
Clerk of the Board of Supervisors		
By:		