

2014 CAPITAL IMPROVEMENT PROGRAM AND TRANSPORTATION WORK PLAN

EL DORADO COUNTY COMMUNITY DEVELOPMENT AGENCY

May 13, 2014

Legistar #14-0141

14-0141 2H 1 of 31

AGENDA





14-0141 2H 2 of 31

PARALLEL CIP PROCESSES:

2014 ANNUAL CIP BOOK ADOPTION

Completion: June 2014

FIVE-YEAR MAJOR CIP UPDATE

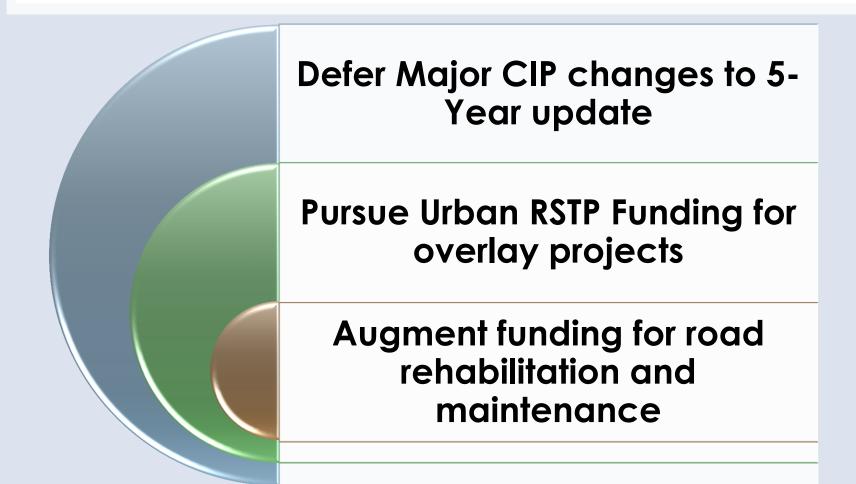
Ongoing



2014 CIP Budget Workshop

14-0141 2H 3 of 31

GOALS FOR 2014 CIP





14-0141 2H 4 of 31

CIP CHANGES

Cost or schedule changes to 2014 CIP are included in Attachment 28

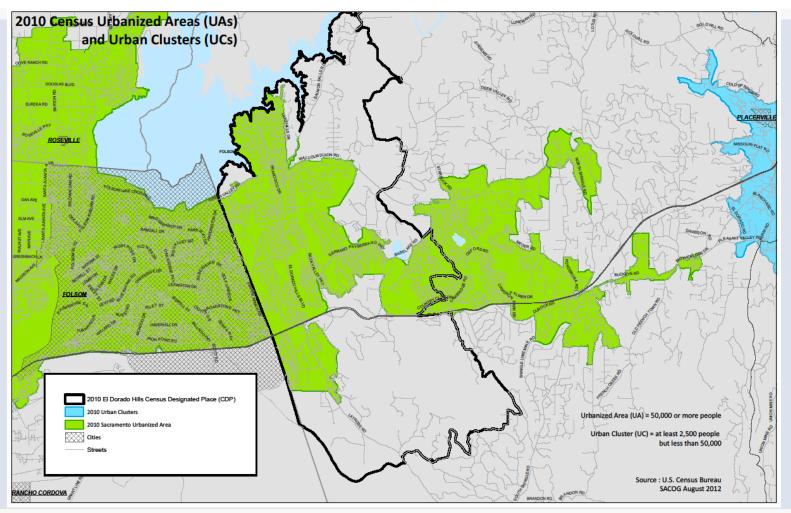
Proposed CMAQ grant funded bike path/lane project:

 El Dorado Trail – Missouri Flat Road Bike/Pedestrian Overcrossing project



14-0141 2H 5 of 31

URBAN RSTP AREA PRIOR TO ADJUSTMENT

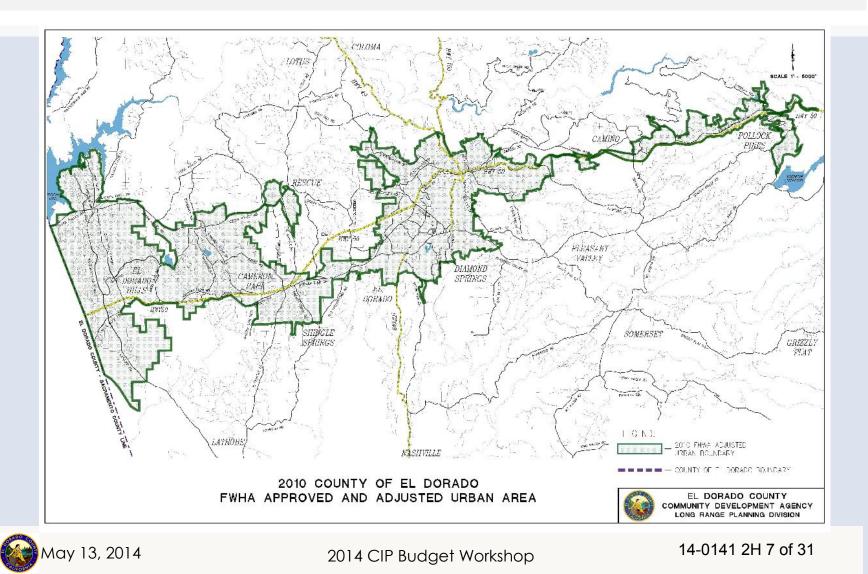


May 13, 2014

2014 CIP Budget Workshop

14-0141 2H 6 of 31

ADJUSTED URBAN AREA



BASS LAKE ROAD FROM OLD SIENNA RIDGE ROAD TO PARKDALE LANE



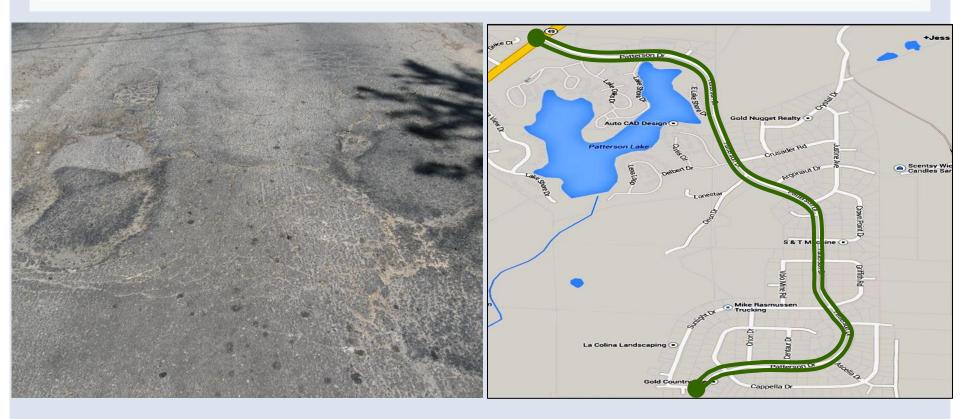
Estimated cost: \$900,000



2014 CIP Budget Workshop

14-0141 2H 8 of 31

PATTERSON DRIVE FROM STATE ROUTE 49 TO SOLSTICE CIRCLE




Estimated cost: \$600,000

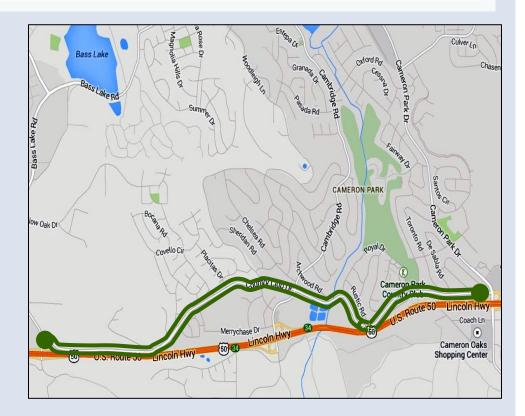


2014 CIP Budget Workshop

14-0141 2H 9 of 31

COUNTRY CLUB DRIVE FROM CAMBRIDGE ROAD TO EAST LOS SANTOS DRIVE





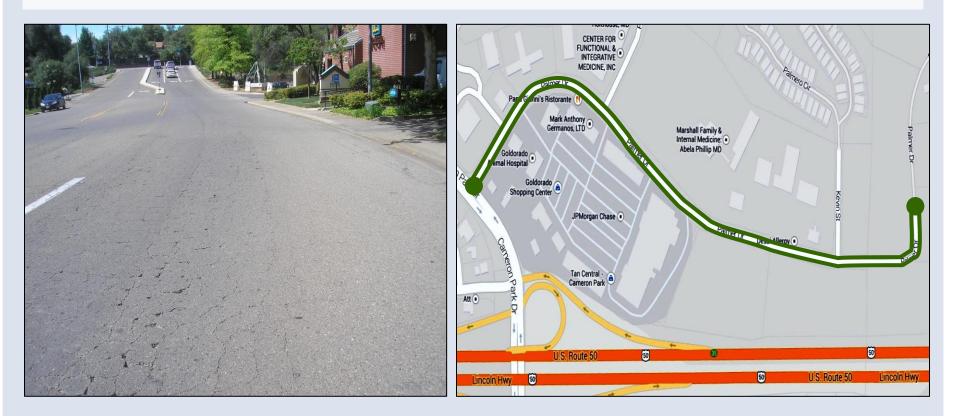
Estimated cost: \$650,000



2014 CIP Budget Workshop

14-0141 2H 10 of 31

PALMER DRIVE FROM CAMERON PARK DRIVE TO PALMERO CIRCLE



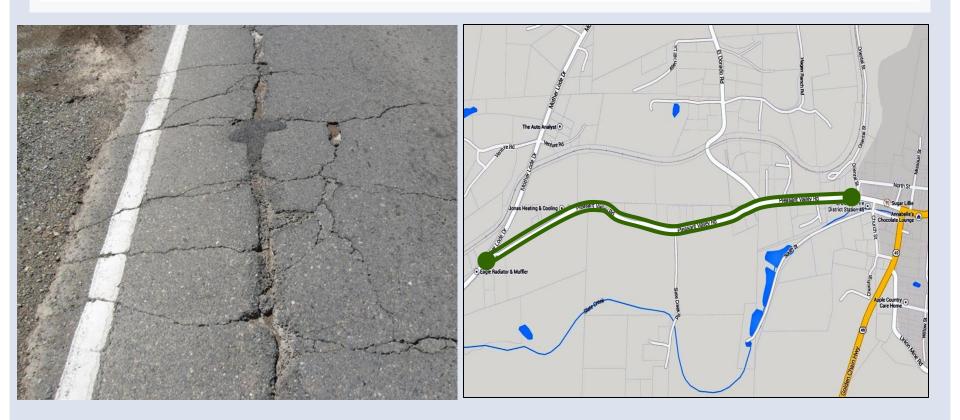
Estimated cost: \$400,000



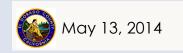
2014 CIP Budget Workshop

14-0141 2H 11 of 31

PLEASANT VALLEY ROAD FROM THE MOTHER LODE "Y" TO 200' WEST OF ORIENTAL STREET



Estimated cost: \$650,000



2014 CIP Budget Workshop

14-0141 2H 12 of 31

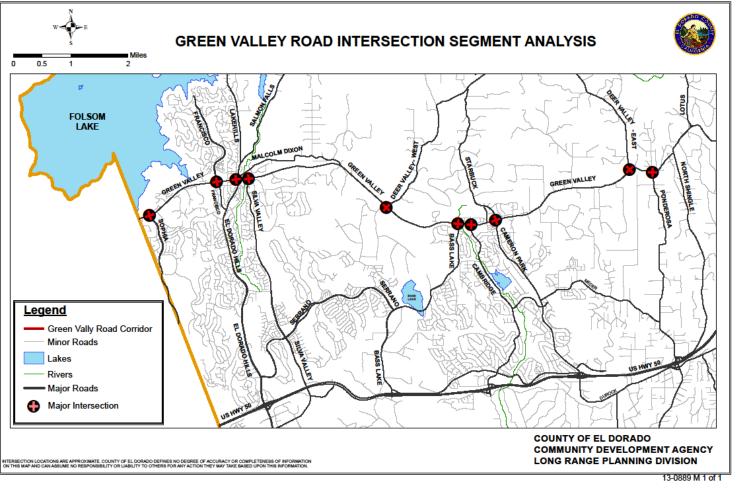
STAFF RECOMMENDS

Staff recommends the Board direct the CDA to pursue Urban RSTP funding for the overlay projects in priority order as follows:

Rank	Road Name	Start Location	End Location	ADT	PCI	Length (miles)	Estimated Project Cost
1	Bass Lake Road	Old Sienna Ridge	Parkdale Lane	5585	53	1.95	\$900,000
2	Patterson Drive	State Route 49	Solstice Circle	4107	46	0.95	\$600,000
3	Country Club Drive	Cambridge Road	East Los Santos Drive	4074	37	1.50	\$650,000
4	Palmer Drive	Cameron Park Drive	Palmero Circle	8336	41	0.46	\$400,000
5	Pleasant Valley Road	Mother Lode (Y)	200' west of Oriental Street	9104	49	1.14	\$650,000



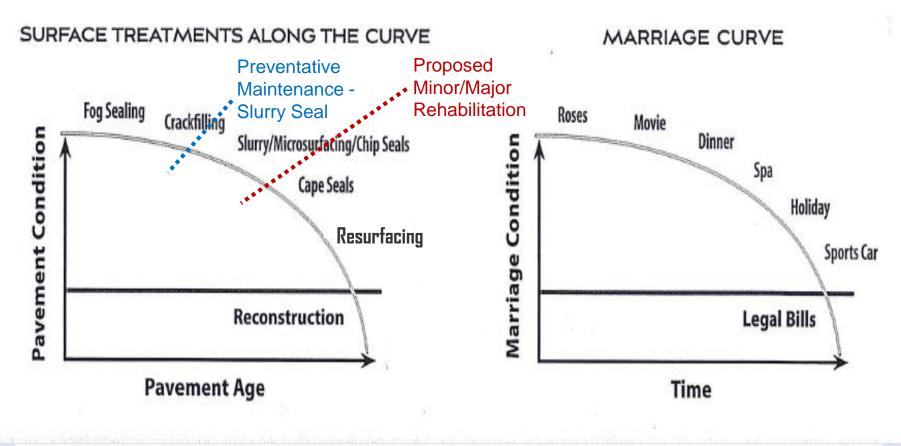
GREEN VALLEY ROAD CORRIDOR





14-0141 2H 14 of 31

ROAD MAINTENANCE

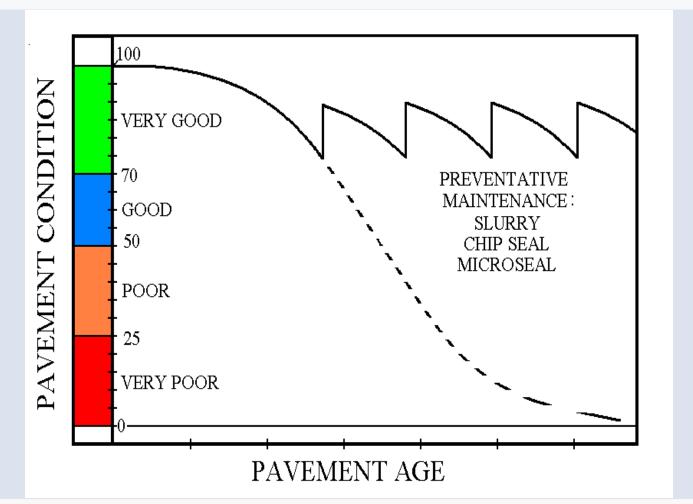




2014 CIP Budget Workshop

14-0141 2H 15 of 31

PREVENTIVE MAINTENANCE – PCI*



May 13, 2014

14-0141 2H 16 of 31

*Pavement

condition

index

REHABILITATION PROCESS: CAMBRIDGE ROAD AT KATO COURT



Before Rehabilitation*





Before Chip Seal & Slurry Seal



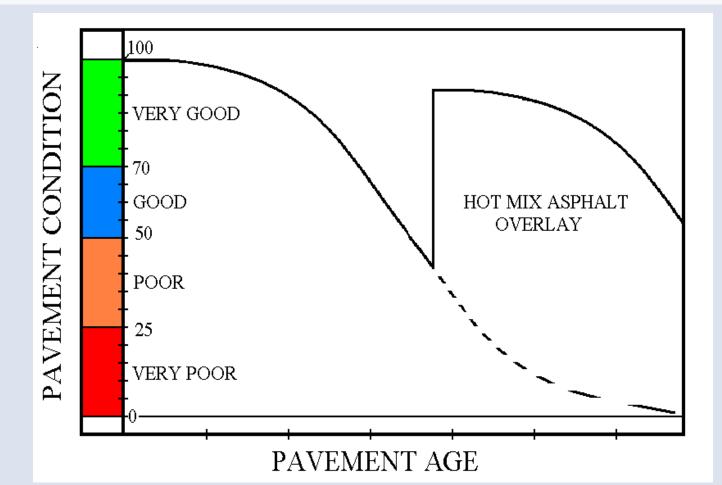
After Rehabilitation* After Chip Seal & Slurry Seal *pavement failure repairs, ditching and brushing



2014 CIP Budget Workshop

14-0141 2H 17 of 31

OVERLAY - PCI






May 13, 2014

2014 CIP Budget Workshop

14-0141 2H 18 of 31

EXISTING CONDITIONS OF TAHOE CORP PROJECTS

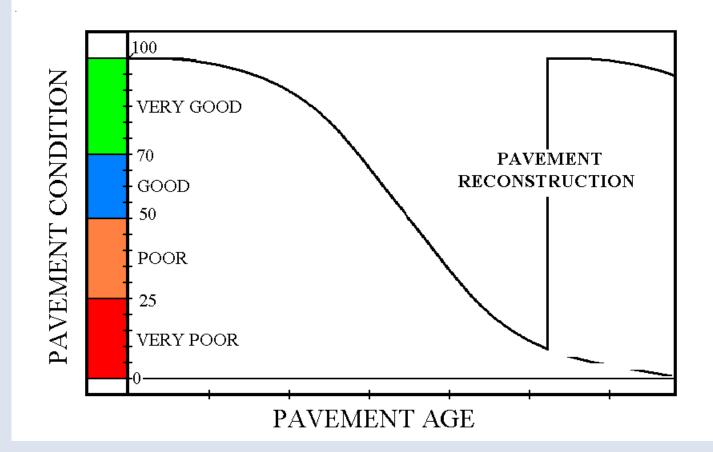




2014 CIP Budget Workshop

14-0141 2H 19 of 31

ROAD RECONSTRUCTION - PCI





May 13, 2014

2014 CIP Budget Workshop

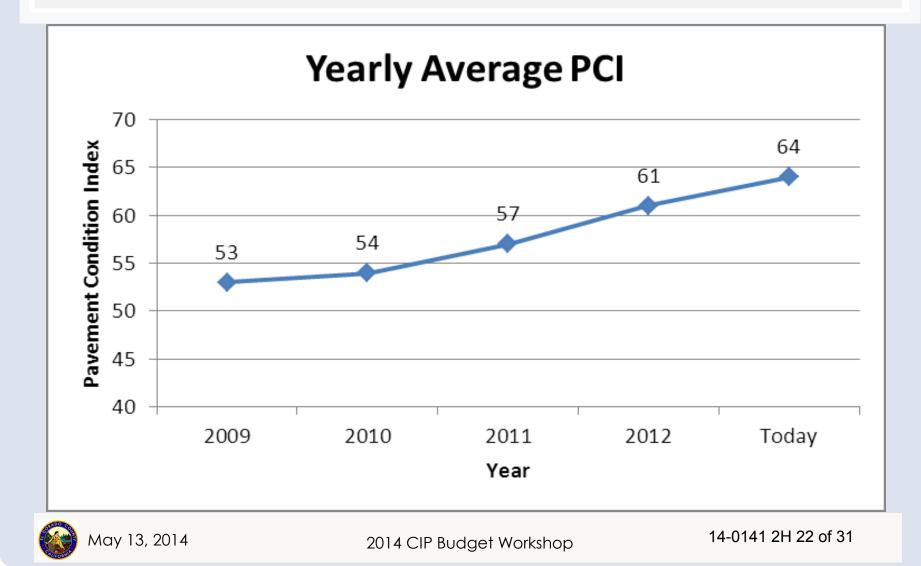
14-0141 2H 20 of 31

CURRENT ROAD INFRASTRUCTURE

PCI	# of Roadway Miles	Pavement Maintenance Needed
70 – 100	461 Miles	Preventive Maintenance
50 – 70	268 Miles	Minor Rehabilitation
25 - 50	255 Miles	Major Rehabilitation
0 - 25	46 Miles	Road Reconstruction



COUNTY ROAD YEARLY AVERAGE PCI



AREAS OF FOCUS





14-0141 2H 23 of 31

SIGN MAINTENANCE

REQUIRED

For FY 13/14, the Board approved \$291,576 in General Funds for Sign Maintenance.



In order to keep working towards the new MUTCD Standards, Transportation is requesting additional funding.



2014 CIP Budget Workshop

14-0141 2H 24 of 31

CORP PROJECT PRIORITIES

NEEDED

Project #	Road Name	Start Location	End Location	ADT	PCI	Length (mi)	Estimated Project Cost
	Black Bart Avenue	Pioneer Trail	Martin Avenue	4360	18	0.44	
1	Barbara Avenue	Martin Avenue	Lodi Avenue	3370	17	0.29	\$700,000
	Martin Avenue	Black Bart Avenue	Barbara Avenue	4360	43	0.2	
2*	Bass Lake Road	Old Sienna Ridge	Parkdale Lane	5585	53	1.95	\$900,000
3*	Patterson Drive	State Route 49	Solstice Circle	4107	46	0.95	\$600,000
4*	Country Club Drive	Cambridge Road	East Los Santos Drive	4074	37	1.50	\$650,000
5*	Palmer Drive	Cameron Park Drive	Palmero Circle	8336	41	0.46	\$400,000
6^	Pleasant Valley Road	Mother Lode (Y)	200' west of Oriental Street	9104	49	1.14	\$650,000
7	Marshall Road	State Route 49	1.3 miles north	3135	37	1.3	To be determined
8	Sly Park Road	Mormon Emigrant Trail	Pleasant Valley Road	2996	41	6.67	To be determined

* Projects eligible for Urban Regional Surface Transportation Program funds.



SLURRY SEAL

WANTED



Keeping our good roads good is the most cost effective way of preserving our entire roadway infrastructure.



May 13, 2014

2014 CIP Budget Workshop

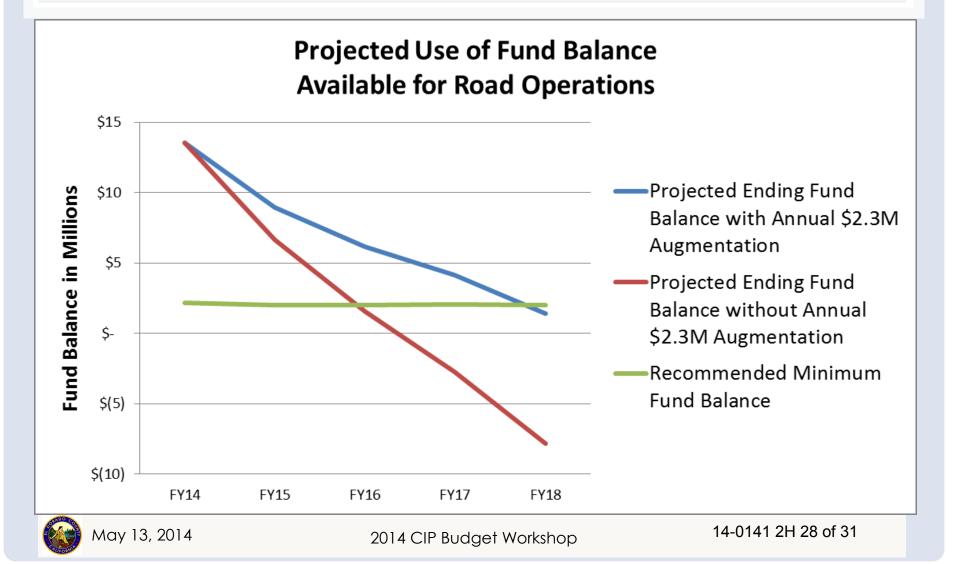
14-0141 2H 26 of 31





14-0141 2H 27 of 31

PROJECTED ROAD FUND BALANCE



FUNDING AUGMENTATION OPTIONS

Option A	on A Option B Option C Option D		Option E	
\$200,000 – Sign	\$200,000 – Sign	\$200,000 – Sign	\$200,000 – Sign	\$200,000 – Sign
Maintenance	Maintenance	Maintenance	Maintenance	Maintenance
	\$700,000 –	\$700,000 – CORP	\$700,000 – CORP	\$700,000 – CORP
	CORP Project in	Project in Tahoe	Project in Tahoe	Project in Tahoe
	Tahoe area*	area*	area*	area*
		\$100,000 – Slurry Seal	\$200,000 – Slurry Seal	\$300,000 – Slurry Seal
		\$200,000 – Major & Minor Rehabilitation	\$400,000 – Major & Minor Rehabilitation	\$600,000 – Major & Minor Rehabilitation
\$500,000 for	\$500,000 for	\$500,000 for	\$500,000 for	\$500,000 for
Standard	Standard	Standard	Standard	Standard
Roadway	Roadway	Roadway	Roadway	Roadway
Maintenance	Maintenance	Maintenance	Maintenance	Maintenance
Total:	Total:	Total:	Total:	Total:
\$700,000	\$1,400,000	\$1,700,000	\$2,000,000	\$2,300,000

* AC overlay of Black Bart Avenue, Barbara Avenue and Martin Avenue



STAFF RECOMMENDS:

- 1. Approve additions and changes to West Slope Road/Bridge CIP projects for inclusion in the 2014 CIP, as described in Attachment 2B.
- 2. Direct the CDA to pursue Urban RSTP funding for the overlay projects in priority order as shown in Table 1. Upon receipt of funding, grant staff permission to add the projects to the 2014 CIP.
- 3. Add the El Dorado Trail Missouri Flat Road Bike/Pedestrian Overcrossing to the 2014 CIP, upon receipt of CMAQ grant funding. If CMAQ funds are not received, staff will re-evaluate this project.
- 4. Approve Option E for proposed FY 2014/15 RMP funding augmentation of \$2,300,000 from the General Fund.



QUESTIONS AND NEXT STEPS

Next steps:

- Staff will incorporate direction from today's meeting, &
- Return to the Board for the CIP Book adoption scheduled in June 2014.



Questions?



2014 CIP Budget Workshop

14-0141 2H 31 of 31