Project#: 73360 Escrow#: 205-16522

EASEMENT ACQUISITION AGREEMENT FOR PUBLIC PURPOSES

This Agreement ("Agreement") is made by and between THE COUNTY OF EL DORADO,

a political subdivision of the State of California ("County"), and MICHAEL S. HOWARD, A

MARRIED MAN AS HIS SOLE AND SEPARATE PROPERTY, referred to herein as

("Seller"), with reference to the following facts:

RECITALS

A. Seller owns that certain real property located in an unincorporated area of El Dorado

County, California, a legal description of which is attached hereto, as Exhibit A (the

"Property").

B. County desires to purchase an interest in the Property as a Right of Way Easement,

as described and depicted in Exhibit B, and the exhibits thereto, and a Temporary

Construction Easement, as described and depicted in Exhibit C, and the exhibits

thereto, which are attached hereto and referred to hereinafter as "the Easements", on

the terms and conditions herein set forth.

NOW, THEREFORE, in consideration of the mutual covenants and conditions herein

contained, the parties hereto agree as follows:

AGREEMENT

1. ACQUISITION

Seller hereby agrees to sell to County, and County, upon approval by Board of

Supervisors, hereby agrees to acquire from Seller, the Easements, as described and

Seller MH

1

15-0158 B 1 of 35

Project#: 73360

Escrow#: 205-16522

depicted in the attached Exhibits B and C, and the exhibits thereto, which are attached

hereto and hereby incorporated by reference and made a part hereof.

2. JUST COMPENSATION

The just compensation for the Easements is in the amount of \$1,532.42 (One Thousand

Five Hundred Thirty Four Dollars and 42/100 Cents) for a Right of Way Easement and

\$36.96 (Thirty Six Dollars and 96/100 Cents) for a Temporary Construction Easement for a

combined total of \$1,600.00 (One Thousand Six Hundred Dollars, exactly, exactly) for

the Easements.

3. ESCROW

1 1 1

The acquisition of the Easements shall be consummated by means of Escrow No. 205-

16522 for APN 089-060-23 which has been opened at Placer Title Company ("Escrow

Holder"). This Agreement shall, to the extent possible, act as escrow instructions. The

parties shall execute all further escrow instructions required by Escrow Holder. All such

further escrow instructions, however, shall be consistent with this Agreement, which shall

control. The "Close of Escrow" is defined to be the recordation of the Easements. Seller

and County agree to deposit in escrow all instruments, documents, and writings identified

or reasonably required to close escrow. The escrow must be closed no later than April

30, 2015, unless the closing date is extended by mutual agreement of the parties pursuant

to the terms of this Agreement.

4. ESCROW AND OTHER FEES

County shall pay:

A. The Escrow Holder's fees; and

Seller MM

Project#: 73360 Escrow#: 205-16522

B. Recording fees, if applicable; and

C. The premium for the policy of title insurance, if applicable; and

D. Documentary transfer tax, if any; and

E. All costs of executing and delivering the Easement; and

F. All costs of any partial reconveyances of deeds of trust, if any.

5. TITLE

i t i L

Seller shall, by Grant of Easement, grant to County the Easements, free and clear of title

defects, liens, and encumbrances that would render the Easements unsuitable for its

intended purpose, as outlined herein.

6. AGREEMENT DECLARING RESTRICTIVE COVENANTS (ADRC)

Seller acknowledges that County will use federal/state/local funds for the acquisition of the

land rights for this Project. County has entered into a Master Agreement, Administering

Agency - State Agreement for Federal Aid Projects, Agreement No. 03-5925R, effective

February 14, 2007. County has agreed to comply with the terms and conditions of that

Agreement, which include compliance with all Fair Employment Practices and with all

Nondiscrimination Assurances as are contained in said Master Agreement, including the

addition of certain covenants as contained in the Grant Deed and Easements being

conveyed by Seller, and as shown in Exhibits B and C and the exhibits thereto, attached

hereto and incorporated by reference herein.

7. WARRANTIES

Seller warrants that:

A. Seller owns the Property free and clear of all liens, licenses, claims, encumbrances,

Seller MH

Project#: 73360

Escrow#: 205-16522

easements, and encroachments on the Property from adjacent properties,

encroachments by improvements on the Property onto adjacent properties, and

rights of way of any nature, not disclosed by the public record.

B. Seller has no knowledge of any pending litigation involving the Property.

C. Seller has no knowledge of any violations of, or notices concerning defects or

noncompliance with, any applicable code statute, regulation, or judicial order

pertaining to the Property.

D. All warranties, covenants, and other obligations described in this Agreement section

and elsewhere in this Agreement shall survive delivery of the Easements.

8. POSSESSION

It is agreed and confirmed by the parties hereto that notwithstanding other provisions in

this Agreement, the right to possession and use of the Easements by the County or

County's contractors or authorized agents, for the purpose of performing activities related

to and incidental to the construction of improvements Cold Springs Road Realignment

Project, #73360, inclusive of the right to remove and dispose of any existing

improvements, shall commence upon the last date of execution of this Agreement by

Seller and County. The amount of the just compensation shown in Section 2 herein

includes, but is not limited to, full payment for such possession and use, including

damages, if any, from said date.

9. WAIVER OF AND RELEASE OF CLAIMS

This Agreement is full consideration for all claims and damage that Seller may have

relating to the public project for which the Easements are conveyed and purchased, and

Seller MM

Project#: 73360 Escrow#: 205-16522

Seller hereby waives any and all claims of Seller relating to said project that may exist on

the date of this Agreement.

10. COUNTERPARTS

This Agreement may be executed in one or more counterparts, each of which shall be an

original and all of which together shall constitute one and the same instrument.

11. REAL ESTATE BROKER

Seller has not employed a broker or sales agent in connection with the sale of the

Easement, and Seller shall indemnify, defend and hold the County free and harmless from

any action or claim arising out of a claimed agreement by Seller to pay any commission or

other compensation to any broker or sales agent in connection with this transaction.

12. ITEMS TO BE DELIVERED AT CLOSE OF ESCROW

A. Seller shall execute and deliver to Escrow Holder the Easements prior to the Close

of Escrow, for delivery to the County at Close of Escrow.

B. County shall deliver to Escrow Holder prior to the Close of Escrow, for delivery or

disbursement at Close of Escrow, funds in an amount equal to those shown in

Section 2, together with County's Certificate of Acceptance to be attached to and

recorded with the Easements.

C. Escrow Holder shall:

(i) Record the Easements described and depicted in Exhibits B and C, and

the exhibits thereto, together with County's Certificate of Acceptance.

(ii) Deliver the just compensation to Seller.

13. TIME IS OF THE ESSENCE

Seller MU

Project#: 73360 Escrow#: 205-16522

Time is of the essence to this Agreement. This Agreement may not be extended, modified,

altered, or changed except in writing, signed by County and Seller.

14. BEST EFFORTS

, .

County and Seller shall act in good faith and use their best efforts after the effective date

hereof to ensure that their respective obligations hereunder are fully and punctually

performed. County and Seller shall perform any further acts and execute and deliver any

other documents or instruments that may be reasonably necessary to carry out the

provisions of this Agreement.

15. NOTICES

All communications and notices required or permitted by this Agreement shall be in writing

and shall be deemed to have been given on the earlier of the date when actually delivered

to Seller or County by the other or three (3) days after being deposited in the United States

mail, postage prepaid, and addressed as follows, unless and until either of such parties

notifies the other in accordance with this paragraph of a change of address:

SELLER: Michael S. Howard

1281 Cold Springs Road Placerville, CA 95667;

COUNTY: County of El Dorado

Board of Supervisors

Attention: Clerk of the Board

330 Fair Lane

Placerville, CA 95667

COPY TO: County of El Dorado

CDA, Transportation Division

Attn: R/W Unit 2850 Fairlane Court Placerville, CA 95667

Seller WLI

Project#: 73360 Escrow#: 205-16522

16. BINDING EFFECT

. . . . 1

This Agreement shall be binding on and inure to the benefit of the parties to this

Agreement, their heirs, personal representatives, successors, and assigns except as

otherwise provided in this Agreement.

17. **GOVERNING LAW**

This Agreement and the legal relations between the parties shall be governed by and

construed in accordance with the laws of the State of California.

18. <u>HEADINGS</u>

The headings of the articles and sections of this Agreement are inserted for convenience

only. They do not constitute part of this Agreement and shall not be used in its

construction.

19. WAIVER

The waiver by any party to this Agreement of a breach of any provision of this Agreement

shall not be deemed a continuing waiver or a waiver of any subsequent breach of that or

any other provision of this Agreement.

20. ATTORNEY'S FEES

In any action or proceeding at law or in equity brought to enforce any provision of this

Agreement, the prevailing party shall be entitled to all reasonable attorney's fees, costs,

and expenses incurred in said action or proceeding.

21. LEASE WARRANTY PROVISION

Seller warrants that there are no oral or written leases on all or any portion of the Property

exceeding a period of one month.

Seller MH

7

15-0158 B 7 of 35

Project#: 73360 Escrow#: 205-16522

22. CONSTRUCTION CONTRACT WORK

County or County's contractors or authorized agents shall, at the time of construction,

perform the following construction work on the Sellers' remaining property:

A. County or County's contractor or authorized agent will remove any trees,

shrubs or landscape improvements in conflict with the proposed road

improvements to be constructed within the new right of way limits. Any

trees 4 inches in diameter or greater will be removed, cut and placed

within new property line for Seller to use as firewood.

B. County of County's contractor or authorized agent will remove existing

fence and replace with new fencing of a like-kind material at

approximately 6 inches inside the new property line, where applicable.

All work done under this Agreement shall conform to all applicable building, fire and

sanitary laws, ordinances, and regulations relating to such work, and shall be done in a

good and workmanlike manner. All fencing, when removed and relocated, or reconstructed

by County, shall be left in as good a condition as found. Seller understands and agrees

that after completion of the work described, said fencing will be considered Seller's sole

property and Seller will be responsible for its maintenance and repair.

23. PERMISSION TO ENTER FOR CONSTRUCTION PURPOSES

Permission is hereby granted to County, the County's contractor or its authorized agent to

enter Seller's Property, (Assessor's Parcel Number 089-060-23) where necessary, to

perform the work as described in Section 22 of this Agreement.

Seller MU

Project#: 73360

Escrow#: 205-16522

24. EFFECTIVE DATE

This Agreement shall be subject to the approval of the County's Board of Supervisors after

due notice and in accordance with the provisions of applicable law.

25. ENTIRE AGREEMENT

This Agreement constitutes the entire agreement between the parties pertaining to the

subject matter hereof. No amendment, supplement, modification, waiver, or termination of

this Agreement shall be binding unless executed in writing by the party to be bound

thereby.

26. AUTHORIZED SIGNATURES

The parties to this Agreement represent that the undersigned individuals executing this

Agreement on their respective behalf are fully authorized to do so by law or other

appropriate instrument and to bind upon said parties the obligations set forth herein.

SELLER:

MICHAEL S. HOWARD, A MARRIED MAN AS HIS SOLE AND SEPARATE PROPERTY

Date: 1-24-15

By: Michael S. Howard

COUNTY OF EL DORADO:

Date: _____ By: ____,Chair

Board of Supervisors

Seller Mu

. . .

Seller: HOWARD APN: 089-060-23 Project#: 73360 Escrow#: 205-16522

ΑТ	TEST:
Cle	erk of the Board of Supervisors
Ву:	<u></u>
	Deputy Clerk

Seller <u>MU</u>

Order No. 205-16522 UPDATE Version 5

EXHIBIT "A" LEGAL DESCRIPTION

THE LAND DESCRIBED HEREIN IS SITUATED IN THE STATE OF CALIFORNIA, COUNTY OF EL DORADO, UNINCORPORATED AREA, AND IS DESCRIBED AS FOLLOWS:

ALL THAT PORTION OF THE SOUTH HALF OF SECTION 33, TOWNSHIP 11 NORTH, RANGE 10 EAST, M.D.B.&M., BEING A PORTION OF THAT CERTAIN REALTY CONVEYED TO RICHARD J. WILKINSON, ET UX BY DEED RECORDED JANUARY 21, 1958 IN BOOK 424 PAGE 197 OFFICIAL RECORDS OF EL DORADO COUNTY, DESCRIBED AS FOLLOWS:

BEGINNING AT A POINT MARKED BY A 3/4 INCH CAPPED IRON PIPE, L.S. 2725, FROM WHICH THE SOUTHWEST CORNER OF SAID SECTION 33 BEARS SOUTH 70° 58' WEST (RECORD ALSO CITES: SOUTH 69° 40' WEST, SOLAR OBSERVATION, ROTATE 1° 18' RIGHT), 1748.80 FEET DISTANT; THENCE FROM POINT OF BEGINNING, ALONG THE SOUTHERLY LINE OF THAT CERTAIN REALTY CONVEYED TO ANDREW S. MARTIN ET UX, BY DEED RECORDED DECEMBER 22, 1969 IN BOOK 965, PAGE 539, OFFICIAL RECORDS OF SAID COUNTY, NORTH 78° 28' WEST, 145.58 FEET TO A SIMILAR PIPE MARKING THE SOUTHWEST CORNER OF LAST SAID REALTY; THENCE LEAVING SAID CORNER ALONG THE WESTERLY LINE OF SAID REALTY SO CONVEYED TO WILKINSON, ET UX BY DEED FIRST HEREINABOVE REFERRED TO, SOUTH 03° 30' WEST, 644.33 FEET TO A POINT IN THE CENTERLINE OF THE COUNTY ROAD LEADING FROM GOLD HILL TO COLD SPRINGS; THENCE ALONG THE CENTER LINE OF SAID ROAD, SOUTH 56° 50' EAST 289.48 FEET AND SOUTH 49° 38' EAST, 186.87 FEET; THENCE LEAVING SAID ROAD AND ALONG THE EASTERLY SIDE OF AN OLD ROAD, NORTH 31° 22' EAST, 222.69 FEET; THENCE NORTH 16° 53' WEST 131.4 FEET TO A 3/4 INCH PIPE; THENCE NORTH 43° 33' WEST 72.50 FEET; NORTH 81° 28' WEST 84.10 FEET; NORTH 01° 10' WEST 66.45 FEET; NORTH 19° 57' WEST 70.65 FEET; NORTH 0° 43' WEST, 154.85 FEET; NORTH 37° 37' WEST 195.65 FEET AND NORTH 01° 29' WEST, 67.00 FEET TO THE POINT OF BEGINNING.

EXCEPTING THEREFROM ALL THAT PORTION THEREOF LYING WITHIN SECTIONS 3 AND 4, TOWNSHIP 10 NORTH, RANGE 10 EAST, M.D.B.&M.

ALSO EXCEPTING THEREFROM ALL THAT PORTION THEREOF LYING EASTERLY OF THE CENTERLINE OF A ROADWAY REFERRED TO IN BOUNDARY LINE AGREEMENT AND GRANT RIGHT OF WAY RECORDED JUNE 5, 1972 IN BOOK 1126 PAGE 554, OFFICIAL RECORDS, SAID CENTERLINE BEING MORE PARTICULARLY DESCRIBED AS FOLLOWS:

BEGINNING AT A POINT ON THE SOUTH LINE OF SECTION 33, TOWNSHIP 11 NORTH, RANGE 10 EAST, M.D.B.&M., FROM WHICH THE NORTHWEST CORNER OF SECTION 3, TOWNSHIP 11 NORTH, RANGE 10 EAST, M.D.B.&M., BEARS NORTH 87° 22' 30" WEST 366.70 FEET; THENCE FROM THE POINT OF BEGINNING ALONG SAID CENTERLINE THE FOLLOWING COURSES AND DISTANCES: NORTH 10° 00' WEST 55.97 FEET, NORTH 18° 12' WEST 63.94 FEET, NORTH 34° 00' WEST 43.82 FEET, NORTH 61° 20' WEST 35.08 FEET, NORTH 78° 21' WEST 43.85 FEET, NORTH 61° 23' WEST 39.40 FEET, NORTH 8° 01' WEST 78.00 FEET, NORTH 17° 48' WEST 82.58 FEET, NORTH 2° 48' EAST 84.79 FEET, NORTH 17° 45' WEST 45.00 FEET, NORTH 39° 10' WEST 32.00 FEET, NORTH 44° 04' WEST 63.07 FEET, NORTH 59° 00' WEST 28.01 FEET, NORTH 16° 53' EAST 52.35 FEET, NORTH 79°

PRE.LEGAL

Order No. 205-16522 UPDATE Version 5

EXHIBIT "A" LEGAL DESCRIPTION continued

24' EAST 50.26 FEET, NORTH 81° 14' EAST 90.52 FEET, NORTH 69° 06' EAST 134.11, NORTH 44° 55' EAST 37.24 FEET, NORTH 7° 25' EAST 47.49 FEET, AND NORTH 13° 43' WEST 64.08 FEET TO THE NORTHERLY END OF SAID CENTERLINE.

A PORTION OF LOT 4 OF THE NORTHWEST CORNER OF SECTION 3, TOWNSHIP 10 NORTH, RANGE 10 EAST, M.D.M., MORE PARTICULARLY DESCRIBED AS FOLLOWS:

BEGINNING AT THE NORTHWEST SECTION CORNER OF SECTION 3, T.10.N., R.10.E., M.D.M., THENCE ALONG THE NORTH LINE OF SECTION, SOUTH 87° 22' 30" EAST 362.40 FEET; THENCE LEAVING SAID SECTION LINE SOUTH 12° 35' 08" WEST 107.75 FEET; THENCE SOUTH 60° 59' 04" WEST 102.24 FEET TO A POINT IN THE CENTER OF COLD SPRINGS ROAD; THENCE ALONG A CURVE CONCAVE TO THE SOUTHWEST HAVING A RADIUS 270.00 FEET THRU A CENTRAL ANGLE OF 09° 55' 10" THE CHORD WHICH BEARS NORTH 51° 28' 37" WEST 46.99 FEET; THENCE NORTH 01° 30' 04" WEST 19.57 FEET TO THE POINT OF BEGINNING.

A.P.N. 089-060-23-100

LEGAL.O

EXHIBIT B

RECORDING REQUESTED BY AND WHEN RECORDED MAIL TO:

County of El Dorado Board of Supervisors 330 Fair Lane Placerville, CA 95667

APN 089-060-23 MICHAEL S. HOWARD #73360 – Cold Springs Rd Realignment

Mail Tax Statements to above. Exempt from Documentary Tax Transfer Per Revenue and Taxation Code 11922 Above section for Recorder's use

GRANT OF RIGHT OF WAY EASEMENT

FOR VALUABLE CONSIDERATION, receipt of which is hereby acknowledged, MICHAEL S. HOWARD, A MARRIED MAN AS HIS SOLE AND SEPARATE PROPERTY, hereinafter referred to as "Grantor", grants to the COUNTY OF EL DORADO, a political subdivision of the State of California, a right of way easement over, upon, under, and across a portion of all that certain real property situate in the unincorporated area of the County of El Dorado, State of California,

DESCRIBED IN EXHIBIT 'A' AND DEPICTED IN EXHIBIT 'B' ATTACHED HERETO AND MADE A PART HEREOF, WHICH DESCRIPTION IS BY THIS REFERENCE INCORPORATED HEREIN.

County will use federal/state/local funds for the acquisition of the land rights for this Project. County has entered into a Master Agreement, Administering Agency — State Agreement for Federal Aid Projects, Agreement No. 03-5925R, effective February 14, 2007. County has agreed to comply with the terms and conditions of that Agreement, which include compliance with all Fair Employment Practices and with all Nondiscrimination Assurances as are contained in said Master Agreement

TO HAVE AND TO HOLD said lands and interests therein unto COUNTY OF EL DORADO and its successors forever, subject, however, to the covenant, conditions, restrictions and reservations herein contained as follows, which will remain in effect for the period during which the real property or structures are used for a purpose for which federal financial assistance is extended or for another purpose involving the provision of similar services or benefits and shall be binding on COUNTY OF EL DORADO, its successors and assigns.

COUNTY OF EL DORADO, does hereby covenant and agree as a covenant running with the land for itself, successors and assigns, that:

- (a) no person shall on the grounds of race, color, sex, national origin, religion, age or disability, be excluded from participation in, be denied the benefits of, or be otherwise subjected to discrimination with regard to any facility located wholly or in part on, over, or under such lands hereby conveyed; and
- (b) COUNTY OF EL DORADO shall use the lands and interests in land so conveyed, in compliance with all requirements imposed by or pursuant to Title

EXHIBIT B

- 49, Code of Federal Regulations, Department of Transportation, Subtitle A, Office of the Secretary, Part 21, Non-discrimination in federally-assisted programs of the Department of Transportation Effectuation of Title VI of the Civil Rights Act of 1964, and as Regulations may be amended; and
- (c) in the event of breach of any of the above-mentioned nondiscrimination conditions, and only after determination that it is necessary in order to effectuate the purposes of Title VI of the Civil Rights Act of 1964, the U.S. Department of Transportation shall have a right to re-enter said lands and facilities on said land, and the above-described land and facilities shall thereon revert to and vest in and become the absolute property of the U.S. Department of Transportation and its assigns as such interest existed upon COUNTY OF EL DORADO's acquisition.

IN WITNESS WHEREOF,	Grantor	has herein	n subscribed	its name	e on this	day of
,	20					

GRANTOR:

MICHAEL S. HOWARD, A MARRIED MAN AS HIS SOLE AND SEPARATE PROPERTY

Michael S. Howard

(A Notary Public Must Acknowledge All Signatures)

EXHIBIT B

Exhibit 'A'

All that certain real property situate in Section 3, Township 10 North, Range 10 East, and Section 33, Township 11 North, Range 10 East M.D.M., El Dorado County, State of California, being a portion of that particular parcel described in that certain Document Number 2014-0008181, official records said county and state more particularly described as follows:

Beginning at the southwest corner of said parcel; thence from said POINT OF BEGINNING along the westerly line of said parcel North 01° 21' 18" East 28.97 feet to the beginning of a curve to the right having a radius of 990.00 feet; thence leaving said line along said curve through a central angle of 02° 37' 51" an arc length of 45.46 feet, said curve being subtended by a chord which bears South 58° 48' 40" East 45.45 feet; thence South 57° 29' 44" East 391.98 feet to the easterly line of said parcel; thence along said line South 60° 09' 41" West 33.43 feet to the southerly line of said parcel and the beginning of a non-tangent curve to the left having a radius of 269.96 feet; thence along said line and said curve through a central angle of 09° 55' 10" an arc length of 46.74 feet, said curve being subtended by a chord which bears North 52° 18' 00" West 46.68 feet; thence North 57° 15' 34" West 211.29 feet; thence North 02° 19' 27" West 19.57 feet; thence North 89° 02' 59" West 30.35 feet; thence North 58° 15' 51" West 112.12 feet to the POINT OF BEGINNING, containing 10354 square feet or 0.24 acres more or less. See Exhibit 'B', attached hereto and made a part hereof.

End of Description

The basis of bearing for this description is grid north. All distances shown are grid distances. Divide distances by 0.999859 to obtain ground distances.

The purpose of this description is to describe that portion of said parcel as an easement for right of way purposes.

Loren A. Massaro

P.L.S. 8117

Associate Land Surveyor Transportation Division

El Dorado County

Dated: 07.09.2014

1 of 1

No. 8117

Exp. 12-31-14

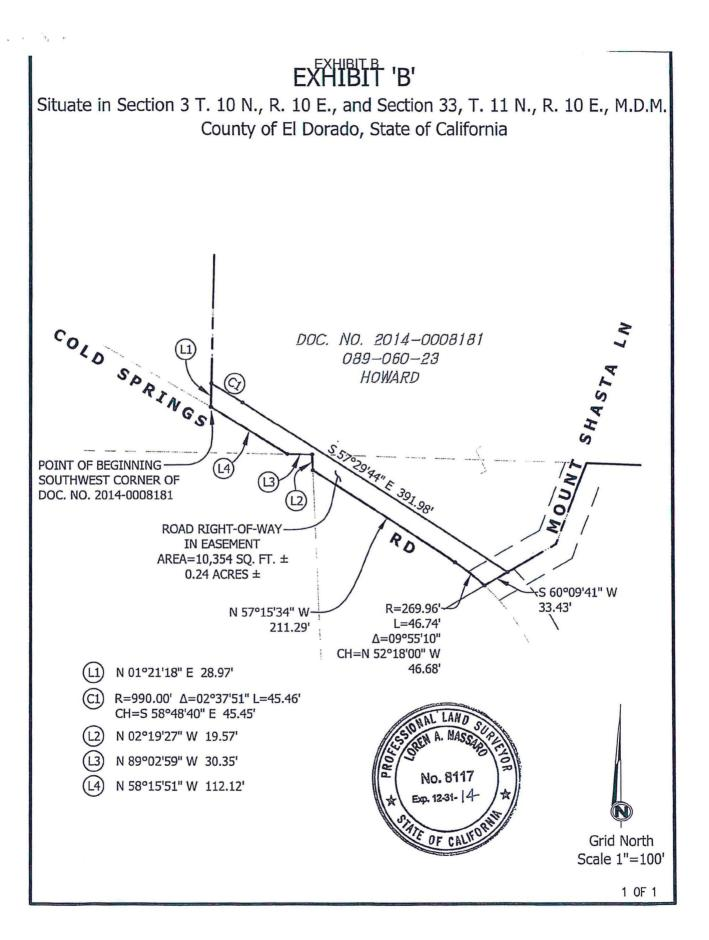


EXHIBIT C

RECORDING REQUESTED BY AND WHEN RECORDED MAIL TO:

County of El Dorado Board of Supervisors 330 Fair Lane Placerville, CA 95667

. . . .

APN 089-060-23 MICHAEL S. HOWARD #73360 - Cold Springs Rd Realignment

Mail Tax Statements to above. Exempt from Documentary Tax Transfer Per Revenue and Taxation Code 11922 Above section for Recorder's use

GRANT OF TEMPORARY CONSTRUCTION EASEMENT

MICHAEL S. HOWARD, A MARRIED MAN AS HIS SOLE AND SEPARATE PROPERTY, hereinafter referred to as "Grantor", grant to the COUNTY OF EL DORADO, a political subdivision of the State of California, hereinafter referred to as "Grantee", a temporary construction easement over, upon, and across a portion of that real property in the unincorporated area of the County of El Dorado, State of California, described as:

See Exhibits "A" and "B" attached hereto and by reference is made a part hereof.

This temporary construction easement is granted under the express conditions listed below:

- In consideration of \$36.96 (Thirty Six Dollars AND 96/100) and other good and valuable consideration, the receipt and sufficiency of which is hereby acknowledged, Grantor does hereby Grant to Grantee an easement for temporary construction over and across those identified portions of the Grantor parcel.
- Grantor represents and warrants that they are the owner of the property described in Exhibit A and depicted on the map in Exhibit B attached hereto and made a part hereof, and that Grantor has the exclusive right to grant the temporary construction easement.
- 3. This temporary construction easement is necessary for the purpose of constructing the COLD SPRINGS ROAD REALIGNMENT PROJECT #73360 (Project). Specifically, this temporary construction easement shall allow Grantee or its agents, employees, and contractors the right of ingress and egress as may be reasonably necessary for construction purposes, inclusive of such repairs, replacements, and removals as may be from time to time required as well as for other purposes incidental to construction of the project. No stockpiling or parking of vehicles or equipment are allowed to take place in this area. This temporary construction easement shall not be revoked and shall not expire until the recordation of the Notice of Completion of the Project. Included within this temporary construction easement is the right of ingress and egress of Grantee, its agents, employees, and contractors for warranty repairs and the correction of defects in the work within the first year following completion of construction. This

EXHIBIT C right during the one-year warranty period survives the expiration of this easement.

, , , , e

- 4. Compensation under this temporary construction easement covers the construction period estimated to be 12 (Twelve) months of construction, together with the five-year warranty period. In the event that construction of the Project is not completed within 12 (Twelve) months of commencement of construction, Grantor shall be entitled to additional compensation as follows: For each month thereafter, the sum of \$3.08 (Three Dollars AND 08/100) monthly will be paid to the Grantor, until construction is completed.
- 5. Grantee agrees to indemnify and hold harmless Grantor from and against any liability arising out of the entry onto the property by Grantee or its agents, employees, and contractors during the term of this temporary construction easement. In the event of property damage, Grantee, at its sole option, may either repair the damage or pay the estimated costs for the repair.

County will use federal/state/local funds for the acquisition of the land rights for this Project. County has entered into a Master Agreement, Administering Agency – State Agreement for Federal Aid Projects, Agreement No. 03-5925R, effective February 14, 2007. County has agreed to comply with the terms and conditions of that Agreement, which include compliance with ail Fair Employment Practices and with all Nondiscrimination Assurances as are contained in said Master Agreement

TO HAVE AND TO HOLD said lands and interests therein unto COUNTY OF EL DORADO and its successors forever, subject, however, to the covenant, conditions, restrictions and reservations herein contained as follows, which will remain in effect for the period during which the real property or structures are used for a purpose for which federal financial assistance is extended or for another purpose involving the provision of similar services or benefits and shall be binding on COUNTY OF EL DORADO, its successors and assigns.

COUNTY OF EL DORADO, does hereby covenant and agree as a covenant running with the land for itself, successors and assigns, that:

- (a) no person shall on the grounds of race, color, sex, national origin, religion, age or disability, be excluded from participation in, be denied the benefits of, or be otherwise subjected to discrimination with regard to any facility located wholly or in part on, over, or under such lands hereby conveyed; and
- (b) COUNTY OF EL DORADO shall use the lands and interests in land so conveyed, in compliance with all requirements imposed by or pursuant to Title 49, Code of Federal Regulations, Department of Transportation, Subtitle A, Office of the Secretary, Part 21, Non-discrimination in federally-assisted programs of the Department of Transportation Effectuation of Title VI of the Civil Rights Act of 1964, and as Regulations may be amended; and
- (c) in the event of breach of any of the above-mentioned nondiscrimination conditions, and only after determination that it is necessary in order to effectuate the purposes of Title VI of the Civil Rights Act of 1964, the U.S. Department of Transportation shall have a right to re-enter said lands and facilities on said land, and the abovedescribed land and facilities shall thereon revert to and vest in and become the absolute property of the U.S. Department of Transportation and its assigns as such interest existed upon COUNTY OF EL DORADO's acquisition.

EXHIBIT C

IN WITNESS W	HEREOF, Grantor has herein subscribed its name on this day of, 20
GRANTOR:	MICHAEL S. HOWARD, A MARRIED MAN AS HIS SOLE AND SEPARATE PROPERTY
Michael S. How	$\frac{5.4}{\text{ard}}$

(All signatures must be acknowledged by a Notary Public)

EXHIBIT C

Exhibit 'A'

All that certain real property situate in Section 33, Township 11 North, Range 10 East, M.D.M., El Dorado County, State of California, being a portion of that particular parcel described in that certain Document Number 2000-0042564, official records said county and state more particularly described as follows:

Beginning at a point from which the southwest corner of said parcel bears North 73° 14' 02" West 95.25 feet thence from said POINT OF BEGINNING North 32° 30' 16" East 22.00 feet; thence South 57° 29' 44" East 50.00 feet; thence South 32° 30' 16" West 22.00 feet; thence North 57° 29' 44" West 50.00 feet to the POINT OF BEGINNING, containing 1100 square feet or 0.02 acres more or less. See Exhibit 'B', attached hereto and made a part hereof.

End of Description

The basis of bearing for this description is grid north. All distances shown are grid distances. Divide distances by 0.999859 to obtain ground distances.

The purpose of this description is to describe that portion of said parcel as an easement for temporary construction purposes.

Loren A. Massaro P.L.S. 8117 Associate Land Surveyor

Transportation Division El Dorado County

Dated: 06.28.2013

1 of 1

No. 8117

i so "Ho C

RECORDING REQUESTED BY AND WHEN RECORDED MAIL TO:

County of El Dorado Board of Supervisors 330 Fair Lane Placerville, CA 95667

APN 089-060-23 MICHAEL S. HOWARD #73360 – Cold Springs Rd Realignment

Mail Tax Statements to above. Exempt from Documentary Tax Transfer Per Revenue and Taxation Code 11922 Above section for Recorder's use

GRANT OF RIGHT OF WAY EASEMENT

FOR VALUABLE CONSIDERATION, receipt of which is hereby acknowledged, MICHAEL S. HOWARD, A MARRIED MAN AS HIS SOLE AND SEPARATE PROPERTY, hereinafter referred to as "Grantor", grants to the COUNTY OF EL DORADO, a political subdivision of the State of California, a right of way easement over, upon, under, and across a portion of all that certain real property situate in the unincorporated area of the County of El Dorado, State of California,

DESCRIBED IN EXHIBIT 'A' AND DEPICTED IN EXHIBIT 'B' ATTACHED HERETO AND MADE A PART HEREOF, WHICH DESCRIPTION IS BY THIS REFERENCE INCORPORATED HEREIN.

County will use federal/state/local funds for the acquisition of the land rights for this Project. County has entered into a Master Agreement, Administering Agency — State Agreement for Federal Aid Projects, Agreement No. 03-5925R, effective February 14, 2007. County has agreed to comply with the terms and conditions of that Agreement, which include compliance with all Fair Employment Practices and with all Nondiscrimination Assurances as are contained in said Master Agreement

TO HAVE AND TO HOLD said lands and interests therein unto COUNTY OF EL DORADO and its successors forever, subject, however, to the covenant, conditions, restrictions and reservations herein contained as follows, which will remain in effect for the period during which the real property or structures are used for a purpose for which federal financial assistance is extended or for another purpose involving the provision of similar services or benefits and shall be binding on COUNTY OF EL DORADO, its successors and assigns.

COUNTY OF EL DORADO, does hereby covenant and agree as a covenant running with the land for itself, successors and assigns, that:

- (a) no person shall on the grounds of race, color, sex, national origin, religion, age or disability, be excluded from participation in, be denied the benefits of, or be otherwise subjected to discrimination with regard to any facility located wholly or in part on, over, or under such lands hereby conveyed; and
- (b) COUNTY OF EL DORADO shall use the lands and interests in land so conveyed, in compliance with all requirements imposed by or pursuant to Title

- 49, Code of Federal Regulations, Department of Transportation, Subtitle A, Office of the Secretary, Part 21, Non-discrimination in federally-assisted programs of the Department of Transportation Effectuation of Title VI of the Civil Rights Act of 1964, and as Regulations may be amended; and
- (c) in the event of breach of any of the above-mentioned nondiscrimination conditions, and only after determination that it is necessary in order to effectuate the purposes of Title VI of the Civil Rights Act of 1964, the U.S. Department of Transportation shall have a right to re-enter said lands and facilities on said land, and the above-described land and facilities shall thereon revert to and vest in and become the absolute property of the U.S. Department of Transportation and its assigns as such interest existed upon COUNTY OF EL DORADO's acquisition.

IN WITNESS	WHEREOF, Grantor has herein subscribed its name on this, 20 .	day of
GRANTOR:	MICHAEL S. HOWARD, A MARRIED MAN AS HIS SOLE AND SEPARATE PROPERTY	

Michael S. Howard

(A Notary Public Must Acknowledge All Signatures)

Exhibit 'A'

All that certain real property situate in Section 3, Township 10 North, Range 10 East, and Section 33, Township 11 North, Range 10 East M.D.M., El Dorado County, State of California, being a portion of that particular parcel described in that certain Document Number 2014-0008181, official records said county and state more particularly described as follows:

Beginning at the southwest corner of said parcel; thence from said POINT OF BEGINNING along the westerly line of said parcel North 01° 21' 18" East 28.97 feet to the beginning of a curve to the right having a radius of 990.00 feet; thence leaving said line along said curve through a central angle of 02° 37' 51" an arc length of 45.46 feet, said curve being subtended by a chord which bears South 58° 48' 40" East 45.45 feet; thence South 57° 29' 44" East 391.98 feet to the easterly line of said parcel; thence along said line South 60° 09' 41" West 33.43 feet to the southerly line of said parcel and the beginning of a non-tangent curve to the left having a radius of 269.96 feet; thence along said line and said curve through a central angle of 09° 55' 10" an arc length of 46.74 feet, said curve being subtended by a chord which bears North 52° 18' 00" West 46.68 feet; thence North 57° 15' 34" West 211.29 feet; thence North 02° 19' 27" West 19.57 feet; thence North 89° 02' 59" West 30.35 feet; thence North 58° 15' 51" West 112.12 feet to the POINT OF BEGINNING, containing 10354 square feet or 0.24 acres more or less. See Exhibit 'B', attached hereto and made a part hereof.

End of Description

The basis of bearing for this description is grid north. All distances shown are grid distances. Divide distances by 0.999859 to obtain ground distances.

The purpose of this description is to describe that portion of said parcel as an easement for right of way purposes.

Loren A. Massaro

P.L.S. 8117

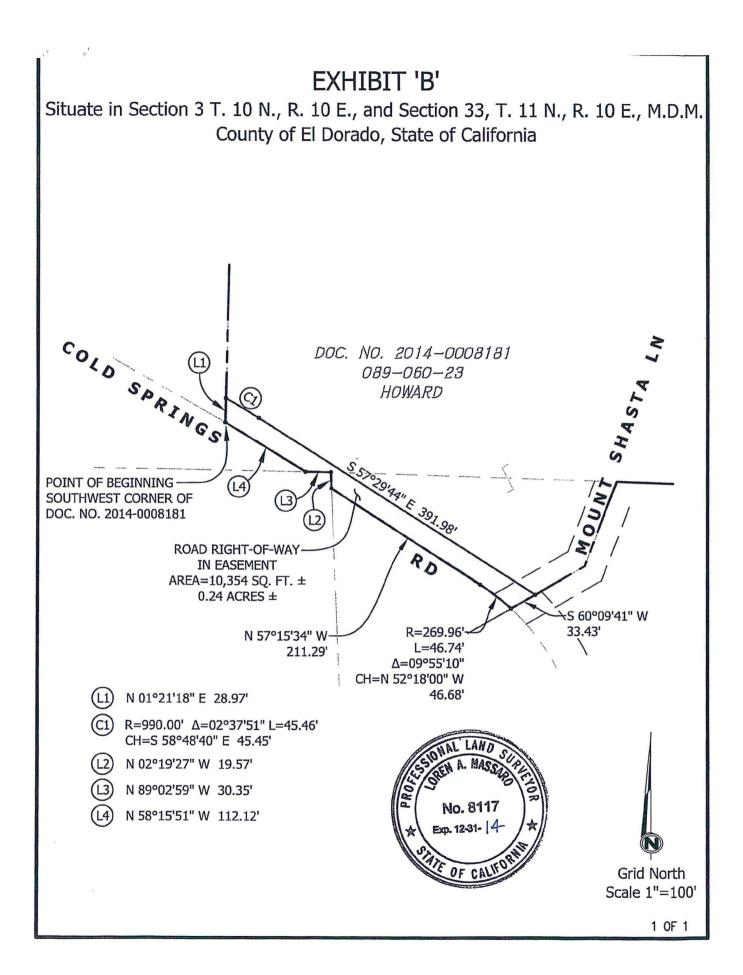
Associate Land Surveyor Transportation Division

El Dorado County

Dated: 07.09.2014

No. 8117

1 of 1



ACKNOWLEDGMENT

A notary public or other officer completing this certificate verifies only the identity of the individual who signed the document to which this certificate is attached, and not the truthfulness, accuracy, or validity of that document.

Tallotty of Main Booking 11
State of California County of Brado
On LANUARY 21, 2016 before me, Janessam Cothran Motary Public (insert name and title of the officer)
who proved to me on the basis of satisfactory evidence to be the person(s) whose name(s) sate in his/her/their authorized capacity(ies), and that by his/her/their signature(s) on the instrument the person(s), or the entity upon behalf of which the person(s) acted, executed the instrument.
I certify under PENALTY OF PERJURY under the laws of the State of California that the foregoing paragraph is true and correct.

RECORDING REQUESTED BY AND WHEN RECORDED RETURN TO:

County of El Dorado Board of Supervisors 330 Fair Lane Placerville, CA 95667

1 6 8

MICHAEL S. HOWARD APN: 089-060-23 #73360-Cold Springs Road Realignment

CERTIFICATE OF ACCEPTANCE

of Way Easement dated MARRIED MAN AS HIS SOLE A	real property conveyed by the Grant of Right,201, from MICHAEL S. HOWARD, A AND SEPARATE PROPERTY, is hereby f El Dorado Board of Supervisors and the hereof by its duly authorized officer.
APN: 089-060-23	
Dated this day of	, 20
	COUNTY OF EL DORADO
Ву:	: , Chair
ATTEST:	Board of Supervisors
Clerk of the Board of Supervisors	
By:	

RECORDING REQUESTED BY AND WHEN RECORDED RETURN TO:

County of El Dorado Board of Supervisors 330 Fair Lane Placerville, CA 95667

2 1 , q

MICHAEL S. HOWARD APN: 089-060-23 #73360-Cold Springs Road Realignment

CERTIFICATE OF ACCEPTANCE

Dated this day of, 20 COUNTY OF EL DORADO By:, Chair Board of Supervisors ATTEST: Clerk of the Board of Supervisors	of Way Easement dated	al property conveyed by the Grant of Right _,201, from MICHAEL S. HOWARD, A ID SEPARATE PROPERTY, is hereby El Dorado Board of Supervisors and the reof by its duly authorized officer.
By: , Chair Board of Supervisors Clerk of the Board of Supervisors	APN: 089-060-23	
By: Chair Board of Supervisors Clerk of the Board of Supervisors	Dated this day of	, 20
, Chair Board of Supervisors ATTEST: Clerk of the Board of Supervisors		COUNTY OF EL DORADO
ATTEST: Board of Supervisors Clerk of the Board of Supervisors	Ву:	Chair
•	ATTEST:	
Dv.	Clerk of the Board of Supervisors	
Deputy Clerk	By:	_

RECORDING REQUESTED BY AND WHEN RECORDED MAIL TO:

County of El Dorado Board of Supervisors 330 Fair Lane Placerville, CA 95667

APN 089-060-23 MICHAEL S. HOWARD #73360 - Cold Springs Rd Realignment

Mail Tax Statements to above.

Exempt from Documentary Tax Transfer
Per Revenue and Taxation Code 11922

Above section for Recorder's use

GRANT OF TEMPORARY CONSTRUCTION EASEMENT

MICHAEL S. HOWARD, A MARRIED MAN AS HIS SOLE AND SEPARATE PROPERTY, hereinafter referred to as "Grantor", grant to the COUNTY OF EL DORADO, a political subdivision of the State of California, hereinafter referred to as "Grantee", a temporary construction easement over, upon, and across a portion of that real property in the unincorporated area of the County of El Dorado, State of California, described as:

See Exhibits "A" and "B" attached hereto and by reference is made a part hereof.

This temporary construction easement is granted under the express conditions listed below:

- 1. In consideration of \$36.96 (Thirty Six Dollars AND 96/100) and other good and valuable consideration, the receipt and sufficiency of which is hereby acknowledged, Grantor does hereby Grant to Grantee an easement for temporary construction over and across those identified portions of the Grantor parcel.
- Grantor represents and warrants that they are the owner of the property described in Exhibit A and depicted on the map in Exhibit B attached hereto and made a part hereof, and that Grantor has the exclusive right to grant the temporary construction easement.
- 3. This temporary construction easement is necessary for the purpose of constructing the COLD SPRINGS ROAD REALIGNMENT PROJECT #73360 (Project). Specifically, this temporary construction easement shall allow Grantee or its agents, employees, and contractors the right of ingress and egress as may be reasonably necessary for construction purposes, inclusive of such repairs, replacements, and removals as may be from time to time required as well as for other purposes incidental to construction of the project. No stockpiling or parking of vehicles or equipment are allowed to take place in this area. This temporary construction easement shall not be revoked and shall not expire until the recordation of the Notice of Completion of the Project. Included within this temporary construction easement is the right of ingress and egress of Grantee, its agents, employees, and contractors for warranty repairs and the correction of defects in the work within the first year following completion of construction. This

right during the one-year warranty period survives the expiration of this easement.

- 4. Compensation under this temporary construction easement covers the construction period estimated to be 12 (Twelve) months of construction, together with the five-year warranty period. In the event that construction of the Project is not completed within 12 (Twelve) months of commencement of construction, Grantor shall be entitled to additional compensation as follows: For each month thereafter, the sum of \$3.08 (Three Dollars AND 08/100) monthly will be paid to the Grantor, until construction is completed.
- 5. Grantee agrees to indemnify and hold harmless Grantor from and against any liability arising out of the entry onto the property by Grantee or its agents, employees, and contractors during the term of this temporary construction easement. In the event of property damage, Grantee, at its sole option, may either repair the damage or pay the estimated costs for the repair.

County will use federal/state/local funds for the acquisition of the land rights for this Project. County has entered into a Master Agreement, Administering Agency – State Agreement for Federal Aid Projects, Agreement No. 03-5925R, effective February 14, 2007. County has agreed to comply with the terms and conditions of that Agreement, which include compliance with all Fair Empioyment Practices and with all Nondiscrimination Assurances as are contained in said Master Agreement

TO HAVE AND TO HOLD said lands and interests therein unto COUNTY OF EL DORADO and its successors forever, subject, however, to the covenant, conditions, restrictions and reservations herein contained as follows, which will remain in effect for the period during which the real property or structures are used for a purpose for which federal financial assistance is extended or for another purpose involving the provision of similar services or benefits and shall be binding on COUNTY OF EL DORADO, its successors and assigns.

COUNTY OF EL DORADO, does hereby covenant and agree as a covenant running with the land for itself, successors and assigns, that:

- (a) no person shall on the grounds of race, color, sex, national origin, religion, age or disability, be excluded from participation in, be denied the benefits of, or be otherwise subjected to discrimination with regard to any facility located wholly or in part on, over, or under such lands hereby conveyed; and
- (b) COUNTY OF EL DORADO shall use the lands and interests in land so conveyed, in compliance with all requirements imposed by or pursuant to Title 49, Code of Federal Regulations, Department of Transportation, Subtitle A, Office of the Secretary, Part 21, Non-discrimination in federally-assisted programs of the Department of Transportation Effectuation of Title VI of the Civil Rights Act of 1964, and as Regulations may be amended; and
- (c) in the event of breach of any of the above-mentioned nondiscrimination conditions, and only after determination that it is necessary in order to effectuate the purposes of Title VI of the Civil Rights Act of 1964, the U.S. Department of Transportation shall have a right to re-enter said lands and facilities on said land, and the above-described land and facilities shall thereon revert to and vest in and become the absolute property of the U.S. Department of Transportation and its assigns as such interest existed upon COUNTY OF EL DORADO's acquisition.

IN WITNESS WHEREOF, Grantor has herein subscribed its name on this day of, 20				
GRANTOR:	MICHAEL S. HOWARD, A MARRIED MAN AS HIS SOLE AND SEPARATE PROPERTY			
M. J. Michael S. Howar				

(All signatures must be acknowledged by a Notary Public)

Exhibit 'A'

All that certain real property situate in Section 33, Township 11 North, Range 10 East, M.D.M., El Dorado County, State of California, being a portion of that particular parcel described in that certain Document Number 2000-0042564, official records said county and state more particularly described as follows:

Beginning at a point from which the southwest corner of said parcel bears North 73° 14' 02" West 95.25 feet thence from said POINT OF BEGINNING North 32° 30' 16" East 22.00 feet; thence South 57° 29' 44" East 50.00 feet; thence South 32° 30' 16" West 22.00 feet; thence North 57° 29' 44" West 50.00 feet to the POINT OF BEGINNING, containing 1100 square feet or 0.02 acres more or less. See Exhibit 'B', attached hereto and made a part hereof.

End of Description

The basis of bearing for this description is grid north. All distances shown are grid distances. Divide distances by 0.999859 to obtain ground distances.

The purpose of this description is to describe that portion of said parcel as an easement for temporary construction purposes.

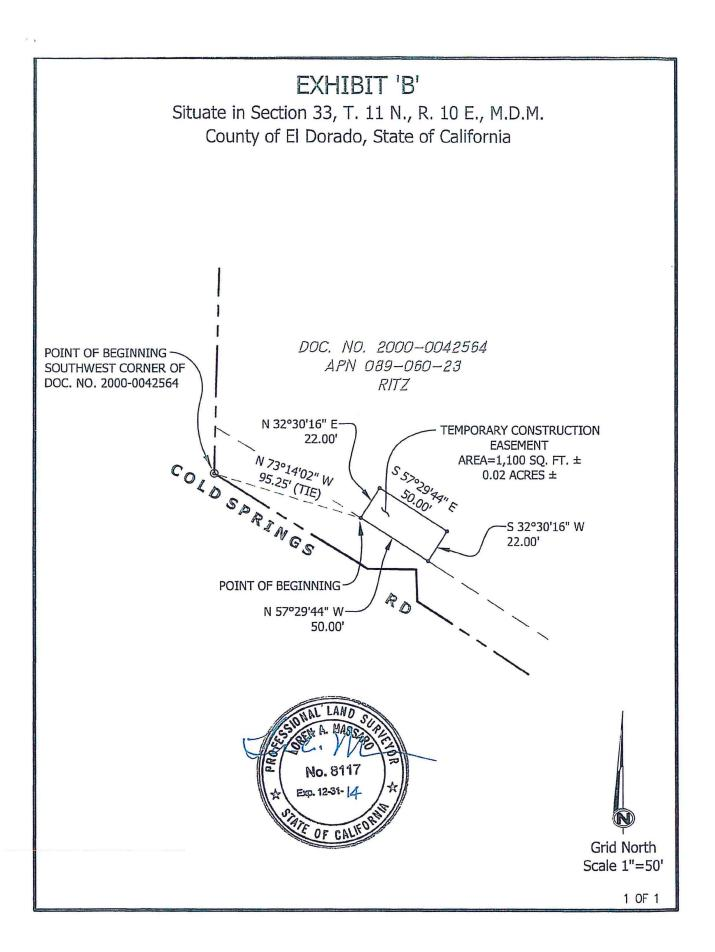
P.L.S. 8117 Loren A. Massaro Associate Land Surveyor

Transportation Division

El Dorado County

Dated: 06.28.2013

No. 8117



ACKNOWLEDGMENT

A notary public or other officer completing this certificate verifies only the identity of the individual who signed the document to which this certificate is attached, and not the truthfulness, accuracy, or validity of that document.

State of California County of <u>El Devacto</u>)
On January 24, 2015 before me, Vanessa M Cothran, notary public (insert name and title of the officer)
personally appeared <u>Michigles</u> Howard who proved to me on the basis of satisfactory evidence to be the person(s) whose name(s) sare subscribed to the within instrument and acknowledged to me that he/she/they executed the same in his/her/their authorized capacity(ies), and that by his/her/their signature(s) on the instrument the person(s), or the entity upon behalf of which the person(s) acted, executed the instrument.
I certify under PENALTY OF PERJURY under the laws of the State of California that the foregoing paragraph is true and correct.

Signature Names and Collinen (Seal)

VANESSA M. COTHRAN COMM. # 1974911
NOTARY PUBLIC - CALIFORNIA DO SACRAMENTO COUNTY OCOMM. EXPIRES APRIL 13, 2016

RECORDING REQUESTED BY AND WHEN RECORDED RETURN TO:

County of El Dorado Board of Supervisors 330 Fair Lane Placerville, CA 95667

MICHAEL S. HOWARD APN: 089-060-23 #73360 - Cold Springs Rd R

#73360 - Cold Springs Rd Realignment

CERTIFICATE OF ACCEPTANCE

Construction Easement dated HOWARD, A MARRIED MAN AS hereby accepted by order of the C	HIS ount	eal property conveyed by the Temporary,201, from MICHAEL S. SOLE AND SEPARATE PROPERTY, is y of El Dorado Board of Supervisors and thereof by its duly authorized officer.
APN: 089-060-23		
Dated this day of		, 20
		COUNTY OF EL DORADO
В	y:	, Chair
ATTEST:		Board of Supervisors
Clerk of the Board of Supervisors		
By:		_
Deputy Cierk		