

#### EL DORADO COUNTY COMMUNITY DEVELOPMENT AGENCY LONG RANGE PLANNING DIVISION

September 30, 2013

Legistar #13-0510

### DEVELOPMENT OPPOSITION

- Proposed large General Plan Amendment related residential projects prompted community opposition
- Voiced concerns varied. Common themes include:
  - Traffic
  - Effect on rural lifestyle
- Objections to proposed projects prompted request to:
  - Stop review of the projects, or
  - Amend projects to proposed significant lower densities, or
  - Amend the General Plan to eliminate, revise and/or reduce Community Region Boundaries (CRBs)in areas affected



## WHERE WE HAVE BEEN

### Information Provided:

- Community Planning and Design Presentation to Board on May 14, 2013
- CRB Amendment White Paper
  - Released to the Board June 11, 2013
  - Included General Plan History, review of Development Process and Options for the Board to consider
- Board of Supervisors Workshop on June 27, 2013




### **OPTIONS PRESENTED ON JUNE 27TH**

- Option 1: Amend Community Regions in Shingle Springs • only
- Option 2: Amend Community Regions throughout the **General Plan**
- Option 3: Re-designate Low Density Residential land use designations in Community Regions.
- Stay the Course [Proposed Development Amendin Option 4: Projects]
- "Initiation Review applications that have General Plan Option 5: Amendments for policy discussion and future actions.
- Combine with Consider opportunities within TGPA & Zoning Ordinance update process • Option 6:



# GETTING TO THE VOICE OF THE COMMUNITY



#### Randomness and Skepticism Prevail

Trust and Support Achieved



CDA Long Range Planning Division

Community Region Boundary Line Amendment Request

### COMMUNITY VISIONING AND<sup>4B 6 of 8</sup> IMPLEMENTATION PLANS (CVIPS) COMMUNITY I.D. IS ONLY ONE OF MANY POLICIES!

- ✓ Community I.D.
- ✓ Walkability
- ✓ Connectivity
- ✓ Tourism Attraction
- Signage Monument & Way finding
- ✓ Mixed Uses
- ✓ Jobs
- ✓ Sales Tax
- $\checkmark$  Recreation
- ✓ Community Separation
- ✓ Outdoor Arts
- ✓ Culture
- ✓ Streetscape
- Landmark Identification
- Architectural Design
- ✓ Scenic Corridor



CDA Long Range Planning Division

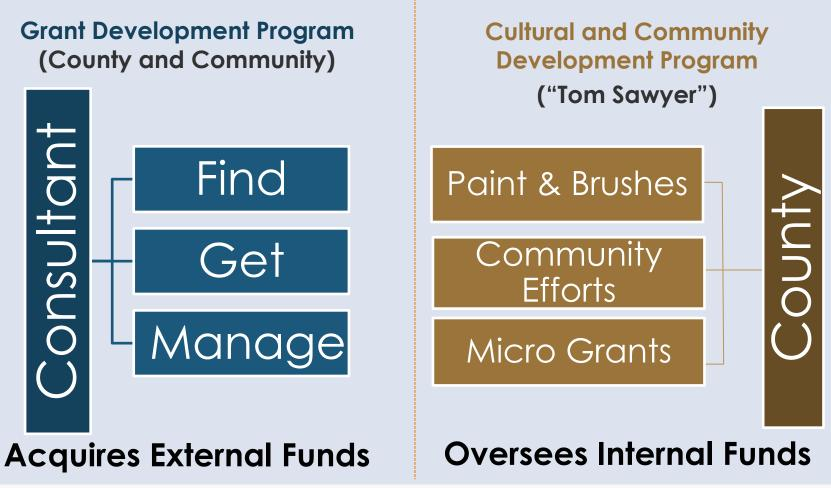
Community Region Boundary Line Amendment Request



Google eart

Separation entification Design

### GRANT PROGRAM IN TWO PARTS





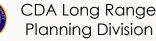
CDA Long Range Planning Division

Community Region Boundary Line Amendment Request

#### 13-0510 4B 8 of 8

## WORK PLAN -COST AND NEXT STEPS





Community Region Boundary Line Amendment Request