



# The Lake Tahoe Regional Plan & Meyers Area Plan

El Dorado County Board of Supervisors October 7<sup>th</sup>, 2013









13-1270 A 1 of 39





### **Presentation Summary**


1. Regional Plan Update Overview

2. Summary of the Meyers Area Plan

3. Next Steps

# Context for Regional Plan Update

- Threshold
   Evaluation
- Socioeconomic Conditions



#### 2011 THRESHOLD EVALUATION

TAHOE REGIONAL PLANNING AGENCY



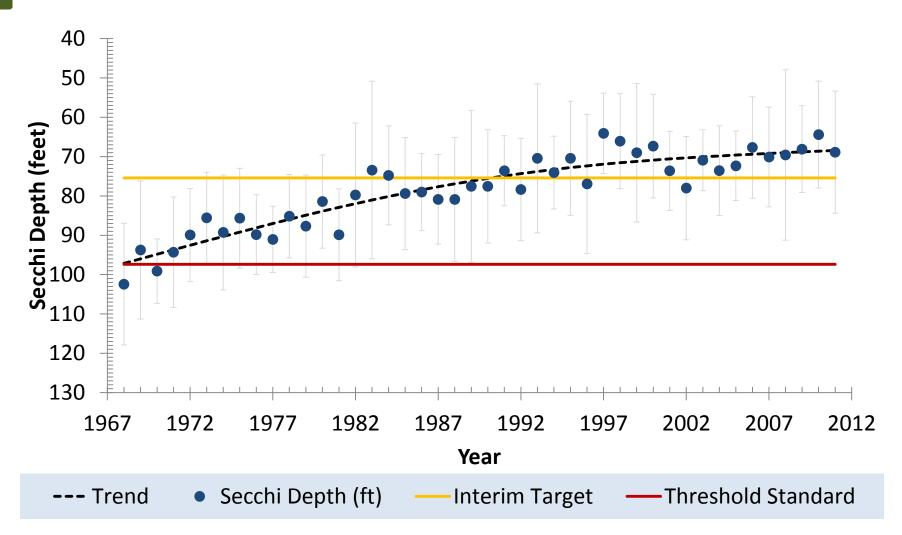






Lake Tahoe

imagine. plan. achieve.



13-1270 A 4 of 39

# Context: Water Quality

Atmospheric

Deposition

15%

Non-Urban

Upland

9%-

**Fine Sediment Particles** 

Shoreline Erosion

<1%

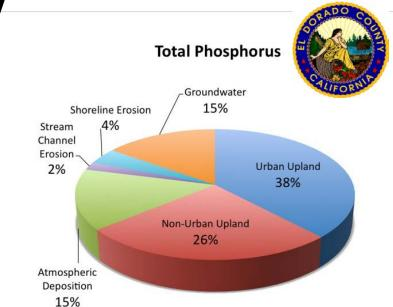
**Urban** Upland

72%

Stream Channel

Erosion

4%~



TAHOE

AGENCY

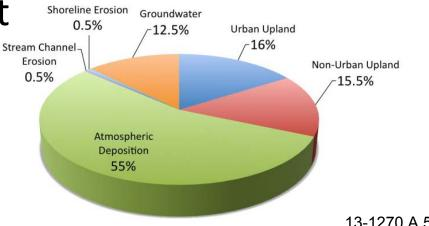
**REGIONAL PLANNING** 

#### <u> Urban Upland + Atmospheric</u>

LAKE TAHOE

87% of Fine Sediment 53% of Phosphorus <sup>™</sup> 71% of Nitrogen

#### **Total Nitrogen**



13-1270 A 5 of 39

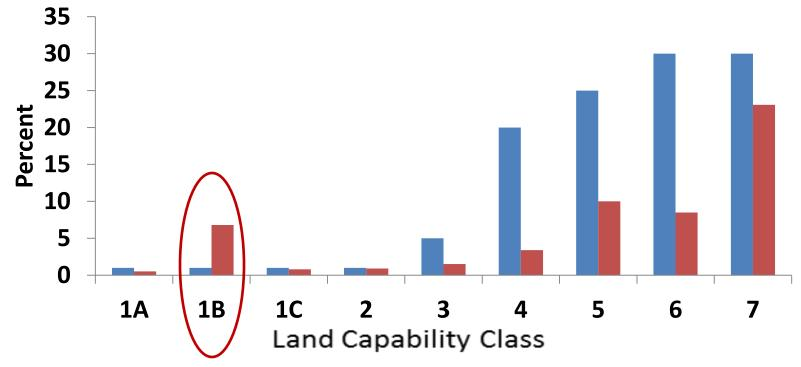






#### **Context: Coverage Threshold**

Water Quality, Soils, Vegetation, Wildlife, Scenic, etc



Total % Impervious Cover Allowed % Impervious Surface Within Class



#### **Context: Transportation**

LAKE TAHOE

- SB-375 Sustainable Community Strategy
  - Requires 5% per-capita vehicular Greenhouse Gas Emission Reduction by 2035
- Traffic, Air Quality and Noise Standards





TAHOE

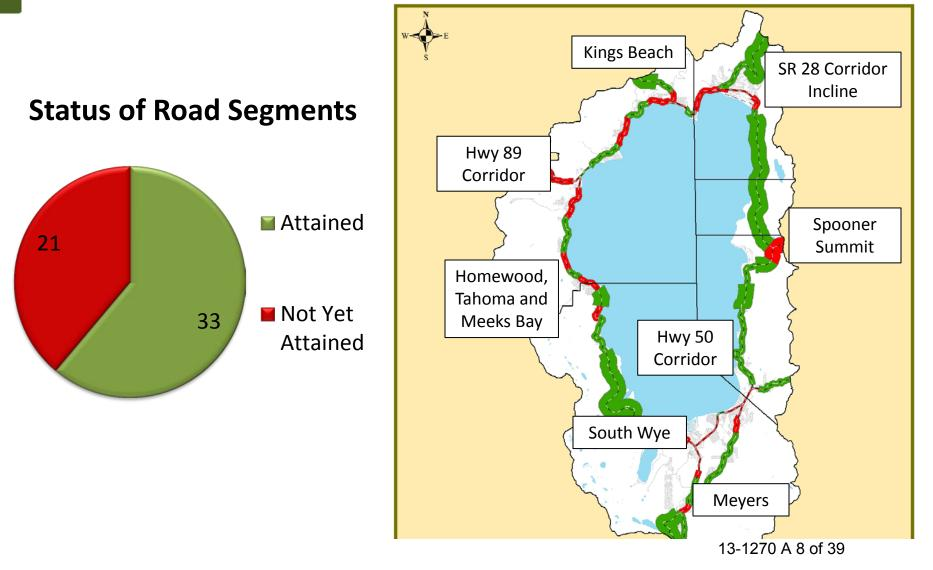
**REGIONAL PLANNING** 

AGENCY

#### **Context: Scenic Quality**

LAKE TAHOE

imagine. plan. achieve.



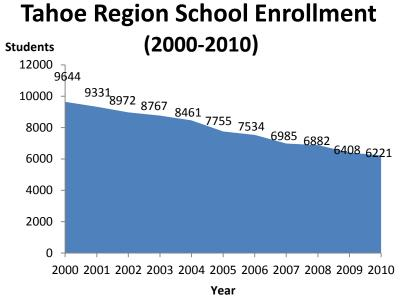
### **Context: Socioeconomic Conditions**

• 20% Employment Decline - 2001-09

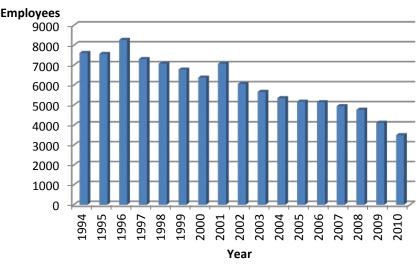
**AKE TAHOE** 

nagine, plan, achieve

- 12%-19% Unemployment Rate 2010
- Housing Prices Exceed Prevailing Wages
- 49% 65% Second Home Ownership 3 Schools Closed



South Lake Tahoe Gaming Employees (1994-2010)







13-1270 A 9 of 39

# Regional Plan Update Priorities

LAKE TAHOE

imagine. plan. achieve.

- Maintain Effective Programs
- Accelerate
   Environmental
   Improvement
- Focus TRPA on Regional Priorities







REGIONAL PLAN

TAHOE REGIONAL PLANNING AGENCY

lake Tahoe



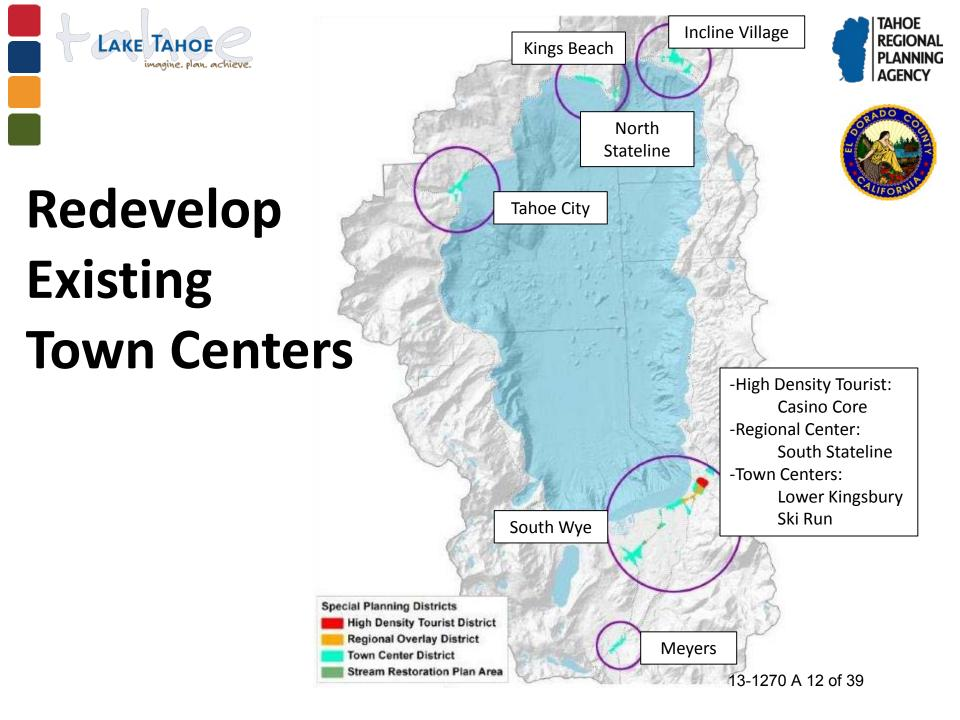




## **Environmental Redevelopment**

#### To improve the <u>environment</u> and <u>economy</u>



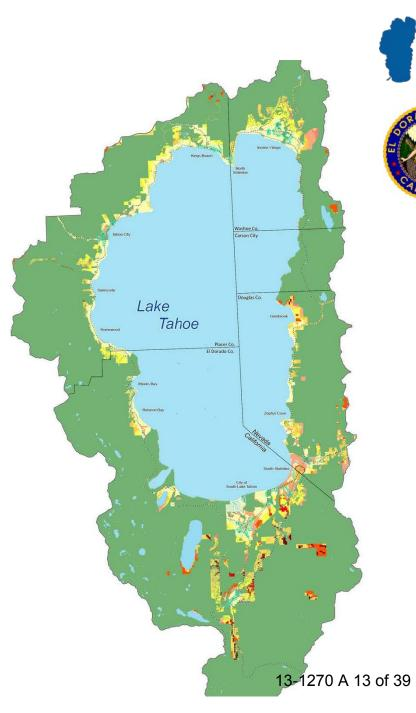


# Transfer of Development

LAKE TAHOE

magine, plan, achieve,

- Incentives provided for transfers from outlying and/or sensitive lands
- Use Bonus Units, CFA and TAU as Match



tahoe Regional







### Area Plan Framework

- Plan & Code Consistency
- Expands Existing MOU System
- One Stop Permitting for Most Projects

Plans/Codes of other governmental agencies

**Area Plans/Codes** 

TRPA Regional Plan/Codes

www.trpa.org/regional-plan/area-plans/

13-1270 A 14 of 39





### Area Plan Framework

- Comprehensive Plans & Code for Communities/Areas
- Increased Local Control within Regional Limits
- Existing Plans & Code Remain until Approval
- Oversight System

www.trpa.org/regional-plan/area-plange/ 15 of 39







# Area Plan Content

- Current Conditions
- Land Use
- Transportation
- Conservation
- Recreation
- Public Services and Facilities
- Implementation
- Implementing Ordinances









# Area Plan Content

- Parcel Rezoning
- Increased Capacity in "Centers"
- Area-Wide BMPs
- Area-Wide Coverage
- Alternative Parking
- Substitute Standards









# Area Plan Content

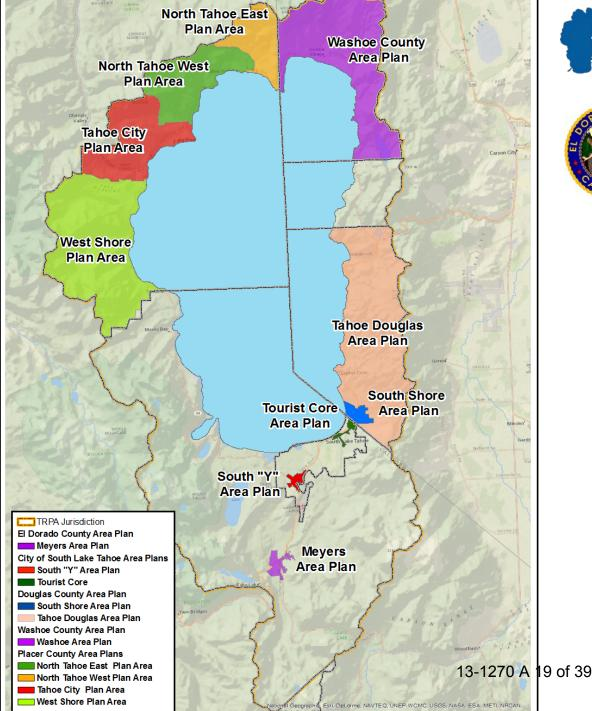
#### **Community Design Standards**

- Bike, Pedestrian and Transit Facilities
- Protection of Scenic Views
- Architectural Standards
- Height and Density Variations
- Sensitive Land Protection and Open Space Connectivity
- Up to 4 stories (56 feet) with Findings
- Up to 25 units/acre (Residential) and 40 units/acre (Tourist)
- Transitional Height Limits

# Area Plans in Progress

LAKE TAHOE

imagine. plan. achieve.









# The Meyers Area Plan






TAHOE REGIONAL PLANNING AGENCY EL DORADO COUNTY















# Area Plan Purpose

- Comprehensive land use and development plan for Meyers,
- Realize Meyers Community Vision,
- Assist in achieving TRPA's Thresholds,
- Implement Sustainable Communities Strategy,
- Implement policy direction of Regional Plan and General Plan.





### **Process to Date**

May 2012: Community Visioning Workshop

June 2012: Stakeholder Interviews

August 2012: Community Meeting to Establish Advisory Council

<u>Sep. 2012 – Feb. 2013</u>: Reviewed Input and Identified Priorities

February 2013: Community Workshop

<u>Feb. – Sep. 2013</u>: Created Draft Area Plan

September 2013: Public Workshop



# Community Vision

AKE TAHOE



Meyers is an ideally situated, spacious and walkable mountain community that values sustainability, health, wellbeing and the natural environment. Uniquely concentrated with yearround outdoor sport and recreational opportunities, the Meyers mountain culture is the hallmark of our thriving local-based economy boasting a diverse commercial and retail environment, welcoming visitors and providing residents with an extraordinary place to live, work and play. 13-1270 A 23 of 39


# Community Priorities

• Maintain unique character

Lake Tahoe

imagine. plan. achieve.

- On-the-ground improvements
- Simplify permitting









### **Developing the Plan**

#### Community Input & Vision

Regional Plan for the Lake Tahoe Basin

#### Other Plans




#### MEYERS AREA PLAN

TAHOE REGIONAL PLANNING AGENCY EL DORADO COUNTY







lake tahoe

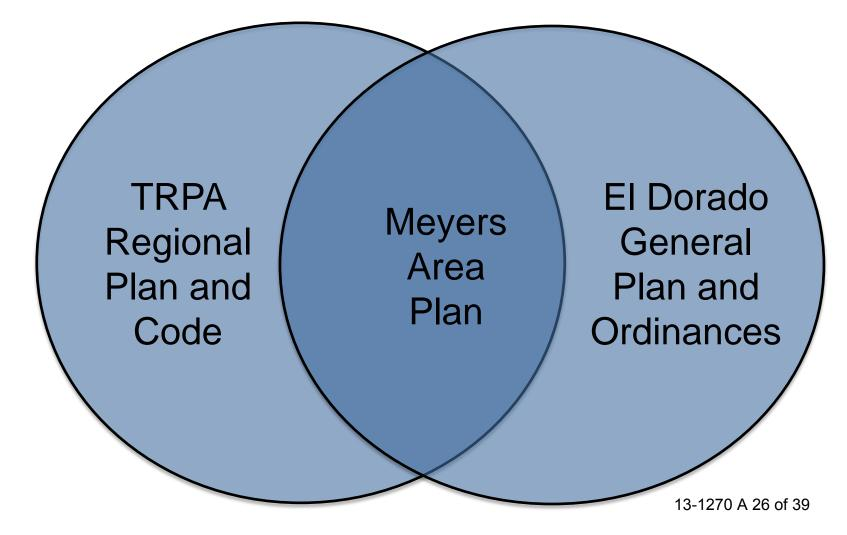
13-1270 A 25 of 39



#### **Consistency and Streamlining**

LAKE TAHOE

imagine. plan. achieve.

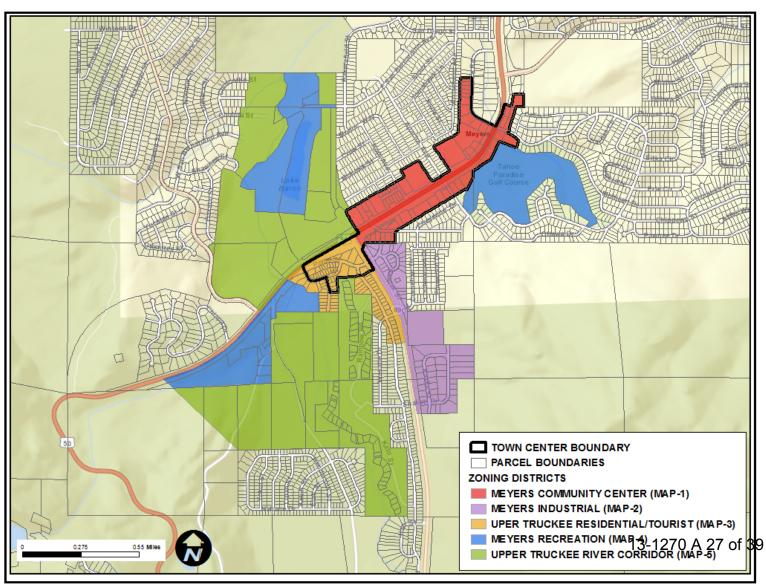








### Land Use and Zoning





# **Design Standards & Guidelines**




	1	1	5	1	d'
HOP IN	Ц	6	y	2	R5

LAKE TAHOE


imagine. plan. achieve.

TAHOE REGIONAL PLANNING AGENCY EL DORADO COUNTY





MEYERS AREA PLAN Design Standards and Guidelines





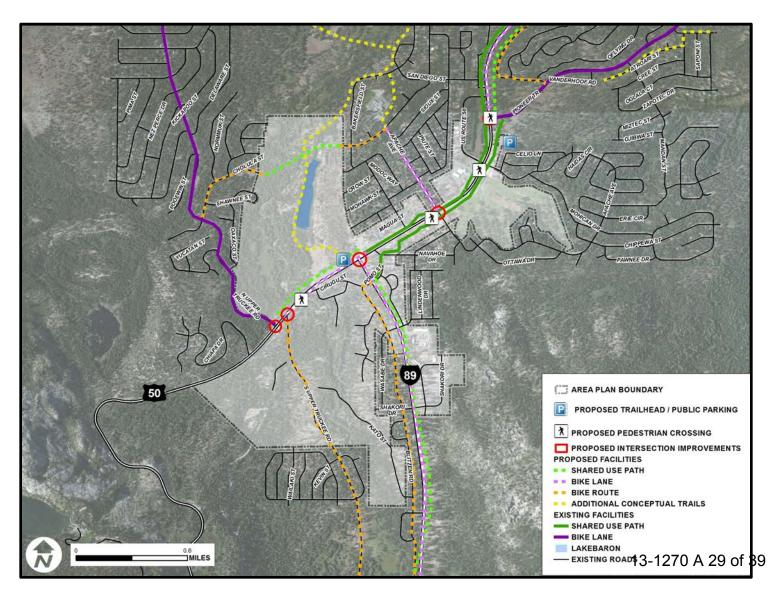








#### Transportation

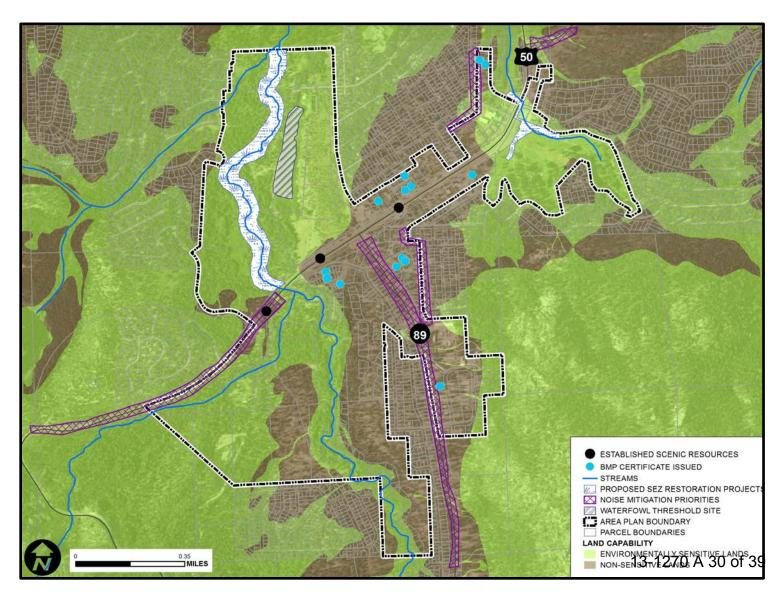




#### Conservation





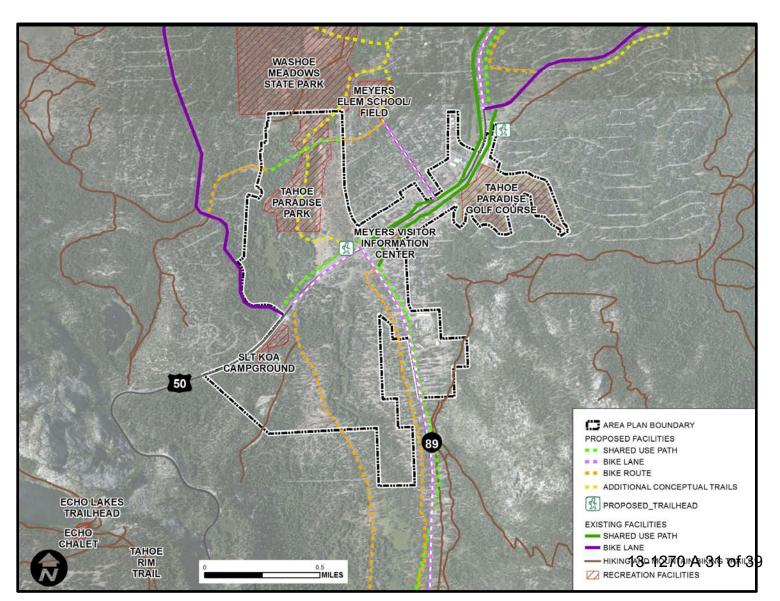


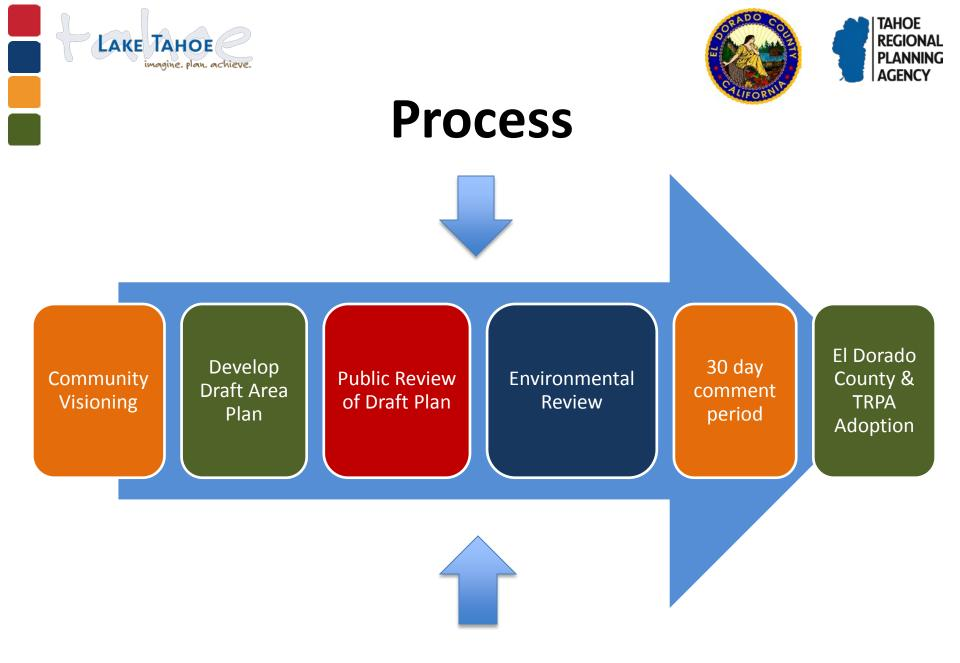


#### Recreation









# Reviewing the Plan

#### Draft Area Plan available at:

LAKE TAHOE

#### <u>www.edcgov.us/</u> <u>Meyers/</u>

#### **The Meyers Vision**

Meyers is an ideally situated spacious and walkable mountain community that values sustainability, health, well-being, and the natural environment. Uniquely concentrated with year-round outdoor

sport and recreational opportunities, the Meyers mountain culture is the hallmark of our thriving local-based economy, boasting a diverse commercial and retail environment, welcoming visitors and providing residents with an extraordinary place to live, work, and play.

#### What is the Meyers Community Advisory Council?

Formerly known as the Meyers Roundtable, the MCAC will be the liaison between Meyers and its surrounding communities and El Dorado County staff for the purpose of overseeing the updating and implementation of the Meyers Community Plan. Additionally, the Council will serve as the mechanism for all the communities to discuss issues of importance that may impact our overall vision. **All residents and businesses in the**  Norma Santiago District 5 Supervisor 330 Fair Lane Placerville, CA 95667 bosfive@edcgov.us

TAHOE

**REGIONAL PLANNING** 

AGENCY

Local Number (530) 621-6577 From South Lake Tahoe (530) 573-7955 Ext 6577 From El Dorado Hills (916) 358-3555 Ext 6577 Toll Free (800) 491-6642 Fax (530) 622-3645

unincorporated area of El Dorado County on the South Shore are invited to actively participate in the realization of this vision. Selection of the council will take place during the course of the meeting.

What is the Meyers Area Plan? The Meyers Area Plan is the comprehensive long-term plan for the Meyers Community. It seeks to achieve the Meyers vision and recognizes Meyers unique characteristics. The Meyers Community Advisory Council worked closely with El Dorado County and Tahoe Regional Planning Agency (TRPA) staff to update the existing Meyers Community Plan and convert it into the Draft Meyers Area Plan.

El Dorado County, TRPA, and the Meyers Community Advisory Council are seeking public comments on the Draft Meyers Area Plan. Members of the public are encouraged to **submit comments by October 11, 2013**. Comments should be sent to MeyersAreaPlan@edcgov.us or PO Box 5310, Stateline, NV, 89449. After October 11th, the Draft Meyers Area Plan will be revised to address public comments. A revised Area Plan and associated environmental documentation will then be released for a second 30 day public comment period prior to adoption of the Plan.

**Community Workshop:** An informational workshop on the Area Plan will be held on Wednesday, September 11, 2013 from 6:00 pm - 9:00 pm at the CCC Building located at 1949 Apache Ave, South Lake Tahoe, CA

Draft Meyers Area Plan September 4, 2013

Draft Meyers Area Plan Appendices September 4, 2013

13-1270 A 33 of 39







# **Providing Input**

- By Email: <u>MeyersAreaPlan@edcgov.us</u>
- Online:
   <u>www.edcgov.us/Meyers/</u>
- By Mail:
  PO Box 5310
  Stateline, NV 89449
- Leave a voicemail:
  (530) 686-5510





# **Next Steps**



- El Dorado Planning Commission Informational
- TRPA Regional Plan Committee Informational
- CEQA Process
- Public Workshop
- El Do Planning Commission Recommendation
- El Do Board of Supervisors Adoption
- TRPA Regional Plan Committee Recommendation
- TRPA Advisory Planning Commission Recommendation
- TRPA Governing Board Adoption



13-1270 A 36 of 39

# **Implementing the Area Plan**

- Update MOU with TRPA
- Engage Stakeholders
- Seek Funding

Lake Tahoe

imagine. plan. achieve.

Construct Projects





# **MOU Update**

#### County currently has three (3) MOUs w TRPA

- Delegation
  - Residential Permitting
  - Transfers/Banking
  - Exemption
    - Public Works



tahoe Regional

# **Project Implementation**

- Meyers Welcome Sign
- Meyers Water Quality Project
- Pat Lowe Bike Path Rehabilitation
- Catalyst Project

LAKE TAHOE

imagine. plan. achieve.



### Thank You!



# **Questions**?