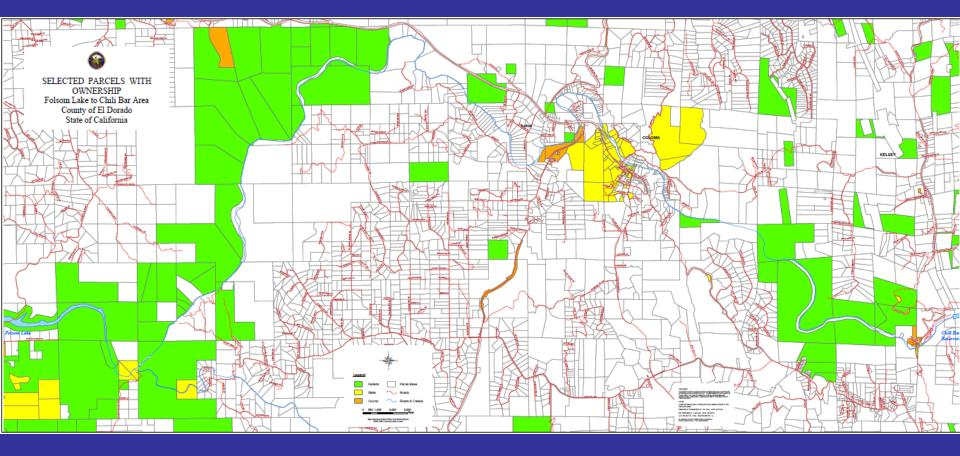
2014 South Fork of the American River Annual Report

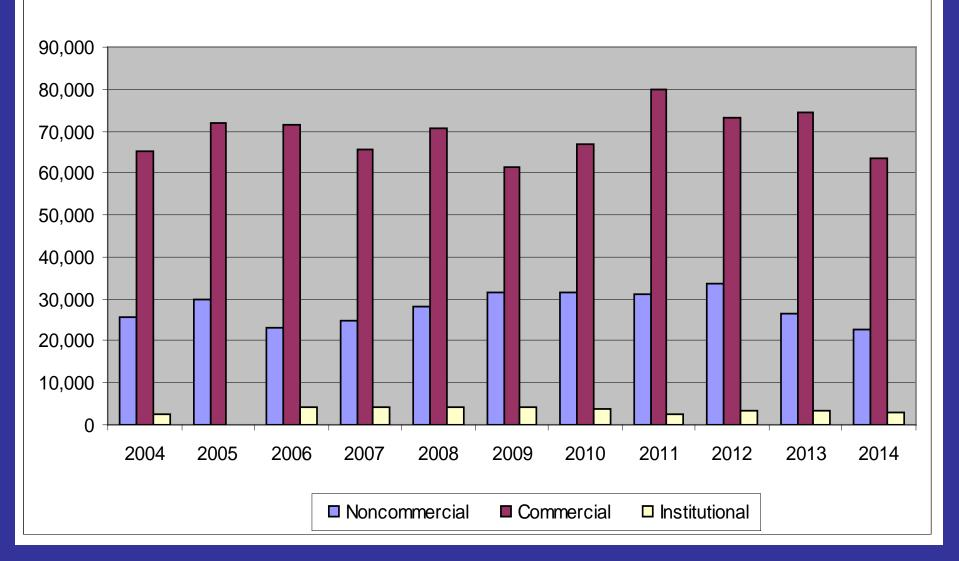
REP

-Noah Triplett

5-0359 B 1 of 11



River Use 2004 - 2014





Counts between Coloma and Hwy 49

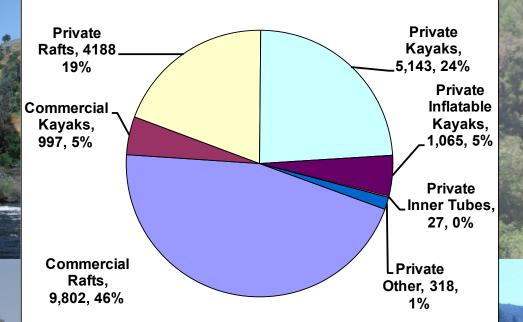
11:48 AM - 4:28 PM Friday July 4, 2014	People	Rafts	Kayaks	Inflatable Kayaks	Tubes	Other	Alcohol / open containers	% Alcohol / open containers	*PFD Violations	% *PFD Violations
Total	1005	118	33	22	224	16	24	2.4%	27	2.7%
Private	504	42	33	22	224	16	24	4.8%	27	5.4%
Commercial	455	69	0	0	0	0	0	0.0%	0	0.0%
Institutional	46	7	0	0	0	0	0	0.0%	0	0.0%

10:58 AM - 4:15 PM Saturday July 5, 2014	People	Rafts	Kayaks	Inflatable Kayaks	Tubes	Other	Alcohol / open containers	% Alcohol / open containers	*PFD Violations	% *PFD Violations
Total	1060	109	75	46	280	24	38	3.6%	29	2.7%
Private	644	42	75	46	280	24	38	5.9%	29	4.5%
Commercial	396	63	0	0	0	0	0	0.0%	0	0.0%
Institutional	20	4	0	0	0	0	0	0.0%	0	0.0%

10:30 AM - 4:38 PM Sunday August 31, 2014	People	Rafts	Kayaks	Inflatable Kayaks	Tubes	Other	Alcohol / open containers	% Alcohol / open containers	*PFD Violations	% PFD Violation s
Total	1280	165	49	45	247	9	20	1.6%	18	1.4%
Private	671	54	49	45	245	9	20	3.0%	18	2.7%
Commercial	609	111	0	0	0	0	0	0.0%	0	0.0%
Institutional	0	0	0	0	2	0	0	0.0%	0	0.0%



Water Craft on Class III Section in 2014



13130





