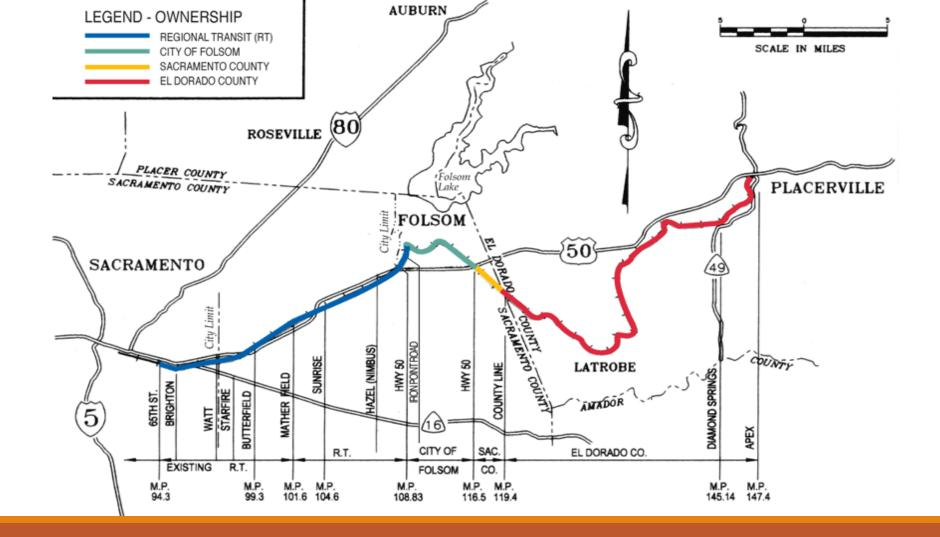
Sacramento Placerville Transportation Corridor Alternatives Analysis

EL DORADO COUNTY TRANSPORTATION COMMISSION





Sacramento Placerville Transportation Corridor

Goal of the Project

To give public officials and community members the technical analysis needed to make informed decisions about prioritizing, funding and implementing improvements to the SPTC that will provide the public with the greatest benefit.





Historic Station In El Dorado

Photo: El Dorado County Historical Museum

15-0434 B 4 of 35

History of the Corridor

1860's – Placerville and Sacramento Valley Railroad constructed

1888 – Extended from Shingle Springs to Placerville

1898 – Purchased by Southern Pacific Transportation Company (SP)

1986 – SP ended freight service on the Placerville Branch of agricultural, mineral and timber resources

1991 – SPTC Joint Powers Authority (JPA) was formed: County of El Dorado, City of Folsom, County of Sacramento, and the Sacramento Regional Transit District (RT)

1993 – Southern Pacific filed to abandon freight service on 39 miles of the corridor between Folsom and Placerville





Maintenance of Way

Photo: Facebook El Dorado Western Railroad

15-0434 B 6 of 35

Recent Events

1993 – SPTC Joint Powers Authority (JPA) filed offer of financial assistance (OFA) through the Rails to Trails Act

1996 – Negotiations concluded and SPTC JPA purchased 53 miles of the corridor, 39 miles reserved for Interim Trail Use and Railbanking (Folsom to Placerville)

1987 - 2005 – Sacramento Regional Transit built and extended the Gold Line Light Rail Service in SPTC (Sacramento to Folsom)

2008 – P&SVRR formed and started running excursion vehicles in 2011

2010 – El Dorado Western Railway was formed & maintenance of way progressed

2011 – Segmentation Plan Approved by El Dorado BOS, but unanimously rejected by other JPA members

2014 – Various improvements and maintenance by volunteer user groups





Numerous active volunteers are working to improve the corridor

15-0434 B 8 of 35

Transportation Modes

Reinstating Freight Rail

Light Rail

Excursion Train

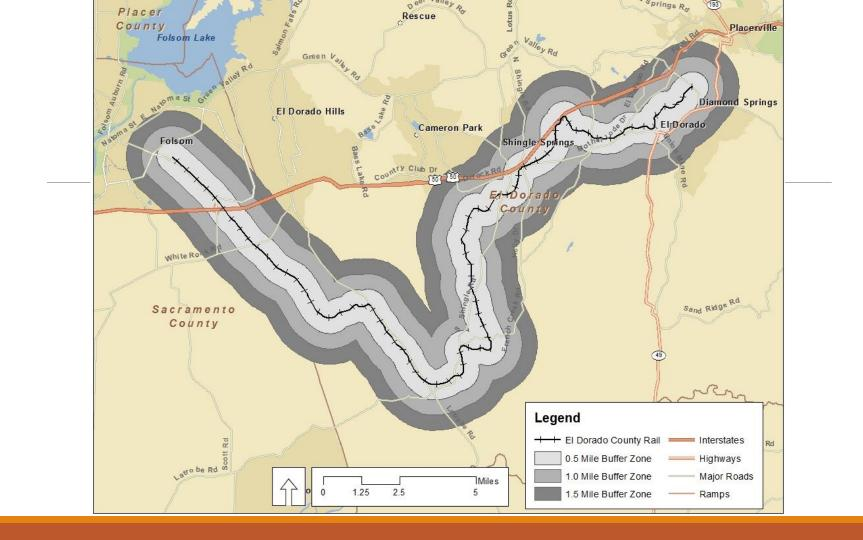
Road Cycling

Mountain Biking Equestrian

Hiking

Walking / Jogging





Characteristics of the SPTC

Sources: County of El Dorado, 2015; County of Sacramento, 2015; BAE, 2015.

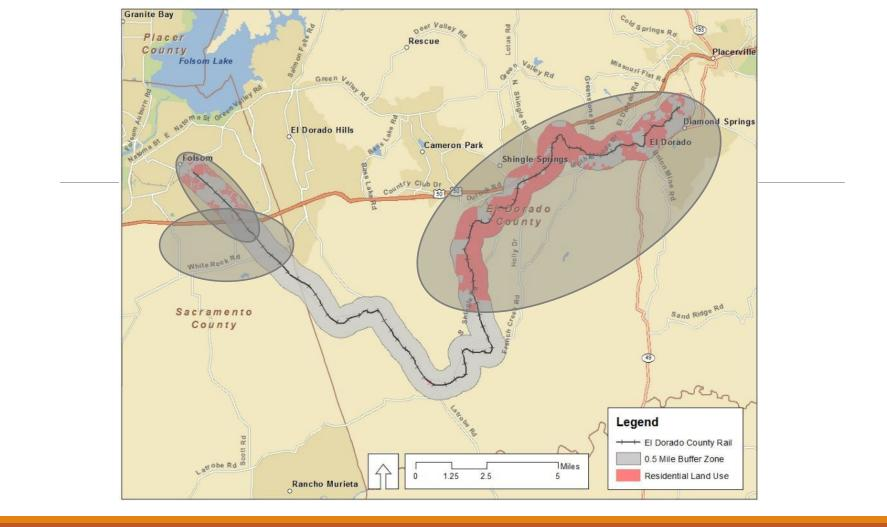
Characteristics of the SPTC

Households			
Buffer Area	2010	2035	
0.5 Miles	6,200	11,900	
1.0 Miles	8,000	12,200	
1.5 Miles	7,700	10,400	
Total, Cumulative	21,900	34,500	

Jobs		
Buffer Area	2010	2035
0.5 Miles	11,600	20,400
1.0 Miles	9,900	17,400
1.5 Miles	8,700	12,500
Total, Cumulative	30,200	50,300

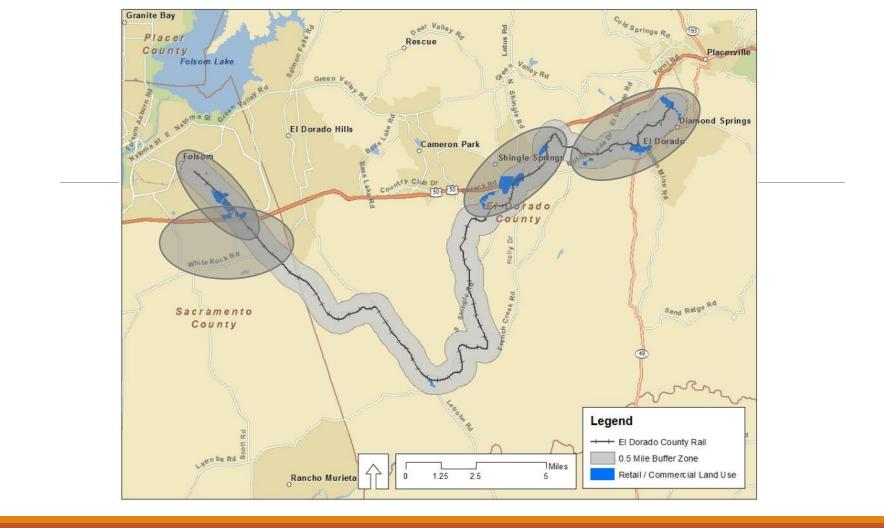
Sources: Fehr & Peers, El Dorado County Transportation Model, 2015; BAE, 2015.






Residential Uses - 0.5 Mile Buffer

Sources: County of El Dorado, 2015; County of Sacramento, 2015; BAE, 2015.



Commercial Uses - 0.5 Mile Buffer

Sources: County of El Dorado, 2015; County of Sacramento, 2015; BAE, 2015.



Case Study Findings

15-0434 B 14 of 35 14 Paulinskill Valley Trail Warren County & Sussex County, New Jersey

User Visits: 9,128-11,416 per year

Length: 27.5 miles

Surface: Crushed Stone and Dirt

Amenities:

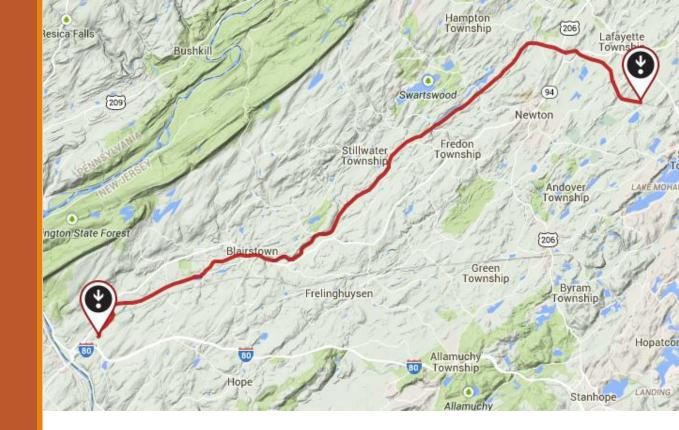
Paulinskill River Woodlands

Trail Usage:

Walking (42.0%) Cycling (39.7%) Riding (6.2%)

Proximity:

Columbia, NJ (1.7 miles) Newark, NJ (55 miles) New York, NY (65 miles)



2011 Survey Res	ults	
	Percent of	Average
Spending Type	Respondents	Dollars Speng
Hard Goods	70%	\$371.91 (Annually)
Soft Goods	37%	\$9.93 (Person/Trip)
Lodging	3%	\$104.44 (Per Night)
Total Spending		\$96,700-\$120,290 (Annually)

Armstrong Trail Ford City, Pennsylvania

User Visits: 80,638 per year

Length: 34.8 miles

Surface: Paved

Amenities:

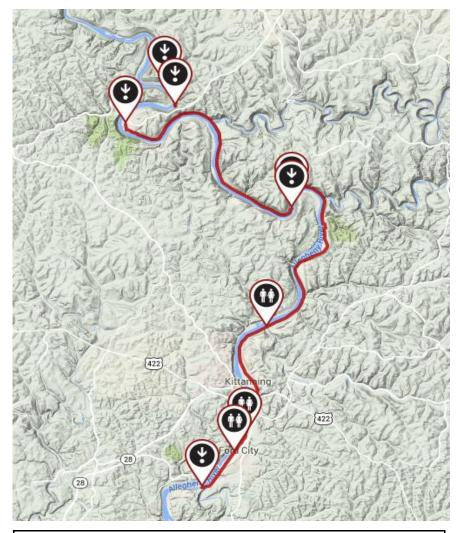
Allegheny River Benches, Tables, Toilets

Trail Usage:

Walking (41.8%) Cycling (40.5%) Other (17.7%)

Proximity:

Ford City, PA (0.0 miles) Butler, PA (25 miles) Pittsburgh, PA (25 miles)



2011 Survey Results

	Average
Respondents	Dollars Speng
80%	\$194.69 (Annually)
65%	\$8.35 (Person/Trip)
3%	\$52.00 (Per Night)
	\$897,442 (Annually) 15-0434 B 16 of 3
	80% 65%

Heritage Rail Trail York County, Pennsylvania

User Visits: 281,145 per year

Length: 21.5 miles

Surface: Crushed Stone and Asphalt

Amenities:

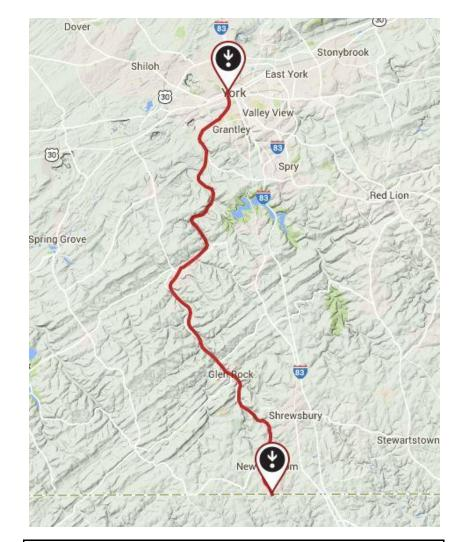
Codorus Creek Hanover Junction & New Freedom Train Stations

Trail Usage:

Walking (24.8%) Cycling (54.9%) Nature Study (4.0%)

Proximity:

York, PA (0.0 miles) Baltimore, MD (30 miles) Washington D.C. (60 miles)



2012 Survey Results

Spending Type	Percent of Respondents	Average Dollars Speng
Hard Goods	89%	\$356.59 (Annually)
Soft Goods	70%	\$13.28 (Person/Trip)
Lodging	6%	\$92.67 (Per Night)
Total Spending		\$7,520,494 (Bmp) alys



Heritage Rail Trail

15-0434 B 18 of 35



Heritage Rail Trail – Steam Engine

15-0434 B 19 of 35 19

Sierra Dinner Train _{Oakdale, CA}

Length: 51 miles

Round Trip: 3 hours

Themed Trips:

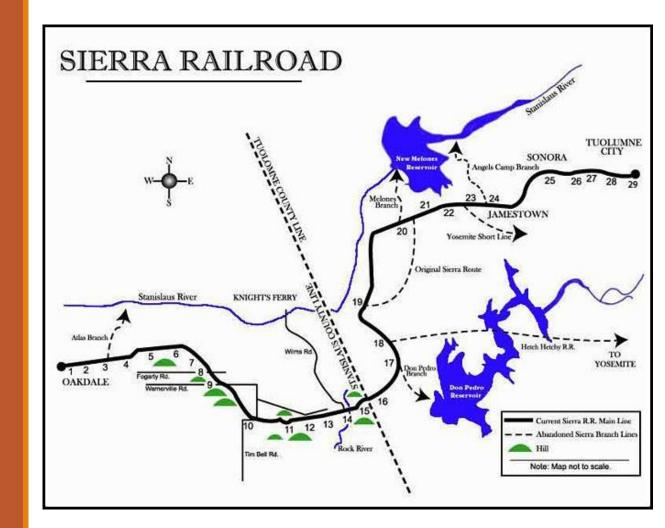
Saturday night dinner Champagne brunch Zombie train Beer train Christmas train, etc.

Proximity:

Oakdale (0.0 miles) Modesto (17 miles)

Cost:

\$60-\$89 (Dinner themes) \$60-\$74 (Daytime themes) 50% of adult price for children





Sierra Dinner Train

15-0434 B 21 of 35



Sierra Dinner Train (Continued)

15-0434 B 22 of 35

Sacramento Placerville Transportation Corridor El Dorado County, California

User Visits: 821,500 path users per year 50,000 rail riders per year

Length: 31.0 miles

Surface: Rails with Asphalt Path

Amenities:

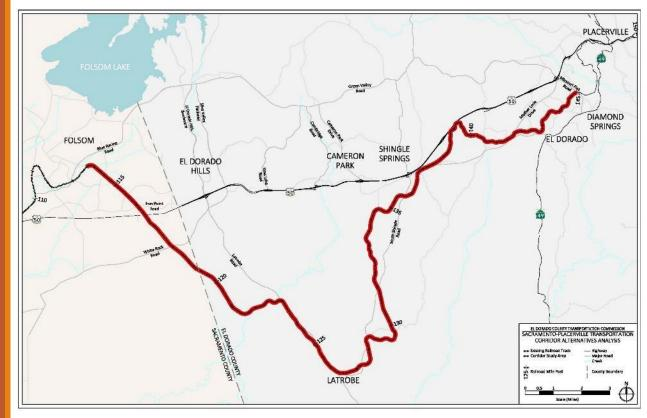
Historic Rail Park Scenic vistas Great weather all year Extension of the ARP

Usage:

Local Users (70.0%) Non-Local Users (30.0%)

Proximity:

Folsom, CA (0.0 miles) Placerville, CA (2.0 miles) Sacramento, CA (25 miles)



2035 Projections	
Spending Type	Annual Average Dollars Spent
Soft Goods	\$7,877,980
Hard Goods	\$2,710,560
Lodging	\$1,933,900
Rider Fees	\$390,000
Total Spending	\$12,912,440
	15-0434 B 23 of



El Dorado Western Excursion Train

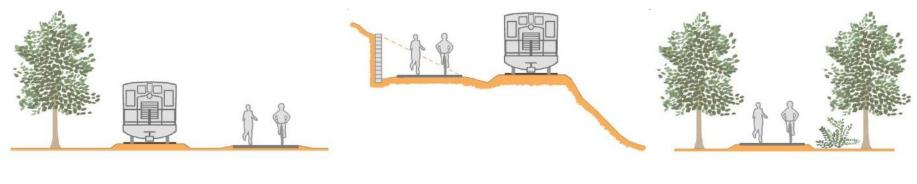
15-0434 B 24 of 35



PSVRR Howard #8 debuted during RailFest 2014



Hikers and bikers enjoy the corridor



Path off of the rail bed

Path off of the rail bed CONSTRAINED Path on the rail bed

Typical Path Sections

15-0434 B 27 of 35 27

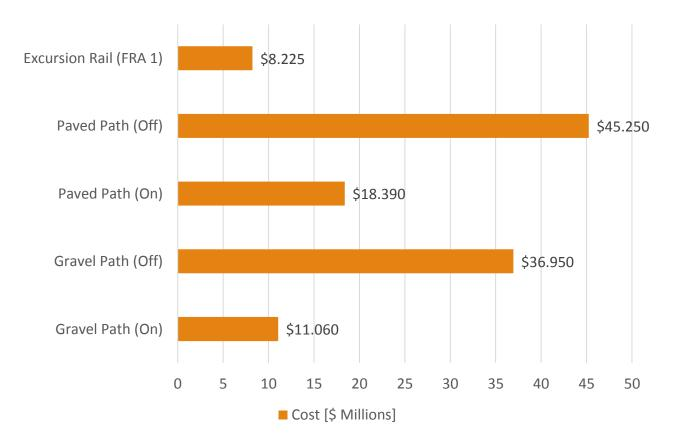


12 Bridges



34 Roadway Crossings

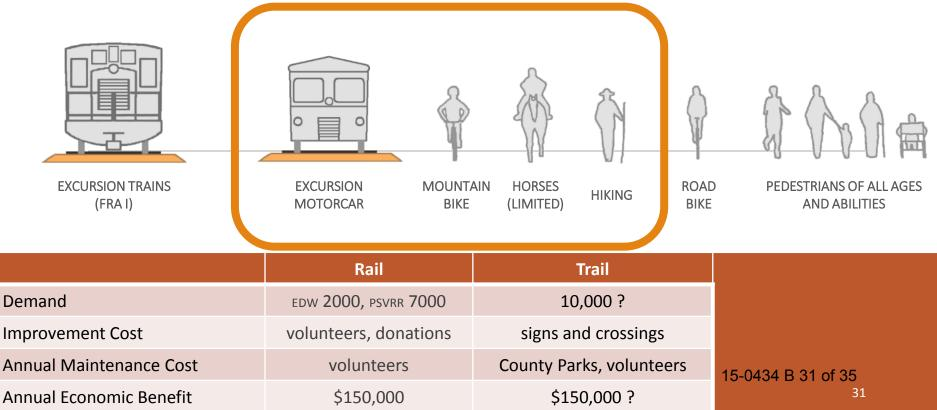
Comparative Costs

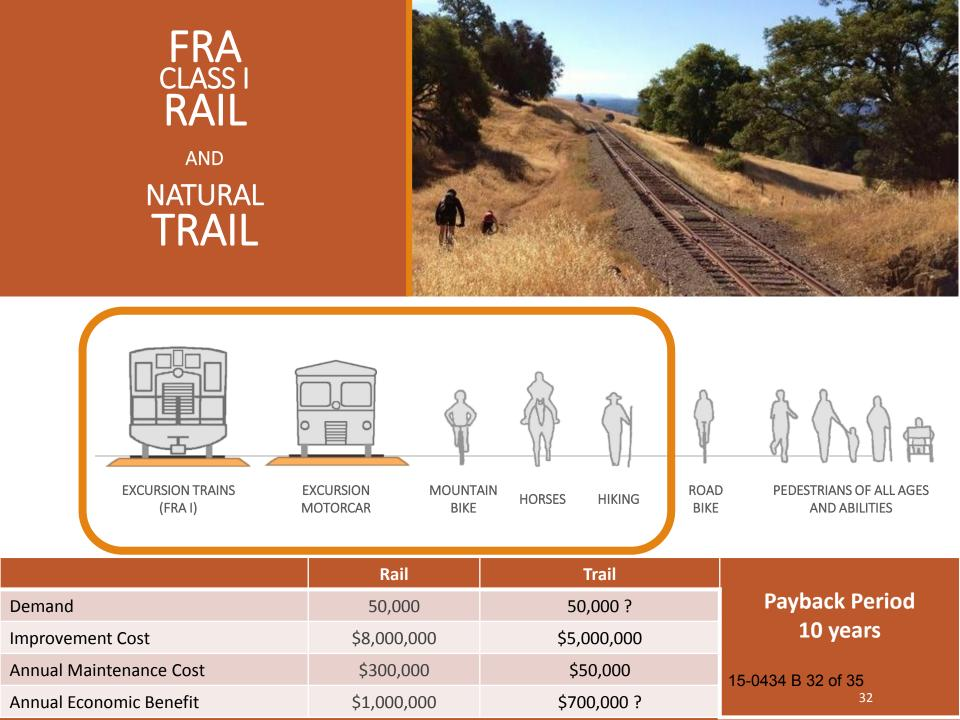


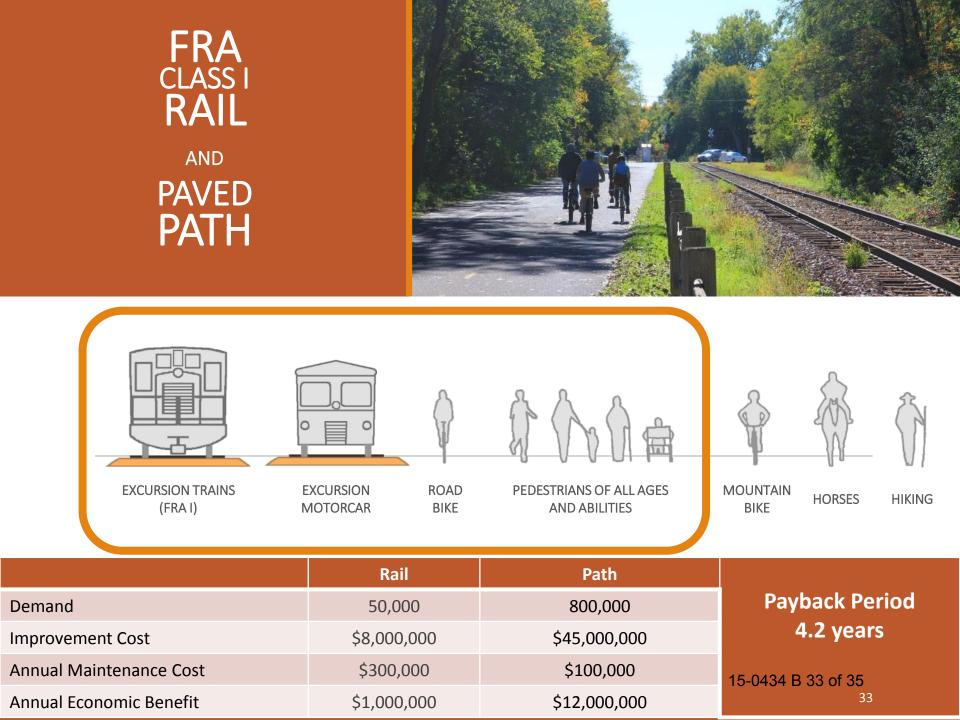



EXISTING CONDITIONS





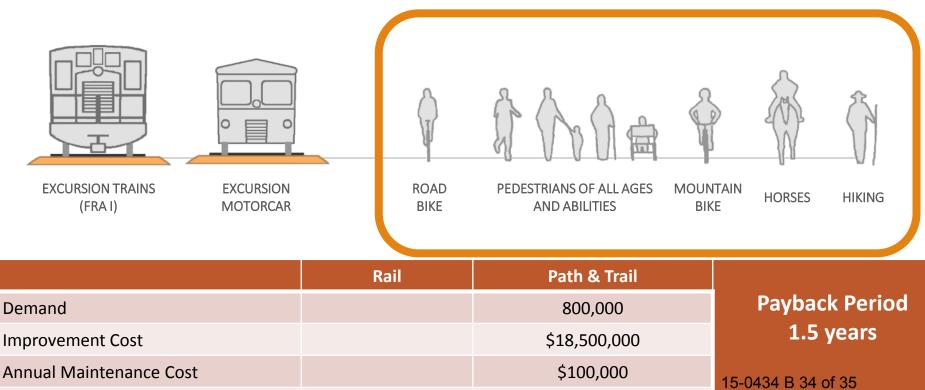






Annual Economic Benefit





\$12,000,000

34



Questions?

15-0434 B 35 of 35