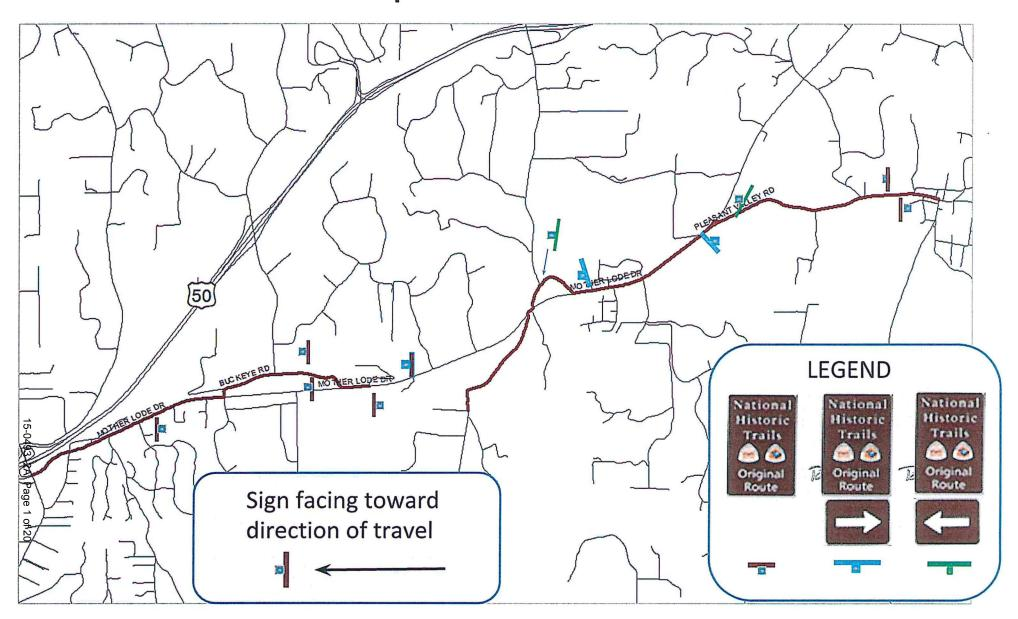
#### National Historic Trails Original Route Sign Proposed Locations



# National Historic Trails (Pony Express Trail) Original Route Proposed Sign Locations

Mother Lode Drive - 70' east of North Star on the south side facing west (eastbound traffic)

Buckeye Road - 1181' east of Shingle Springs Road on the south side facing west (eastbound traffic)

Buckeye Road - 881' northwest of Mother Lode Drive on the north side facing east (westbound traffic)

Mother Lode Drive - 425' east of Buckeye Road on the south side facing west (eastbound traffic)

Mother Lode Drive - 190' west of Doe Street on the north side facing east (westbound traffic) right arrow

**Greenstone Cutoff Road** - 215' north of Greenstone Road on the north side facing east (south-westbound traffic) left arrow

Greenstone Cutoff Road - 1145' north of Greenstone Road on the south side facing west (south-east bound traffic)

Mother Lode Drive - 70' west of Production Drive on the north side facing east (westbound traffic) right arrow

Mother Lode Drive - 1100' east of Kingvale Road on the south side facing west (eastbound traffic) right arrow

Pleasant Valley Road - 200' east of "All Way Stop" on Mother Lode Drive (eastbound traffic) left arrow

Pleasant Valley Road - 800' east of Mother Lode Drive on the south side facing west (eastbound traffic)

Pleasant Valley Road - 1205' west of Oriental Street on the south side facing west (eastbound traffic)

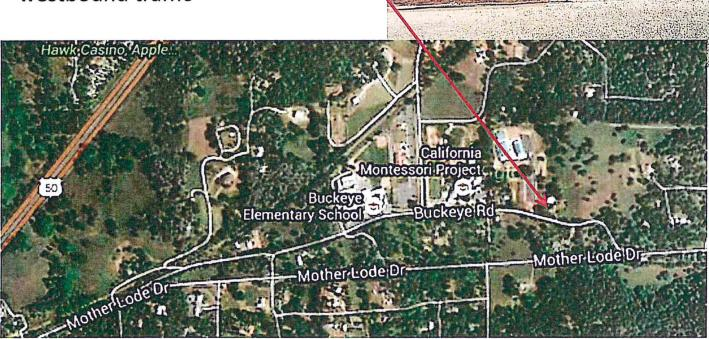
Pleasant Valley Road - 1080' west of Oriental Street on the north side facing east (westbound traffic)

Mother Lode Drive 70 feet east of North Star Road on the south side facing west for eastbound traffic



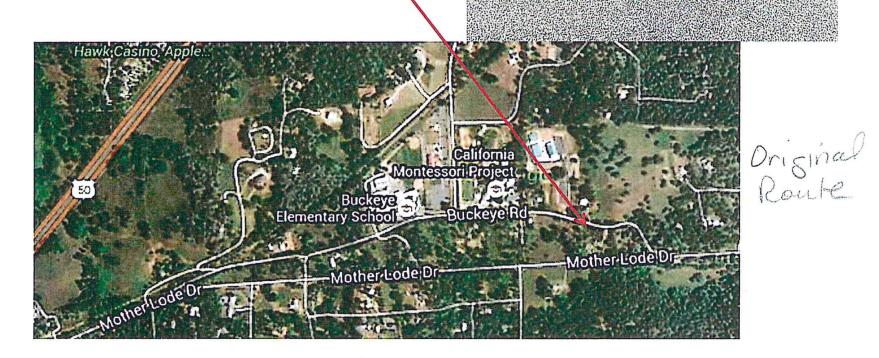
Original Route

Buckeye Road 881 feet northwest of Mother Lode Drive, north side, facing east for the westbound traffic



Original Route

Buckeye Road 1181 feet east of Shingle Springs Road on the south side facing west for the eastbound traffic

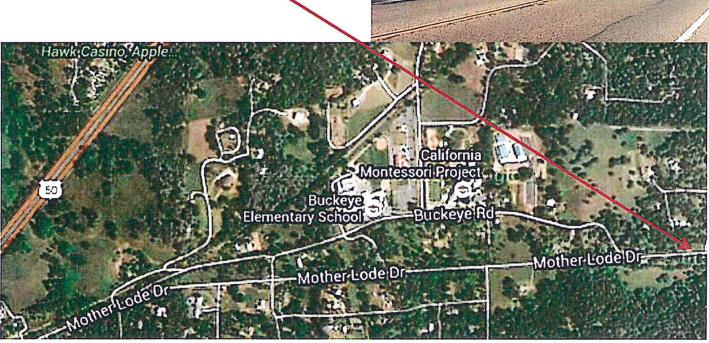


Mother Lode Drive 190 feet west of Doe Street on the north side facing east for westbound traffic. This one gets right arrow.





Mother Lode Drive 425 feet east of Buckeye Road on the south side facing west for the eastbound traffic



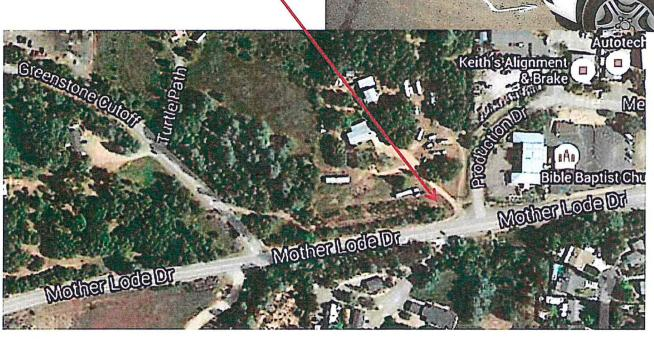


Greenstone Cutoff Road
1145 feet north of
Greenstone Road on the
north side facing east for the
westbound traffic. This will
have left arrow.



To Original Route

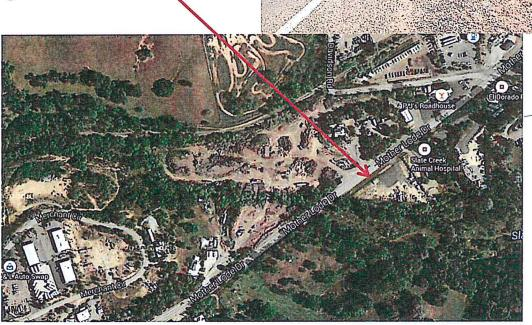
Mother Lode Drive 70 feet west of Production Drive north side facing east for westbound traffic. This one will get a right arrow.







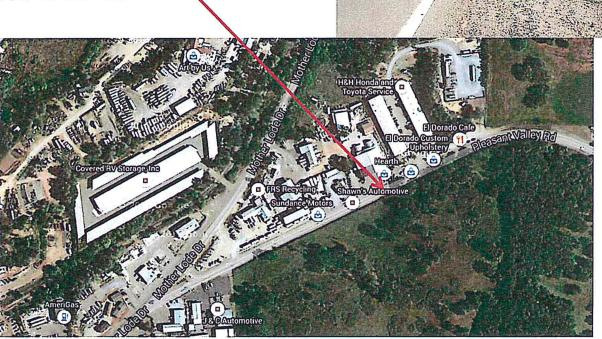
Mother Lode Drive 1100 feet east of Kingvale road on the south side facing west for eastbound traffic. This will have a right arrow.








Pleasant Valley Road 800 feet east of Mother Lode Drive on the south side facing west for the eastbound traffic.



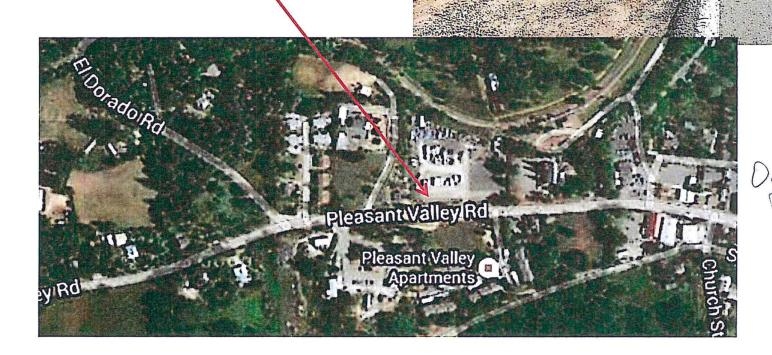


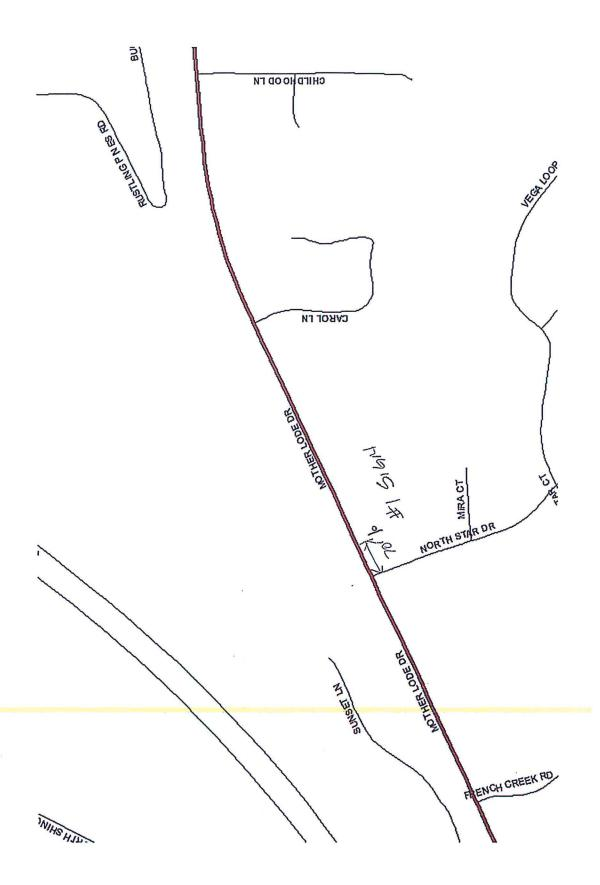
Pleasant Valley Road
1205 feet west of Oriental
Street on the south side
facing west for the
eastbound traffic.

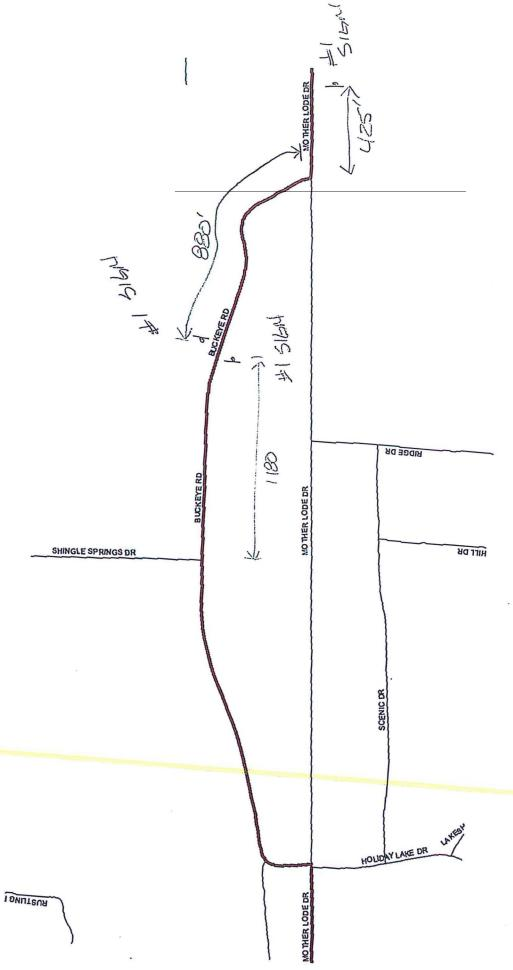




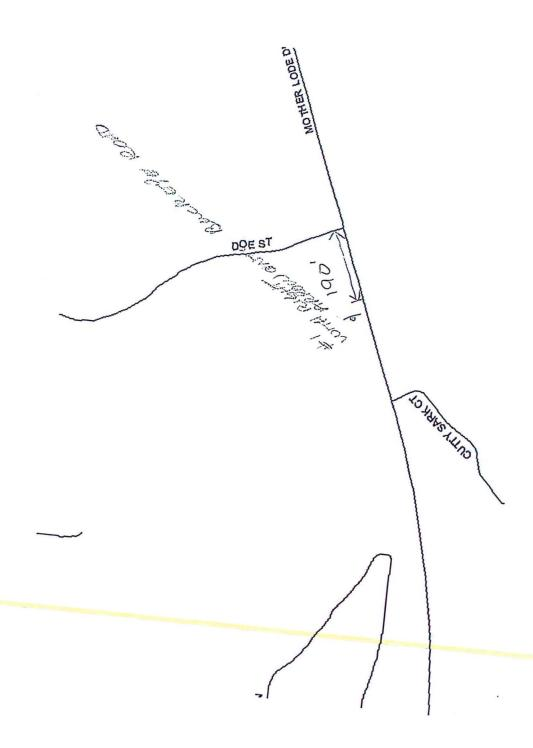
Pleasant Valley Road 1080 feet west of Oriental Street on the north side facing east for the westbound traffic.

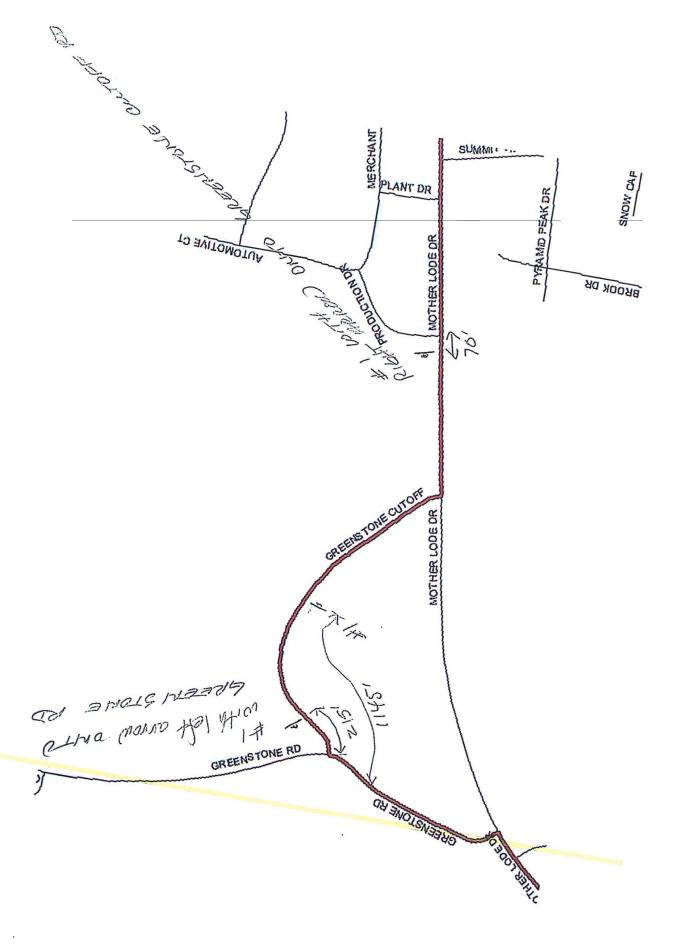






15-0493 2A Page 15 of 20





DAVIDSON RD KINGVALE RE



