El Dorado, County Recorder
William Schultz Co Recorder Office
DOC— 2015—0051559—00
Check Number je DOT
REQD BY DOT
Thursday, NOV 05, 2015 14:02:50
Ttl Pd \$84.00 Rcpt # 0001723517
MMP/C1/1-23

RECORDING REQUESTED BY AND RETURN TO:

County of El Dorado Board of Supervisors 330 Fair Lane Placewille, CA 95667

Us Forest Service Ice House Road Easement

## HIGHWAY EASEMENT DEED

Exempt from Documentary Tax Transfer Per R&T code 11922

### WITNESSETH:

WHEREAS, the GRANTEE has filed application under the provisions of the Act of Congress of August 27, 1958, as amended (23 USC Section 317), for the right of way of a highway over certain land owned by the United States of America in the State of California, which is under the jurisdiction of the Department of Agriculture, Forest Service; and

WHEREAS, the Federal Highway Administrator, pursuant to delegation of authority from the Secretary of Transportation, has determined that an easement over the land covered by the application is reasonably necessary for a right of way for County Road 147, Ice House Road, herein after referred to as the "Highway";

WHEREAS, the United States Department of Agriculture, acting by and through the Forest Service, has agreed to the transfer of a Highway Right of Way Easement, herein after referred to as the "Easement" by the Department, over the land to the Grantee;

NOW THEREFORE, the Department as authorized by law, does hereby grant to the Grantee, a non-exclusive Easement for the reconstruction, operation and maintenance of the said highway and use of the space above and below the established grade line of said Highway for highway transportation purposes, across, and upon the following described land owned by the United States of America, within the County of El Dorado, State of California, and being situated upon portions of land within the following Townships and Ranges of the Mt. Diablo Meridian:

Township 13 North, Range 14 East, Sections 13, 23 and 24,

Township 13 North, Range 15 East, Sections 5, 7, 8, 17 and 18

The easement for County Road 147 is more particularly described and depicted in the attached Exhibit 2A, Exhibit 2B, Exhibit 2C and Exhibit 2D.

If any subsequent survey of said highway shows that any portion crosses National Forest System land, not described herein, this Highway Easement Deed shall be amended to include the additional lands traversed.

Subject to the following terms, conditions, and covenants:

- 1. This Easement is subject to existing rights as of the date of this grant and the Grantee shall obtain additional rights as may be necessary relating to any such outstanding valid claims.
- 2. The Grantee shall maintain the right of way and highway facilities to acceptable standards of repair, orderliness, neatness, sanitation and safety.
- 3. Consistent with highway safety standards, the Grantee shall:
  - a. Comply with all Federal, State and local laws and regulations existing, or hereafter enacted or promulgated, concerning any hazardous material that will be used, produced, transported or stored within the right of way. Promptly and properly clean up, mitigate, and remedy, if necessary, all spills of petroleum products, hazardous materials, or other chemical or biological products;
  - b. Grantee shall not use the right of way for disposal of toxic or hazardous material, including asphalt.
- 4. The Grantee does hereby covenant and agree that it shall not transfer or assign any interest granted hereby without the prior written consent of the Department, to be granted or withheld in its sole discretion.
- 5. The Grantee will provide an opportunity for the Forest Supervisor to review plans for any significant realignment or reconstruction of the highway within the easement.
- 6. The Grantee, in consideration of the grant of this easement, does hereby covenant and agree as a covenant running with the land for itself, its successors and assigns that the provisions of Title VI of the Civil Rights Act of 1964 (78 Stat. 242) shall be complied with in that:
  - a. No person shall, on the grounds of race, color, or national origin, be excluded from participation in, be denied the benefits of, or be otherwise subjected to discrimination with regard to any facility located wholly or in part on, over, or under such lands hereby conveyed;
  - b. The Grantee shall use said easement and right of way so conveyed, in compliance with all requirements imposed by or pursuant to Title 49, Code of Federal Regulations, Department of Transportation, Subtitle A, Office of the Secretary, Part 21,

Nondiscrimination in Federally-Assisted Programs of the Department of Transportation, effectuation of Title VI of the Civil Rights Act of 1964, and said regulations as may be amended.

- 7. The discovery of a use by the Grantee incompatible with that described in this deed may terminate the easement and vest title in the United States. Upon notification of such termination, the Grantee shall reasonably restore the land subject to the easement to the condition which existed prior to the transfer and be responsible for its protection and maintenance until such time as the Grantee executes and records a quitclaim deed documenting the termination of the easement and the vesting of title in the United States.
- 8. The Grantee shall reestablish or restore public land monuments, other land monuments identifying property corners or witness markers disturbed or destroyed by construction, reconstruction, or maintenance according to instructions of the Bureau of Land Management, Department of the Interior or in accordance with standards established by applicable federal and state law.

AND further subject to the following terms, conditions, and covenants attached herewith and made a part thereof as stated in Exhibit 1.

IN WITNESS WHEREOF, I, Ricardo Suarez, Division Director, pursuant to delegations of authority from the Secretary of Transportation and the Federal

, ,	
IN WITNESS WHEREOF, I, Ricard Supports and to delegations of authority from the Secretary Highway Administrator, by virtue of authority in me vename as of the day and year first above written.	of Transportation and the Federal
GRANTOR: Federal Highway Administration	
Federal Highway Administration Division Director	
County of Jefferson State of Colorado.  Before me personally appeared said Ricardo acknowledged the foregoing instrument to be his free a 20_15	SUANCZ and and act and deed this 11th day of August.
(Seal)	
SANDRA S. DE PAULA Notary Public State of Colorado 20104027822 My Commission Expires August 3, 2049	otary Public  Ty commission expires Aug. 3, 2018

# **EXHIBIT 1**

## OPERATION, MAINTENANCE, AND CONSTRUCTION STIPULATIONS

This transfer being subject to the following terms and conditions as per FHWA and FS MOU:

- 1. Outstanding valid claims, if any, existing on the date of this grant, and the Grantee shall obtain such permission as may be necessary on account of any such claims.
- 2. The right-of-way should be nonexclusive with the FS retaining all rights to issue authorizations for uses not inconsistent or incompatible with highway use. The FS shall consult with the Highway Agent on appropriate stipulations to protect the roadway facility prior to the issuance of such authorization.
- 3. The FS will retain the right to any merchantable timber and all other resource materials not specifically appropriated, within the boundaries of the appropriation. The Highway Agent will notify the FS which timber or other resource materials within the appropriation are scheduled to be removed and the FS will determine whether a timber sale or other authorization for removal is appropriate.
- 4. All signing within the right-of-way will be installed and maintained by the Highway Agent. The Highway Agent will provide signs to mark National Forest boundaries (both for entering and leaving), intersecting Forest Service roads, directional signs to nearby National Forest information facilities which are staffed throughout the year, and signs to geographic or recreation areas. All signing will be in accordance with the Manual on Uniform Traffic Control Devices. Where feasible, the Highway Agent will install displays (panels or posters), furnished by the FS, at Interstate rest stops near National Forest.
- 5. The FS may provide conditions protecting the adjacent National Forest System lands from construction and maintenance activities which may cause off-right-of-way adverse effects, such as wildfire, chemical control of vegetation and animals, runoff drainage, and revegetation with nonnative species.
- 6. The Grantee and the Regional Forester shall make determination as to the necessity for archeological and paleontological reconnaissance and salvage within the right-of-way, and such reconnaissance and salvage to the extent determined necessary because of construction of the highway facility, is to be undertaken by the Grantee in compliance with the acts entitled An Act for the Preservation of American Antiquities, approved June 8, 1906 (34 Stat. 225, 16 U.S.C. 432-433), the Archaeological Resources Protection Act of 1979 (93 Stat. 721, 16 U.S.C. 470aa-470ll), and State laws where applicable.
- 7. The easement herein granted is limited to use of the described right-of-way and the space above and below the established grade line of the highway pavement for the purpose of operation and maintenance of an existing highway and does not include the grant of any rights for non-highway purposes or facilities: Provided, that the right of the Forest Service to use or authorize the use of any portion of the right-of-way for non-highway purposes shall not be exercised when such use would be inconsistent with the provisions

of Title 23 of the United States Code and of the Federal Highway Administration regulations issued pursuant thereto or would interfere with the free flow of traffic or impair the full use and safety of the highway, and, in any case, the Grantee and the Federal Highway Administration shall be consulted prior to the exercise of such rights; and Provided further, That nothing herein shall preclude the Forest Service from locating National Forest and other United States Department of Agriculture information signs on the portions of the right-of-way outside of construction clearing limits.

- 8. Consistent with highway safety standards, the Grantee shall:
  - a. Protect and preserve soil and vegetative cover and scenic and esthetic values on the right-of-way outside of construction limits.
  - b. Provide for the prevention and control of soil erosion within the right-of-way and adjacent lands that might be affected by the construction, operation, or maintenance of the existing highway, and shall vegetate and keep vegetated with suitable species all earth cut or fill slopes feasible for revegetation or other areas on which ground cover is destroyed where it is deemed necessary during a joint review between the Regional Forester and the Grantee prior to completion of the highway and the Grantee shall maintain all terracing, water bars, leadoff ditches, or other preventive works that may be required to accomplish this objective. This provision shall also apply to slopes that are reshaped following slides which occur during or after construction.
- 9. The Grantee shall establish no borrow, sand, or gravel pits; stone quarries, permanent storage areas; sites for highway operation and maintenance facilities, camps, supply depots, or disposal areas within the right-of-way; unless shown on approved construction plans, without first obtaining approval of the Regional Forester.
- 10. The Grantee shall maintain the right-of-way clearing by means of chemicals only after consultation with the Regional Forester. Consultation must address the time, method, chemicals, and the exact portion of the right-of-way to be chemically treated.
- 11. The Grantee will notify the Forest Service when the need for the appropriation no longer exists. Upon notification Forest Service will either (1) accept the highway as is, or (2) require rehabilitation standards that the Grantee must complete. Upon completion of the rehabilitation and acceptance of same by the Forest Service, the Grantee will notify the Department, in writing, of the relinquishment. Upon receipt of this notice of relinquishment, by the Department, the lands appropriated will immediately revert to the Forest Service without further legal action.

#### **EXHIBIT 2A**

PARCEL NO. P1-1

OWNER:

U. S. Forest Service

From. Sta. 1035+56.87 To. Sta. 1078+97.98

PROJECT NUMBER: CR 147

**PROJECT NAME:** ICE HOUSE ROAD

IN: EL DORADO COUNTY, CA

A 150.00 foot strip of land lying 75.00 feet on each side of the following described center line, along an existing road, within Section 23, and Northwest Quarter of Section 24, Township 13 North, Range 14 East of the Mt. Diablo Principal Meridian, in El Dorado County, California. Said centerline being more particularly described as follows:

Commencing at the Center Quarter Corner of said Section 23;

Thence S01°01'40"E along the East line of the Southeast Quarter of said section 23 a distance of 317.54 feet to a point on the centerline of Ice House Road and the Point of Beginning;

Thence the following seventeen (17) courses along the said centerline of Ice House Road:

- (1) Thence N83°01'08"E tangent with the following described curve a distance of 419.77 feet;
- (2) Thence along the arc of a curve to the left, having a central angle of 17°52'47", a radius of 730.00 feet, a chord bearing of N74°04'45"E a distance of 226.88 feet, and an arc distance of 227.80 feet;
- (3) Thence N65°08'22"E tangent with the last and following described curves a distance of 81.55 feet;
- (4) Thence along the arc of a curve to the left, having a central angle of 38°34'27", a radius of 300.00 feet, a chord bearing of N45°51'08"E a distance of 198.18 feet, and an arc distance of 201.97 feet;
- (5) Thence N26°33'54"E tangent with the last and following described curves a distance of 373.60 feet;
- (6) Thence along the arc of a curve to the right, having a central angle of 29°10'19", a radius of 580.00 feet, a chord bearing of N41°09'04"E a distance of 292.13 feet, and an arc distance of 295.30 feet:
- (7) Thence N55°44'13"E tangent with the last and following described curves a distance of 186.79 feet;
- (8) Thence along the arc of a curve to the left, having a central angle of 34°09'28", a radius of 375.00 feet, a chord bearing of N38°39'29"E a distance of 220.27 feet, and an arc distance of 223.56 feet;
- (9) Thence N21°34'45"E tangent with the last and following described curves a distance of 551.70 feet;
- (10) Thence along the arc of a curve to the right, having a central angle of 52°08'28", a radius of

240.00 feet, a chord bearing of N47°38'59"E a distance of 210.95 feet, and an arc distance of 218.41 feet;

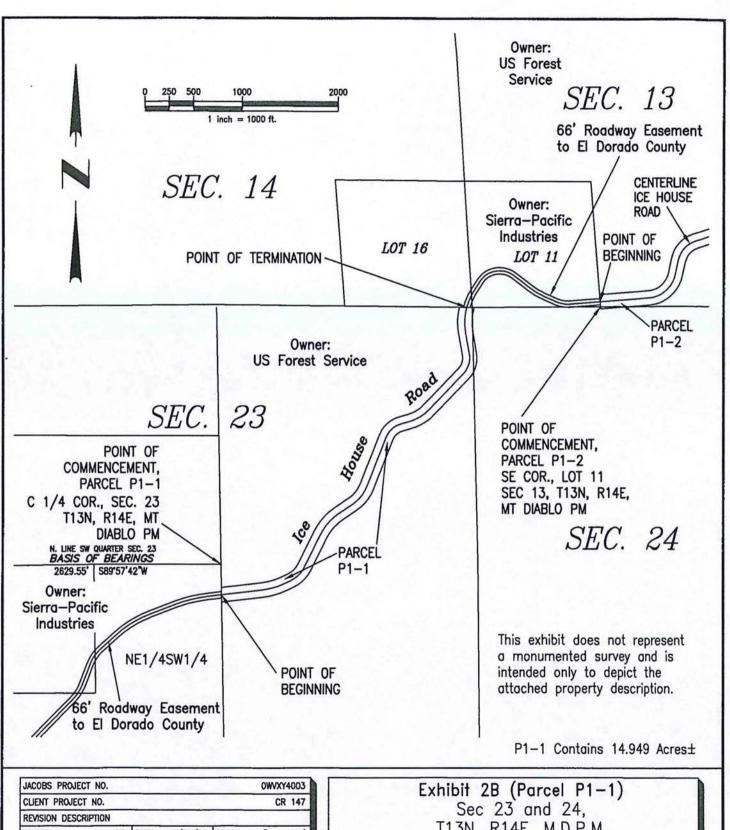
- (11) Thence N73°43'13"E tangent with the last and following described curves a distance of 97.43 feet;
- (13) Thence along the arc of a curve to the left, having a central angle of 29°47'40", a radius of 430.00 feet, a chord bearing of N58°49'23"E a distance of 221.09 feet, and an arc distance of 223.61 feet;
- (14) Thence N43°55'33"E tangent with the last and following described curves a distance of 527.98 feet;
- (15) Thence along the arc of a curve to the left, having a central angle of 53°40'42", a radius of 230.00 feet, a chord bearing of N17°05'12"E a distance of 207.68 feet, and an arc distance of 215.48 feet;
- (16) Thence N09°45'09"W tangent with the last and following described curves a distance of 232.04 feet;
- (17) Thence along the arc of a curve to the right, having a central angle of 24°48'31", a radius of 610.00 feet, a chord bearing of N02°39'07"E a distance of 262.07 feet, and an arc distance of 264.12 feet to a point on the North line of the Northwest One-Quarter of said Section 23 and to the Point of Termination, from whence the Northeast corner bears S89°27'17"E a distance of 56.41 feet.

Sidelines are shortened or lengthened to intersect at the referenced aliquot lines.

Containing 14.949 Acres more or less.

Basis of Bearing: The bearing between the Center One-quarter Corner of Section 23, Township 13 North, Range 14 East of the Mt. Diablo Principal Meridian (a 2.5 inch aluminum pipe with a 3.25 inch aluminum cap stamped "T13N R14E C1/4 S23 1986 RCE 21984") and the West One-quarter Corner of Section 23 Township 13 North, Range 14 East of the Mt. Diablo Principal Meridian (a 2.5 inch aluminum pipe with a 3.25 inch aluminum cap stamped "T13N R14E 1/4 22|S23 1964") as shown on Record of Survey recorded March 14, 1987 in Book 14 of Maps at Pages 122 and bears S89°57'42"W a distance of 2629.55 feet. This bearing is based on record information available. The location of these monuments was not measured in the field for this survey.

Prepared by: JACOBS Aaron D. Willis, PLS 8881 License Expires 12-31-2015 Date: 7-30-2014






	Exhibit 2B (Parcel P1-1) Sec 23 and 24, T13N, R14E, M.D.P.M.
TITLE:	Ice House Road El Dorado County, California
REVISION:	DRAWING NO.   IceHouseRoadExhibit.dwg   1 of 1

#### **EXHIBIT 2C**

PARCEL NO. P1-2

OWNER:

U.S. Forest Service

**From.** Sta. 1095+84.67 **To.** Sta. 1376+76.00

PROJECT NUMBER: CR 147

PROJECT NAME: ICE HOUSE ROAD

IN: EL DORADO COUNTY, CA

A 150.00 foot strip of land lying 75.00 feet on each side of the following described center line, along an existing road, within Section's 13, and 24, Township 13 North, Range 14 East of the Mt. Diablo Principal Meridian, and Section's 5, 7, 8, 17, and 18, Township 13 North, Range 15 East of the Mt. Diablo Principal Meridian, in El Dorado County, California. Said centerline being more particularly described as follows:

Commencing at the Southeast Corner of Lot 11, of said Section 13;

Thence N04°22'01"W along the East line of Said Lot 11 a distance of 53.11 feet to a point on the centerline of Ice House Road and the Point of Beginning;

Thence the following one hundred and thirty-four (134) courses along the said centerline of Ice House Road:

- (1) Thence N85°24'13"E a distance of 536.73 feet;
- (2) Thence along the arc of a curve to the left, having a central angle of 73°22'23", a radius of 310.00 feet, a chord bearing of N48°43'02"E a distance of 370.41 feet, and an arc distance of 396.99 feet;
- (3) Thence N12°01'50"E tangent with the last and following described curves a distance of 144.60 feet;
- (4) Thence along the arc of a curve to the right, having a central angle of 58°32'05", a radius of 280.00 feet, a chord bearing of N41°17'53"E a distance of 273.78 feet, and an arc distance of 286.06 feet;
- (5) Thence N70°33'56"E tangent with the last and following described curves a distance of 315.70 feet;
- (6) Thence along the arc of a curve to the left, having a central angle of 30°40'59", a radius of 500.00 feet, a chord bearing of N55°13'26"E a distance of 264.57 feet, and an arc distance of 267.76 feet;
- (7) Thence N39°52'57"E tangent with the last and following described curves a distance of 449.86 feet;
- (8) Thence along the arc of a curve to the right, having a central angle of 81°57'20", a radius of 280.00 feet, a chord bearing of N80°51'37"E a distance of 367.23 feet, and an arc distance of 400.51 feet;
- (9) Thence S58°09'43"E tangent with the last and following described curves a distance of

436.03 feet;

- (10) Thence along the arc of a curve to the right, having a central angle of 28°31'03", a radius of 430.00 feet, a chord bearing of S43°54'12"E a distance of 211.82 feet, and an arc distance of 214.02 feet;
- (11) Thence S29°38'40"E tangent with the last and following described curves a distance of 353.45 feet;
- (12) Thence along the arc of a curve to the left, having a central angle of 65°09'55", a radius of 260.00 feet, a chord bearing of S62°13'38"E a distance of 280.03 feet, and an arc distance of 295.71 feet;
- (13) Thence N85°11'25"E tangent with the last and following described curves a distance of 284.71 feet;
- (14) Thence along the arc of a curve to the right, having a central angle of 62°26'56", a radius of 320.00 feet, a chord bearing of S63°35'07"E a distance of 331.77 feet, and an arc distance of 348.78 feet;
- (15) Thence S32°21'39"E tangent with the last and following described curves a distance of 192.77 feet;
- (16) Thence along the arc of a curve to the left, having a central angle of 43°06'55", a radius of 270.00 feet, a chord bearing of S53°55'07"E a distance of 198.42 feet, and an arc distance of 203.18 feet;
- (17) Thence S75°28'35"E tangent with the last and following described curves a distance of 199.41 feet;
- (18) Thence along the arc of a curve to the left, having a central angle of 36°16'05", a radius of 780.00 feet, a chord bearing of N86°23'23"E a distance of 485.53 feet, and an arc distance of 493.74 feet;
- (19) Thence N68°15'21"E tangent with the last and following described curves a distance of 65.18 feet;
- (20) Thence along the arc of a curve to the right, having a central angle of 8°22'27", a radius of 1130.00 feet, a chord bearing of N72°26'34"E a distance of 165.01 feet, and an arc distance of 165.16 feet;
- (21) Thence N76°37'48"E tangent with the last and following described curves a distance of 63.38 feet;
- (22) Thence along the arc of a curve to the right, having a central angle of 11°59'36", a radius of 1130.00 feet, a chord bearing of N82°37'36"E a distance of 236.10 feet, and an arc distance of 236.54 feet;
- (23) Thence N88°37'24"E tangent with the last and following described curves a distance of 274.63 feet;
- (24) Thence along the arc of a curve to the left, having a central angle of 32°40'49", a radius of 340.00 feet, a chord bearing of N72°16'59"E a distance of 191.31 feet, and an arc distance of 193.93 feet;

- (25) Thence N55°56'35"E tangent with the last and following described curves a distance of 82.67 feet;
- (26) Thence along the arc of a curve to the right, having a central angle of 46°04'07", a radius of 420.00 feet, a chord bearing of N78°58'38"E a distance of 328.68 feet, and an arc distance of 337.70 feet;
- (27) Thence S77°59'19"E tangent with the last and following described curves a distance of 280.20 feet;
- (28) Thence along the arc of a curve to the left, having a central angle of 73°08'15", a radius of 290.00 feet, a chord bearing of N65°26'34"E a distance of 345.56 feet, and an arc distance of 370.18 feet;
- (29) Thence N28°52'27"E tangent with the last and following described curves a distance of 126.15 feet;
- (30) Thence along the arc of a curve to the right, having a central angle of 5°38'36", a radius of 1500.00 feet, a chord bearing of N31°41'45"E a distance of 147.69 feet, and an arc distance of 147.75 feet;
- (31) Thence N34°31'03"E tangent with the last and following described curves a distance of 113.63 feet;
- (32) Thence along the arc of a curve to the right, having a central angle of 39°30'39", a radius of 370.00 feet, a chord bearing of N54°16'23"E a distance of 250.12 feet, and an arc distance of 255.15 feet;
- (33) Thence N74°01'43"E tangent with the last and following described curves a distance of 125.27 feet;
- (34) Thence along the arc of a curve to the left, having a central angle of 50°34'16", a radius of 300.00 feet, a chord bearing of N48°44'35"E a distance of 256.28 feet, and an arc distance of 264.79 feet;
- (35) Thence N23°27'27"E tangent with the last and following described curves a distance of 306.43 feet;
- (36) Thence along the arc of a curve to the right, having a central angle of 20°24'15", a radius of 500.00 feet, a chord bearing of N33°39'35"E a distance of 177.12 feet, and an arc distance of 178.06 feet;
- (37) Thence N43°51'43"E tangent with the last and following described curves a distance of 123.70 feet;
- (38) Thence along the arc of a curve to the right, having a central angle of 27°39'26", a radius of 560.00 feet, a chord bearing of N57°41'26"E a distance of 267.70 feet, and an arc distance of 270.32 feet;
- (39) Thence N71°31'09"E tangent with the last and following described curves a distance of 61.00 feet;
- (40) Thence along the arc of a curve to the right, having a central angle of 43°20'17", a radius of 240.00 feet, a chord bearing of S86°48'43"E a distance of 177.24 feet, and an arc distance of

181.53 feet;

- (41) Thence S65°08'34"E tangent with the last and following described curves a distance of 62.21 feet;
- (42) Thence along the arc of a curve to the left, having a central angle of 48°27'12", a radius of 140.00 feet, a chord bearing of S89°22'10"E a distance of 114.90 feet, and an arc distance of 118.39 feet;
- (43) Thence N66°24'14"E tangent with the last and following described curves a distance of 129.00 feet;
- (44) Thence along the arc of a curve to the right, having a central angle of 49°56'36", a radius of 200.00 feet, a chord bearing of S88°37'28"E a distance of 168.87 feet, and an arc distance of 174.33 feet;
- (45) Thence S63°39'10"E tangent with the last and following described curves a distance of 155.51 feet;
- (46) Thence along the arc of a curve to the left, having a central angle of 19°38'53", a radius of 900.00 feet, a chord bearing of S73°28'37"E a distance of 307.12 feet, and an arc distance of 308.63 feet;
- (47) Thence S83°18'03"E tangent with the last and following described curves a distance of 340.46 feet;
- (48) Thence along the arc of a curve to the left, having a central angle of 75°09'29", a radius of 200.00 feet, a chord bearing of N59°07'12"E a distance of 243.94 feet, and an arc distance of 262.35 feet;
- (49) Thence N21°32'28"E tangent with the last and following described curves a distance of 447.83 feet;
- (50) Thence along the arc of a curve to the left, having a central angle of 24°13'40", a radius of 620.00 feet, a chord bearing of N09°25'38"E a distance of 260.22 feet, and an arc distance of 262.17 feet;
- (51) Thence N02°41'12"W tangent with the last and following described curves a distance of 290.49 feet;
- (52) Thence along the arc of a curve to the right, having a central angle of 4°34'23", a radius of 2000.00 feet, a chord bearing of N00°24'01"W a distance of 159.58 feet, and an arc distance of 159.63 feet;
- (53) Thence N01°53'11"E tangent with the last and following described curves a distance of 357.56 feet;
- (54) Thence along the arc of a curve to the right, having a central angle of 8°59'57", a radius of 2000.00 feet, a chord bearing of N06°23'09"E a distance of 313.81 feet, and an arc distance of 314.13 feet;
- (55) Thence N10°53'08"E tangent with the last and following described curves a distance of 230.39 feet;
- (56) Thence along the arc of a curve to the right, having a central angle of 14°18'34", a radius of

1300.00 feet, a chord bearing of N18°02'25"E a distance of 323.83 feet, and an arc distance of 324.67 feet;

- (57) Thence N25°11'42"E tangent with the last and following described curves a distance of 303.55 feet;
- (58) Thence along the arc of a curve to the left, having a central angle of 43°24'49", a radius of 560.00 feet, a chord bearing of N03°29'18"E a distance of 414.24 feet, and an arc distance of 424.32 feet;
- (59) Thence N18°13'06"W tangent with the last and following described curves a distance of 158.18 feet;
- (60) Thence along the arc of a curve to the left, having a central angle of 17°51'03", a radius of 700.00 feet, a chord bearing of N27°08'38"W a distance of 217.21 feet, and an arc distance of 218.09 feet;
- (61) Thence N36°04'10"W tangent with the last and following described curves a distance of 116.74 feet;
- (62) Thence along the arc of a curve to the right, having a central angle of 32°28'41", a radius of 260.00 feet, a chord bearing of N19°49'49"W a distance of 145.42 feet, and an arc distance of 147.38 feet;
- (63) Thence N03°35'29"W tangent with the last and following described curves a distance of 91.67 feet;
- (64) Thence along the arc of a curve to the left, having a central angle of 48°57'04", a radius of 200.00 feet, a chord bearing of N28°04'00"W a distance of 165.72 feet, and an arc distance of 170.87 feet;
- (65) Thence N52°32'32"W tangent with the last and following described curves a distance of 139.65 feet;
- (66) Thence along the arc of a curve to the left, having a central angle of 57°43'24", a radius of 160.00 feet, a chord bearing of N81°24'14"W a distance of 154.46 feet, and an arc distance of 161.19 feet;
- (67) Thence S69°44'03"W tangent with the last and following described curves a distance of 53.43 feet;
- (68) Thence along the arc of a curve to the right, having a central angle of 35°34'07", a radius of 160.00 feet, a chord bearing of S87°31'07"W a distance of 97.74 feet, and an arc distance of 99.33 feet;
- (69) Thence N74°41'50"W tangent with the last and following described curves a distance of 183.51 feet;
- (70) Thence along the arc of a curve to the right, having a central angle of 28°28'12", a radius of 500.00 feet, a chord bearing of N60°27'44"W a distance of 245.90 feet, and an arc distance of 248.45 feet;
- (71) Thence N46°13'38"W tangent with the last and following described curves a distance of 338.58 feet;

- (72) Thence along the arc of a curve to the right, having a central angle of 12°45'51", a radius of 360.00 feet, a chord bearing of N39°50'42"W a distance of 80.03 feet, and an arc distance of 80.20 feet;
- (73) Thence N33°27'47"W tangent with the last and following described curves a distance of 49.38 feet;
- (74) Thence along the arc of a curve to the right, having a central angle of 60°45'45", a radius of 200.00 feet, a chord bearing of N03°04'54"W a distance of 202.30 feet, and an arc distance of 212.10 feet;
- (75) Thence N27°17'58"E tangent with the last and following described curves a distance of 111.69 feet;
- (76) Thence along the arc of a curve to the right, having a central angle of 39°30'54", a radius of 500.00 feet, a chord bearing of N47°03'25"E a distance of 338.04 feet, and an arc distance of 344.83 feet;
- (77) Thence N66°48'52"E tangent with the last and following described curves a distance of 70.97 feet;
- (78) Thence along the arc of a curve to the left, having a central angle of 93°13'34", a radius of 95.00 feet, a chord bearing of N20°12'05"E a distance of 138.08 feet, and an arc distance of 154.57 feet;
- (79) Thence N26°24'42"W tangent with the last and following described curves a distance of 96.07 feet;
- (80) Thence along the arc of a curve to the right, having a central angle of 5°28'47", a radius of 2800.00 feet, a chord bearing of N23°40'18"W a distance of 267.69 feet, and an arc distance of 267.79 feet;
- (81) Thence N20°55'55"W tangent with the last and following described curves a distance of 191.03 feet;
- (82) Thence along the arc of a curve to the right, having a central angle of 49°10'30", a radius of 200.00 feet, a chord bearing of N03°39'20"E a distance of 166.43 feet, and an arc distance of 171.65 feet;
- (83) Thence N28°14'35"E tangent with the last and following described curves a distance of 109.41 feet;
- (84) Thence along the arc of a curve to the left, having a central angle of 61°21'58", a radius of 180.00 feet, a chord bearing of N02°26'24"W a distance of 183.70 feet, and an arc distance of 192.79 feet;
- (85) Thence N33°07'23"W tangent with the last and following described curves a distance of 76.53 feet;
- (86) Thence along the arc of a curve to the left, having a central angle of 43°56'16", a radius of 180.00 feet, a chord bearing of N55°05'31"W a distance of 134.68 feet, and an arc distance of 138.03 feet;
- (87) Thence N77°03'39"W tangent with the last and following described curves a distance of

264.41 feet;

- (88) Thence along the arc of a curve to the left, having a central angle of 24°20'54", a radius of 400.00 feet, a chord bearing of N89°14'06"W a distance of 168.71 feet, and an arc distance of 169.98 feet;
- (89) Thence S78°35'27"W tangent with the last and following described curves a distance of 117.76 feet;
- (90) Thence along the arc of a curve to the right, having a central angle of 30°00'35", a radius of 250.00 feet, a chord bearing of N86°24'15"W a distance of 129.45 feet, and an arc distance of 130.94 feet;
- (91) Thence N71°23'58"W tangent with the last and following described curves a distance of 84.40 feet;
- (92) Thence along the arc of a curve to the right, having a central angle of 57°01'05", a radius of 100.00 feet, a chord bearing of N42°53'25"W a distance of 95.46 feet, and an arc distance of 99.52 feet;
- (93) Thence along the arc of a curve to the left, tangent with the last described curve, having a central angle of 26°37'30", a radius of 1819.53 feet, a chord bearing of N27°41'38"W a distance of 837.94 feet, and an arc distance of 845.52 feet;
- (94) Thence along the arc of a curve to the right, tangent with the last described curve, having a central angle of 6°10'23", a radius of 1060.00 feet, a chord bearing of N37°55'11"W a distance of 114.15 feet, and an arc distance of 114.21 feet;
- (95) Thence N34°49'59"W tangent with the last and following described curves a distance of 31.32 feet;
- (96) Thence along the arc of a curve to the right, having a central angle of 84°45'37", a radius of 140.00 feet, a chord bearing of N07°32'49"E a distance of 188.73 feet, and an arc distance of 207.11 feet;
- (97) Thence N49°55'38"E tangent with the last and following described curves a distance of 92.51 feet;
- (98) Thence along the arc of a curve to the right, having a central angle of 32°10'41", a radius of 400.00 feet, a chord bearing of N66°00'58"E a distance of 221.70 feet, and an arc distance of 224.64 feet;
- (99) Thence N82°06'18"E tangent with the last and following described curves a distance of 82.56 feet;
- (100) Thence along the arc of a curve to the left, having a central angle of 30°34'26", a radius of 200.00 feet, a chord bearing of N66°49'05"E a distance of 105.46 feet, and an arc distance of 106.72 feet;
- (101) Thence N51°31'52"E tangent with the last and following described curves a distance of 276.74 feet;
- (102) Thence along the arc of a curve to the left, having a central angle of 11°33'00", a radius of 800.00 feet, a chord bearing of N45°45'22"E a distance of 160.99 feet, and an arc distance of

161.27 feet;

- (103) Thence N39°58'52"E tangent with the last and following described curves a distance of 268.41 feet;
- (104) Thence along the arc of a curve to the right, having a central angle of 23°24'47", a radius of 200.00 feet, a chord bearing of N51°41'16"E a distance of 81.16 feet, and an arc distance of 81.73 feet;
- (105) Thence N63°23'40"E tangent with the last and following described curves a distance of 111.17 feet;
- (106) Thence along the arc of a curve to the left, having a central angle of 36°13'27", a radius of 200.00 feet, a chord bearing of N45°16'56"E a distance of 124.35 feet, and an arc distance of 126.45 feet;
- (107) Thence N27°10'13"E tangent with the last and following described curves a distance of 53.07 feet;
- (108) Thence along the arc of a curve to the right, having a central angle of 14°04'41", a radius of 460.00 feet, a chord bearing of N34°12'33"E a distance of 112.74 feet, and an arc distance of 113.03 feet;
- (109) Thence N41°14'54"E tangent with the last and following described curves a distance of 11.63 feet;
- (110) Thence along the arc of a curve to the left, having a central angle of 25°20'43", a radius of 460.00 feet, a chord bearing of N28°34'32"E a distance of 201.83 feet, and an arc distance of 203.48 feet;
- (111) Thence N15°54'11"E tangent with the last and following described curves a distance of 149.71 feet;
- (112) Thence along the arc of a curve to the right, having a central angle of 10°21'45", a radius of 1000.00 feet, a chord bearing of N21°05'04"E a distance of 180.61 feet, and an arc distance of 180.86 feet;
- (113) Thence along the arc of a curve to the left, tangent with the last described curve, having a central angle of 27°32'55", a radius of 900.00 feet, a chord bearing of N12°29'28"E a distance of 428.58 feet, and an arc distance of 432.73 feet;
- (114) Thence N01°16'59"W tangent with the last and following described curves a distance of 284.30 feet;
- (115) Thence along the arc of a curve to the left, having a central angle of 20°37'36", a radius of 700.00 feet, a chord bearing of N11°35'47"W a distance of 250.65 feet, and an arc distance of 252.00 feet;
- (116) Thence N21°54'36"W tangent with the last and following described curves a distance of 62.79 feet;
- (117) Thence along the arc of a curve to the right, having a central angle of 34°08'21", a radius of 500.00 feet, a chord bearing of N04°50'25"W a distance of 293.53 feet, and an arc distance of 297.92 feet;

- (118) Thence N12°13'45"E tangent with the last and following described curves a distance of 179.54 feet;
- (119) Thence along the arc of a curve to the right, having a central angle of 35°35'11", a radius of 250.00 feet, a chord bearing of N30°01'21"E a distance of 152.79 feet, and an arc distance of 155.27 feet;
- (120) Thence N47°48'56"E tangent with the last and following described curves a distance of 176.56 feet;
- (121) Thence along the arc of a curve to the right, having a central angle of 40°19'46", a radius of 350.00 feet, a chord bearing of N67°58'49"E a distance of 241.30 feet, and an arc distance of 246.36 feet;
- (122) Thence N88°08'42"E tangent with the last and following described curves a distance of 75.21 feet;
- (123) Thence along the arc of a curve to the left, having a central angle of 11°13'46", a radius of 900.00 feet, a chord bearing of N82°31'49"E a distance of 176.11 feet, and an arc distance of 176.39 feet;
- (124) Thence N76°54'56"E tangent with the last and following described curves a distance of 87.62 feet;
- (125) Thence along the arc of a curve to the left, having a central angle of 12°14'53", a radius of 900.00 feet, a chord bearing of N70°47'29"E a distance of 192.03 feet, and an arc distance of 192.39 feet;
- (126) Thence N64°40'03"E tangent with the last and following described curves a distance of 42.72 feet;
- (127) Thence along the arc of a curve to the right, having a central angle of 13°31'25", a radius of 540.00 feet, a chord bearing of N71°25'45"E a distance of 127.16 feet, and an arc distance of 127.46 feet;
- (128) Thence N78°11'27"E tangent with the last and following described curves a distance of 76.34 feet;
- (129) Thence along the arc of a curve to the right, having a central angle of 39°49'26", a radius of 340.00 feet, a chord bearing of S81°53'50"E a distance of 231.59 feet, and an arc distance of 236.32 feet;
- (130) Thence S61°59'07"E tangent with the last and following described curves a distance of 557.15 feet;
- (131) Thence along the arc of a curve to the left, having a central angle of 52°19'54", a radius of 200.00 feet, a chord bearing of S88°09'04"E a distance of 176.39 feet, and an arc distance of 182.67 feet;
- (132) Thence N65°40'59"E tangent with the last and following described curves a distance of 239.32 feet;
- (133) Thence along the arc of a curve to the left, having a central angle of 5°59'35", a radius of 3000.00 feet, a chord bearing of N62°41'12"E a distance of 313.65 feet, and an arc distance of

313.79 feet;

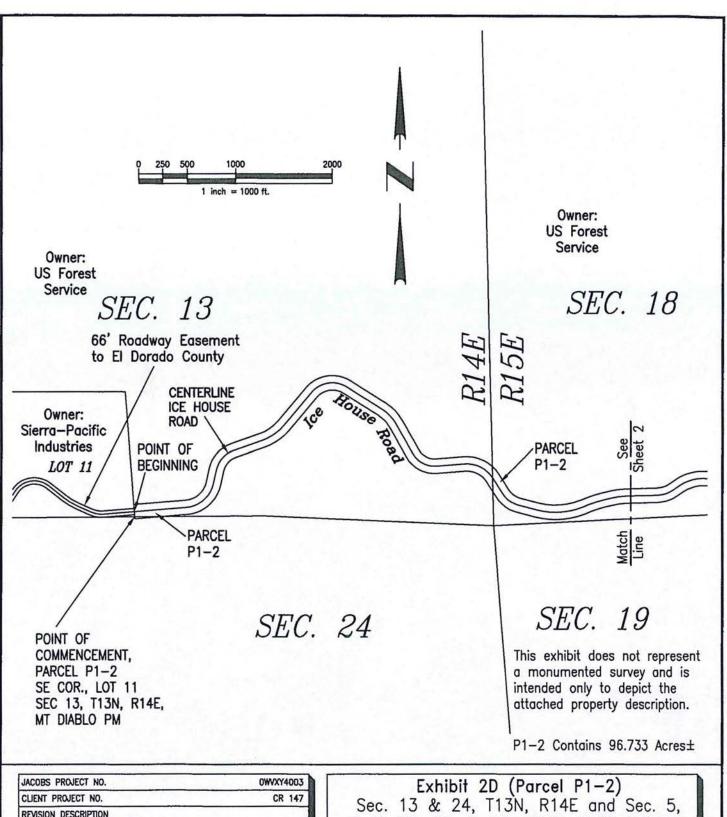
(134) Thence N59°41'25"E tangent with the last described curve a distance of 284.28 feet to the Point of Termination.

Sidelines at the west end are shortened or lengthened to intersect at the east line of said Lot 11, Section 13 and its extension, and at the east end the sidelines end at the perpendicular to the centerline.

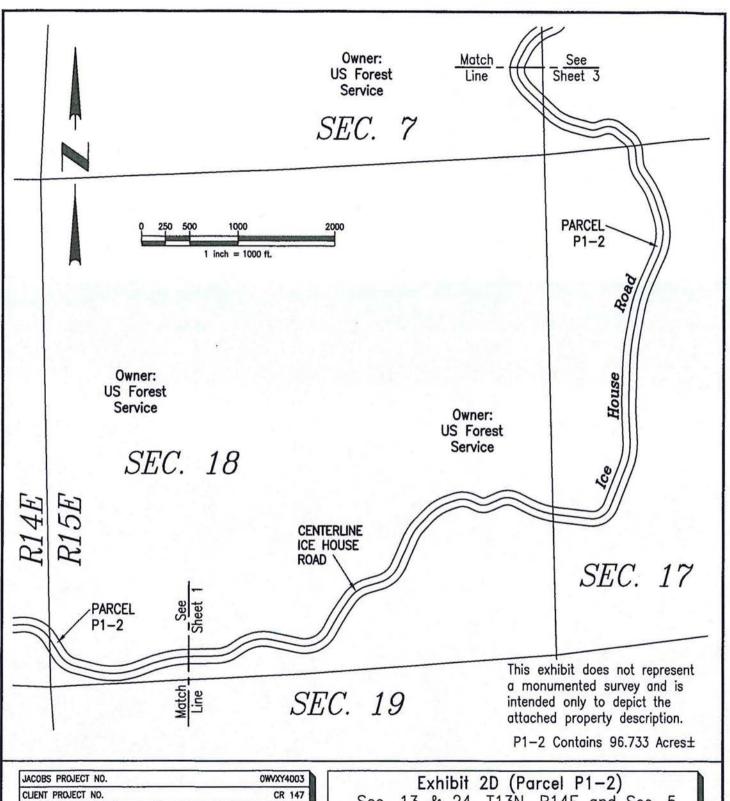
Containing 96.733 Acres more or less.

Basis of Bearing: The bearing between the Center One-quarter Corner of Section 23, Township 13 North, Range 14 East of the Mt. Diablo Principal Meridian (a 2.5 inch aluminum pipe with a 3.25 inch aluminum cap stamped "T13N R14E C1/4 S23 1986 RCE 21984") and the West One-quarter Corner of Section 23 Township 13 North, Range 14 East of the Mt. Diablo Principal Meridian (a 2.5 inch aluminum pipe with a 3.25 inch aluminum cap stamped "T13N R14E 1/4 22|S23 1964") as shown on Record of Survey recorded March 14, 1987 in Book 14 of Maps at Pages 122 and bears S89°57'42"W a distance of 2629.55 feet. This bearing is based on record information available. The location of these monuments was not measured in the field for this survey.

Prepared by: JACOBS Aaron D. Willis, PLS 8881 License Expires 12-31-2015 Date: 7-30-2014



JACOBS PROJECT NO. OWYXY400	Exhibit 2D (Parcel P1-2)
CLIENT PROJECT NO. CR 14	Sec. 13 & 24, T13N, R14E and Sec. 5,
REVISION DESCRIPTION	
DRAWN jsk DATE 7/30/14 SCALE 1" = 1000	7, 8, 17, 18, & 19, T13N, R15E M.D.P.M
707 17th Street, Suite 2400, Denver CO 80202 (303) 820-8240 Fex (303) 820-5298	Ice House Road El Dorado County, California
THIS MATERIAL AND ANY ASSOCIATED ELECTRONIC DATA WAS PREPARED BY JACOBS FO THE PROJECT RIDICATED. ANY REUSE OR MODIFICATION WITHOUT THE WRITTEN CONSENI OF JACOBS SHALL BE AT THE SOLE RISK OF THE USER.	




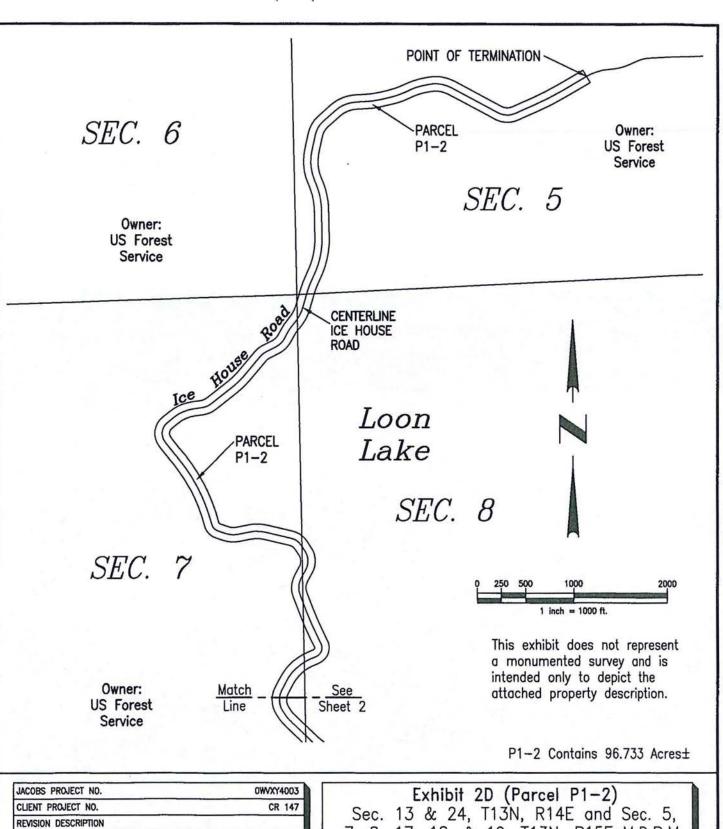


	Exhibit 2D (Parcel P1-2)			
	13 & 24, T13N, R14E and Sec. 5,			
7, 8,	17, 18, & 19, T13N, R15E M.D.P.M.			
Ice House Road El Dorado County, California				
REVISION:	DRAWING NO. IceHouseRoadExhibit.dwg SHEET NO. 2 of 3			



JACOBS PROJECT NO. OWYXY4003	Exhibit 2D (Parcel P1-2)
CLIENT PROJECT NO. CR 147	Sec. 13 & 24, T13N, R14E and Sec. 5,
REVISION DESCRIPTION	Barrier   Bar
DRAWN jsk DATE 7/30/14 SCALE 1" = 1000'	7, 8, 17, 18, & 19, T13N, R15E M.D.P.M.
707 17th Street, Suite 2400, Denver CO 80202 (S03) 820-5340 Fee (S03) 820-5298	lce House Road El Dorado County, California
THIS MATERIAL AND ANY ASSOCIATED ELECTRONIC DATA WAS PREPARED BY JACOBS FOR THE PROJECT BIDIOATED. ANY REUSE OR MODIFICATION WITHOUT THE WRITTEN CONSENT OF JACOBS SHALL BE AT THE SOLE RISK OF THE USER.	REVISION: DRAWING NO. SHEET NO. 1 IceHouseRoadExhibit.dwg 3 of 3

# RECORDING REQUESTED BY AND WHEN RECORDED MAIL TO:

FHWA HIGHWAY EASEMENT DEED ICE HOUSE RD / COUNTY RD 147 EL DORADO COUNTY

Clerk of the Board of Supervisors

# CERTIFICATE OF ACCEPTANCE

political subcaccepts the ri and assigns f	division of the State of way over forever to abide b	tate of Cali certain land by the cond	orth in the foregoing Deed, the County of El Dorado, a ifornia, certifies, and by the acceptance of this Deed, and herein described and agrees for itself, its successors ditions set forth in said deed. This is to certify that the within deed or grant dated
, from	the United Stat	es of Amer	rica, acting by and through the Department of
Transportation	on, Federal High	way Admi	nistration to the County of El Dorado, a political
			of the Board of Supervisors on
, and	the grantee cons	ents to reco	ordation thereof by its duly authorized officer.
Dated this _	20th	day of	October, 2015.
			Psk-Ulp
			Chair. Board of Supervisors
ATTEST:			