OVER 35 YEARS OF EXCELLENT SERVICE

Distributed by staff at hearing.

PC 12-10-15 #3 14 pages

December 9, 2015

Mr. Dan Biswas, VP of Development SIMONCRE ABBIE, LLC 5111 North Scottsdale Road, Suite 200 Scottsdale, AZ 85250

Dear Mr. Biswas:

#### INTRODUCTION

The firm of Kunzman Associates, Inc. is pleased to provide this response to comments letter regarding the Dollar General - Georgetown Focused Traffic Analysis prepared by Kunzman Associates, Inc. (March 23, 2015). Comments were received from Mr. Dennis Smith in a letter dated November 12, 2015 (see Appendix A).

#### APPELLANT COMMENTS

The Schools Zone crosswalk at its present location as it crosses Main Street presents a multitude of safety issues and property rights issues.

- a. It appears to not be in compliance with the American Disabilities Act (ADA) at both ends of the crosswalk.
- b. Its location in relation to adjoining and converging streets at irregular angles creates safety issue for pedestrians especially for young children.
- c. Signage for compliance with State law has not been upgraded as in other areas within El Dorado County, e.g., Schnell School Street and Broadway in Placerville.
- d. The gradient of the roadway increases the speed of motor vehicles as it approaches the crosswalk which contributes to the cause of motorists who exceed the 25 MPH speed limit which is not complied with and infrequently enforced by law enforcement.
- There is no stop sign at this intersection.
- The placement of the School Zone crosswalk did not take into consideration a previous existing access to APN 61-292-06, 10t#8 and lot #6, and infringes on the ingress and egress of those commercial lots.

IIII TOWN & COUNTRY ROAD, SUITE 34 ORANGE, CALIFORNIA 92868 (714) 973-8383

WWW.TRAFFIC-ENGINEER.COM

Mr. Dan Biswas, VP of Development SIMONCRE ABBIE, LLC

December 9, 2015

g. A Department of Transportation (DOT) Permit #214615 was approved and issued to the property owner for to (2) encroachments to meet current County requirements for these properties. As construction was being implemented the property owner was halted on the approved permit by DOT due to safety concerns with the School Zone crosswalk, costing the property owner to change his contract with contractor and denying him access to lot #8.

Suggestions to help mitigate the above stated issues:

- 1. Eliminate the School Zone crosswalk from its current location and move it to the westerly side of Harkness Street, to cross Main Street, and tie into the proposed Dollar General Sidewalk, with an improved ADA designed crosswalk with updated signage. This will help eliminate the current congestion and increased congestion when the Dollar General opens its store. This will also give motorists more advanced time to slow down prior to turning left onto Harkness Street. The proposed crosswalk location will be safer for pedestrians because they would start and end in an ADA designed crosswalk for the school, where electricity is available for future implementation of cautionary lighting, and it is a more direct route to the Dollar General store. The Dollar General is proposing to Grant a 25 foot easement fronting Harkness Street to the County and if DOT or Planning would grant funding to extend the sidewalk in the easement, pedestrians would be able to get to the Post Office safely.
- Another concern is drivers of large trucks and motor vehicles who use the intersection of Harkness and Main Street to make a U-turn. This has caused several accidents and near accidents. A no U-turn sign would eliminate this problem which will only be exacerbated when the Dollar General store opens its doors.
- 3. By relocating the existing School Zone crosswalk, the ingress/egress issue to APN 61-292-06, Lot Number 8 and Lot Number 6 is resolved.

#### RESPONSE TO APPELLANT COMMENTS

The existing crosswalk design, maintenance, and compliance with the Americans With Disabilities Act is under the purview of the County of El Dorado. Moving the crosswalk from the north leg of the intersection to the south leg of the intersection would create a conflict with the existing driveway of the residence located on the southwest corner of the intersection. The crosswalk would either directly align with the driveway or be immediately adjacent to the driveway. Vehicles heading southbound on Main Street south of Harkness Street have the opportunity to continue to head south on Main Street or veer to the right on an uphill gradient which takes them off Main Street and onto Orleans Street. The median that splits Main Street from this alternate route is currently landscaped with trees and foliage. Moving the crosswalk to the south leg of the intersection of Main Street and Harkness Street would decrease visibility of oncoming northbound traffic for pedestrians wishing to cross Main Street from the west side of the street to the east side of the street. It would also decrease visibility and response time for motorists heading north on Main Street as they would have less time to identify potential pedestrians crossing from the west side of Main street to the east side of the street. For these reasons, it is recommended that the location of the existing crosswalk remain in place at its existing location.

WWW.TRAFFIC-ENGINEER.COM

Mr. Dan Biswas, VP of Development SIMONCRE ABBIE, LLC

December 9, 2015

It has been a pleasure to serve your needs on this project. Should you have any questions or if we can be of further assistance, please do not hesitate to call at (714) 973-8383.

Sincerely,

KUNZMAN ASSOCIATES, INC.

Bryan Crawford Senior Associate


#5833c

KUNZMAN ASSOCIATES, INC.

William Kunzman, P.E.

Principal

WWW.TRAFFIC-ENGINEER.COM



File Number: DR 14-0005 - R/BIA 14-0055 Receipt No.: 29644  Date Received: 1/- 12-15 Amount: \$200,00	
Date Received:	
APPEAL FORM (For more information, see Section 17.22.220 of the Zoning Ordinance)	
Appeals must be submitted to the Planning Department with appropriate appeal fee. Please see fee schedule or contact the Planning Department for appeal fee information.	
APPELLANT Dennis Smith	
ADDRESS P.O. Bex 4471, Georgerown CA. 95634	
DAYTIME TELEPHONE 530 333 - 9669	
A letter from the Appellant authorizing the Agent to act in his/her behalf must be submitted with this appeal.	
AGENT	
ADDRESS	
DAYTIME TELEPHONE	
APPEAL BEING MADE TO: Board of Supervisors Planning Commission	
ACTION BEING APPEALED (Please specify the action being appealed, i.e., <u>approval</u> of an application, <u>denial</u> of an application, <u>conditions</u> of approval, etc., <u>and</u> specific reasons for appeal. If appealing conditions of approval, please attach copy of conditions and specify appeal.)	
APPROVAL OF AN ACTION HEM L. School ZONE Cross	palk
improvements at the intersection of main or and Hanking	
5t. Please see attached Appeal Letter.	
	1 25
	NO NO
	OF -2
	PH
	EIVED DEPARTMENT
DATE OF LOT OF L	NT B
DATE OF ACTION BEING APPEALED	Berlin .
Signature Smith November 12, 2015  Date	

15 NOV 12 PM 3: 28

RECEIVED

Dear Mr. Trout:

I am appealing the approval of STAFF LEVEL DESIGN REVIEW/LOT LINE ADJUSTMENT-MERGE/DR14-0055-S/BLA14-0055/DOLLAR GENERAL GEORGETOWN decision item (L) Sidewalk improvements along the project frontage on Main Street and School Zone crosswalk improvements at the intersection of Main Street and Harkness Street, for the following reasons:

The Schools Zone crosswalk at its present location as it crosses Main Street presents a multitude of safety issues and property rights issues.

- a. It appears to not be in compliance with the American Disabilities Act (ADA) at both ends of the crosswalk.
- b. Its location in relation to adjoining and converging streets at irregular angles creates safety issue for pedestrians especially for young children.
- c. Signage for compliance with State law has not been upgraded as in other areas within El Dorado County, e.g., Schnell School Street and Broadway in Placerville.
- d. The gradient of the roadway increases the speed of motor vehicles as it approaches the crosswalk which contributes to the cause of motorists who exceed the 25 MPH speed limit which is not complied with and infrequently enforced by law enforcement.
- e. There is no stop sign at this intersection.
- f. The placement of the School Zone crosswalk did not take into consideration a previous existing access to APN 61-292-06, lot#8 and lot #6, and infringes on the ingress and egress of those commercial lots.
- g. A Department of Transportation (DOT) Permit #214615 was approved and issued to the property owner for to (2) encroachments to meet current County requirements for these properties. As construction was being implemented the property owner was halted on the approved permit by DOT due to safety concerns with the School Zone crosswalk, costing the property owner to change his contract with contractor and denying him access to lot #8.

Suggestions to help mitigate the above stated issues:

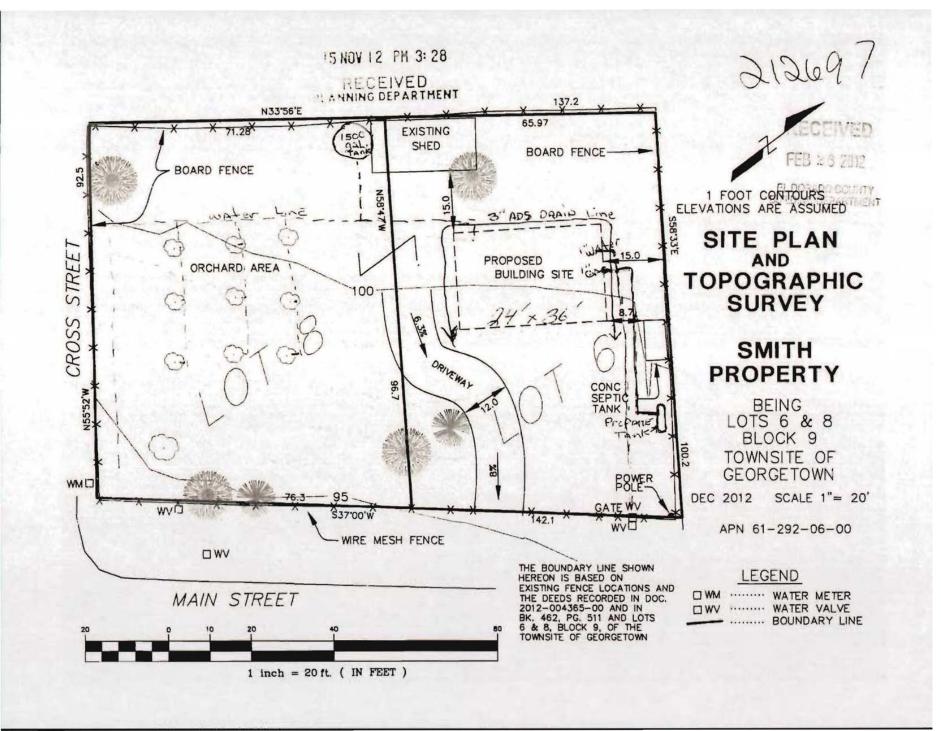
- 1. Eliminate the School Zone crosswalk from its current location and move it to the westerly side of Harkness Street, to cross Main Street, and tie into the proposed Dollar General Sidewalk, with an improved ADA designed crosswalk with updated signage. This will help eliminate the current congestion and increased congestion when the Dollar General opens its store. This will also give motorists more advanced time to slow down prior to turning left onto Harkness Street. The proposed crosswalk location will be safer for pedestrians because they would start and end in an ADA designed crosswalk for the school, where electricity is available for future implementation of cautionary lighting, and it is a more direct route to the Dollar General store. The Dollar General is proposing to Grant a 25 foot easement fronting Harkness Street to the County and if DOT or Planning would grant funding to extend the sidewalk in the easement, pedestrians would be able to get to the Post Office safely.
- 2. Another concern is drivers of large trucks and motor vehicles who use the intersection of Harkness and Main Street to make a U-turn. This has caused several accidents and near accidents. A no U-turn sign would eliminate this problem which will only be exacerbated when the Dollar General store opens its doors.
- By relocating the existing School Zone crosswalk, the ingress/egress issue to APN 61-292-06, Lot Number 8 and Lot Number 6 is resolved

I look forward to hearing your decision on these important safety issues and the property rights issue.

Sincerely,

Dennis Smith, Appellant

Dennis Smith





### FANHD Residential Property Disclosure Reports

15 NOV 12 PM 3: 28

For EL DORADO COUNTY

RECEIVED

Property Address: 6331 MAIN ST, GEORGETOWN, EL DORADO COUNTY, CA

("Property")

APN: 061-292-06-10 Report Date: 07/31/2012 Report Number: 1182484

## **AERIAL PHOTO COVER PAGE**



This map is provided for convenience only to show the approximate location of the Property and is not based on a field survey.


NOTE TO READER: High-resolution aerial photographs are obtained through periodic surveys by low-altitude aircraft. Surveys are repeated at intervals of several years, and their coverage is limited to populated areas. On rare occasions, the air photo on this page will display a black area, or vacant land where buildings now exist. In these cases, the photo happens to be at the edge of the survey coverage area, or it shows land that has been developed since the time of the latest aerial survey. We apologize for these rare instances, which are beyond our control.

C2012 - First American Real Estate Disclosures, LLC - 200 Commerce Irvine, CA 92602 Phone (800) 527 0027 Fax (800) 854 9625



Address Harkness Street

Address is approximate




MECEIVED

https://maps.google.com/maps?f=q&source=s\_q&hl=en&geocode=+&q=6331+Main+Stree... 4/9/2013



### Address Harkness Street / Main Street

Address is approximate



IS NOV 12 PM 3: 28
RECEIVED

https://maps.google.com/maps?f=q&source=s\_q&hl=en&geocode=+&q=6331+Main+Stree... 4/9/2013

Copyright 2006, Airphoto USA, LLC, All Rights Reserved.

This depiction was compiled from unverified public and private sources and is illustrative only.

No representation is made as to the accuracy of this information.

Parcel boundaries are particularly unreliable.



COMMERCIAL 03/04/2013

### ENCROACHMENT NEW

RURAL

11:11:48

# EL DORADO COUNTY DEPT. OF TRANSPORTATION

INSPECTIONS: (530) 621-5909

**PERMIT: 214615** 

APN: 061-292-06-1

JOB ADDRESS: 6331 MAIN ST

DIRECTIONS: PG. 135/B4 HWY 193 NORTH TO GEORGETOWN RIGHT ON MAIN ST

SITE ON LEFT ACROSS FROM HARKNESS ST.

APPL DATE: 02/28/2013

APPLICANT: DENNIS SMITH APPL PHONE: (530) 333-9669 ISSUE DATE: 03/04/2013 EXP DATE: 03/04/2015

NOTE: STANDARD 103C 2 ENCROACHMENTS FOR CIRCULAR DRIVE

CNST TYPE:

LOT SIZE:

AREA

.000 CNTY RD:

INSPECTION

WDID:

SPECIFIC USE ENCR 103 C

TYPE

SPECIFIC USE


TYPE

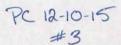
DATE INSPECTOR

INSPECTION	DATE	INSPECTOR
ENCROACHMENT		
71. SUBGRADE	1//	
80. PRE-CON	-,-,-	
81. ROCK GRADE/FORMS	8/11/13	nil
APPROVALS	ا سر الم	21_04
102. PERMIT FINAL	8/19/1	3 DA

29	TENT	COUNTY OF EL DORADO NO 941489	\
ä	OF	0   0   12	
T	VE.	Date J 18 113	
0.	I I	Received from Dennis Smill	
-	()()		500
AO	AL X	two Hundred Sevent the Dollars \$ 273	
10			
-	•:	enc 214615	
	*	For Will Or 10	
		Coch D By OW	-
		Cash L	
		Check Department Department	-
		FORM # NO YES	

PERIODIC INSPECTIONS MAY BE PERFORMED ON YOUR PROJECT TO CHECK THE PROGRESS OF WORK









# I OPPOSE DOLLAR GENERAL

Melissa Hiatt lissalaroo@yahoo.com>
To: "charlene.tim@edcgov.us" <charlene.tim@edcgov.us>

Wed, Dec 9, 2015 at 10:53 PM

Please make it known to the planning commissioners that I oppose the Dollar General Store being approved for Main Street, Georgetown, Ca. This location is not conducive to the cinder block, box shaped design of a big store like Dollar General. Main Street is historic buildings with character, not Dollar General.

I plead with the commissioners to visit the location and look at the layout and the surroundings before they make any decision. There are other locations within a few miles that would be more fitting for such a store.

Thank you,

Melissa Hiatt