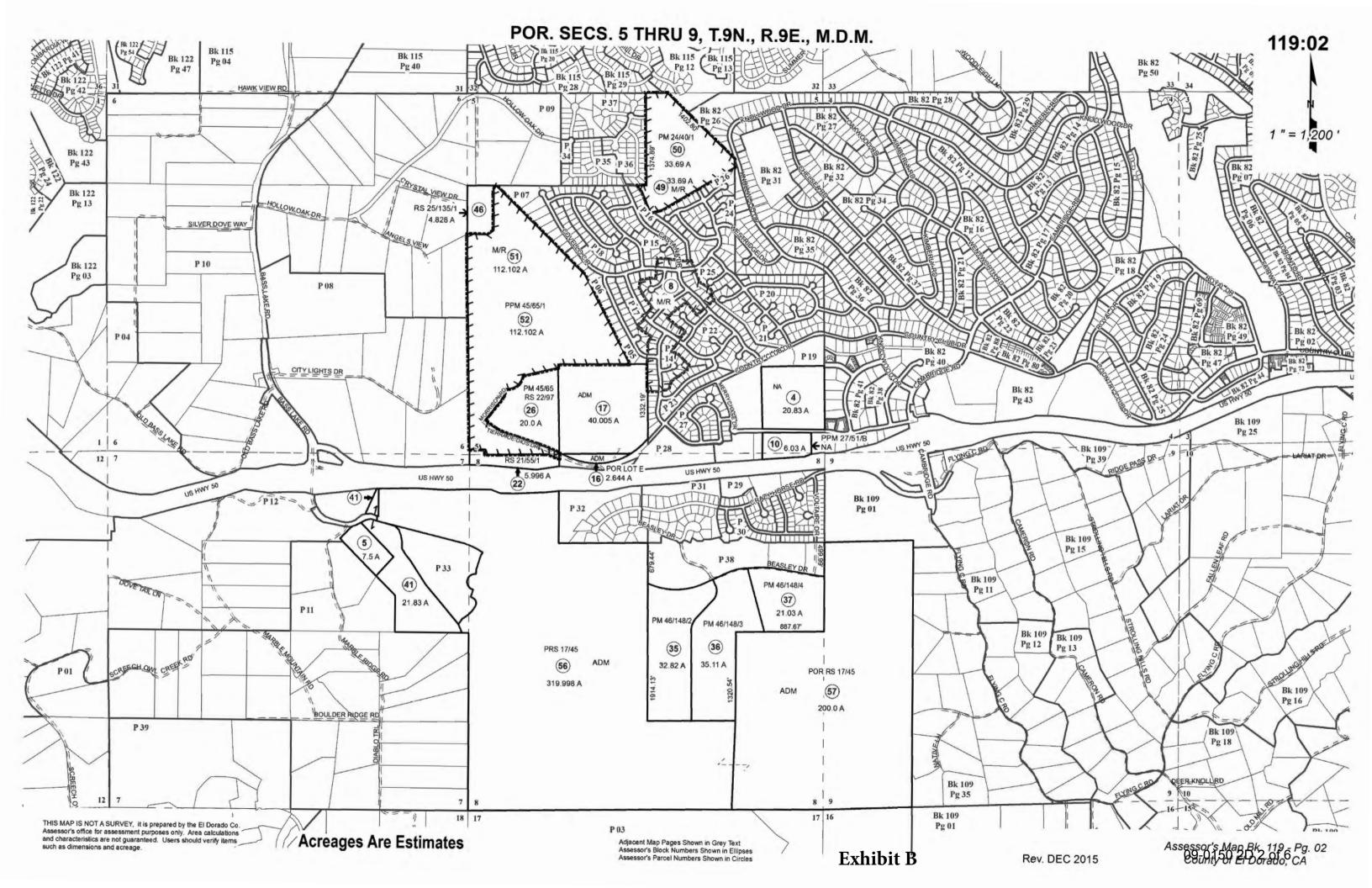


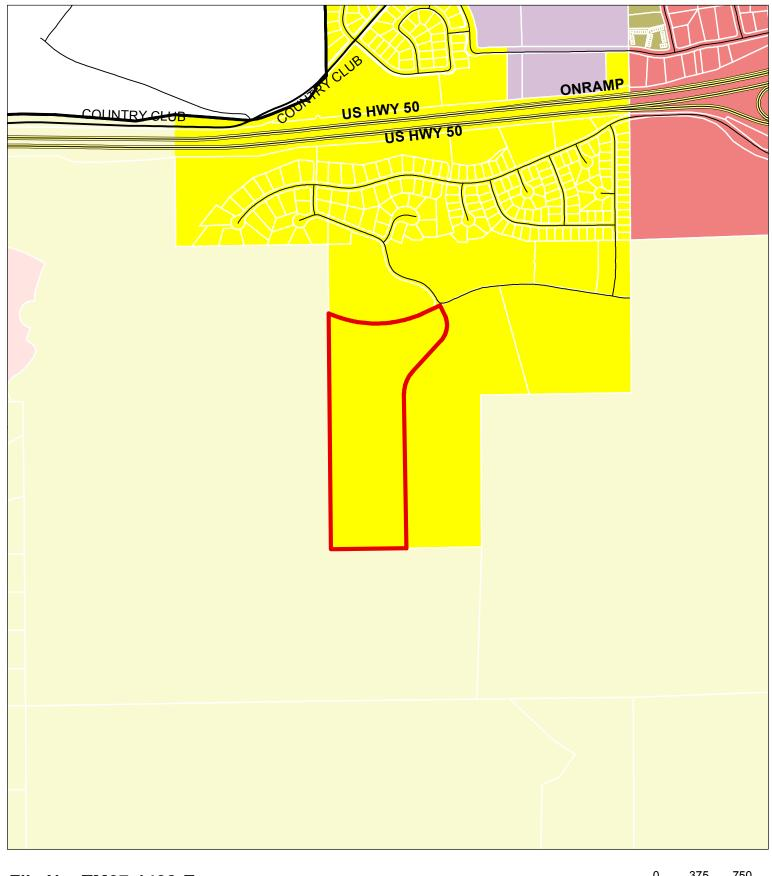
Location Map



Porter Subdivision **Tentative Map Extension**

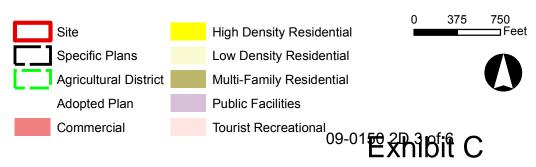
Exhibit 940150 2D 1 of 6

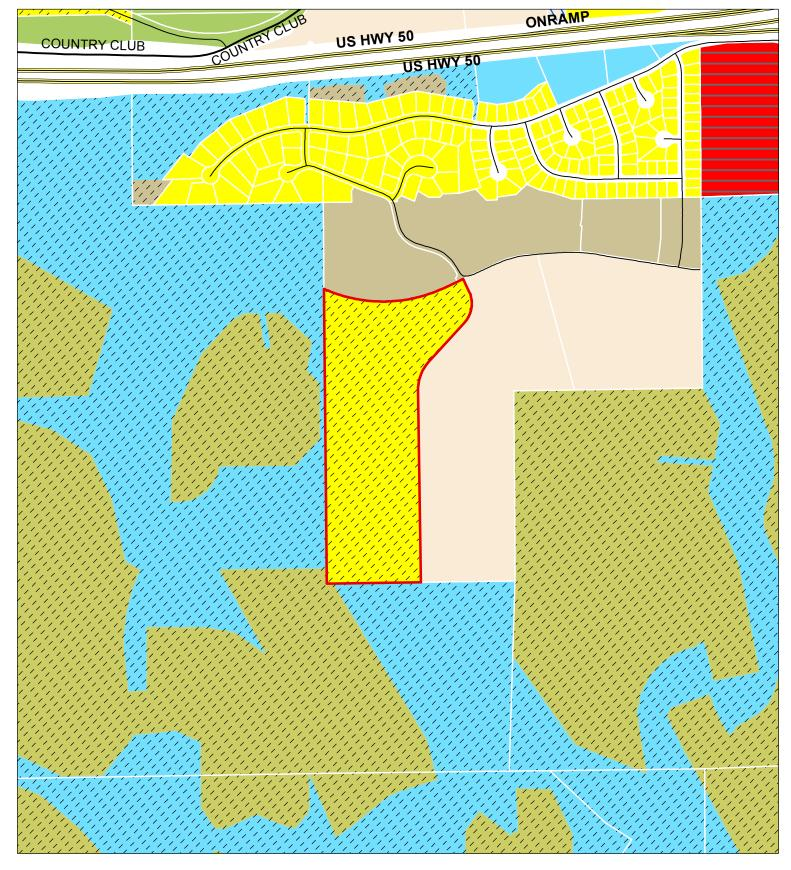




File No. TM07-1438-E Land Use Map

Porter Subdivision Tentative Map Extension





File No. TM07-1438-E **Zoning Map**

Porter Subdivision **Tentative Map Extension**

Site

//// Planned Development

- CR = Commercial Regional
- OS = Open Space

R1 = Residential Single Unit

- R20K = Residential 20,000
- R1A = Residential 1 Acre
- R3A = Residential 3 Acres
 - RE-5 = Residential Estate 5 Acres

 - RE-10 = Residential Estate 10 Acres
 - TC = Transportation Corridor

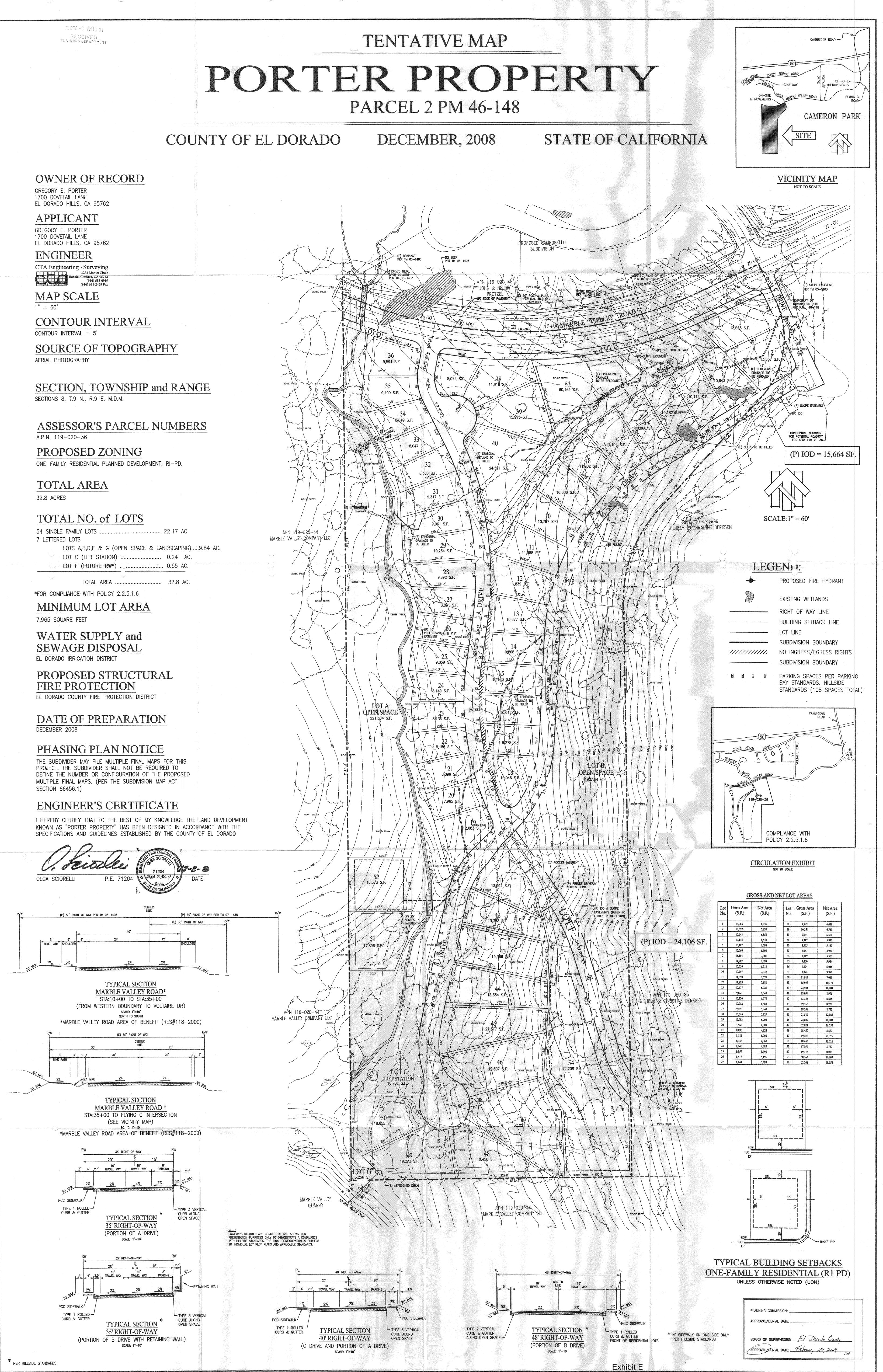



0

250

500

Feet





09-0150 2D 5 of 6

Porter Tentative Map Timeline and Expiration				
ltem No.	Type of Action	Application	Dates (From/To)	Total Years
1	Discretionary	Original TM Approval Date	2/24/09	3
		Original Expiration	2/24/12	
		EDC code Sec. 120.74.020.		
2	Automatic	Automatic Time Extension	2/24/12	2
		Revised Expiration	2/24/14	
		Note :Two-year time extension under 66452.23 (AB 208, enacted on 07/11/11)		-
3	Automatic	Time Extension	2/24/14	- 2
		Revised Expiration	2/24/16	
		Note: Two-year time extension under SMA 66452.24 (AB 116)		
Current Request				
4	Discretionary/ Legislative	Time Extension	6	-
		Revised Expiration if Approved	2/24/22	
		Note: Request for six year time extension in accordance with SMA 66452.a.		6

