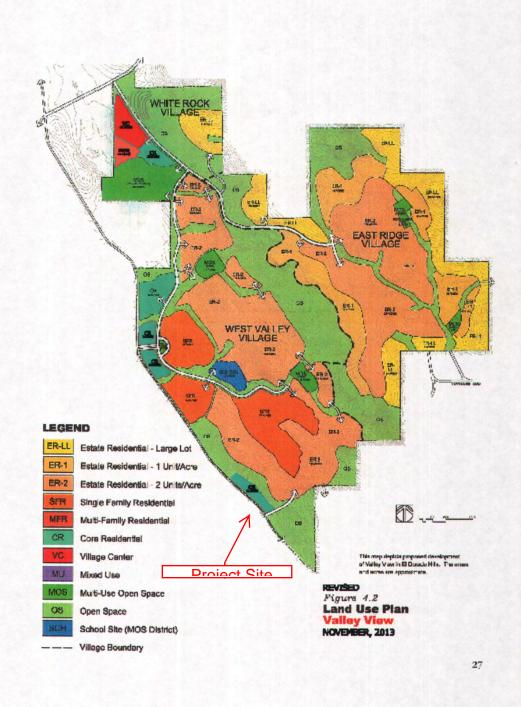


### **Proposed Figure 4.2**



Valley View Specific Plan-Addendum to Program EIR

**Exhibit** C

Page 11 of 38

### **OWNER'S STATEMENT**

THE UNDERSIGNED OWNER OF RECORD TITLE INTEREST HEREBY CONSENTS TO THE PREPARATION AND FILING OF THIS MAP AND HEREBY CONVEYS AND OFFERS FOR DEDICATION TO THE COUNTY OF EL DORADO, LOT R AS SHOWN HEREON INCLUDING THE UNDERLYING FEE THERETO FOR ANY AND ALL PUBLIC PURPOSES.

THE UNDERSIGNED FURTHER MAKES AN IRREVOCABLE OFFER OF DEDICATION TO THE COUNTY OF EL DORADO FOR OTHER PUBLIC WAYS AND DRAINAGE FACILITIES SHOWN HEREON OR CONSTRUCTED WITHIN THE SUBDIVISION FOR ANY AND ALL PUBLIC PURPOSES INCLUDING IMPROVEMENTS AND MAINTENANCE, SUBJECT TO THE PROVISION THAT SAID STREETS AND OTHER PUBLIC WAYS, DRAINAGE EASEMENTS AND FACILITIES WILL NOT BE IMPROVED OR MAINTAINED BY THE COUNTY OF EL DORADO BUT WILL BE THE RESPONSIBILITY OF THE OWNERS OF THE LOTS IN THE SUBDIVISION ACTING THROUGH A LEGAL ENTITY APPROVED BY THE BOARD OF SUPERVISORS OF THE COUNTY OF EL DORADO HAVING THE POWER OF ASSESSMENT. IF FOR ANY REASON THE ENTITY IS NOT FORMED OR IS DISSOLVED, MAINTENANCE SHALL BE THE RESPONSIBILITY OF THE OWNERS OF THE LOTS IN THE SUBDIVISION. THE OWNER RESERVES AND SHALL FURTHER RESERVE THROUGH ANY CONVEYANCE OF TITLE HEREAFTER GRANTED, THE RIGHT TO CONVEY EASEMENTS FOR ROAD AND UTILITY PURPOSES WHICH SHALL BE BENEFICIAL TO ANY OR ALL LOTS SHOWN HEREON OR FOR ADJACENT PROPERTIES HERETO, OVER, UNDER AND ACROSS THE STREETS, OTHER PUBLIC WAYS AND EASEMENTS SHOWN OR CONVEYED HEREON.

THE UNDERSIGNED OWNER ALSO HEREBY OFFERS TO THE COUNTY OF EL DORADO, ON BEHALF OF THE PUBLIC, THE FOLLOWING EASEMENTS FOR THOSE CERTAIN COMPANIES AND PUBLIC ENTITIES, WHICH WILL PROVIDE SERVICES:

A. PUBLIC UTILITY EASEMENTS FOR OVERHEAD AND UNDERGROUND WIRES, CONDUITS, PIPELINES, POLES, GUY WIRES, ANCHORS AND APPURTENANT FIXTURES, WITH THE RIGHT TO TRIM AND REMOVE LIMBS, TREES AND BRUSH THEREFROM, OVER, UNDER AND ACROSS THE STREETS AND OTHER PUBLIC WAYS SHOWN OR CONVEYED HEREON, TOGETHER WITH THE FOUR FEET (4') ON BOTH SIDES OF ALL SIDE LOT LINES, EXTENDING FROM THE STREET RIGHT-OF-WAYS SHOWN HEREON ALONG SAID SIDE LOT LINES A DISTANCE OF FIFTY FEET (50') AND THOSE STRIPS OF LAND DELINEATED AS PUBLIC UTILITY EASEMENTS (P.U.E.) HEREON.

B. RIGHTS OF ACCESS OVER AND ACROSS ANY PORTION OF LOT "R" AND THOSE STRIPS OF LAND DELINEATED AS PUBLIC UTILITY EASEMENTS (P.U.E.) HEREON FOR THE PURPOSE OF INSPECTING, MAINTAINING OR REPLACING ON SITE FACILITIES

C. SLOPE EASEMENTS, AS SHOWN HEREON, CONTIGUOUS TO ALL STREETS OR FIVE FEET (5') BEYOND THE TOP OF CUT OR TOE OF FILL, WHICHEVER IS LARGER FOR ROAD SLOPE MAINTENANCE PURPOSES.

D. EASEMENTS FOR DRAINAGE AND APPURTENANT DRAINAGE STRUCTURES AND PIPES WITHIN THE DRAINAGE EASEMENTS SHOWN HEREON AND FIVE FEET (5') ON EACH SIDE OF ALL NATURAL OR CONSTRUCTED DRAINAGE WAYS WHICH EXIST WITHIN THE SUBDIVISION.

E. POSTAL EASEMENTS, FIVE FEET (5') ADJACENT TO ALL STREET RIGHT-OF-WAYS.

ALL OFFERS MADE HEREIN ARE IRREVOCABLE AND SHALL REMAIN OPEN IN PERPETUITY DESPITE A REJECTION OF SUCH OFFER BY THE APPLICABLE PUBLIC ENTITY.

LENNAR HOMES OF CALIFORNIA INC., A CALIFORNIA CORPORATION

BY:

LARRY GUALCO VICE PRESIDENT

### NOTARY ACKNOWLEDGMENT

A NOTARY PUBLIC OR OTHER OFFICER COMPLETING THIS CERTIFICATE VERIFIES ONLY THE IDENTITY OF THE INDIVIDUAL WHO SIGNED THE DOCUMENT TO WHICH THIS CERTIFICATE IS ATTACHED, AND NOT THE TRUTHFULNESS, ACCURACY, OR VALIDITY OF THAT DOCUMENT.

STATE OF CALIFORNIA

COUNTY OF

, BEFORE ME,\_ , A NOTARY PUBLIC, PERSONALLY APPEARED WHO PROVED TO ME ON THE BASIS OF SATISFACTORY EVIDENCE, TO BE THE PERSON WHOSE NAME IS SUBSCRIBED TO THE WITHIN INSTRUMENT AND ACKNOWLEDGED TO ME THAT HE EXECUTED THE SAME IN HIS AUTHORIZED CAPACITIES, AND THAT BY HIS SIGNATURES ON THE INSTRUMENT THE PERSON, OR THE ENTITY UPON BEHALF OF WHICH THE PERSON ACTED. EXECUTED THE INSTRUMENT.

I CERTIFY UNDER PENALTY OF PERJURY UNDER THE LAWS OF THE STATE OF CALIFORNIA THAT THE FOREGOING PARAGRAPH IS TRUE AND CORRECT.

WITNESS MY HAND AND OFFICIAL SEAL.

NOTARY PUBLIC

COMMISSION NO.: \_\_\_

COMMISSION EXPIRES:

MY PRINCIPAL PLACE OF BUSINESS IS: COUNTY.

SS

### SURVEYOR'S STATEMENT

THIS MAP WAS PREPARED BY ME OR UNDER MY DIRECTION, THE SURVEY IS TRUE AND COMPLETE AND IS BASED UPON A FIELD SURVEY IN CONFORMANCE WITH THE REQUIREMENTS OF THE SUBDIVISION MAP ACT AND LOCAL ORDINANCES AT THE REQUEST OF LENNAR HOMES OF CALIFORNIA INC. IN JANUARY, 2015. I HEREBY STATE THAT THIS FINAL MAP SUBSTANTIALLY CONFORMS TO THE CONDITIONALLY APPROVED TENTATIVE MAP AND THAT THE MONUMENTS WILL BE OF THE CHARACTER AND WILL OCCUPY THE POSITIONS INDICATED AND WILL BE SET BY NOVEMBER, 2016 AND THAT SAID MONUMENTS WILL BE SUFFICIENT TO ENABLE THE SURVEY TO BE RETRACED.

DATE: \_\_\_\_\_

**KEVIN A. HEENEY** 

LS 5914

### COMMUNITY DEVELOPMENT AGENCY DEVELOPMENT SERVICES DIRECTOR'S STATEMENT

I. ROGER TROUT. HEREBY STATE THAT THIS FINAL MAP CONFORMS SUBSTANTIALLY TO THE TENTATIVE MAP OF THIS SUBDIVISION APPROVED ON MAY 8, 2014 BY THE PLANNING COMMISSION AND ANY APPROVED ALTERATIONS THEREOF AND THAT ALL CONDITIONS IMPOSED UPON SAID APPROVALS HAVE BEEN SATISFIED

DATE: \_\_\_\_

ROGER TROUT COMMUNITY DEVELOPMENT AGENCY DEVELOPMENT SERVICES DIRECTOR COUNTY OF EL DORADO. CALIFORNIA

### COMMUNITY DEVELOPMENT AGENCY COUNTY ENGINEER'S STATEMENT

I, ANDREW W. GABER, THE UNDERSIGNED, HEREBY STATE THAT ALL THE REQUIRED CONSTRUCTION PLANS AND SPECIFICATIONS WERE APPROVED AND THAT THE SUBDIVIDER HAS EXECUTED THE NECESSARY AGREEMENT AND SUBMITTED THE REQUIRED SECURITY TO SECURE COMPLETION OF THE REQUIRED IMPROVEMENTS FOR THE SUBDIVISION.

DATE: \_\_\_\_\_

ANDREW S. GABER, R.C.E. 45187 COUNTY ENGINEER COMMUNITY DEVELOPMENT AGENCY TRANSPORTATION DIVISION COUNTY OF EL DORADO, CALIFORNIA

### COUNTY SURVEYOR'S STATEMENT

I HAVE EXAMINED THE MAP, THE SUBDIVISION AS SHOWN IS SUBSTANTIALLY THE SAME AS IT APPEARED ON THE TENTATIVE MAP, IF REQUIRED, AND ANY APPROVED ALTERATIONS THEREOF. ALL PROVISIONS OF CHAPTER 2 OF THE SUBDIVISION MAP ACT AND OF ANY LOCAL ORDINANCES APPLICABLE AT THE TIME OF APPROVAL OF THE TENTATIVE MAP, IF REQUIRED, HAVE BEEN COMPLIED WITH. I AM SATISFIED THAT THE MAP IS TECHNICALLY CORRECT.

DATE: \_\_\_\_\_


BY: RICHARD L. BRINER, L.S. 5084 COUNTY SURVEYOR COUNTY OF EL DORADO, CALIFORNIA

PHILIP R. MOSBACHER, P.L.S. 7189 DEPUTY SURVEYOR COUNTY OF EL DORADO, CALIFORNIA

TM# 12-1507 APPROVED MAY 8, 2014

# WEST VALLEY VILLAGE LOT 1

A PORTION OF LOT 1 OF S.D. J-43, LYING WITHIN THE SOUTHEAST 1/4 OF SECTION. 24, T. 9 N., R. 8 E., M.D.M. County of El Dorado, State of California





### COUNTY TAX COLLECTOR'S STATEMENT

I, C.L. RAFFETY, HEREBY STATE THAT, ACCORDING TO THE RECORDS OF THIS OFFICE, THERE ARE NO LIENS AGAINST THIS SUBDIVISION OR ANY PART THEREOF FOR UNPAID STATE, COUNTY, MUNICIPAL OR LOCAL TAXES OR SPECIAL ASSESSMENTS COLLECTED AS TAXES, EXCEPT TAXES OR SPECIAL ASSESSMENTS NOT YET PAYABLE, PROVIDED THAT THE FINAL MAP IS ACCEPTED FOR RECORD AND FILED PRIOR TO THE NEXT SUCCEEDING LIEN DATE.

BY:

DATE:

C.L. RAFFETY

TAX COLLECTOR

JAMES S. MITRISIN

BY:

COUNTY OF EL DORADO, CALIFORNIA

PRINCIPAL PLANNER COUNTY OF EL DORADO, CALIFORNIA

COUNTY OF EL DORADO. CALIFORNIA

DEPUTY

## BOARD CLERK'S STATEMENT

I, JAMES S. MITRISIN, HEREBY STATE THAT THE BOARD OF SUPERVISORS, BY ORDER ON ADOPTED AND APPROVED THIS FINAL MAP OF THIS SUBDIVISION, AND ACCEPT ON BEHALF OF THOSE PUBLIC ENTITIES WHICH WILL PROVIDE SERVICES, SUBJECT TO THE PURVEYORS CONSTRUCTION STANDARDS, THE EASEMENTS SHOWN HEREON AND AS OFFERED FOR DEDICATION EXCEPT LOT 'R' AND THE DRAINAGE EASEMENTS AND FACILITIES, WHICH ARE HEREBY REJECTED.

DATE: \_\_\_\_\_

CLERK OF THE BOARD OF SUPERVISORS

## COUNTY RECORDER'S CERTIFICATE

FILED THIS \_\_ DAY OF \_\_\_\_\_, 20\_\_\_\_, AT \_\_\_\_; \_\_\_\_, IN BOOK \_\_\_\_,

OF MAPS, AT PAGE\_\_\_\_\_, DOCUMENT NO.\_\_\_\_\_ \_\_\_\_\_, AT THE REQUEST OF

LENNAR HOMES OF CALIFORNIA, INC. TITLE TO THE LAND INCLUDED IN THIS SUBDIVISION IS

GUARANTEED BY TITLE CERTIFICATE NO. \_\_\_\_\_

NORTH AMERICAN TITLE COMPANY AND IS ON FILE IN THIS OFFICE.

WILLIAM E. SCHULTZ COUNTY RECORDER, CLERK COUNTY OF EL DORADO. CALIFORNIA

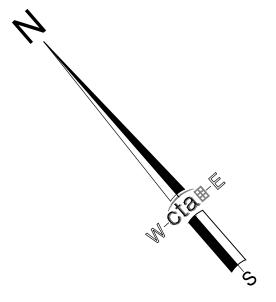
BY: \_\_\_ DEPUTY \_ PREPARED BY

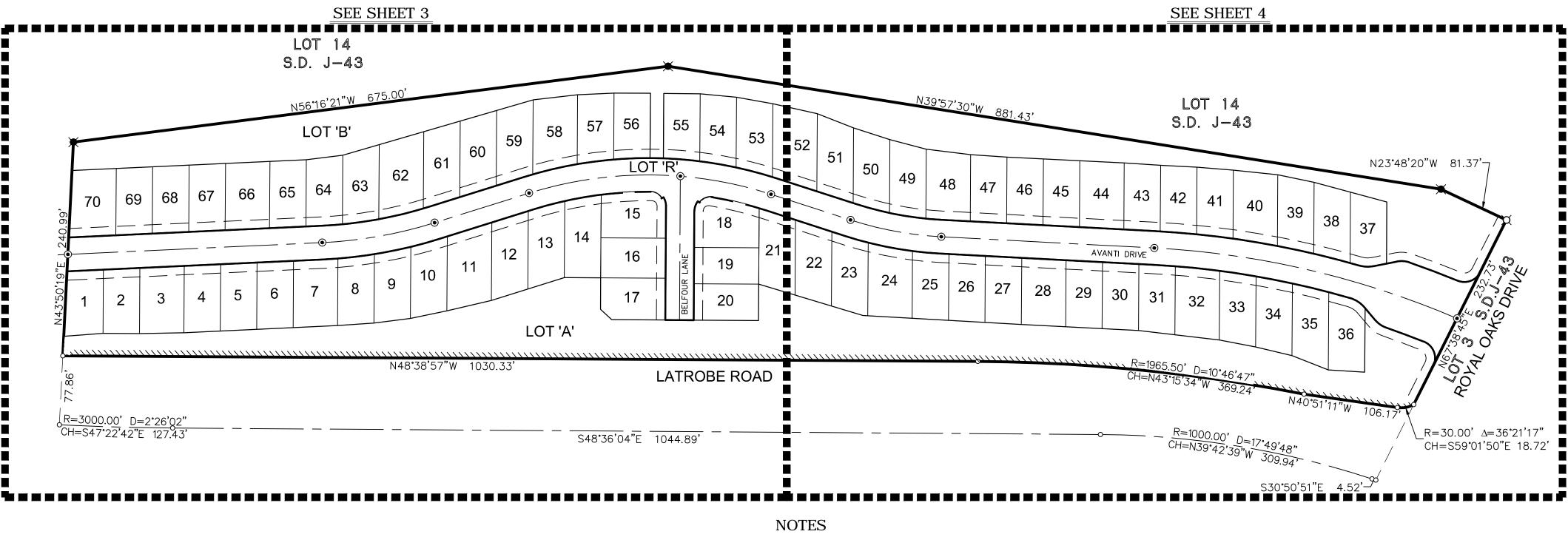




- DIMENSION POINT 0
- FOUND MONUMENT AS NOTED
- ۲ SET SURVEY SPIKE AND WASHER STAMPED LS 5914
- . FOUND 3/4" CAPPED IRON PIPE STAMPED LS 5914 PER J-43
- FOUND SURVEY SPIKE AND WASHER STAMPED LS 5914
- SET 5/8" REBAR WITH CAP STAMPED LS 5914 Ø
- SET 1 1/2" CAPPED IRON PIPE STAMPED LS 5914 Ø
- RECORD DATA PER REFERENCE NUMBER []
- SUBDIVISION (BOOK-PAGE) S.D.

PUBLIC UTILITY EASEMENT P.U.E. 





REFERENCES

1) S.D. J-43

### BASIS OF BEARING

THE BASIS OF BEARINGS FOR THIS SURVEY IS IDENTICAL WITH THE LARGE LOT FINAL MAP OF WEST VALLEY VILLAGE, RECORDED IN THE OFFICE OF THE COUNTY RECORDER OF EL DORADO COUNTY IN BOOK J OF MAPS, PAGE 43, BASED ON MONUMENTS SHOWN AS FOUND HEREON.

# WEST VALLEY VILLAGE LOT 1

A PORTION OF LOT 1 OF S.D. J-43, LYING WITHIN THE SOUTHEAST 1/4 OF SECTION. 24, T. 9 N., R. 8 E., M.D.M. County of El Dorado, State of California



MAY, 2016 PAGE 2 OF 4 SCALE: 1"= 80'

1. THIS SUBDIVISION CONTAINS 10.075 ACRES GROSS. CONSISTING OF 70 RESIDENTIAL LOTS AND 3 LETTERED LOTS AND IS CONSISTENT WITH THE TENTATIVE MAP 12-1507 APPROVED BY THE BOARD OF SUPERVISORS ON MAY 8, 2014.

2. LOT 'R' SHOWN HEREON IS DESIGNATED AS A "PRIVATE STREET" FOR THE BENEFIT AND GENERAL USE OF THE RESIDENTIAL LOTS SHOWN HEREON AND SHALL BE GRANTED IN FEE TO THE HOMEOWNERS ASSOCIATION CREATED FOR THIS SUBDIVISION.

3. LOTS A AND B SHALL BE GRANTED IN FEE TO THE HOMEOWNERS ASSOCIATION CREATED FOR THIS SUBDIVISION FOR USE AS LANDSCAPE CORRIDORS AND OPEN SPACE.

4. ALL FRONT LOT CORNERS FOR THE SIDE LOT LINES ARE MARKED BY A SLASH IN THE TOP OF CONCRETE CURB OR SIDEWALK ON THE LOT LINE PROJECTED.

5. ALL REAR LOT CORNERS ARE MARKED ON A 1 FOOT OFFSET TOWARDS THE FRONT OF THE LOT, ALONG THE SIDE LOT LINE BY A 5/8" REBAR WITH ALUMINUM CAP STAMPED LS 5914 EXCEPT WHEN OBSTRUCTED BY A RETAINING WALL. WHEN RETAINING WALLS COINCIDE WITH LOT LINES, A NAIL AND TAG WILL BE SET ON THE TOP OF THE WALL.

6. ALL DISTANCES ALONG CURVED LINES ARE CHORD DISTANCES. THE SUM OF INDIVIDUAL UNITS MAY NOT EQUAL THE OVERALL DUE TO ROUNDING.

7. REFER TO DOC. NO. 2004-7211 FOR DECLARATION OF RESTRICTIONS FOR WETLANDS PRESERVES AND OPEN SPACE.


8. REFER TO DOC. NO. 2015-9622 FOR NOTICE OF RESTRICTION FOR USE OF RECYCLED WATER.

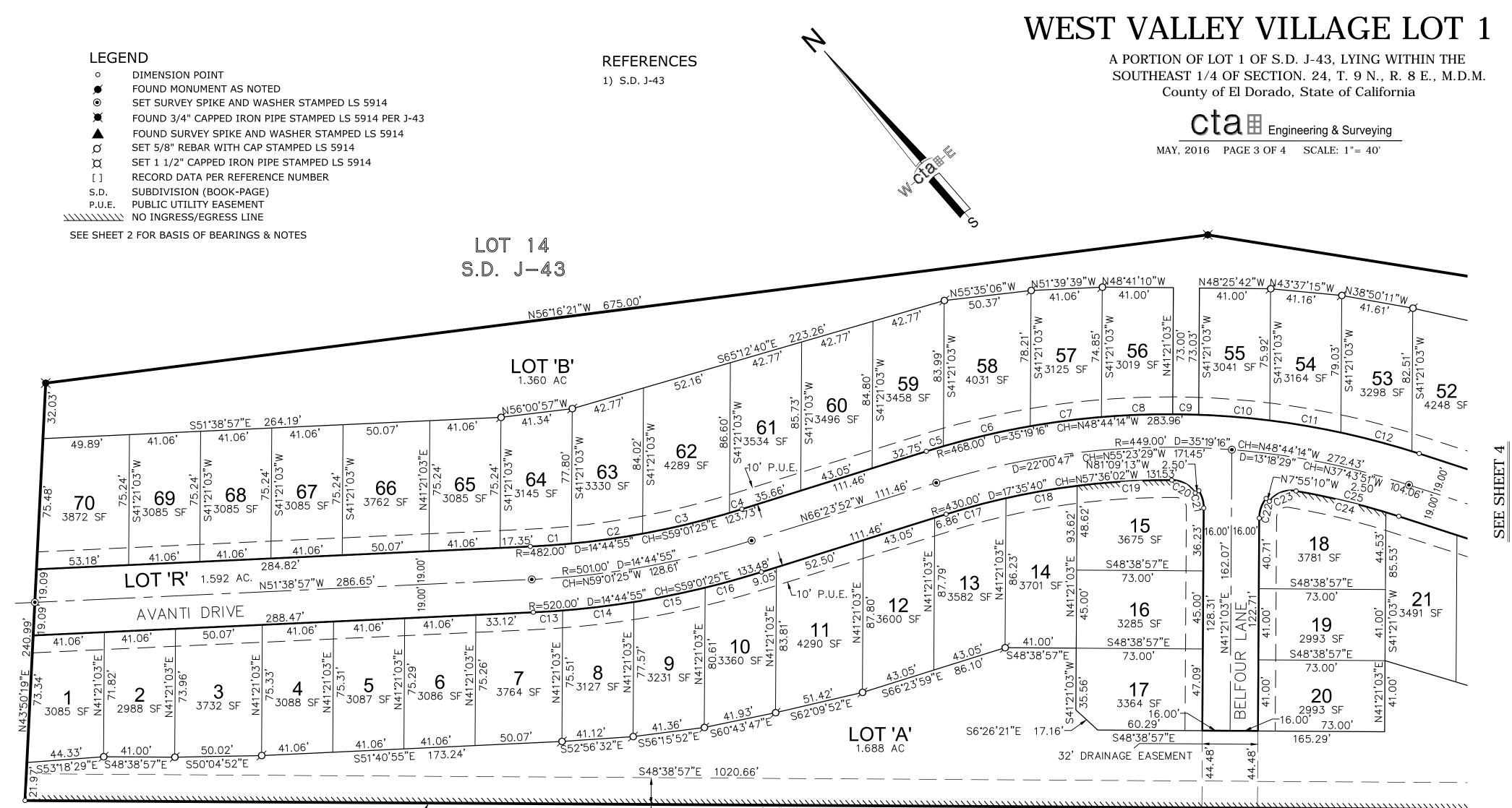
9. THIS MAP AND THE LOTS SHOWN HEREON ARE SUBJECT TO THE WEST VALLEY WILDFIRE SAFETY PLAN AND AMENDMENTS, PREPARED BY WILLIAM F. DRAPER, DATED JULY, 2006 CONTAINING WILDFIRE MITIGATION MEASURES WHICH SHALL BE IMPLEMENTED.



DIMENSION POINT 0

- FOUND SURVEY SPIKE AND WASHER STAMPED LS 5914
- SET 5/8" REBAR WITH CAP STAMPED LS 5914
- SET 1 1/2" CAPPED IRON PIPE STAMPED LS 5914





NORTH LINE OF IRREVOCABLE OFFER OF DEDICATION PER DOC. NO. 2008-0039802-

IRREVOCABLE OFFER OF DEDICATION FOR PUBLIC SERVICES EASEMENT PER DOC. NO. 2008-39801

	Curve Table				
Curve #	Radius	Delta	Chord Direction	Chord Length	
C1	482.00'	2°49'21"	S53°03'38"E	23.74'	
C2	482.00'	4°55'36"	S56°56'07"E	41.43'	
C3	482.00'	6°07'24"	S62°27'37"E	51.49'	
C4	482.00'	0 <b>°</b> 52'33"	S65°57'35"E	7.37'	
C5	468.00'	1°15'25"	N65°46'09"W	10.27'	
C6	468.00'	6 <b>°</b> 17'40"	N61°59'37"W	51.39'	
C7	468.00'	5°03'59"	N56°18'47"W	41.37'	
C8	468.00'	5°01'35"	N51°16'00"W	41.04'	

Curve #	Radius	Delta	Chord Direction	Chord Length
C9	468.00'	1 <b>°</b> 50'12"	N47*50'07"W	15.00'
C10	468.00'	5°02'06"	N44°23'58"W	41.11'
C11	468.00'	5°05'18"	N39°20'16"W	41.55'
C12	468.00'	5 <b>°</b> 11'07"	N34 <b>°</b> 12'04"W	42.34'
C13	520.00'	1 <b>°</b> 52'09"	S52°35'02"E	16.96'
C14	520.00'	4°33'15"	S55°47'44"E	41.32'
C15	520.00'	4°36'55"	S60°22'48"E	41.87'
C16	520.00'	3°42'36"	S64°32'34"E	33.67'

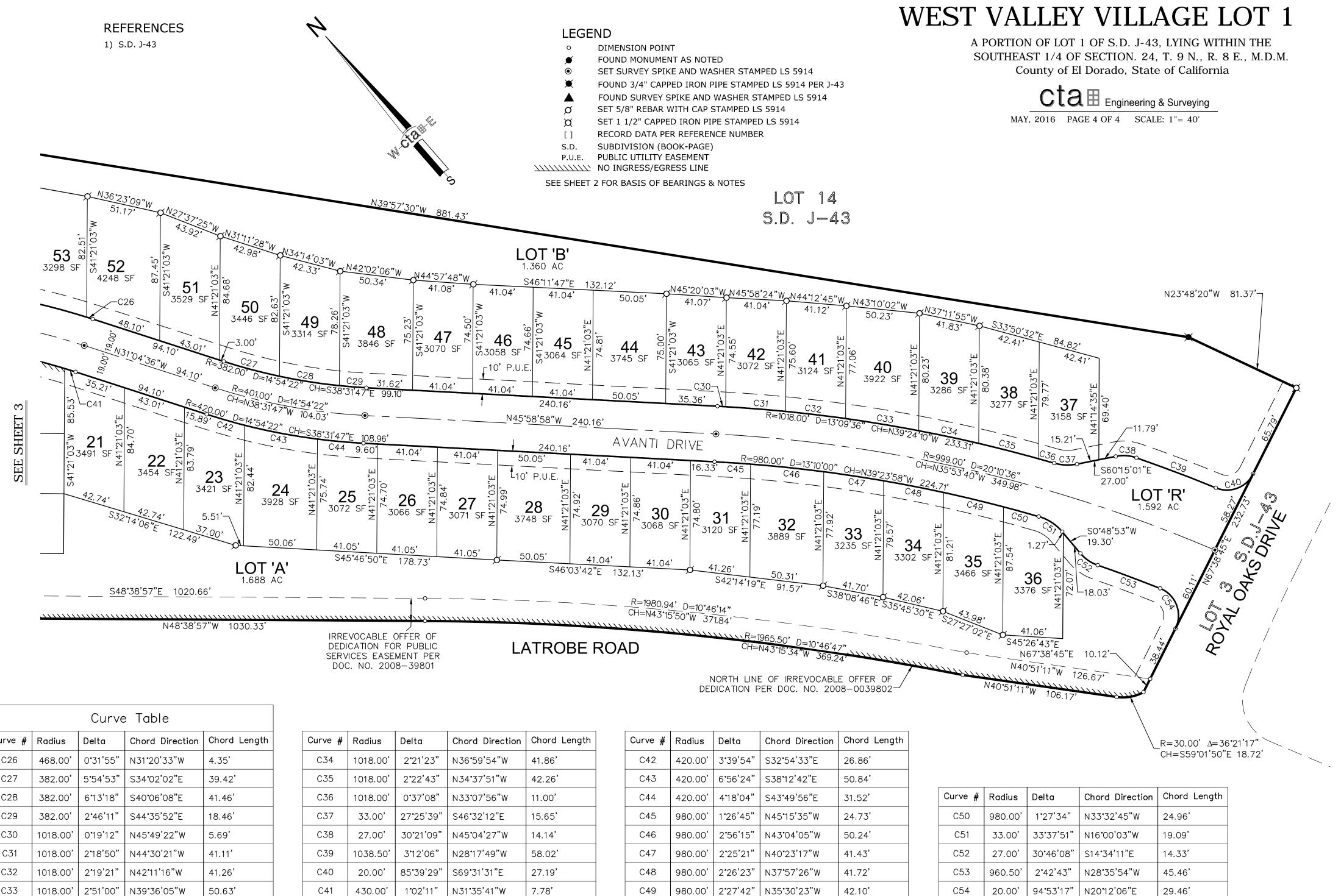
N48°38'57"W 1030.33'

## LATROBE ROAD

Curve #	Radius	Delta	Chord Direction	Chord Length
C17	430.00'	4°45'52"	N64°00'56"W	35.75'
C18	430.00'	5°33'11"	N58°51'24"W	41.66'
C19	430.00'	7°16'37"	N52°26'30"W	54.58'
C20	16.00'	57 <b>°</b> 38'59"	N19 <b>°</b> 58'42"W	15.43'
C21	18.50 <b>'</b>	32 <b>°</b> 30'16"	N25°05'55"E	10.36'
C22	18.50'	37°37'52"	S60°09'59"W	11.93'
C23	16.00'	62 <b>°</b> 17'30"	N70°21'26"W	16.55'
C24	430.00'	7 <b>°</b> 05'54"	N35°39'44"W	53.24'

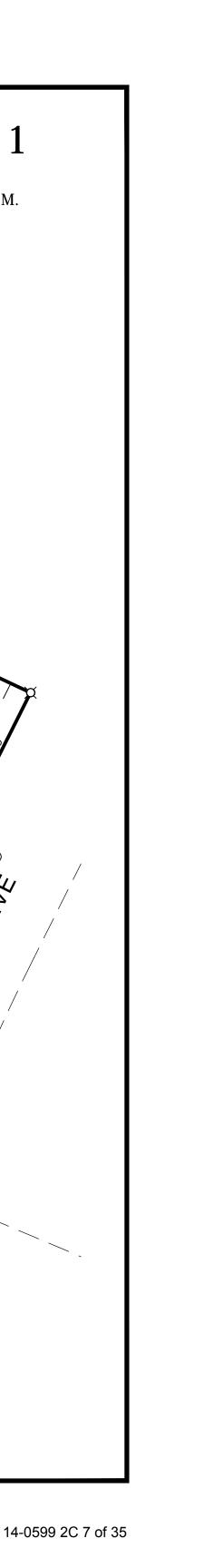
Curve #	Radius	Delta	Chord Direction	Chord Length
C25	430.00'	8°08'05"	N35°08'38"W	61.00'

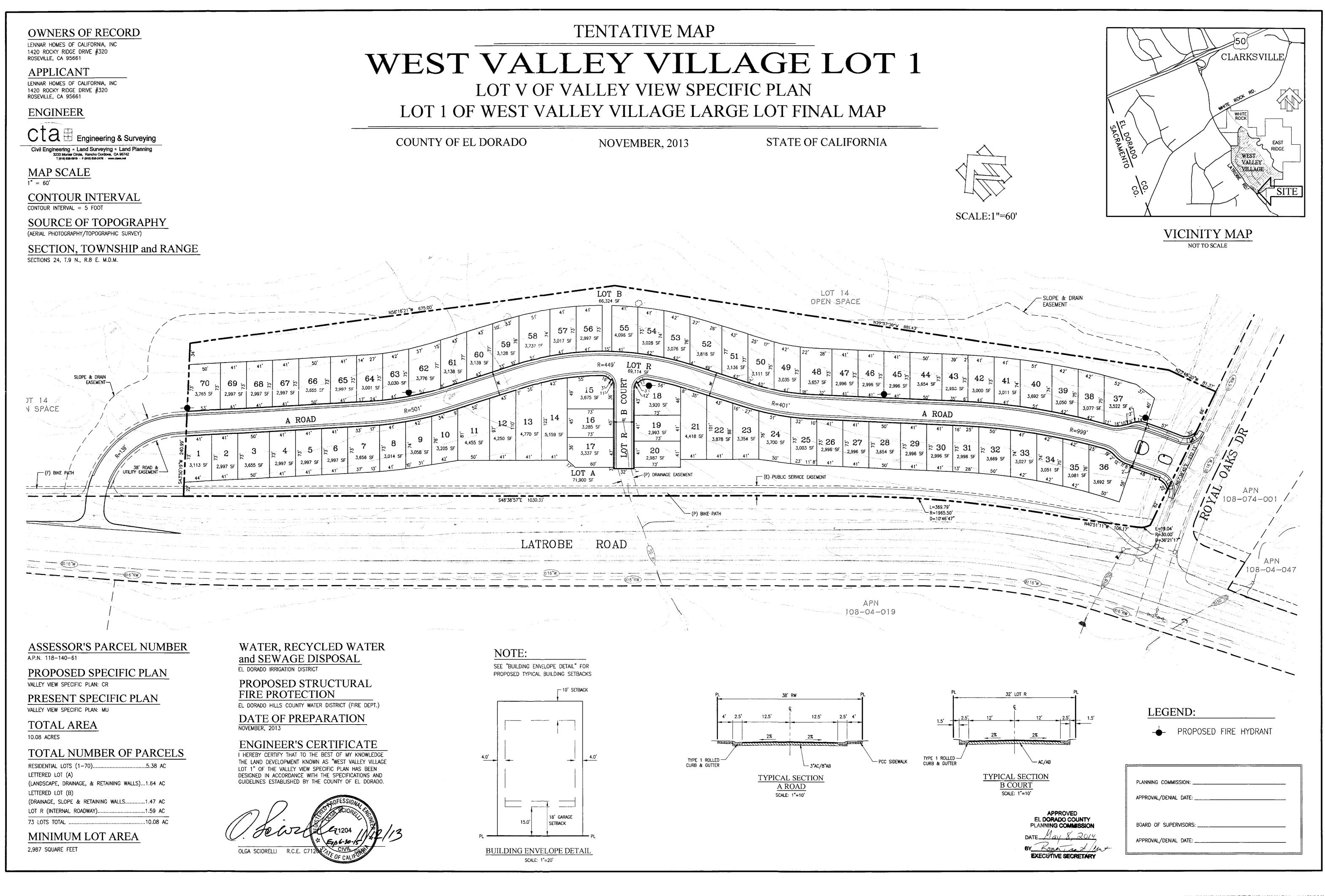




	Curve Table					
Curve #	Radius	Delta	Chord Direction	Chord Length		
C26	468.00'	0°31'55"	N31°20'33"W	4.35'		
C27	382.00'	5°54'53"	S34°02'02"E	39.42'		
C28	382.00'	6 <b>°</b> 13'18"	S40°06'08"E	41.46'		
C29	382.00'	2 <b>°</b> 46'11"	S44°35'52"E	18.46'		
C30	1018.00'	0 <b>°</b> 19'12"	N45°49'22"W	5.69'		
C31	1018.00'	2 <b>°</b> 18'50"	N44°30'21"W	41.11'		
C32	1018.00'	2 <b>°</b> 19'21"	N42 <b>°</b> 11'16"W	41.26'		
C33	1018.00'	2 <b>°</b> 51'00"	N39°36'05"W	50.63'		

Curve #	Radius	Delta	Chord Direction	Chord Length
C34	1018.00'	2°21'23"	N36°59'54"W	41.86'
C35	1018.00'	2°22'43"	N34°37'51"W	42.26'
C36	1018.00'	0°37'08"	N33°07'56"W	11.00'
C37	33.00'	27°25'39"	S46°32'12"E	15.65'
C38	27.00'	30°21'09"	N45°04'27"W	14.14'
C39	1038.50'	3 <b>°</b> 12'06"	N28 <b>°</b> 17'49"W	58.02'
C40	20.00'	85°39'29"	S69°31'31"E	27.19'
C41	430.00'	1°02'11"	N31°35'41"W	7.78'





M:\11-028-001\PLANNING\TENTATIVE MAP\11-028-001 TM.dwg, 11/11/2013 8:32:09 AM, dmerlo



### **COMMUNITY DEVELOPMENT AGENCY**

DEVELOPMENT SERVICES DIVISION

http://www.edcgov.us/DevServices/

PLACERVILLE OFFICE: 2850 Fairlane Court, Placerville, CA 95667 <u>BUILDING</u> (530) 621-5315 / (530) 622-1708 Fax <u>bldgdept@edcgov.us</u> <u>PLANNING</u> (530) 621-5355 / (530) 642-0508 Fax <u>planning@edcgov.us</u> LAKE TAHOE OFFICE: 3368 Lake Tahoe Blvd., Suite 302 South Lake Tahoe, CA 96150 (530) 573-3330 (530) 542-9082 Fax tahoebuild@edcgov.us

May 4, 2016

Sean MacDiarmid Lennar Homes 1420 Rocky Ridge Drive, Suite 320 Roseville, CA 95623

#### RE: Administrative Minor Revision to West Valley View Village Lot V Tentative Subdivision Map Project File No. TM12-1507-R

Dear Sean:

Planning Services staff has reviewed the request for setback modification on Lot 36 of the West Valley View Village Lot V Tentative Subdivision Map (Exhibit A). As detailed in the project narrative (Exhibit B), the request is to reduce the standard 15 feet front yard setback to 13 feet in order to allow construction of a residential unit (Exhibit C). Given that the proposed reduction is minor in nature, is limited only to this lot, poses no environmental effects, and is consistent with the provisions of Chapter 10 of the Valley View Specific Plan (Specific Plan Administration), the requested reduced setback is hereby administratively approved.

If you have any questions please contact Mel Pabalinas at (530) 621-5363 or by email at Rommel.Pabalinas@edcgov.us.

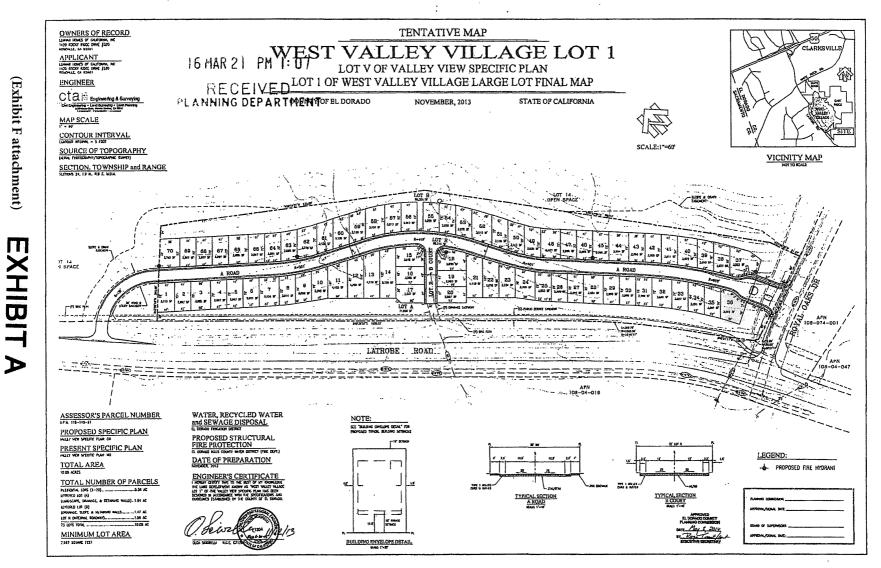
Sincerely,

Rommel (Mel) Pabalinas

Exhibits:

- A. Approved West Valley Village Lot V Tentative Subdivision Map
- B. Project Narrative
- C. Revised West Valley View Village Lot V Lot 36 Plot Plan
- Cc. Rich Briner, County Surveyor Marshall Cox, El Dorado Hills Fire Department

### Exhibit F (4 pages)



## TM12-1507-R

## LENNAR

March 23, 2016

Mel Pabalinas County of El Dorado 2850 Fairlane Court Placerville, CA 95667

Re: West Valley Village Lot V -- Lot 36 Variance Request Narrative

Dear Mr. Pabalinas:

Lennar is requesting a variance on Lot 36 at West Valley Village Lot V. The proposed variance would allow for a reduction from a 15-foot to a 13-foot front yard building setback to allow one of the homes approved for the community to be constructed. The home being proposed was specifically selected for this lot in order minimize encroachments as much as possible. The home will remain outside of the PUE even with the proposed variance. No other variances will be required for any of the other lots within Lot V.

Lot V is a continuation of the homes that are being constructed at our Lot X community which is referred to as Palisades. Similar minor variances were granted for select lots within Lot X.

Thank you for your consideration. If you have any questions, please let me know.

Thank you. Sean MacDiarmid

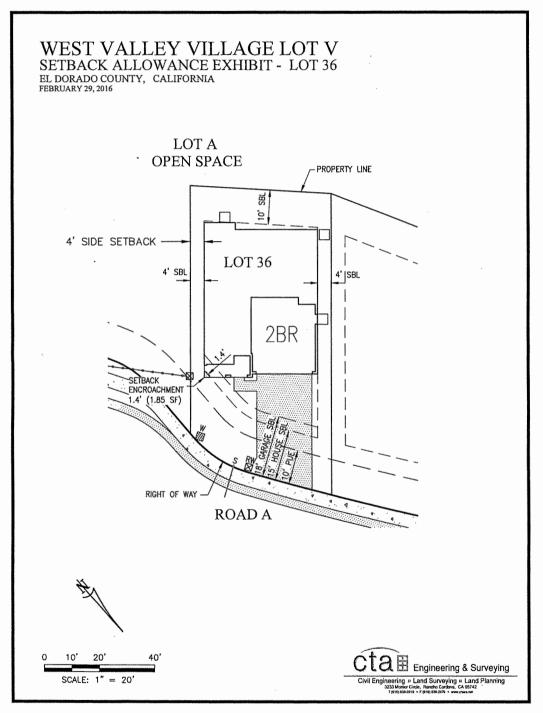
Project Manager Lennar 1420 Rocky Ridge Drive, Suite 320 Roseville, CA 95661 916-746-8520 sean.macdiarmid@lennar.com

1420 Rocky Ridge Drive • Suite 320 • Roseville, CA 95661 • Phone: 916-746-8500 • Fax: 916-746-8599



15 MAR 21 PM 1:08

### RECEIVED



M:\11-028-002\ENGINEER\EXHIBITS\PP\_LOT-36-SETBACK-ALLOWANCE.dwg, 2/29/2016 2:39:24 PM, slathrop, 1:1

## (Exhibit Fattachment) EXHIBIT C TM12-1507-R

14-0599 2C 12 of 35

### VERIFICATION OF FINAL MAP CONFORMANCE WITH CONDITIONS OF APPROVAL

Tentative Map TM12-1507-F – West Valley Village, Lot V (Lot 1)

#### TM12-1507 - As approved by Planning Commission May 8, 2014.

#### TM12-1507-R - As approved by Development Services Division Director on May 4, 2016.

#### **Conditions of Approval TM 12-1507**

1. Project Description: This Tentative Subdivision Map approval is based upon and limited to compliance with the project description, the Conditions of Approval set forth below, and the following Exhibits:

Exhibit D	Tentative Subdivision Map
Exhibit E	1
Exhibit F	Preliminary Grading Plan
Exhibit G	Sound Wall/Berm Details

Any deviations from the project description, exhibits, or conditions must be reviewed and approved by the County for conformity with this approval. Deviations may require approved changes to the tentative map and/or further environmental review.

The project description is as follows:

- Tentative Subdivision Map to subdivide 10.8 acres into 70 single-family a. residential lots and three lettered lots; and
- Design Waivers to allow the following: b.
  - (1).Replace the vertical curb and gutter with rolled curb and gutter for local streets with residential frontage and attached sidewalk;
  - (2)Omit sidewalk on B court; and
  - (3) Reduce 52 foot right of way to 38 feet for Street A and 32 feet for Court B.

The grading, development, use, and maintenance of the property, the size, shape, arrangement, and location of lots, open space and landscape areas, public improvements, and the protection and preservation of resources shall conform to the project description, exhibits, and conditions of approval. The property and any portions thereof shall be sold, leased, or financed in compliance with this project description and the approved hearing exhibits and conditions of approval attached hereto. All plans must be submitted for review and approval and shall be implemented as approved by the County.

### Exhibit G

Staff Verification: Consistent. County review of the Valley View Village Lot V (Lot 1) plans including Improvement Plan, Rough Grading Plan, and Final Map has been verified for conformance with the above condition of approval. Including, Administrative Minor Revision to the approved West Valley Village Lot V Tentative Map to reduce the standard 15-foot setback to 13 feet for Lot 36 to allow construction of a residential unit based upon and limited to compliance with the setback allowance exhibits, attached as Exhibit C in the Approval Letter (dated May 4, 2016).

#### Mitigation Measures from the Certified Program EIR for the Valley View Specific Plan

The following are the applicable adopted Mitigation Measures from the Valley View Specific Plan EIR and Addendum:

#### **Public Facilities and Services**

2. **MM PF-4:** No final subdivision map shall be approved for the project until the applicant has provided documentation demonstrating, in a manner acceptable to the El Dorado County Community Development Agency, that adequate wastewater service is available from the El Dorado Irrigation District to serve the development.

**Timing/Implementation:** Prior to Final Map approval by the Board of Supervisors. **Enforcement/Monitoring:** El Dorado County Community Development Agency-Planning Division

Staff Verification: Consistent. Approval improvement plans by El Dorado Irrigation District (EID) and meter award letter from EID demonstrates compliance with this condition. Approval of the final map by the Transportation Division is further proof of satisfaction of this condition.

#### **Biological Resources**

3. **MM BR-9:** The applicant shall be responsible for mitigating impacts on wetlands during construction by implementing protective buffer zone construction fencing of sensitive habitat. Provide a 50-foot buffer zone as recommended in the El Dorado County General Plan EIR, measured from the edge of the jurisdictional wetland. Keep all construction vehicles and supplies out of these fenced areas.

**Timing/Implementation:** Include setbacks and fencing on construction plans subject to approval of the County; maintain protection during construction.

**Enforcement/Monitoring:** El Dorado County Community Development Agency-Development Services Division and Transportation Division

*Staff Verification: Consistent. Development Services Division and Transportation Division approval of the improvement and rough grading plans demonstrates compliance with this condition.* 

4. **MM BR-15:** Human access and usage of the wetland areas of project site where elderberry bushes are present shall be limited both during and after construction. The 14-0599 2C 14 of 35

applicant shall implement the following: (a) design an integrative plan to limit use and educate the new community about open space preservation; (b) restrict access in the open space areas, especially in regard to the creation of trails and roads which fragment existing habitat, even if they are unpaved; (c) discourage mountain biking and off-road vehicles and limit access for hikers; (d) prohibit human refuse with in the open space; and (e) post signs at appropriate access locations at the development/natural habitat boundary to inform residents of the impacts to wildlife communities resulting from feral animals, to encourage them to notify County Animal Control of sightings, and to inform them of county leash laws.

**Timing/Implementation:** Prior to Final Map Approval and During Project Construction **Enforcement/Monitoring:** El Dorado County Community Development Agency-Development Services Division

Staff Verification: Consistent. Development Services Division and Transportation Division approval of the final map demonstrates compliance with this condition. An open space fencing plan was developed for Blackstone. During construction activities, temporary orange fencing and wire fencing will be installed around the biological resources and/or open space. Along open space areas, permanent fencing, consisting of tube steel fencing and post and cable fencing, will be installed by homebuilders and the master developer.

#### **Geology and Soils**

5. **MM SG-3:** Minimize topographic modifications of the site to reduce sedimentation and erosion potential. Require drainage facilities to be lined as necessary to prevent erosion of the site soils. Prior to tentative map approval, require the project applicant to perform a detailed geotechnical investigation to confirm site characteristics and to identify site soils that may be subject to erosion when excavated and exposed to weathering. Require erosion control measures implemented during and after construction to conform to National Pollution Discharge Elimination System (NPDES) storm drain standards and El Dorado County standards (including El Dorado County Department of Transportation erosion control specifications). Where possible, design collection systems to divert natural drainage away from parking facilities, roadway surfaces and buildings, and to collect water concentrated by impervious surfaces and convey it away from the site in accordance with the above-mentioned standards.

**Timing/Implementation:** Prior to Final Subdivision Map Approval **Enforcement/Monitoring:** El Dorado County Community Development Agency-Transportation Division

Staff Verification: Consistent. A Notice of Intent (NOI) and Storm Water Pollution Prevention Plan (SWPPP) were certified on May 19, 2015 and filed with the State (WDID#5S09C372979). Additionally, notes on the approved plans directing the contractor's attention to the County Erosion Control Specifications demonstrate compliance with this condition. 6. **MM SG-4:** Require that cut slopes parallel or subparallel to the geologic structure be eliminated where possible or reinforced with retaining structures. Any cut or fill slopes and their appurtenant drainage facilities should be designed in accordance with Uniform Building Code Appendix Chapter 33, Sections 3312 and 3313 and in general should be no steeper than 2:1 (horizontal to vertical) unless authorized by the El Dorado County Building Department based on corroborating evaluation by the project geotechnical engineer. Slope angles should be designed to conform to the competence of the material into which they are excavated.

Timing/Implementation: Prior to Final Subdivision Map Approval

**Enforcement/Monitoring:** El Dorado County Community Development Agency-Transportation Division/Development Services Division

*Staff Verification: Consistent. Transportation Division and Development Services approval of the rough grading and improvement plans demonstrates compliance with this condition.* 

7. **MM SG-5:** Require that trenches greater than five feet in depth be shored, sloped back at a 1:1 (horizontal to vertical) slope angle or reviewed for stability by the County's geotechnical engineer in accordance with the Occupational Safety and Health Administration (OSHA) regulations (described in 29 CFR 1926.650 to 1926.653) if personnel are to enter the excavations.

**Timing/Implementation:** Prior to Final Subdivision Map Approval **Enforcement/Monitoring:** El Dorado County Community Development Agency-Transportation Division

Staff Verification: Consistent. General notes on Sheet 2 of the improvement plans direct the contractor's attention to this safety requirement. Transportation Division approval of the improvement plans demonstrates compliance with this condition.

#### Hydrology and Water Quality

8. **MM H-5:** Require the applicant to (a) obtain a general construction activity stormwater permit under NPDES regulations, (b) obtain a County General Grading Permit, (c) include a County-approved erosion and sediment control plan in the project drainage plans, and (d) prepare a Storm Water Pollution Prevention Plan as part of the NPDES permit. Clear all drainage culverts and downstream receiving channels from accumulated sediment after each project construction phase is completed.

Timing/Implementation: Prior to Issuance of Grading Permit and During Project Construction

**Enforcement/Monitoring:** El Dorado County Community Development Agency-Transportation Division

*Staff Verification: Consistent. A NOI and SWPPP were filed with the State under WDID#5S09C372979. Additionally, issuance of a rough grading permit demonstrates compliance with this condition.* 

#### **Air Quality**

9. **MM AQ-3:** In addition to the general restriction on open-hearth fireplaces included in the main text of the EIR under *Mitigation Measure AQ-2*, the following restriction should be adopted as a development standard for the *MF* and *CR* land use districts: Only natural gas fueled fireplaces are permitted.

**Timing/Implementation:** Prior to issuance of a building permit **Enforcement/Monitoring:** El Dorado County Air Quality Management District/Development Services Division

Staff Verification: Consistent. This condition will be enforced at time of building permit.

#### Noise

10. **MM N-1**: Noise attenuation such as earth berms or combination earth berm /wall shall be installed at the time of development of project residential structures within the affected Latrobe Road frontage area (i.e., within the projected 60 dBA Ldn contour) and shall be designed according to the recommendations of an acoustical engineer, subject to the approval of the County. Special noise abatement measures and specifications in the architectural design of single and multi-family residential structures shall also be implemented within the affected frontage area. Single- and multi-family housing shall incorporate noise abatement measures as necessary to achieve an interior noise level of 45 dBA Ldn or less. Multi-family housing, which is subject to the requirement of Title 24, Part 2, of the State Building Code, shall be reviewed and an Acoustical Report submitted to the County prior to issuance of a building permit.

#### Timing/Implementation: Prior to Final Map approval

**Enforcement/Monitoring:** El Dorado County Community Development Agency-Development Services Division

Staff Verification: Consistent. An 8-foot sound wall has been constructed along the rear lot lines of Lots 1-36 consistent with the Latrobe Road Noise Mitigation for West Valley View Lot V letter, January 15, 2013, and pursuant to the recommendations of the Traffic Noise Analysis by Bollard Acoustical Consultant, August 30, 2012. Additionally, Development Services Division approval of the improvement plans demonstrates compliance with this condition.

- 11. **MM N-5**: For all construction within the specific plan area, implement the following measures pertaining to construction scheduling, public notification, and equipment maintenance and use:
  - (a) *Construction Scheduling*. Limit noise generating construction activities near sensitive land uses to the hours of 7:00 AM to 7:00 PM, Monday through Saturday. Prohibit construction on Sundays.
  - (b) *Construction Equipment*. Properly muffle and maintain all construction equipment powered by internal combustion engines.
  - (c) *Idling Prohibitions*. Prohibit unnecessary idling of internal combustion engines near sensitive receptors.

- (d) *Equipment Location*. Locate all stationary noise-generating construction equipment, such as air compressors and portable power generators, as far as practical from noise sensitive land uses.
- (e) Quiet Equipment Selection. Select quiet construction equipment whenever possible.
- (f) Noise Disturbance Coordinator. Designate a project Noise Disturbance Coordinator (such as a County staff person or a superintendent already working at the construction site) responsible for responding to local complaints regarding construction noise. Include the name and the phone number of the disturbance coordinator on the construction schedule notification mailed to nearby residents. Post a related sign at the main entry points to the portion(s) of the project under construction.

**Timing/Implementation:** Prior to issuance of Grading Permit, Building Permit and During Project Construction

**Enforcement/Monitoring:** El Dorado County Community Development Agency-Development Services Division

Staff Verification: Consistent. Note 13 under the section titled "Standard General Notes – Roadwork, Grading & Drainage" and Notes 4 and 5 under the section titled "Special Contractors Notes" on Sheet 2 of the improvement plans draw the contractor's attention to this requirement. Approval of the rough grading permit is further proof of satisfaction of this condition. This condition will also be enforced at time of building permit.

#### **Cultural Resources**

- 12. **MM CR-6**: The applicant shall implement the following:
  - (a) In the event of discoveries of buried or concealed heritage resources, cease project activities in the area of the find and consult a qualified archaeologist for recommended procedures.
  - (b) If human remains are inadvertently discovered, cease work immediately and notify the county coroner, in accordance with California law.
  - (c) Hire a professional archaeologist to assist in the development of appropriate mitigation of site impacts.

Timing/Implementation: Implement during subdivision construction.

**Enforcement/Monitoring:** El Dorado County Community Development Agency-Development Services Division and Transportation Division

Staff Verification: Consistent. Notes 18 and 43 under section titled "Standard General Notes – Roadwork, Grading & Drainage" on Sheet 2 of the improvement plans draws the contractor's attention to this requirement. Additionally, County approval of the grading plans and improvement plans demonstrates compliance with this condition.

- 13. **MM CR-7**: Further consultation with the local Native American community is required in order to determine areas of potential traditional cultural importance. The applicant shall implement the following:
  - (a) Maintain the initial contacts established with the Shingle Springs Band of Miwok and the El Dorado Indian Council during the archaeological inventory phase as part of ongoing operations.

- (b) In consultation with local Native Americans, research the available project-specific ethnographic data pertaining to local Nisenan and Miwok groups within the project vicinity.
- (c) In the event of discoveries of buried or concealed heritage resources, cease project activities in the area of the find and consult a qualified archaeologist for recommended procedures.
- (d) If human remains are inadvertently discovered, cease work immediately and notify the county coroner.
- (e) Hire a professional archaeologist to assist in the development of appropriate mitigation of site impacts.

#### Timing/Implementation: During Project Construction

**Enforcement/Monitoring:** El Dorado County Community Development Agency-Development Services Division and Transportation Division

Staff Verification: Consistent. Note 43 under the section titled "Standard General Notes – Roadwork, Grading, and Drainage" on Sheet 2 of the improvement plans demonstrates compliance with this condition. Additionally, County approval of the rough grading plans and improvement plans demonstrates compliance with this condition.

#### Energy

14. **MM E-1**: Require the project to comply with Title 24 Energy Efficiency Standards.

**Timing/Implementation:** Building Permit Issuance and Final **Enforcement/Monitoring:** El Dorado County Community Development Agency-Development Services Division

Staff Verification: Consistent. This condition will be satisfied at time of building permit.

- 15. **MM E-2**: Reduce automobile trips by facilitating and encouraging use of local public transit opportunities and other alternative modes of transportation. Implement the following measures:
  - Develop a bikeway and pedestrian trail system along major roadways to connect residences to the Village Center and existing commercial centers and park-and-ride lot north of the site.
  - Require the installation of secure bicycle parking facilities at project schools, commercial areas and parks.
  - Wire each housing unit to allow use of emerging electronic communication technology. Implement feasible travel demand management (TDM) measures for project of this type. This would include a ride matching program (i.e., an information service for residents interested in carpooling) and a public education program to inform residents of ridesharing and transit opportunities.

**Timing/Implementation:** Verify applicable requirements prior to Final Map approval **Enforcement/Monitoring:** El Dorado County Community Development Agency-Development Services Division

Staff Verification: Consistent. Blackstone (West Valley Village) has a variety of pedestrian and bicycle trails existing and planned throughout the community to promote and facilitate alternative modes of transportation. The trails include existing pedestrian and bicycle facilities along the public collector roads, a Class 1 bicycle and pedestrian trail along Latrobe Road, and planned multi-use trails in the open space areas.

#### **Development Services Division (Planning)**

16. **Map Time Limits:** The map shall remain in effect for three years from the date of approval. If the map has not been recorded within this timeframe, an extension may be requested prior to expiration of the map. The required application fees shall be paid to process the time extension.

Staff Verification: Consistent. The tentative map was approved on May 8, 2014 and is in effect until May 8, 2017. The applicant stated in a letter dated April 1, 2016, that they acknowledge this condition.

17. **Processing Fees:** Prior to filing of the Final Map, Development Services shall verify that all Development Services Department fees have been paid.

Staff Verification: Consistent. All Development Services Division fees are paid to date.

18. **Hold Harmless Agreement:** In the event of any legal action instituted by a third party challenging the validity of any provision of this approval, the developer and landowner agree to be responsible for the costs of defending such suit and shall hold County harmless from any legal fees or costs County may incur as a result of such action.

The applicant shall defend, indemnify, and hold harmless El Dorado County and its agents, officers, and employees from any claim, action, or proceeding against El Dorado County or its agents, officers, or employees to attack, set aside, void, or annul an approval by El Dorado County. County shall notify the applicant of any claim, action, or proceeding and County will cooperate fully in the defense.

*Staff Verification: Consistent. The applicant stated in a letter dated April 1, 2016, that they acknowledge this condition.* 

19. **Notice of Exemption:** The applicant shall submit to Planning Services a \$50.00 recording fee prior to filing of the Notice of Exemption by the County. No final map shall be recorded or grading permits issued until said fee is paid.

Staff Verification: Consistent. The requirement for the Notice of Exemption is not applicable. For this project El Dorado County prepared an addendum to a previously certified EIR in accordance with Subsection (a) of CEQA Guidelines Section 15164 and determined that none of the conditions described in Section 15162 or 15163 calling for preparation of a subsequent or supplemental EIR occurred.

20. **Water Meter Award Letter:** A water meter award letter from El Dorado Irrigation District or similar assurance from the water purveyor, guaranteeing water service upon demand to each of the lots created, shall be submitted to Development Services at the time of Final Map filing.

*Staff Verification: Consistent. An EID Meter Award Letter dated June 15, 2016 has been secured for the necessary public water and sewer service.* 

21. Liens for Assessment or Bonds: Prior to filing the Final Map, if the subject property is subject to liens for assessment or bonds, pursuant to the provisions of Government Code Section 66493, the owner or subdivider shall either: (a) Pay the assessment or bond in full, or (b) File security with the Clerk of the Board of Supervisors, or (c) File with the Clerk of the Board of Supervisors the necessary certificate indicating provisions have been made for segregation of bond assessment responsibility pursuant to Government Code Section 66493 (d).

Staff Verification: Consistent. Signature on the Mylar Map by the Tax Collector demonstrates compliance with this condition.

22. **Blasting Activities:** If blasting activities are to occur in conjunction with subdivision improvements, the subdivider shall ensure that such blasting activities are conducted in compliance with state and local regulations.

Staff Verification: Consistent. Note 32 under section titled "Standard General Notes – Roadwork, Grading & Drainage" on Sheet 2 of the improvement plans demonstrates compliance with this condition.

23. **Burning Activities:** If burning activities are to occur during the construction of the subdivision improvements, the subdivider shall obtain the necessary burning permits from the California Department of Forestry and air pollution permits from the County prior to said burning activities.

Staff Verification: Consistent. Note 33 under section titled "Standard General Notes – Roadwork, Grading & Drainage" on Sheet 2 of the improvement plans demonstrates compliance with this condition.

24. **Removal of Notice of Restriction:** A Notice of Restriction was placed on the Lots V, W, and X with the recording of the Phase O large lot map for West Valley Village, which states the following:

On Lot V, development shall be limited to non-residential only, with a square footage limitation of 60,000 square feet. Similarly, on Lots W and X, development shall be limited to non-residential only, with a square footage limitation 60,000 square feet for Lot W and 60,000 square feet for Lot X, or a combination of 120,000 square feet between the two Lots. Any development beyond those limitations which is consistent with the Valley View Specific Plan, which includes residential, multi-family, commercial, office and mixed use, shall require an additional or supplemental traffic study meeting the

requirements of the Valley View Specific Plan's EIR Mitigation Measure T-16 as adopted by the Board of Supervisors.

The Notice of Restriction shall be removed for Lot V with the approval of this Tentative Map.

*Staff Verification: Consistent. A Notice of Release of Restriction for Lot 1 (Lot V) was recorded on January 27, 2015, demonstrating compliance with this condition.* 

#### **Transportation Division**

25. The applicant shall fund the Silva Valley Parkway interchange in the manner set forth below.

The applicant shall, immediately upon recording of the first small lot final map, begin the design, engineering and processing necessary with County Department of Transportation and Caltrans to achieve all necessary approvals for bidding the contract for construction of the improvements described below, as conceptually depicted in the Supplemental Traffic Analysis for the West Valley TM99-1359 of the Valley View Specific Plan, December, 2003, or as subsequently modified through the project approval process with the County, Caltrans, or other regulatory agencies, except to the extent the work and improvements are completed by third parties. As a method of measuring progress, the following scheduling milestones are provided herein and are considered non-binding target milestones and, further, the applicant shall submit the engineering design contract and other consulting contracts for the Silva Valley Parkway interchange, which shall contain schedules for completion, to the County for review and approval prior to the applicant executing said contracts: preliminary design, preliminary right-of-way mapping and a circulation ready draft environmental document shall be completed by the applicant upon the issuance of the 200<sup>th</sup> building permit within the tentative map, final approved design, final approved right-of-way mapping and a final environmental document shall be completed before the issuance of the 400<sup>th</sup> building permit, right-ofway certification and necessary regulatory permits shall be obtained by the applicant by the issuance of the 700<sup>th</sup> building permit. A complete package shall include all necessary Caltrans' permits and all other necessary regulatory permits for constructing the improvement. Once the complete package for the improvement is provided to the County by the applicant, this condition with respect to such improvement shall be deemed satisfied and the County shall thereafter take full responsibility for causing the construction of the improvement.

Improvements including the extension of a minimum of two lanes beginning at Silva Valley Parkway from the existing four lane<sup>1</sup> improvements located adjacent to the School site to a connection with the existing White Rock Road, together with the construction of the bridge abutments for the new Parkway overpass<sup>2</sup>. The applicant shall provide the funding for the construction of the north and south bridge abutments. The roadway improvements are the obligation of a third party and should be constructed, or under construction, prior to the funding obligation contained herein. However, if such roadway improvements are not substantially completed, as determined by the Department of Transportation, the applicant shall secure the funding for the roadway improvements,

subject to reimbursement<sup>3</sup>. In addition, the project includes the construction of auxiliary lanes eastbound<sup>4</sup> from the El Dorado Hills Boulevard interchange on-ramp to the planned Silva Valley Parkway Interchange off ramp, west bound from the Silva Valley interchange west bound on ramp to the El Dorado Hills interchange westbound off ramp, and east bound from the Silva Valley Parkway Interchange on ramp to the Bass Lake truck climbing lanes. No improvement to the existing bridge crossing at White Rock Road shall be required for this improvement.

Improvements including all four on and off ramps from US Highway 50 both in the eastbound and westbound directions, including traffic signals as warranted at the interchange.

The County shall appropriate the entire balance of the Silva Valley Parkway Interchange set-aside account fund, for payment of the cost of the improvements at such time as a contract is awarded for the construction of such improvements less any prior reimbursements to County, Serrano Associates, LLC, or other third parties for Silva Valley Interchange related facilities constructed by these parties prior to the award of the construction contract under this condition of approval. The applicant shall fund the difference in cost for the construction of the improvement and the amount that has been collected in the set-aside account at such time as the County is prepared to put the project contract out to bid. The applicant's contribution of funding improvements once made shall be creditable/ reimbursable against the Silva Valley Parkway Interchange set-aside amount in the following manner: (1) the applicant shall be entitled to a credit/reimbursement of the 30 percent of the prevailing RIF Fee which would otherwise be paid by the applicant into the Silva Valley Parkway Interchange set-aside fund; (2) reimbursement from revenues into the Silva Valley Parkway Interchange set-aside fund from other sources until such time as the applicant has been fully reimbursed for the construction costs, subject to additional set-aside that might be necessary to construct the final phased improvement; and (3) any other applicable fee. The preceding points shall be incorporated into a credit/reimbursement agreement between the applicant and the County, consistent with Board of Supervisors' adopted reimbursement policies. The agreement shall be entered into prior to the recording of the first final map.

*Staff Verification: Consistent. The Silva Valley Interchange project has been completed and is open for operation which demonstrates compliance with the condition.* 

26. It is anticipated as part of the current General Plan update process that a comprehensive update of the County's various impact fee programs will be completed. This update may substantially alter the existing impact fee programs. The developer shall be responsible to pay fees associated with all impact fee programs in effect at the time building permits are issued.

*Staff Verification: Consistent. Fees will be paid at time of building permit. The applicant stated in a letter dated April 1, 2016, that they acknowledge this requirement.* 

27. Prior to the filing of a final map, the applicant shall construct and/or bond to ensure the construction of all drainage facilities as described in the Preliminary Engineering Report for West Valley View Specific Plan Master Drainage Study, dated September 28, 1999.

14-0599 2C 23 of 35

*Staff Verification: Consistent. Approval of the Subdivision Improvement Agreement demonstrates compliance with this condition.* 

28. The final map shall show all drainage easements consistent with the County of El Dorado Drainage Manual, the project final drainage plan, and the project improvement plans.

*Staff Verification: Consistent. Approval of the improvement plans and final map demonstrates compliance with this condition.* 

#### **Transportation Division – Project Specific Conditions**

29. **Road Design Standards:** The applicant shall construct all roads in conformance with the Design and Improvements Standard Manual (DISM), the road standards for the Valley View Specific Plan, as modified by the approved design waivers, and as shown in Table 1.

	Table 1					
ROAD	RIGHT-OF- WAY WIDTH	ROAD WIDTH	DRIVE AISLE WIDTH	EXCEPTIONS/ NOTES		
A	38 feet	29 feet	(2) 12-foot aisle	Includes curb and gutter pans; sewer, water and recycle water utilities within the ROW, and a 4 foot sidewalk on both sides of the ROW. Street parking would be limited to one side of the street. ROW width based on modified DISM Standard Plan 101B		
В	25 feet	25 feet	(2) 11-foot aisle	Includes curb and gutter pans. There would be no street parking. ROW width based on modified DISM Standard Plan 101B		

*Staff Verification: Consistent. Transportation Division approval of the improvement plans demonstrates compliance with this condition.* 

30. **Primary Gate:** Pursuant to Article 2, Section 1273.11 of the SRA Fire Safe Regulations, all gates providing access from a road shall be located at least 30 feet from the roadway and shall open to allow a vehicle to stop without obstructing traffic on that road. Additionally, gate entrances shall be at least two feet wider than the width of the traffic lane(s) serving that gate. All gates shall be designed and constructed with turnarounds acceptable to the Department of Transportation and the Fire Department.

Staff Verification: Consistent. Transportation Division and Fire Department approval of the improvement plans and landscape plans demonstrates compliance with this condition.

31. Secondary Egress Gate: The secondary egress gate shall be at least two feet wider than the width of the traffic lane(s) serving that gate. The gate shall be designed to allow 14-0599 2C 24 of 35 egress in the event of an emergency or at the desire of the fire department. The improvements shall be completed to the satisfaction of the Department of Transportation or the applicant shall obtain an approved improvement agreement with security, prior to the filing of the final map.

*Staff Verification: Consistent. Transportation Division and Fire Department approval of the improvement and landscape plans warrants compliance with this condition.* 

32. **Encroachment for Primary Access Gate:** The applicant shall construct the encroachment from the primary access gate onto Royal Oaks Drive to the provisions of DISM Std. 110 or an approved equivalent by the Department of Transportation.

*Staff Verification: Consistent. Transportation Division approval of the improvement plans demonstrates compliance with this condition.* 

33. **Encroachment for Secondary Access Gate:** The applicant shall construct the encroachment from the secondary egress gate onto Latrobe Road to the provisions of DISM Std. 110 or an approved equivalent by the Department of Transportation.

*Staff Verification: Consistent. Transportation Division approval of the improvement plans demonstrates compliance with this condition.* 

34. **Bike Trail:** The applicant shall construct a class 1 bicycle and pedestrian trail along the fronting portion of Latrobe Road adjacent to the project site. This shall be in conformance with Condition of Approval #61 of West Valley Village Tentative Map TM99-1359.

Staff Verification: Consistent. A Bike Path Improvement Agreement for West Valley Village (Blackstone) Class 1 Bike/Pedestrian Trail Phase 1 and 2, and bonding between the Master Developer and the County, is in place for the Bike Trail. The SIA for Lot V includes Phase 2 of the Bike Trail. The agreement and Transportation Division approval of the SIA demonstrates compliance with this condition.

35. **Vehicular Access Restriction:** The applicant shall record on the final map, a vehicular access restriction on the rear property line of the lots adjacent to Latrobe Road.

*Staff Verification: Consistent. The final map indicates the referenced vehicular access restriction. Additionally, Transportation Division approval of the final map demonstrates compliance with this condition.* 

36. **Drainage Study / SWMP Compliance:** The applicant shall provide a drainage report at time of improvement plans or grading permit application, consistent with the Drainage Manual and the Storm Water Management Plan, which addresses storm water runoff increase, impacts to downstream facilities and properties, and identification of appropriate storm water quality management practices to the satisfaction of the Department of Transportation.

The Drainage Study must demonstrate the subject property has adequate existing and proposed storm drainage facilities. At a minimum, the drainage study, plans, and calculations shall include the following:

- The site can be adequately drained;
- The development of the site will not cause problems to nearby properties, particularly downstream sites;
- The on-site drainage will be controlled in such a manner as to not increase the downstream peak flow more than the pre-development 10-year storm event or cause a hazard or public nuisance. Detention shall be required if said condition is not met or the applicant shall demonstrate that there are no downstream impacts.
- The ultimate drainage outfall of the project.

Pursuant to Section 1.8.3 of the Drainage Manual, the report shall be prepared by a Civil Engineer who is registered in the State of California.

*Staff Verification: Consistent. Transportation Division approval of the improvement plans and issuance of a grading permit demonstrates compliance with this condition.* 

37. **Off-site Easements:** Applicant shall provide all necessary recorded easements for any drainage, slope and road improvements crossing the property line prior to approval of the improvement plans.

*Staff Verification: Consistent. Transportation Division approval of the improvement plans demonstrates compliance with this condition.* 

#### **Transportation Division - Standard Conditions**

38. **Easements:** All applicable existing and proposed easements shall be shown on the project plans.

*Staff Verification: Consistent. Transportation Division approval of the improvement plans demonstrates compliance with this condition.* 

39. **Signage:** The applicant shall install all necessary signage such as stop signs, street name signs, and/or "not a county maintained road" sign as required by the Department of Transportation review of the Improvement Plans and prior to the filing of the final map. The signing and striping shall be designed and constructed per the latest version of the California Manual Uniform Traffic Control Devices (MUTCD).

*Staff Verification: Consistent. Transportation Division approval of the improvement plans demonstrates compliance with this condition.* 

40. **Sidewalks:** Sidewalks may be located outside the right-of-way and meander as a means to provide interest and variety in alignment. The alignment and design of the sidewalks shall be reviewed and approved by the Department of Transportation prior to issuance of building permits. Pedestrian easements shall be provided where necessary. Final lane configurations, including the need for additional rights-of-way, shall be subject to review and approval of the Department of Transportation prior to improvement plan approval.

*Staff Verification: Consistent. Transportation Division approval of the improvement plans demonstrates compliance with this condition.* 

41. **Curb Returns:** All curb returns, at pedestrian crossing, will need to include a pedestrian ramp with truncated domes per Caltrans Standard A88A and 4 feet of sidewalk/landing at the back of the ramp.

*Staff Verification: Consistent. Transportation Division approval of the improvement plans demonstrates compliance with this condition.* 

42. **Maintenance Entity:** The proposed project must form an entity for the maintenance of any shared or common: private roads, parking facilities, landscaping, signs and drainage facilities. If there is an existing entity, the property owner shall modify the document if the current document does not sufficiently address maintenance of the roads, parking facilities, landscaping, signs, and drainage facilities of the current project. DOT shall review the document forming the entity to ensure the provisions are adequate prior to filing of the final map.

Staff Verification: Consistent. A Master HOA, the Blackstone Master Association, endorsed and filed with the Secretary of the State on August 31, 2006, is currently in place and this project is within the boundary of this HOA. Transportation Division approval of the improvement plans demonstrates compliance with this condition.

43. Water Quality Stamp: All new or reconstructed drainage inlets shall have a storm water quality message stamped into the concrete, conforming to the Storm Water Quality Design Manual for the Sacramento and South Placer Regions, Chapter 4, Fact Sheet SD-1. All stamps shall be approved by the County of El Dorado inspector prior to being used.

*Staff Verification: Consistent. Note 41 under section titled "Standard General Notes – Roadwork, Grading & Drainage" on Sheet 2 of the improvement plans draws the contractor's attention to this requirement.* 

44. **DISM Consistency:** The developer shall obtain approval of project improvement plans and cost estimates consistent with the Subdivision Design and Improvement Standards Manual (as may be modified by these Conditions of Approval or by approved Design Waivers) from the County Department of Transportation, and pay all applicable fees prior to filing of the final map.

*Staff Verification: Consistent. Transportation Division approval of the improvement plans demonstrates compliance with this condition.* 

45. **Subdivision Improvement Agreement & Security:** The developer shall enter into a Subdivision Improvement Agreement (SIA) with the Department of Transportation for all onsite roadway, drainage infrastructure, grading, etc. The developer shall complete the improvements to the satisfaction of DOT or provide security to guarantee performance of

the SIA as set forth within the County of El Dorado Subdivision Division Ordinance, prior to filing of the final map.

*Staff Verification: Consistent. Execution of the Subdivision Improvement Agreement (SIA) and related bonds demonstrates compliance with this condition.* 

46. **Import/Export Grading Permit:** Any import, or export to be deposited or borrowed within the County of El Dorado, shall require an additional grading permit for that offsite grading.

Staff Verification: Consistent. The applicant stated in a letter dated April 1, 2016, that they acknowledge this condition. Transportation Division approval of the improvement and grading plans demonstrates compliance with this condition.

47. **Grading Permit / Plan:** A grading permit is required for the project. The applicant shall submit a site improvement/grading plan prepared by a professional civil engineer to the DOT for review and approval. The plan shall be in conformance with the County of El Dorado "Design and Improvement Standards Manual", the "Grading, Erosion and Sediment Control Ordinance", the "Drainage Manual", the "Off-Street Parking and Loading Ordinance", and the State of California Handicapped Accessibility Standards. All applicable plan check fees shall be paid at the time of submittal of improvement plans. All applicable inspection fees shall be paid prior to issuance of a permit. The improvements and grading shall be completed to the satisfaction of the DOT or the applicant shall obtain an approved improvement agreement with security, prior to the filing of the final map.

Staff Verification: Consistent. Transportation Division approved the grading plans and a Subdivision Grading Agreement (SGA) has been executed demonstrating compliance with this condition.

48. **Grading Plan Review:** Grading and improvement plans shall be prepared and submitted to the El Dorado County Resource Conservation District (RCD) and the Department of Transportation. The RCD shall review and make appropriate recommendations to the County. Upon receipt of the review report by the RCD, the Department of Transportation shall consider imposition of appropriate conditions for reducing or mitigating erosion and sedimentation from the project. Grading plans shall incorporate appropriate erosion control measures as provided in the El Dorado County Grading Ordinance and El Dorado County Storm Water Management Plan. Appropriate runoff controls such as berms, storm gates, detention basins, overflow collection areas, filtration systems, and sediment traps shall be implemented to control siltation, and the potential discharge of pollutants into drainages.

*Staff Verification: Consistent. Transportation Division approval of the improvement and grading plans along with the filing of an NOI and SWPPP with the State (WDID#5S09C372979) demonstrates compliance with this condition.* 

49. **RCD Coordination:** The timing of construction and method of re-vegetation shall be coordinated with the El Dorado County Resource Conservation District (RCD). If 14-0599 2C 28 of 35

grading activities are not completed by September, the developer shall implement a temporary grading and erosion control plan. Such temporary plans shall be submitted to the RCD for review and recommendation to the Department of Transportation. The Department of Transportation shall approve or conditionally approve such plans and cause the developer to implement said plan on or before October 15.

*Staff Verification: Consistent. Transportation Division approval of the improvement and grading plans along with the filing of a NOI and SWPPP with the State (WDID#5S09C372979) demonstrates compliance with this condition.* 

50. **Soils Report:** At the time of the submittal of the grading or improvement plans, the applicant shall submit a soils and geologic hazards report (meeting the requirements for such reports provided in the El Dorado County Grading Ordinance) to, and receive approval from the County of El Dorado Department of Transportation. Grading design plans shall incorporate the findings of detailed geologic and geotechnical investigations and address, at a minimum, grading practices, compaction, slope stability of existing and proposed cuts and fills, erosion potential, ground water, pavement section based on TI and R values, and recommended design criteria for any retaining walls.

Staff Verification: Consistent. A Geotechnical Engineering Study - Update was prepared by Youngdahl Consulting Group, Inc., (May 16, 2014, Project No E89283.097) and submitted to the Transportation Division with the grading plans. Transportation Division approval of the grading plans demonstrates compliance with this condition.

51. **Drainage** (**Cross-Lot**): Cross lot drainage shall be avoided. When concentrated cross lot drainage does occur or when the natural sheet flow drainage is increased by the project, it shall be contained within dedicated drainage easements and included in the County Service Area Zone of Benefit (ZOB), Home Owners Association, or other entity acceptable to the County. Any variations shall be approved by the County Engineer. This drainage shall be conveyed via closed conduit or v-ditch, to either a natural drainage course of adequate size or an appropriately sized storm drain system within the public roadway.

*Staff Verification: Consistent. Transportation Division approval of the improvement plans demonstrates compliance with this condition.* 

52. **Drainage Easements:** Pursuant to Section 4.D of the DISM, the site plans shall show drainage easements for all on-site drainage courses and facilities and shall be included on all improvement plans and / or on the final map.

*Staff Verification: Consistent. Transportation Division and Planning Division approval of the improvement plans and final map demonstrates compliance with this condition.* 

53. **NPDES Permit:** At the time that an application is submitted for improvement plans or a grading permit, and if the proposed project disturbs more than one acre of land area (43,560 square feet), the applicant shall file a "Notice of Intent" (NOI) to comply with the Statewide General NPDES Permit for storm water discharges associated with construction activity with the State Water Resources Control Board (SWRCB). This

14-0599 2C 29 of 35

condition is mandated by the Federal Clean Water Act and the California Water Code. A filing form, a filing fee, a location map, and a Storm Water Pollution Prevention Plan (SWPPP) are required for this filing. A copy of the Application shall be submitted to the County, prior to building permit issuance, and by state law must be done prior to commencing construction.

Staff Verification: Consistent. Transportation Division approval of the improvement and grading plans along with the filing of an NOI and SWPPP with the State (WDID#5S09C372979) demonstrates compliance with this condition.

54. **Storm Water Drainage BMPs:** Storm drainage from on-and off-site impervious surfaces (including roads) shall be collected and routed through specially designed water quality treatment facilities (BMPs) for removal of pollutants of concern (e.g. sediment, oil/grease, etc.), as approved by DOT. This project is located within the area covered by the County of El Dorado's municipal storm water quality permit, pursuant to the National Pollutant Discharge Eliminated System (NPDES) Phase II program. Project related storm water discharges are subject to all applicable requirements of said permit. BMPs shall be designed to mitigate (minimize, infiltrate, filter, or treat) storm water runoff in accordance with "Attachment 4' of the County of El Dorado's NPDES Municipal Storm water Permit (State Water Resources Control Board NPDES General Permit No. CAS000004).

With the Improvement Plans, the applicant shall verify that the proposed BMPs are appropriate to treat the pollutants of concern from this project. A maintenance entity of these facilities shall be provided by the project applicant. DOT shall review the document forming the entity to ensure the provisions are adequate prior to filing of the final map.

*Staff Verification: Consistent. Transportation Division approval of the improvement and grading plans along with the filing of an NOI and SWPPP with the State (WDID#5S09C372979) demonstrates compliance with this condition.* 

55. **Off-site Improvements (Acquisition):** As specified in the Conditions of Approval, the applicant is required to perform off-site improvements. If it is determined that the applicant does not have or cannot secure sufficient title or interest of such lands where said off-site improvements are required, the County may, at the applicant's expense and within 120 days of filing the Final Map, acquire by negotiation or commence proceedings to acquire an interest in the land which will permit the improvements to be made, including proceedings for immediate possession of the property. In such cases, prior to filing of any final map, the applicant shall submit the following to the Department of Transportation Right of Way Unit, and enter into an agreement pursuant to Government Code Section 66462.5 and provide acceptable security to complete the required improvements, including costs of acquiring real property interest to complete the required improvements, construction surveying, construction management and a 20% contingency:

A legal description and plat, of the land necessary to be acquired to complete the offsite improvements, prepared by a civil engineer or land surveyor. Approved improvement

plans and specifications of the required off-site improvements, prepared by a civil engineer. An appraisal prepared by a certified appraiser of the cost of land necessary to complete the off-site improvements.

In addition to the agreement the applicant shall provide a cash deposit, letter of credit, or other acceptable surety in an amount sufficient to pay such costs including legal costs subject to the approval of County Counsel.

*Staff Verification: Consistent. The applicant stated in a letter dated April 1, 2016, that they acknowledge this condition.* 

56. **Electronic Documentation:** Upon completion of the improvements required, and prior to acceptance of the improvements by the County, the developer will provide a CD to DOT with the drainage report, structural wall calculations, and geotechnical reports in PDF format and the record drawings in TIF format.

*Staff Verification: Consistent. The applicant stated in a letter dated April 1, 2016, that they acknowledge this condition.* 

57. **TIM Fees:** The applicant shall pay the traffic impact mitigation fees at issuance of building permit.

*Staff Verification: Consistent. This condition will be enforced at time of building permit.* 

#### **El Dorado Hills Fire Department**

58. **Secondary Egress:** Secondary means of egress shall be provided prior to any construction or a phasing plan may be approved by the Fire Department, prior to issuance of a building permit.

Staff Verification: Consistent. Transportation Division and Fire Department approval of the improvement plans demonstrates compliance with this condition. This condition will also be enforced at time of building permit.

59. **Fire Flow:** The potable water system with the purpose of fire protection for this residential development shall provide a minimum fire flow of 1,000 gallons per minute with a minimum residual pressure of 20 psi for a two-hour duration. This requirement is based on a single family dwelling 6,200 square feet or less in size. All homes shall be fire sprinklered in accordance with NFPA 13D and Fire Department requirements. This fire flow rate shall be in excess of the maximum daily consumption rate for this development. A set of engineering calculations reflecting the fire flow capabilities of this system shall be supplied to the Fire Department for review and approval.

*Staff Verification: Consistent. Note 6 under the section titled "Fire Department Notes" on Sheet 2 of the improvement plans demonstrates compliance with this condition.* 

60. **Fire Hydrant Locations:** This development shall install Mueller Dry Barrel fire hydrants. This conforms to El Dorado Irrigation District specifications for the purpose of 14-0599 2C 31 of 35

providing water for fire protection. The spacing between hydrants in this development shall not exceed 500 feet. The exact location of each hydrant shall be determined by the Fire Department.

*Staff Verification: Consistent. Note 10 under section titled "Fire Department Notes" on Sheet 2 of the improvement plans demonstrates compliance with this condition.* 

61. **Fire Hydrant Visibility:** In order to enhance nighttime visibility, each hydrant shall be painted with safety white enamel and marked in the roadway with a blue reflective marker as specified by the Fire Department and State Fire Safe Regulations.

*Staff Verification: Consistent. Note 11 under section titled "Fire Department Notes" on Sheet 2 of the improvement plans demonstrates compliance with this condition.* 

62. **Parking Restrictions:** All parking restrictions as stated in the El Dorado Hills County Water District Ordinance 35 shall be in effect. Parking is limited to one side of Road A and the roadway shall be signed every 25 feet "no parking fire lane" on one side of Road A, and both sides of Court B. All street curbs shall be marked red where parking is prohibited, or as approved by the fire marshal.

*Staff Verification: Consistent. Fire Department approval of the improvement plans, specifically Sheet 23 – Fire Lane Exhibit, demonstrates compliance with this condition.* 

63. **Traffic Calming Devices Prohibited:** Installation of any type of traffic calming device that utilizes a raised bump/dip section of roadway shall be prohibited.

*Staff Verification: Consistent. The applicant stated in a letter dated April 1, 2016, that they acknowledge this condition.* 

64. **Combustible Construction:** In order to provide this development with adequate fire and emergency medical response during construction, all access roadways and fire hydrant systems shall be installed and in service prior to combustibles being brought onto the site as specified by the Fire Department, Standard B-003.

Staff Verification: Consistent. A building permit will not be permitted until this condition is satisfied. This condition will be enforced at the time of building permit. The applicant stated in a letter dated April 1, 2016, that they acknowledge this condition.

65. **Gate Standards:** Any gate shall meet the El Dorado Hills Fire Department Gate Standard B-002.

*Staff Verification: Consistent. Fire Department approval of the gate, landscaping, and improvement plans demonstrates compliance with this condition.* 

66. **Wildland Fire Safe Plan:** This development shall be conditioned to develop, implement, and maintain a Wildland Fire Safe Plan that is approved according to the State Fire Safe Regulations. This shall address the homes that back up to the open wildland areas that surround this project.

Staff Verification: Consistent. The approval of the Valley View Specific Plan Wildland Fire Safe Plan dated August 1998, and Amendment C for West Valley Village Lot 1 dated January 8, 2014, demonstrates compliance with this condition.

67. **Non-Combustible Fencing:** Lots that back up to wildland open space shall be required to use non-combustible type fencing.

Staff Verification: The applicant stated in a letter dated April 1, 2016, that they acknowledge this condition.

#### **El Dorado County Surveyor**

68. **Survey Monuments:** All survey monuments must be set prior to the filing the Final Map or the developer shall have surety of work to be done by bond or cash deposit. Verification of set survey monuments, or amount of bond or deposit to be coordinated with the County Surveyors Office prior to the filing of the Final Map.

*Staff Verification: Consistent. A monumentation bond demonstrates compliance with this condition.* 

69. **Road Naming**: The roads serving the development shall be named by submitting a completed Road Name Petition, with the County Surveyors Office, prior to filing the Final Map with the Board of Supervisors. Proof of any signage required by the Surveyor's Office must also be provided prior to filing the Final Map.

*Staff Verification: Consistent. A Road Name Petition was approved on December 14, 2015, which demonstrates compliance with this condition.* 

#### County of El Dorado Air Quality Management District

70. **Fugitive Dust and Air Quality:** All applicable AQMD standard measures and provisions shall be coordinated with the district and verified on all grading/construction permit plans. The provisions shall include applicable mitigation measures identified in the VVSP EIR.

Staff Verification: Note 16 and 17 under Section entitled "Standard General Notes – Roadway, Grading, and Drainage" on Sheet 2 of the improvement plans demonstrates compliance with this condition.

#### COUNTY OF EL DORADO STATE OF CALIFORNIA

COUNTY SURVEYOR



360 Fair Lane, Placerville, CA 95667 **Phone (530) 621-5440** Fax (530) 626-8731 **e-mail:** surveyor@edcgov.us

DATE: June 20, 2016

TO: Rob Peters, Planner El Dorado County Community Development Agency Development Services, Planning Division

**FROM**: Rich Briner, Surveyor County Surveyor's Office

SUBJECT: TM 12 - 1507, West Valley Village Lot 1 Final Map

This memo is to inform you that the West Valley Village Lot 1 Final Map is in our office and that all the signatures required by the Subdivision Map Act are on the map. We believe the map is ready for approval by the Board of Supervisors.

If you have any questions, please call the Surveyors office at extension 5440.

### Exhibit H



This serves as an award for:

Date: June 15, 2016

SUBDIVISION	PARCEL SPLIT	OTHER
APPLICANT/S NAME AND ADDRE	ESS PRO	JECT NAME, LOCATION & APN
Lennar Homes of CA Inc., CA Corp	Wes	t Valley Village Lot V (1)
1420 Rocky Ridge Dr. Ste. 320	Blac	kstone, El Dorado Hills, CA
Roseville, CA 95661	APN	::118-140-61

This METER AWARD LETTER is issued to the - OWNER / AGENT (Circle one) Note: If the agent is making the application, a duly notarized authorization must be attached.

- SUBDIVISION Applicant has met the following requirements:
- 1. District has approved the final Facility Plan Report.
- 2. Applicant submits verification of a valid Tentative Parcel Map from the County/City.
- 3. Applicant has satisfied all applicable engineering, environmental, right-of-way, and bonding requirements.
- 4. Applicant has paid all applicable water and wastewater fees, connection charges, and Bond Segregation Fees if applicable.
- 5. Applicant has satisfied all other District requirements.

PARCEL SPLIT - Applicant has met the following requirements for a Parcel Split:

- 1. Applicant submits Facility Improvement Letter.
- 2. Applicant completes Water Service Application form.
- 3. Applicant submits verification of a valid Tentative Parcel Map from the County/City.
- 4. Applicable water/wastewater connection fees paid.
- 5. Applicant pays Bond Segregation Fees; if applicable.
- 6. Bond Requirements (e.g. Performance/Guarantee) have been met if applicable.

2227DEV

2481SP

#### The District hereby grants this award for:

WATER: 35 EDUs (Equivalent Dwelling Unit).

RECYCLED WATER 35 EDUs (Equivalent Dwelling Unit).

WASTEWATER: 70 EDUs (Equivalent Dwelling Unit).

Project No. / Work Order No: Service Purchase Project No.:

**Please Note:** Building Permits will not be signed off until released by EID Inspection. Water meters will not be installed until the final map has been approved, new parcel numbers and addresses have been assigned and a release has been obtained from EID Inspection. It is the property owner's responsibility to notify the District upon final map.

WO #708573

Applicant has read the above information and aeknowledges receipt of a copy of this Meter Award Letter.

Owner/Applicant Signature

Development S

Original Copy - Project File

1 Copy - Applicant

1 Copy - County/City

Exhibit I