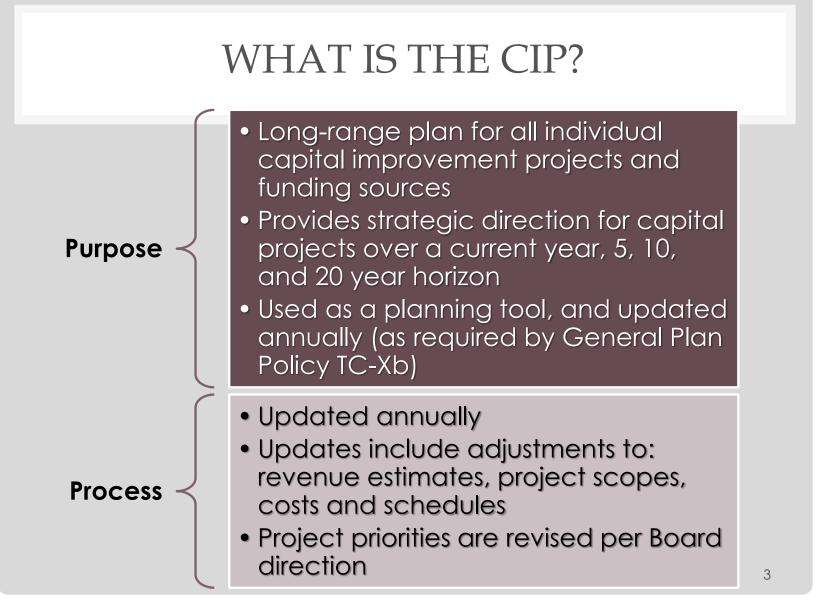


#### AGENDA

- What is a Capital Improvement Program (CIP)?
- What is a Traffic Impact Mitigation (TIM) Fee Program?
- CIP and TIM Fee Program Relationship
- Why is the Major Update required?
- Background on the Major Update
- Public Outreach Process
- Environmental Impact Report (EIR) Status
- Next Steps



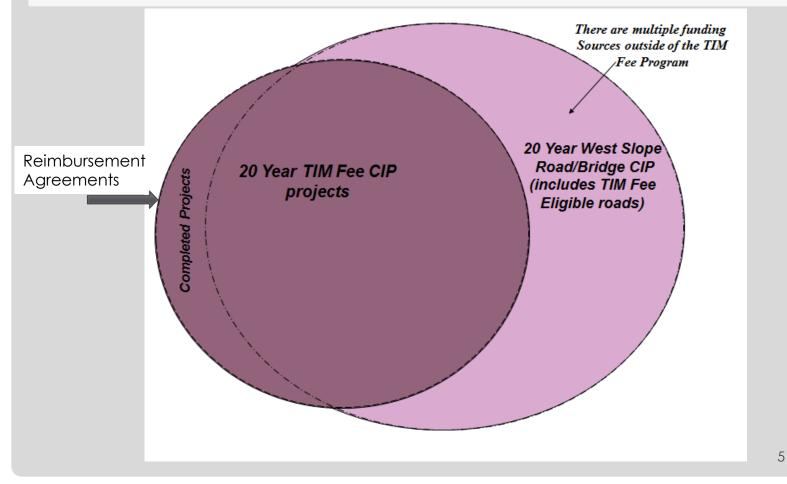
#### WHAT IS THE TIM FEE PROGRAM?

A Fee program is used to fund needed improvements including roadway widening, new roadways, roadway intersection improvements, and transit to accommodate future growth during a defined time period (currently based on 20 years of growth).

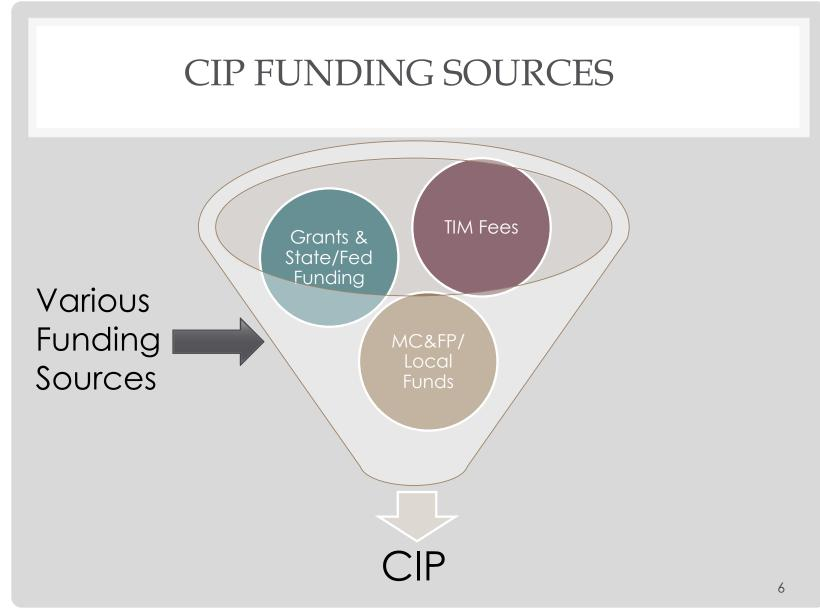
A Fee program is legally required to meet guidelines as established by Assembly Bill 1600 (California Government Code Sections 66000 through 66009).

Projects completed in prior TIM Fee programs total approximately \$320.1 Million.

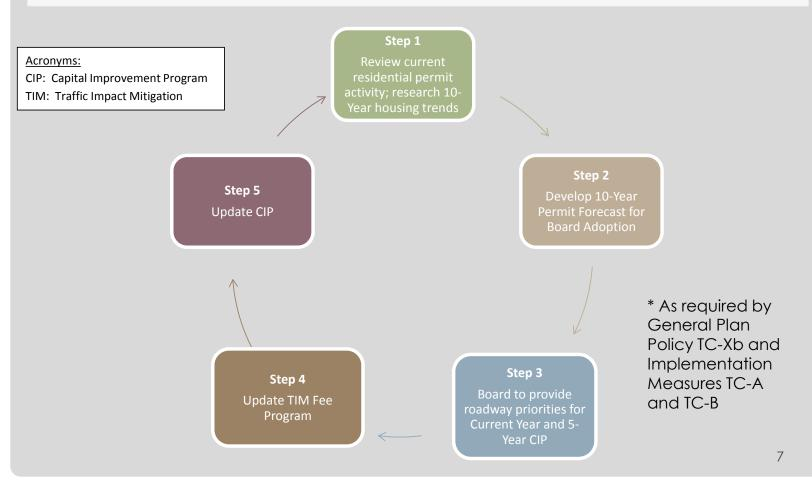
#### CIP AND TIM FEE PROGRAM RELATIONSHIP



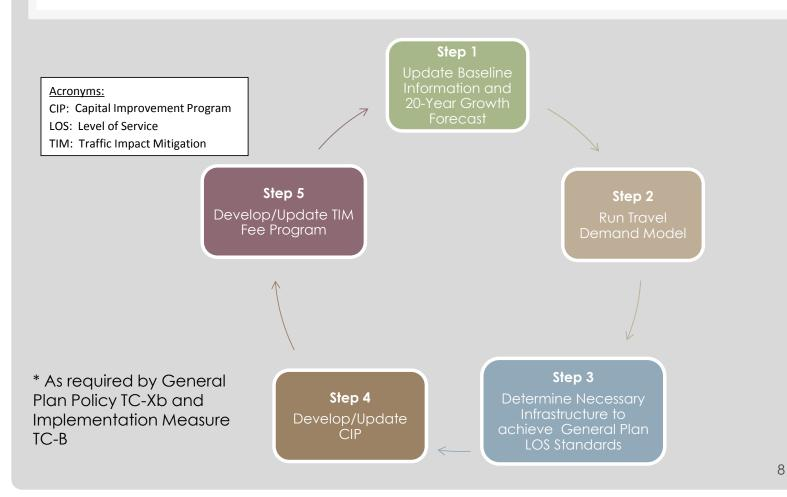
16-0927 R 5 of 44

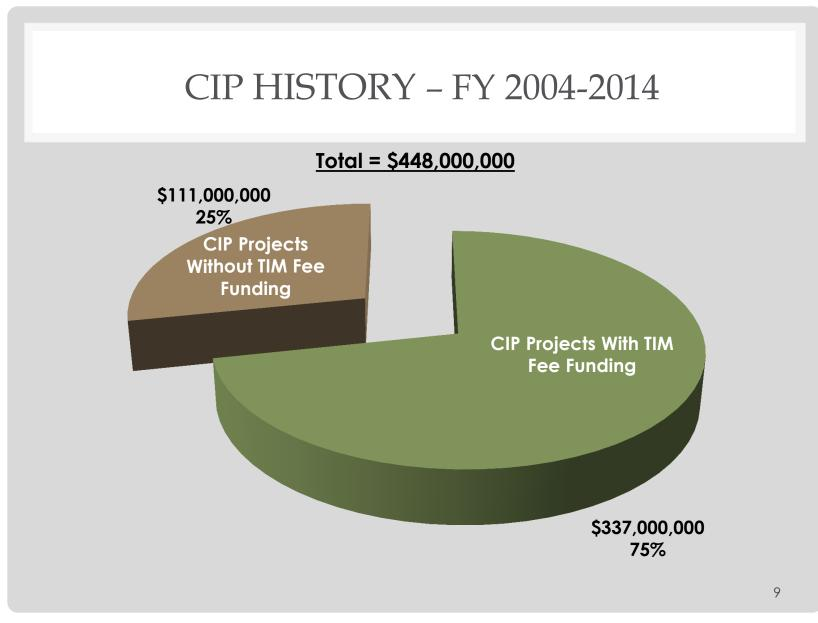


# ANNUAL CIP AND TIM FEE PROGRAM UPDATE CYCLE\*

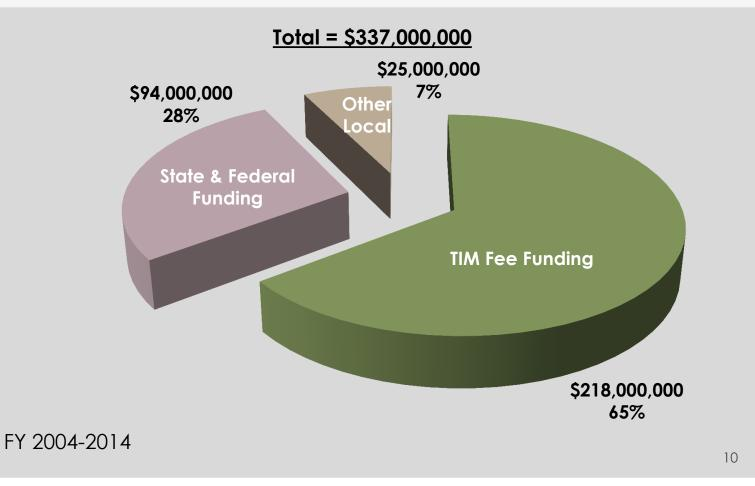


#### MAJOR 5-YEAR CIP AND TIM FEE PROGRAM CYCLE\*





#### CIP HISTORY - TIM FEE PROJECTS ONLY



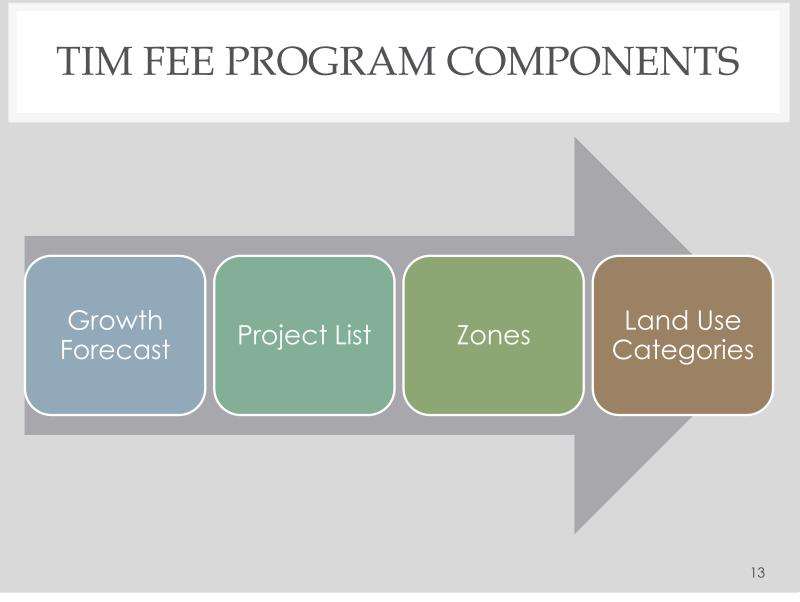
#### CIP HISTORY -TOP TIM FEE PROJECTS (FY 2004 –14)

- U.S. 50 Improvements:
  - Missouri Flat Rd Interchange
  - El Dorado Hills Blvd Interchange
  - Silva Valley Pkwy Interchange
  - HOV Lane: El Dorado Hills Blvd to Bass Lake Grade

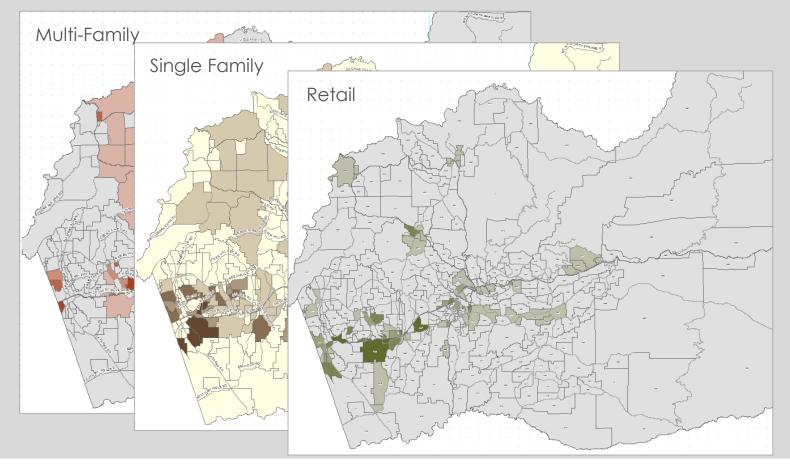
- Local Roadway Improvements
  - White Rock Rd
  - Bass Lake Rd
  - Latrobe Rd
  - Green Valley Rd







### 2015 – 2035 GROWTH FORECAST



16-0927 R 14 of 44

### TIM FEE PROJECT LIST

#### Capacity Projects

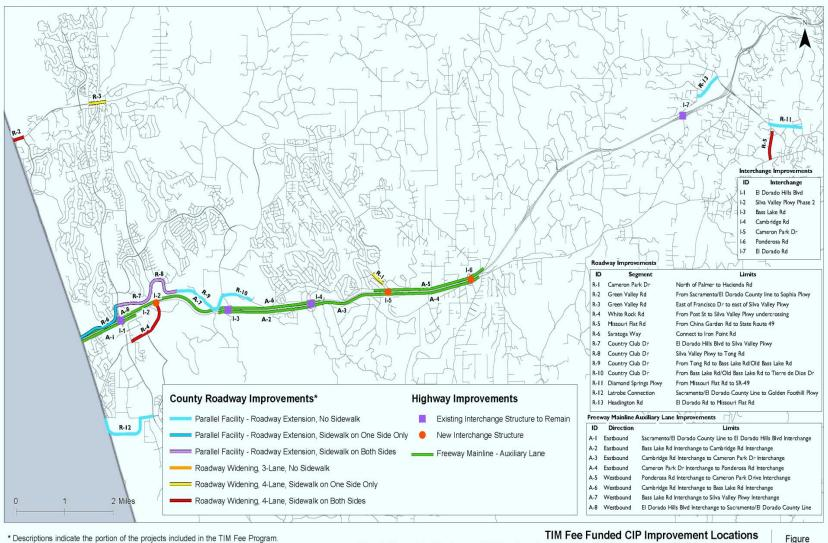
- Local roadway widening
- Auxiliary lanes
- Interchange improvements
- Parallel capacity projects (e.g., Saratoga Way)

#### Reimbursement Obligations

 Constructed projects (e.g., Silva Valley Parkway Interchange)

#### Other Program Costs

- Bridge replacement grant match funds
- Intersection improvements
- Transit capital improvements
- Program administration



\* Descriptions indicate the portion of the projects included in the TIM Fee Program. The descriptions are not intended to indicate the roadway cross section.

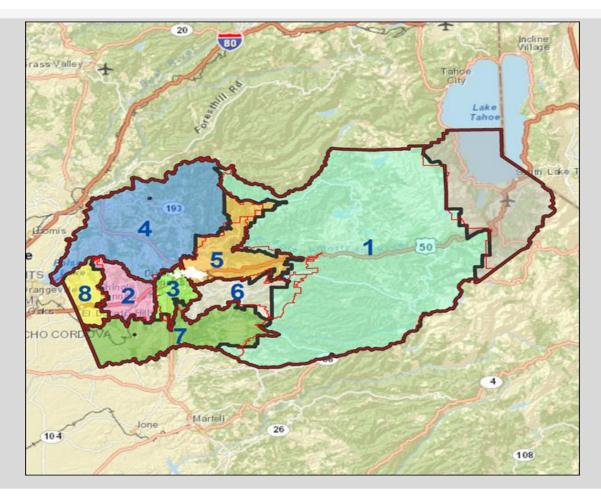
West Slope Traffic Impact Mitigation Fee and Capital Improvement Program Update

KITTELSON & ASSOCIATES, INC.

Coordinate System: NAD 1983 StatePlane California II FIPS 0402 Feet Data Source: Kittelson & Associates, Inc., 2015; El Dorado County, 2015

El Dorado County, CA

#### EXISTING TIM FEE ZONES



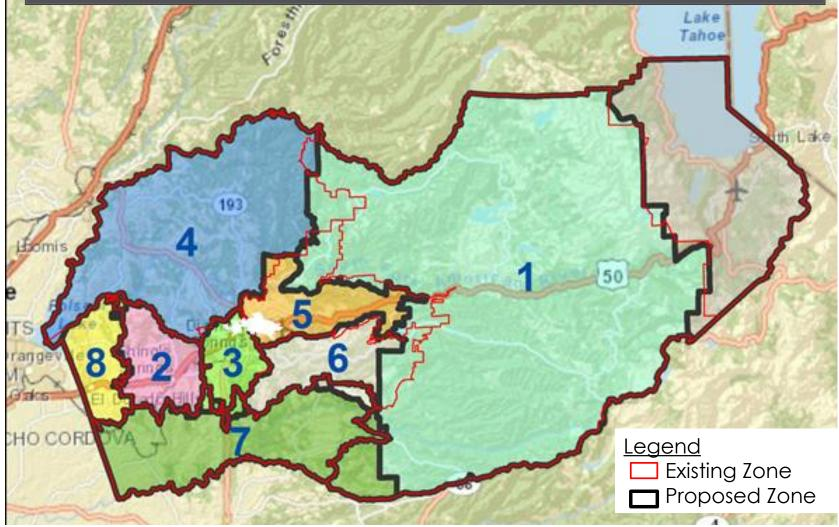
16-0927 R 17 of 44

### TIM FEE ZONE GEOGRAPHIES



16-0927 R 18 of 44

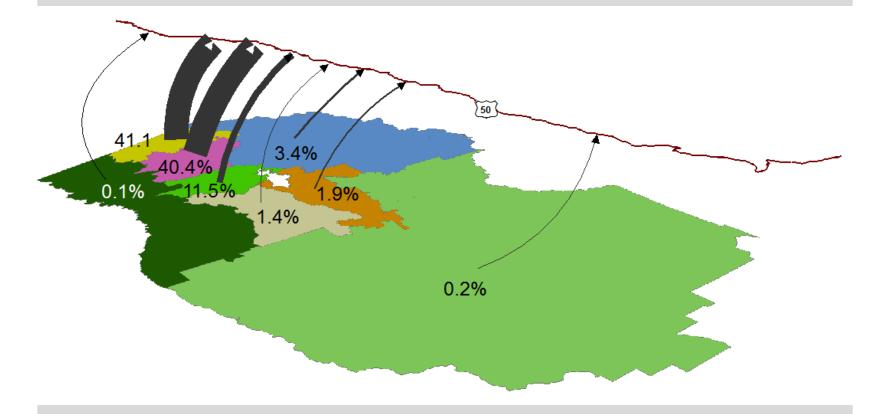
#### **Smoothed 8-Zone Structure**



16-0927 R 19 of 44

Village

### DISTRIBUTION OF US 50 FEES BY ZONE



Based on US 50 mainline improvements only.

### LAND USE CATEGORIES

| Current                      | Proposed (no changes)        |
|------------------------------|------------------------------|
| Single Family                | Single Family                |
| Multi-family                 | Multi-family                 |
| Age-restricted Single Family | Age-restricted Single Family |
| Age-restricted Multi-Family  | Age-restricted Multi-Family  |

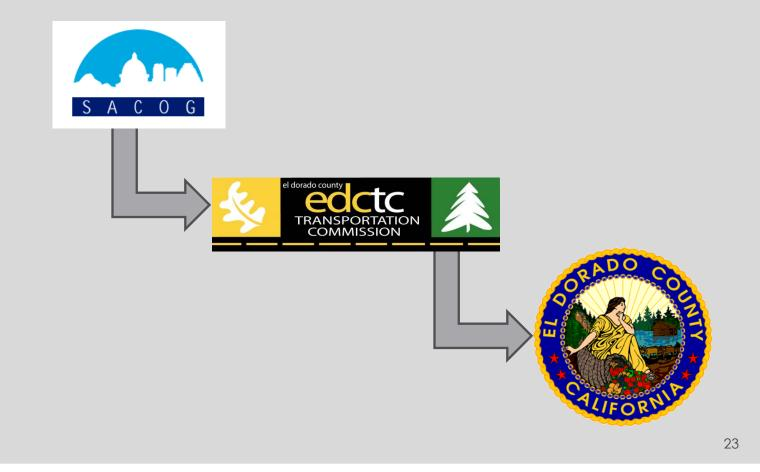


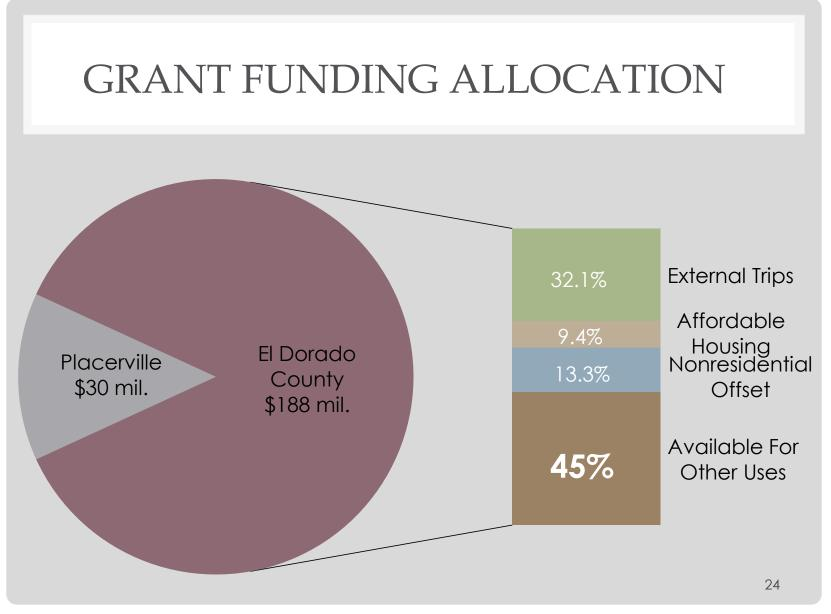


### LAND USE CATEGORIES

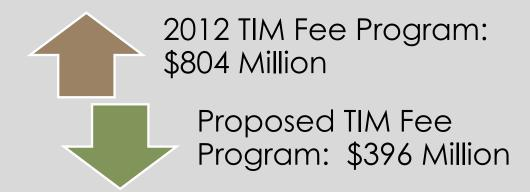
| Current              | Proposed               |
|----------------------|------------------------|
| High Trip Commercial | Retail / Commercial    |
| General Commercial   |                        |
| Gas Station          |                        |
| Office               | Office                 |
| Industrial           | Industrial / Warehouse |
| Warehouse            |                        |
| Church               | Church                 |
| Golf Course          | (Delete)               |
| Campground           | (Delete)               |
| Bed & Breakfast      | Hotel / Motel          |
| (None)               | Per Trip Fee           |

#### FUTURE GRANT FUNDING FORECAST





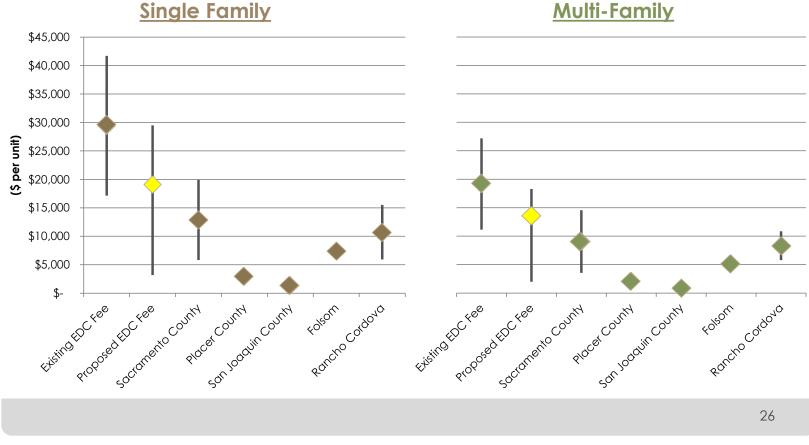
## REDUCED TIM FEE PROGRAM COST



#### **Reasons for reduction:**

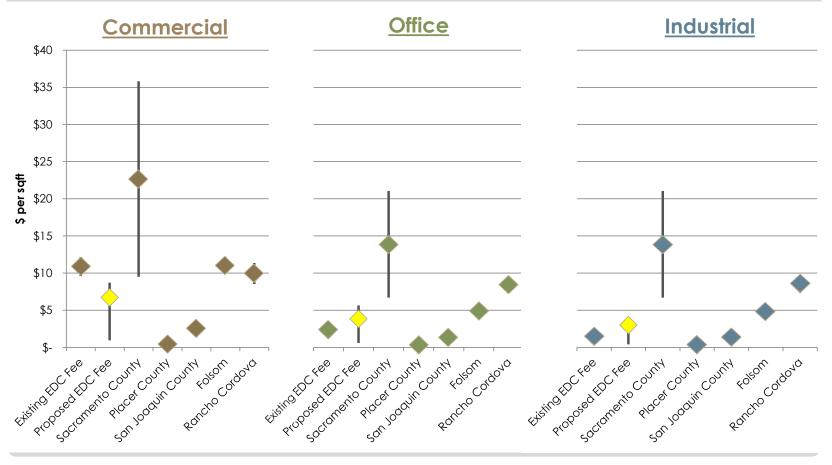
- Decrease in growth rate assumptions
  - > 3% growth rate  $\rightarrow$  1% growth rate
  - Results in less infrastructure required
- Successful TIM Fee Program resulted in completed projects (Over \$320 Million).

#### PROPOSED TIM FEE RELATIVE TO OTHER JURISDICTIONS



16-0927 R 26 of 44

#### PROPOSED TIM FEE RELATIVE TO OTHER JURISDICTIONS



16-0927 R 27 of 44

#### RECENT BOS TENTATIVE APPROVAL AND DIRECTION

TIM Fee and CIP project lists

Proposed General Plan Amendment

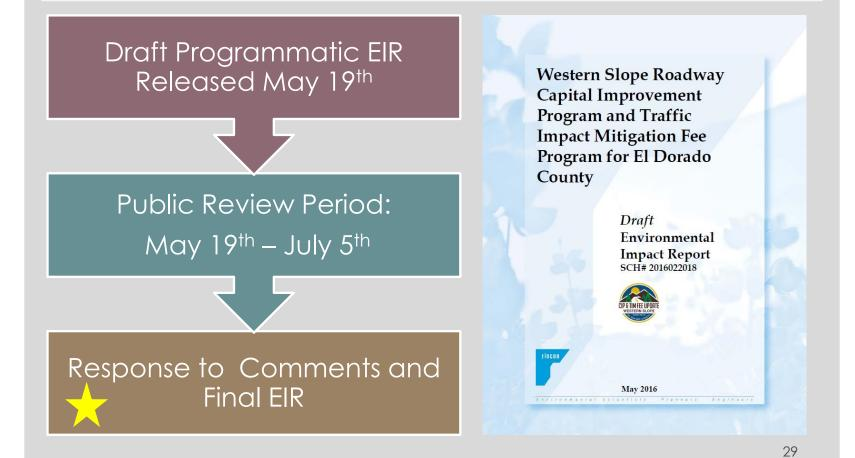
45% of future grant funding to non-TIM Fee CIP projects

100% offset of TIM Fees for secondary dwelling units

Remove frontage improvements in locations where development could fund them

Proceed with Environmental Impact Report

#### ENVIRONMENTAL IMPACT REPORT STATUS



### GENERAL PLAN AMENDMENT

#### **General Plan Amendment needed for:**

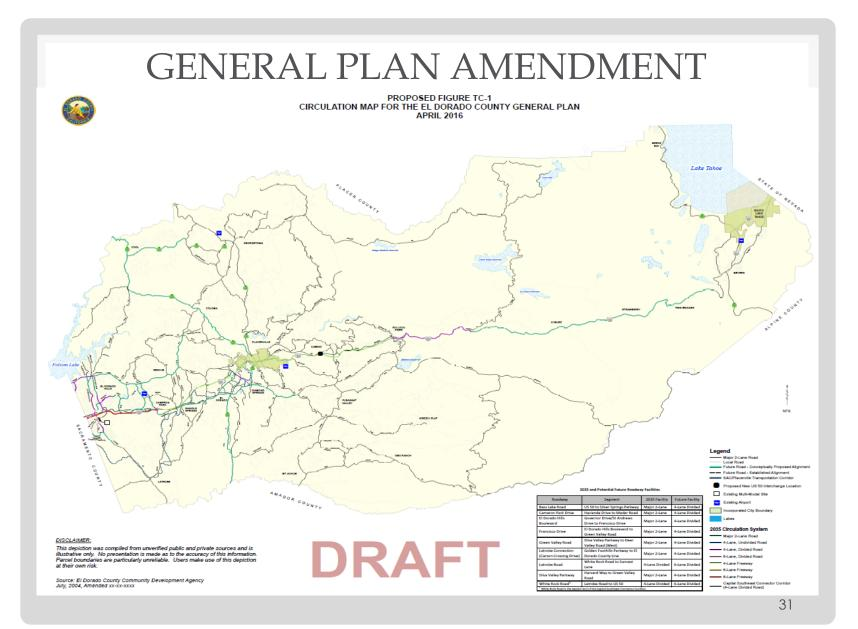
Circulation Map (Figure TC-1)

Impact Fee Program Section

Policy TC-11

Policy TC-1u and Measure TC-V(1)

Policy TC-1y



## MEASURE E

Measure E did not change:

- LOS thresholds (General Plan Policy TC-Xd)
- General Plan Land Use map

Projected growth based on legally defensible:

- Average historic growth rate
- Adopted General Plan Policies and Goals

Therefore, projected LOS deficiencies would not change and the proposed CIP & TIM Fee project lists remain unchanged.

#### UNFUNDED CIP PROJECT LIST

#### Roadway Improvements

 White Rock Rd Widening (2 to 4 lanes) – Manchester Dr to Sacramento Co. line

#### Safety/ Operational

 U.S. 50/Camino Area Local Road Improvements – EDC Share

#### Bridge Projects

• Bucks Bar Rd Bridge Replacement

#### Bike & Ped Projects

 U.S. 50/El Dorado Hills Blvd.
Interchange – Pedestrian Overcrossing




16-0927 R 33 of 44

#### UNFUNDED CIP PROJECT LIST

# Sources include:

- Projects in the current CIP or TIM Fee programs that are not proposed for funding under the updated TIM Fee program
- Public comments through the project website (www.edcwesternslopeupdate.com)



#### TOP RANKED NON-TIM FEE FUNDED PROJECTS

Added to "Funded" List #71319: U.S. 50/Camino Area Local Road Improvements – EDC Share

#GP137: White Rock Rd Widening (2 to 4 lanes) – Manchester Dr to Sacramento Co. line

#72332: El Dorado Hills Blvd/Francisco Dr Intersection Alignment

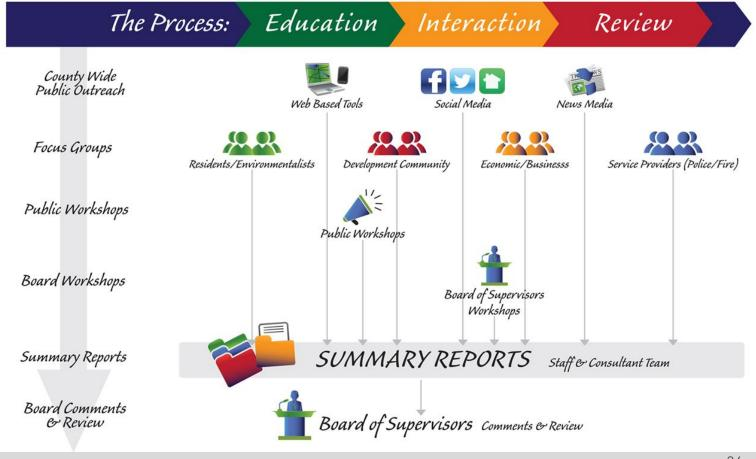
#71340: U.S. 50/El Dorado Hills Blvd. Interchange – Pedestrian Overcrossing

#GP182: Silva Valley Pkwy/Golden Eagle Ln Intersection Signalization

#73307: Mother Lode Dr/Pleasant Valley Rd Intersection Improvements

#GP173: Pleasant Valley Rd Widening – Pearl Pl to Big Cut Rd in Diamond Springs

### PUBLIC OUTREACH PROCESS



## APPROACH AND BRANDING

- Established Brand
- Launched Website in May 2015
- 5,600 individual site visits
- Over 1,300 active Users
- 300+ online comments received



PROJECT OVERVIEW INTERACTIVE MAP MEETINGS AND WORKSHOPS DOCUMENT LIBRARY CONTACT



Western Slope Capital Improvement Plan and Traffic Impact Mitigation Fee Program Updates

Welcome to our project website! This site was developed to provide the public with easy access to all of the information pertaining to El Dorado County's Major Update to the West Slope Capital Improvement Program and Traffic Impact Mitigation Fees. The project area includes the parts of the County that are outside the Tahoe basin, west of Echo Summit. We hope you will participate in this process by signing up for eNews, using our interactive map to help identify existing transportation issues, or by sending us your comments. What is this project?

This is the major update to the County's West Slope

#### Public Workshops! Join us for our first

6:30 p.m. - 8:00 p.m.

Multi-Purpose Room

Rescue, CA 95672

2540 Green Valley Road

Thursday, April 9, 2015

6:30 p.m. to 8:00 p.m.

Placerville, CA 95667

El Dorado County Office of

School

Education 6767 Green Valley Road

round of workshops! Wednesday, April 8, 2015 Pleasant Grove Middle

Subscribe to our mailing list

\* Indicates required Email Addres First Name Last Name

#### **E-BLASTS AND NEWS RELEASES**

- Currently has 1,300 subscribers including all County news media
- 21 E-Blasts sent promoting meetings and documents
- 43% click-through rate

County seeks input for Western Slope Capital Improvement Program and Traffic Impact Mitigation Fees. View this email in your browser



#### El Dorado County to Hold Workshops for Western Slope CIP & TIM FEE

Wednesday, April 8, 2015 6:30 p.m. - 8:00 p.m. Pleasant Grove Middle School Multi-Purpose Room 2540 Green Valley Road Rescue, CA 95672

Thursday, April 9, 2015 6:30 p.m. to 8:00 p.m. El Dorado County Office of Education 6767 Green Valley Road Placerville, CA 95667

Join us to learn more about the major update to the County's West Slope Transportation Capital Improvement Program and Traffic Impact Mitigation Fee Program. We will be reviewing the process for this update and taking public comment on current deficiencies in our system. The two workshops will be identical so you can choose which is most convenient for you. If you can't make the workshops - don't worry. We will be posting a virtual workshop on our website that will allow you to review all materials and participate online.

### FOCUS GROUPS

- Recruited 65 people to participate in 5 focus groups:
  - 2 Resident Groups
  - Economic Development
  - Development Interests
  - Public Safety and Special Districts



### FOCUS GROUPS

- Held two rounds of five 2-Hour Sessions (10 total) in May and August
- 90% of participants rated the TIM Fee & CIP development process as "Good" or "Excellent"



### PUBLIC WORKSHOPS

- Five workshops two in May, two in September, one in December
- Attended by 70+ people in-person
- Viewed by 155 people online

#### EL DORADO COUNTY WESTERN SLOPE UPDATE

PROJECT OVERVIEW BOARD MEETINGS AND WORKSHOPS DOCUMENT LIBRARY CONTACT MORE.



#### Welcome to Our Second Virtual Workshop

If you missed our September workshops don't worry! You can review the materials and then participate in our online survey and share your comments. We have placed an audio recording of the workshop below. You can listen to the presentation and follow along while reading the Workshop Presenation which is provided as a slide show. After you have reviewed the materials click on the survey link to share your views.




## NEXT STEPS

# Staff will return in October/November, and request that the Planning Commission:

- Make a finding of consistency for the CIP with the General Plan,
- Make a recommendation to the Board for approval of the proposed General Plan Amendment to the Transportation and Circulation Element,
- Make a recommendation for approval of the Programmatic EIR,
- Receive and file the TIM Fee Schedule Resolution & Ordinance, and
- Receive and file the Frontage Improvement Ordinance



# QUESTIONS?



#### www.edcwesternslopeupdate.com