EL DORADO COUNTY BOARD OF SUPERVISORS AGENDA ITEM TRANSMITTAL

Meeting of September 12, 2006

	•		
AGENDA TITLE: Irrevocable Offer of Dedication # California limited partnership	2006-15; RS #12/104, Tract 1; J.J.D. Properties, Ltd., a		
DEPARTMENT: Transportation	DEPT SIGNOFF: CAO USE ONLY:		
CONTACT: Deborah Gruber 45	1 3 1 1 5/2V		
DATE: 8/23/06 PHONE: XT 6519/5972	Wanter) 2/06		
DEPARTMENT SUMMARY AND REQUESTED BO	ARD ACTION:		
The Department of Transportation recommends the Board of Supervisors:			
 Approve the attached Irrevocable Offer of Dedication for a road right of way and public utilities easement on Starkes Grade Road and Pine Tree Road, and adopt the Resolution accepting said offer for Starkes Grade Road, and acknowledging but rejecting said offer for Pine Tree Road, at this time; and Authorize the Chairman to sign said Resolution. 			
CAO RECOMMENDATIONS: Recommend approved. Laire D. Fell Elziko			
pe convener up	your service of service		
Financial impact? () Yes (X) No	Funding Source: () Gen Fund () Other		
BUDGET SUMMARY:	Other:		
Total Est. Cost	CAO Office Use Only:		
Funding	4/5's Vote Required () Yes (-) No		
Budgeted	Change in Policy () Yes () No		
New Funding	New Personnel () Yes (+) No		
Savings	CONCURRENCES:		
Other	Risk Management		
Total Funding	County Counsel		
Change in Net County Cost	Other		
*Explain			
BOARD ACTIONS:			
Vote: Unanimous Or	I hereby certify that this is a true and correct copy of		
Ayes:	an action taken and entered into the minutes of the Board of Supervisors		
Noes:	Date:		
Abstentions:			
Absent:	Attest: Cindy Keck, Board of Supervisors Clerk		
	By:		

COUNTY OF EL DORADO



MAINTENANCE DIVISION: 2441 Headington Road Placerville CA 95667 Phone: (530) 642-4909 Fax: (530) 642-9238 RICHARD W. SHEPARD, P.E. Director of Transportation

Internet Web Site: http://co.el-dorado.ca.us/dot MAIN OFFICE:
2850 Fairlane Court
Placerville CA 95667
Phone: (530) 621-5900
Fax: (530) 626-0387

August 23, 2006

Board of Supervisors 330 Fair Lane Placerville, California 95667

Title: Irrevocable Offer of Dedication #2006-15;

RS #12/104, Tract 1;

J.J.D. Properties, Ltd., a California limited partnership

Meeting Date: September 12, 2006 \ District II \ Supervisor: Helen Baumann

Dear Members of the Board:

Recommendations:

The Department of Transportation recommends the Board of Supervisors:

- Approve the attached Irrevocable Offer of Dedication for a road right of way and public utilities easement on Starkes Grade Road and Pine Tree Road, and adopt the Resolution accepting said offer for Starkes Grade Road, and acknowledging but rejecting said offer for Pine Tree Road, at this time; and
- 2. Authorize the Chairman to sign said Resolution.

Reasons for Recommendations:

The Department of Transportation has received an Irrevocable Offer of Dedication for road right of way and public utilities easements situated along the centerline of Starkes Grade Road and Pine Tree Road, for the subject property identified as Assessor's Parcel Number 076-310-49, being more particularly described in Exhibits "A" and "A"-1 and depicted in Exhibits "B" and "B"-1 of the attached Resolution. Said dedication is being made by J.J.D. Properties, Ltd., a California limited partnership, and is necessary to meet the condition requirements of Boundary Line Adjustment application BLA #05-0098. The subject property location lies south of U.S. Highway 50, and east of Sly Park Road, in Pollock Pines.

The Department of Transportation's staff has reviewed said offer and recommends that the Board adopt and authorize the Chairman to sign the Resolution accepting said offer for Starkes Grade Road, and acknowledging but rejecting said offer for Pine Tree Road, at this time. Authorization for recording of said offer is pursuant to Government Code Section 7050.

Irrevocable Offer of Dedication #2006-15; RS #12/104 Tract 1; J.J.D. Properties, Ltd., a California limited partnership August 23, 2006 Page 2

Fiscal Impact:

None.

Net County Cost:

There is no net County cost.

Action to be Taken Following Approval:

- 1. Said Resolution will be recorded.
- 2. A copy of the recorded Resolution will be sent to the property owner.

Sincerely,

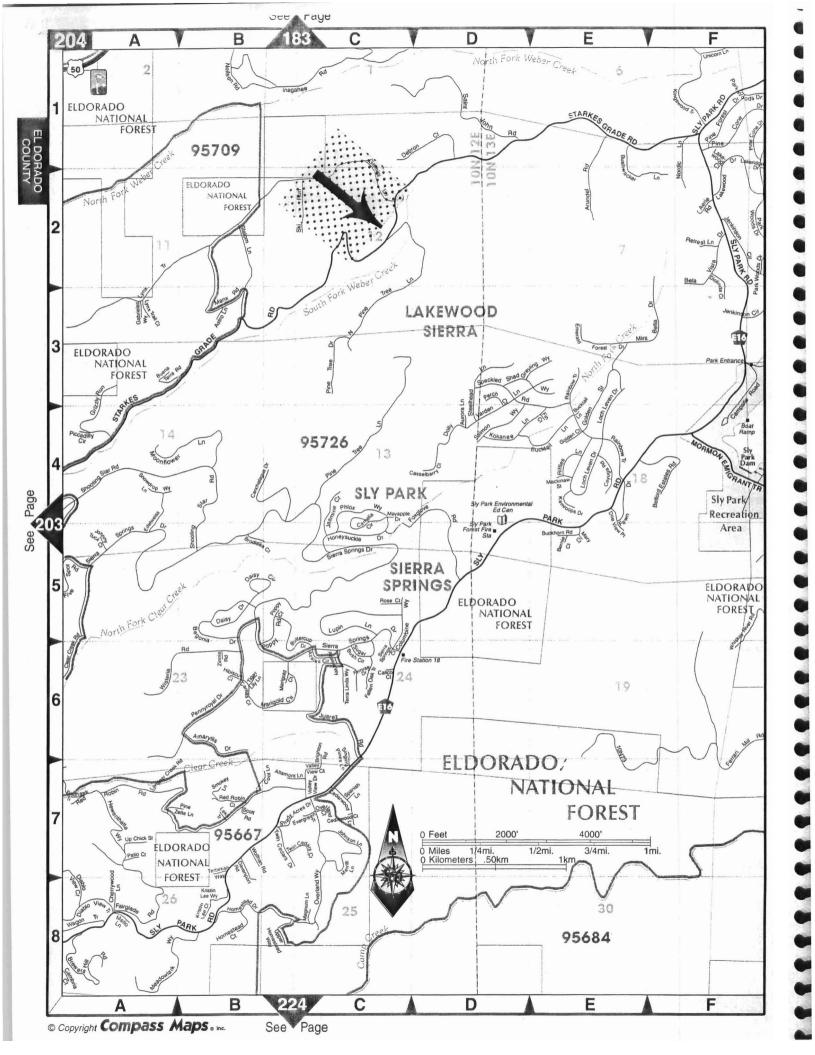
Richard W. Shepard, P.E. Director of Transportation

RWS: PF/dg

Attachment(s): Vicinity Map Resolution

Irrevocable Offers of Dedication

Exhibits





RESOLUTION NO.

OF THE BOARD OF SUPERVISORS OF THE COUNTY OF EL DORADO Irrevocable Offer of Dedication #2006-15 RS #12/104, Tract 1 Assessor's Parcel Number 076-310-49

Assessor's Parcel Number 076-310-49

J.J.D. Properties, Ltd., a California limited partnership

WHEREAS, the authority to invoke the process of dedicating an easement over, under and/or across property by the County is established under Section 7050 of the California Government Code and Section 66475 of the Subdivision Map Act; and

WHEREAS, the authority to accept right of way, road, slope, drainage and public utilities easements by the County, at its discretion, is established under Section 7050 of the California Government Code and Section 66477.1 of the Subdivision Map Act; and

WHEREAS, J.J.D. Properties, Ltd., a California limited partnership, is the legal owner of the property identified as Assessor's Parcel Number 076-310-49, and is offering for dedication a road right of way and public utilities easement, located on Starkes Grade Road and Pine Tree Road, to the County of El Dorado; and

WHEREAS, said easements are described in Exhibits "A" and "A"-1, and depicted in Exhibits "B" and "B"-1, attached to the Irrevocable Offer of Dedication; and

WHEREAS, said offer shall remain in effect and run with the land until such time the County of El Dorado Board of Supervisors accepts said offer; and


WHEREAS, the County of El Dorado Board of Supervisors has determined that it is in the public's best interest to accept said offer on Starkes Grade Road, and acknowledge but reject said offer on Pine Tree Road, at this time.

NOW, THEREFORE BE IT RESOLVED, that from and after the date this Resolution is recorded, said offer for Starkes Grade Road is hereby accepted, and said offer for Pine Tree Road is hereby acknowledged, but rejected, at this time, by the County of El Dorado Board of Supervisors.

•	sors of the County of El Dorado at a regular meeting of, 2006, by the following vote of said Board:
ATTEST	Ayes:
CINDY KECK	Noes:
Clerk of the Board of Supervisors	Absent:
Ву	
Deputy Clerk	James R. Sweeney, Chairman, Board of Supervisor
I CERTIFY THAT:	
THE FOREGOING INSTRUMENT IS A CORRECT O	COPY OF THE ORIGINAL ON FILE IN THIS OFFICE.
ATTEST: CINDY KECK, Clerk of the Board of Sup	pervisors of the County of El Dorado, State of California
Ву	
Deputy Clerk	

When recorded mail to: County of El Dorado Board of Supervisors 330 Fair Lane Placerville CA 95667

APN: 076-310-49 Mail Tax Statements to above. Exempt from Documentary Tax Transfer Per Revenue and Taxation Code 11922



Above section for Recorder's use

IRREVOCABLE OFFER OF DEDICATION ROAD RIGHT OF WAY AND PUBLIC UTILITIES EASEMENT

J. J. D. PROPERTIES, LTD., a California limited partnership, hereinafter called GRANTORS, owners of the real property herein described, do hereby irrevocably offer for dedication to the COUNTY OF EL DORADO, a political subdivision of the State of California, a road right of way, and a public utilities easement, for all public purposes, over, under, and across that certain real property situate in the unincorporated area of the County of El Dorado, State of California, described as:

See Exhibits A & B, attached hereto and made a part hereof.

It is understood that this offer of dedication shall remain in effect and run with the land until such time as the County of El Dorado Board of Supervisors makes a finding of necessity for public purposes and accepts said offer by resolution.

IN WITNESS WHEREOF, GRANTORS have hereunto subscribed their names this GRANTORS

J. J. D. Properties, Ltd., a California limited partnership

Printed name and title

(A Notary Public must acknowledge all signatures)


ALL-PURPOSE ACKNOWLEDGMENT

State of California	
County of Monterey	ss.
X 1. 11 2000	FRAN Lucido, Notary Public
(DATE)	Nidio 1
personally appeared <u>Vames</u> . I	SIGNER(S)
FRAN LUCIDO COVM. # 1434247 Notary Public-California County of Monterey My Comm Exp. August 9, 2007	proved to me on the basis of satisfactory evidence to be the person(s) whose name(s) is/are subscribed to the within instrument and acknowledged to me that he/she/they executed the same in his/her/their authorized capacity(ies), and that by his/her/their signature(s) on the instrument the person(s), or the entity upon behalf of which the person(s) acted, executed the instrument. WITNESS my hand and official seal.
	1
	MOTARY'S SIGNATURE
OPTIONAL I	NFORMATION
The information below is not required by law. However edgment to an unauthorized document.	er, it could prevent fraudulent attachment of this acknowl-
CAPACITY CLAIMED BY SIGNER (PRINCIPAL)	DESCRIPTION OF ATTACHED DOCUMENT
☐ INDIVIDUAL	
CORPORATE OFFICER	
TITLE(S)	TITLE OR TYPE OF DOCUMENT
☐ PARTNER(S)	
ATTORNEY-IN-FACT	
☐ TRUSTEE(S)	NUMBER OF PAGES
GUARDIAN/CONSERVATOR OTHER:	
U OTTIEK.	
	DATE OF DOCUMENT
SIGNER IS REPRESENTING: NAME OF PERSON(S) OR ENTITY(IES)	
	OTHER

ILLEGIBLE NOTARY DECLARATION

I certify under penalty of perjury that the notary seal on the document to which this statement is attached reads as follows:

Name of Notary Fran Lucido
Date commission expires August 9, 2007
Notary identification number 1434247 (For Notaries commissioned after 1-1-1992)
Manufacturer/Vendor identification number <u>VR52</u>
(For Notaries commissioned after 1-1-1992)
Place of execution of this declaration Placevulle CA
Dated 8-24-2006 Signed Holyan Dhulyh
County OF El Dovado Department OF Transportation
Department OF Transportation



August 10, 2006

EXHIBIT "A"ROAD EASEMENT – STARKS GRADE ROAD

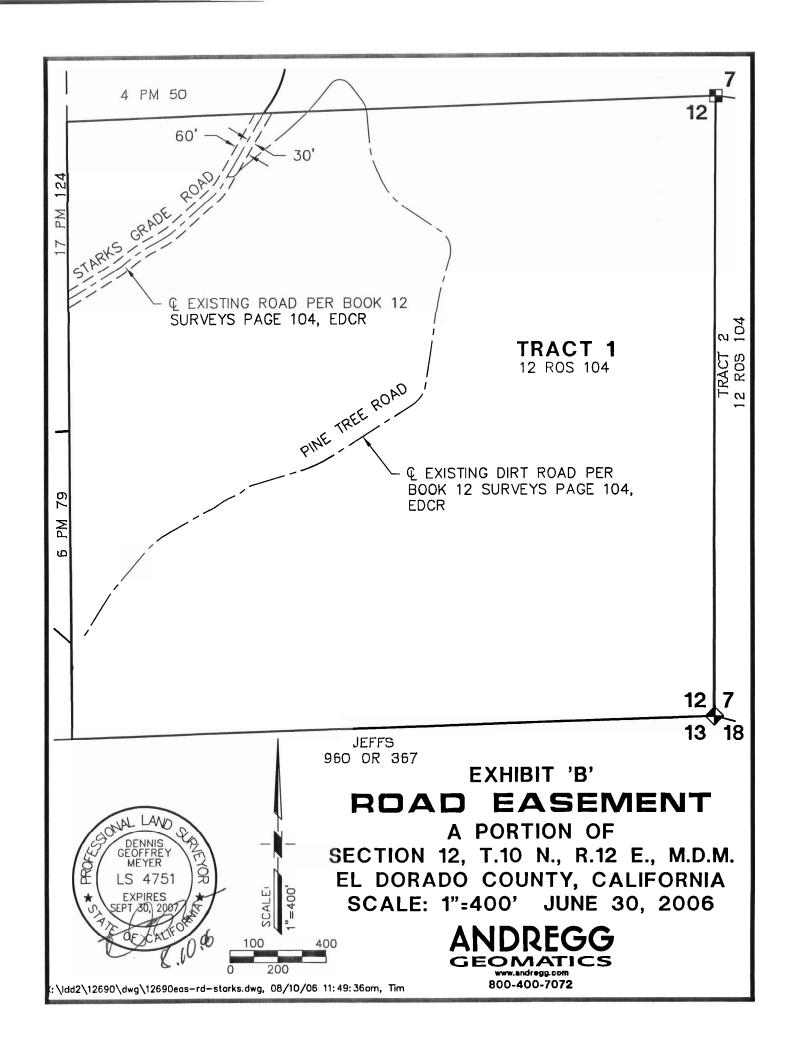
A portion of the tract of land shown and designated as Tract 1 on the Record of Survey filed in Book 12 of Surveys at Page 104, El Dorado County Records, located in Section 12, Township 10 North, Range 12 East, M.D.M.


A strip of land having a right angle width of sixty (60.00) feet lying thirty (30.00) feet on each side of the following described centerline:

A road centerline shown and designated as "Starks Grade Road" on the above described Record of Survey. The sidelines of which shall be lengthened or shortened as the case may be to meet the boundary of the lands of the grantor.



X:\ldd2\1269docs\Pine Tree Road Easement.doc





August 10, 2006

EXHIBIT "A"-1 ROAD EASEMENT – PINE TREE ROAD

A portion of the tract of land shown and designated as Tract 1 on the Record of Survey filed in Book 12 of Surveys at Page 104, El Dorado County Records, located in Section 12, Township 10 North, Range 12 East, M.D.M.

A strip of land having a right angle width of sixty (60.00) feet lying thirty (30.00) feet on each side of the following described centerline:

A road centerline shown and designated as "Approx. Centerline Existing Dirt Road" on the above described Record of Survey. The sidelines of which shall be lengthened or shortened as the case may be to meet the boundary of the lands of the grantor.

EXCEPTING therefrom any portion lying Northerly of the North line of said Tract 1.



X:\ldd2\1269docs\Pine Tree Road Easement.doc

