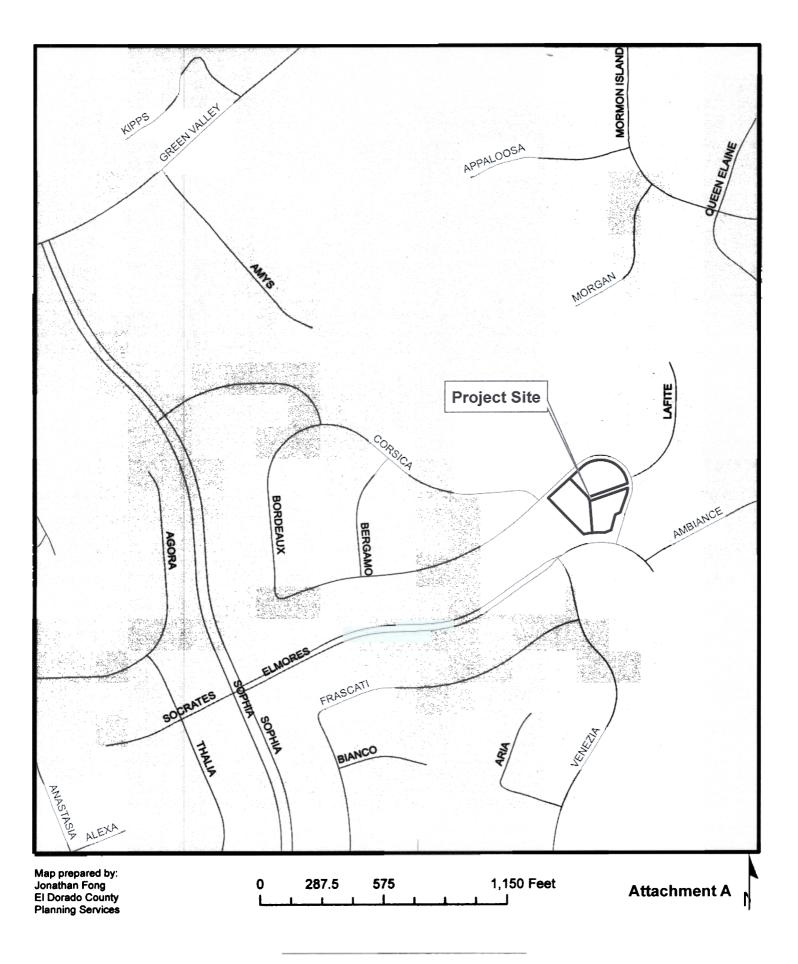
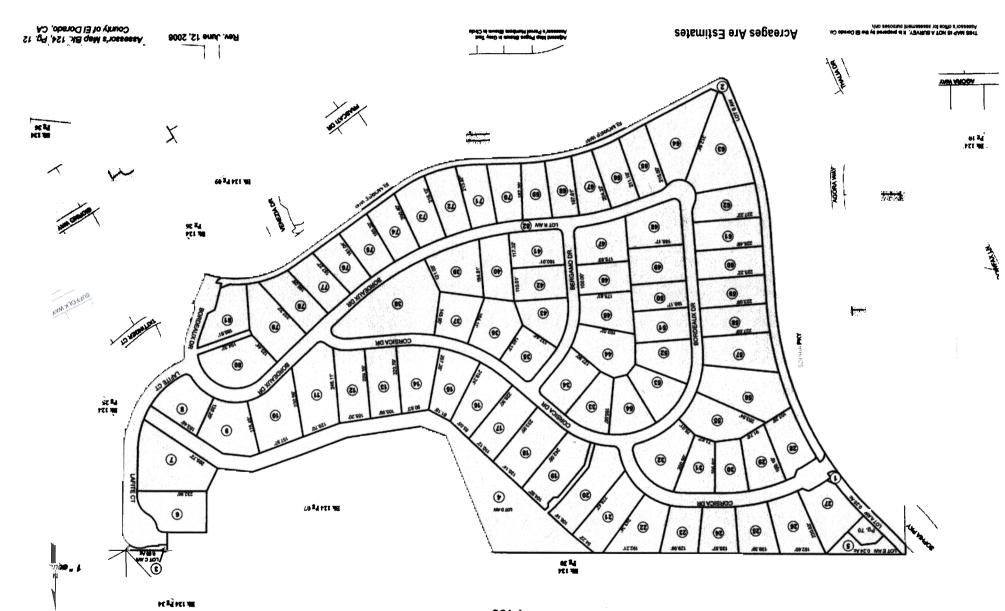
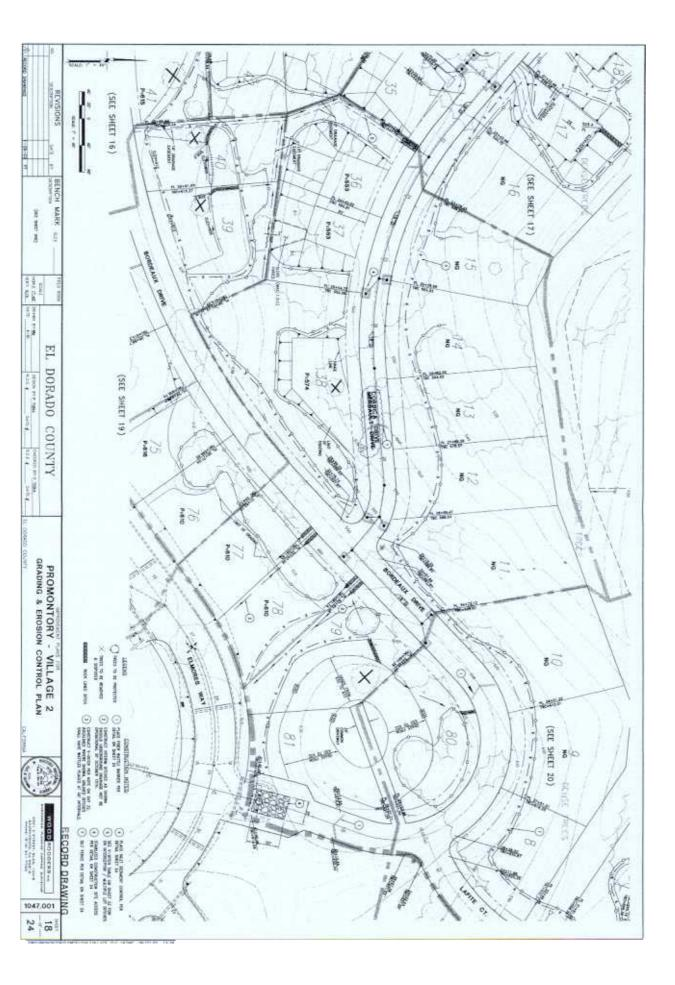
Certificate of Correction TM98-1356C Vicinity Map



POR. SEC. 27 & 28, T.10N., R.8E., M.D.M. THE PROMONTORY VILLAGE NO. 2 I-135





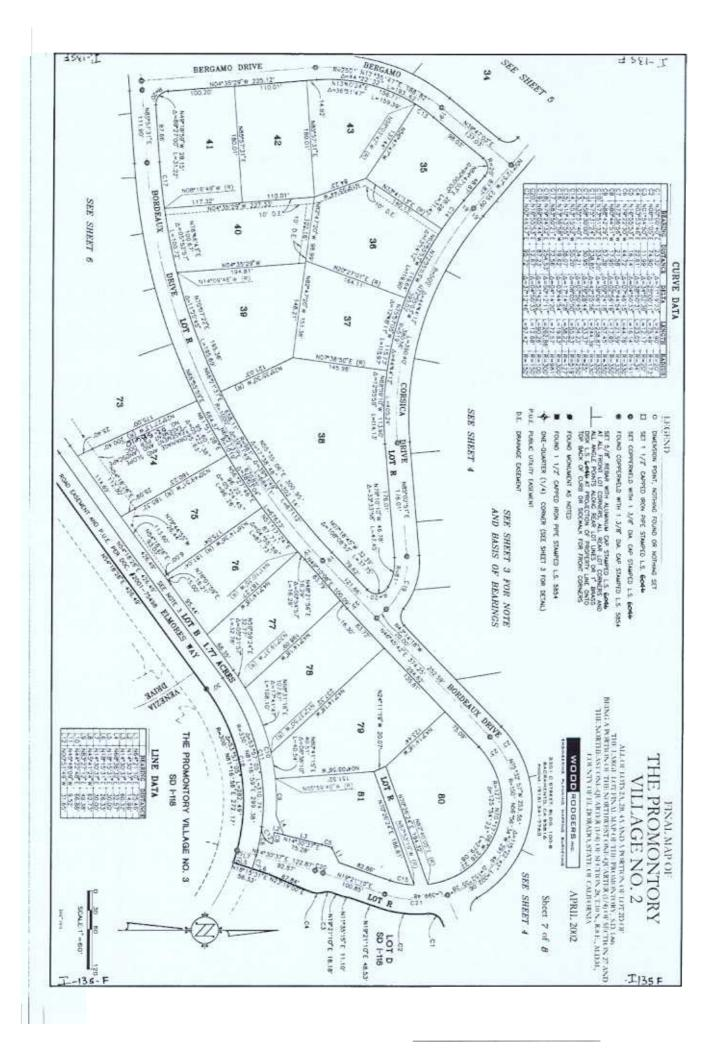


EXHIBIT 'A'

Off-Street Parking Area – Lot 80:

All that certain real property located in the County of El Dorado, State of California, being a portion of Lot 80, as shown on the Final Map of The Promontory Village No. 2, filed in the office of the Recorder of El Dorado County in Book I of Maps, Page 135, described as follows:

A strip of land having a uniform width of 17.00 feet, the southeasterly line of which is described as follows:

Beginning at a point located on the southeasterly boundary of said Lot 80, from which the most easterly corner thereof bears North 70°26'24" East, 35.25 feet; thence from said point of beginning, along said southeasterly boundary, South 70°26'24" West, 33.00 feet to the point of ending.

Off-Street Parking Area – Lot 81:

All that certain real property located in the County of El Dorado, State of California, being a portion of Lot 81, as shown on the Final Map of The Promontory Village No. 2, filed in the office of the Recorder of El Dorado County in Book I of Maps, Page 135, described as follows:

A strip of land having a uniform width of 17.00 feet, the northwesterly line of which is described as follows:


Beginning at a point located on the northwesterly boundary of said Lot 81, from which the most northerly corner thereof bears North 70°26'24" East, 32.55 feet; thence from said point of beginning, along said northwesterly boundary, South 70°26'24" West, 33.00 feet to the point of ending.

End of Description.

RECEIVED

MAY 18 2006

EL DORADO COUNTY DEVELOPMENT SERVICES DEPT



5/16/06

