

EL DORADO COUNTY BOARD OF SUPERVISORS AGENDA ITEM TRANSMITTAL Meeting of December 5, 2006

Ann Varozza, Trustees of the Varozza Revocable Trust	2006-23; Gingham Court; V. Wayne Varozza and Shirley of 1/5/93, and Joyce L. LeClerg, Trustee of the LeClerg		
Revocable Trust of 6/10/93			
DEPARTMENT: Transportation	DEPT ŞIÇNOFF: CAO USE ONLY: C		
CONTACT: Deborah Gruber 4			
DATE: 11/01/06 PHONE: XT 6519/5782			
DEPARTMENT SUMMARY AND REQUESTED BO			
which are being offered by V. Wayne Varozz Revocable Trust of 1/5/93, and Joyce L. LeClerg, adopt the Resolutions acknowledging but reject identified as Assessor's Parcel Numbers 096-020 near Placerville. Said offers are necessary to satis application #2006-0025.	cation for road right of way and public utilities easements ca and Shirley Ann Varozza, Trustees of the Varozza, Trustee of the LeClerg Revocable Trust of 6/10/93, and ing said offers at this time. The subject properties are 0-40 and 096-020-52, and are located on Gingham Court fy a condition of approval for Boundary Line Adjustment		
CAO RECOMMENDATIONS: Reconneud	approval. Lacura A. Stel 11/22/06		
Financial impact? () Yes (X) No	Funding Source: () Gen Fund () Other		
BUDGET SUMMARY:	Other:		
Total Est. Cost	CAO Office Use Only:		
Funding	4/5's Vote Required () Yes () No		
Budgeted	Change in Policy () Yes (9)No		
New Funding	New Personnel () Yes (4) No		
Savings	CONCURRENCES:		
Other	Risk Management		
Total Funding	County Counsel		
Change in Net County Cost	Other		
*Explain			
BOARD ACTIONS:			
Vote: Unanimous Or	I hereby certify that this is a true and correct copy of		
Ayes:	an action taken and entered into the minutes of the Board of Supervisors		
Noes:	Date:		
Abstentions:			
Absent: Attest: Cindy Keck, Board of Supervisors Clever			
	y:		

COUNTY OF EL DORADO

DEPARTMENT OF TRANSPORTATION



MAINTENANCE DIVISION: 2441 Headington Road Placerville CA 95667 Phone: (530) 642-4909 Fax: (530) 642-9238 RICHARD W. SHEPARD, P.E. Director of Transportation

Internet Web Site: http://co.el-dorado.ca.us/dot <u>MAIN OFFICE:</u> 2850 Fairlane Court Placerville CA 95667 Phone: (530) 621-5900 Fax: (530) 626-0387



November 1, 2006

Board of Supervisors 330 Fair Lane Placerville, California 95667

Title: Irrevocable Offer of Dedication #2006-23;

Gingham Court;

V. Wayne Varozza and Shirley Ann Varozza, Trustees of the Varozza Revocable Trust of 1/5/93, and Joyce L. LeClerg, Trustee of the LeClerg Revocable Trust of 6/10/93

Meeting Date: December 5, 2006 \ District III \ Supervisor: Jack Sweeney

Dear Members of the Board:

Recommendations:

The Department of Transportation recommends the Board of Supervisors:

- 1. Approve the attached Irrevocable Offers of Dedication for road right of ways and public utilities easements, and adopt the Resolutions acknowledging but rejecting said offers, at this time; and
- 2. Authorize the Chairman to sign said Resolutions.

Reasons for Recommendations:

The Department of Transportation has received Irrevocable Offers of Dedication for road right of way and public utilities easements, situated along the centerline of Gingham Court, on the subject properties identified as Assessor's Parcel Numbers 096-020-40 and 096-020-52, being more particularly described in Exhibit "A" and depicted in Exhibit "B" of the attached Resolutions. Said dedications are being made by V. Wayne Varozza and Shirley Ann Varozza, Trustees of the Varozza Revocable Trust of 1/5/93, and Joyce L. LeClerg, Trustee of the LeClerg Revocable Trust of 6/10/93, and are necessary to meet the condition requirements of Boundary Line Adjustment application #2006-0025. The subject property locations lie on Gingham Court near Placerville.

The Department of Transportation's staff has reviewed said offers and recommends that the Board adopt and authorize the Chairman to sign the Resolutions acknowledging but rejecting said offers at this time. Authorization for recording of said offers is pursuant to Government Code Section 7050.

Irrevocable Offer of Dedication #2006-23; Gingham Court; V. Wayne Varozza and Shirley Ann Varozza, Trustees of the Varozza Revocable Trust of 1/5/93, and Joyce L. LeClerg, Trustee of the LeClerg Revocable Trust of 6/10/93 November 1, 2006 Page 2

Fiscal Impact:

None.

Net County Cost:

There is no net County cost.

Action to be Taken Following Approval:

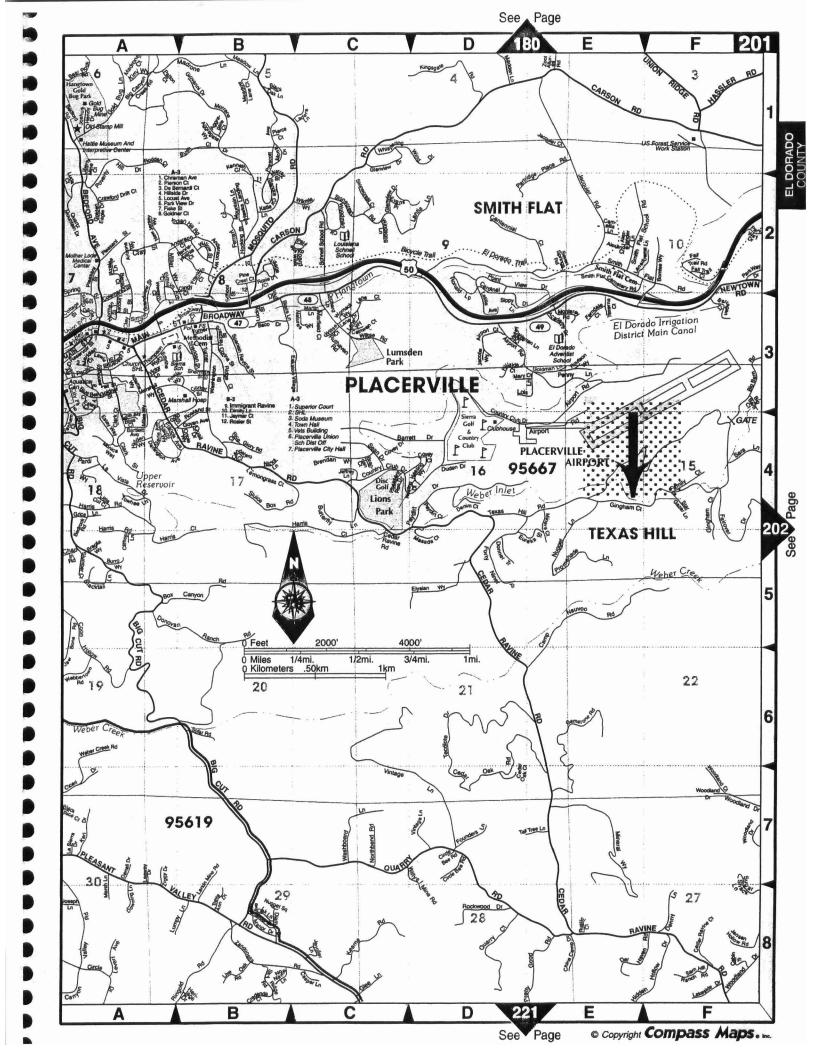
- 1. Said Resolutions will be recorded.
- 2. Copies of the recorded Resolutions will be sent to the property owners.

Sincerely,

Richard W. Shepard, P.E. Director of Transportation

RWS: PF/ dg

Attachment(s): Vicinity Map Resolutions Irrevocable Offers of Dedication Exhibits





RESOLUTION NO. OF THE BOARD OF SUPERVISORS OF THE COUNTY OF EL DORADO

Irrevocable Offer of Dedication #2006-23

Gingham Court

Assessor's Parcel Number 096-020-52

Joyce L. LeClerg, Trustee of the LeClerg Revocable Trust of 6/10/93

WHEREAS, the authority to invoke the process of dedicating an easement over, under and/or across property by the County is established under Section 7050 of the California Government Code and Section 66475 of the Subdivision Map Act; and

WHEREAS, the authority to accept right of way, road, slope, drainage and public utilities easements by the County, at its discretion, is established under Section 7050 of the California Government Code and Section 66477.1 of the Subdivision Map Act; and

WHEREAS, Joyce L. LeClerg, Trustee of the LeClerg Revocable Trust of 6/10/93, is the legal owner of the property identified as Assessor's Parcel Number 096-020-52, and is offering for dedication a road right of way and public utilities easements situated along the centerline of Gingham Court, to the County of El Dorado; and

WHEREAS, said easements are described in Exhibit A, and depicted in Exhibit B, attached to the Irrevocable Offer of Dedication; and

WHEREAS, said offer shall remain in effect and run with the land until such time the County of El Dorado Board of Supervisors accepts said offer; and

WHEREAS, the County of El Dorado Board of Supervisors has determined that it is in the public's best interest to acknowledge but reject said offer, at this time.

NOW, THEREFORE BE IT RESOLVED, that from and after the date this Resolution is recorded, said offer is hereby acknowledged but rejected at this time, by the County of El Dorado Board of Supervisors.

PASSED AND ADOPTED by the	Board of Supervisors	of the County of El Dorado at a regular meeting of
said Board, held on the	day of	, 2006, by the following vote of said Board:

ATTEST	
CINDY KECK	
Clerk of the Board of Supervisors	

Ayes: Noes: Absent:

Ву____

Deputy Clerk

James R. Sweeney, Chairman, Board of Supervisors

I CERTIFY THAT:
THE FOREGOING INSTRUMENT IS A CORRECT COPY OF THE ORIGINAL ON FILE IN THIS OFFICE.
DATE
ATTENT ON DV KEOK Obed of the Deced of Ourses is an of the Oceanty of El Decede Other Colling

ATTEST: CINDY KECK, Clerk of the Board of Supervisors of the County of El Dorado, State of California

By_

Deputy Clerk

When recorded mail to: County of El Dorado Board of Supervisors 330 Fair Lane Placerville CA 95667 **APN: 096-020-52**

Mail Tax Statements to above. Exempt from Documentary Tax Transfer Per Revenue and Taxation Code 11922 Above section for Recorder's use

IRREVOCABLE OFFER OF DEDICATION ROAD RIGHT OF WAY AND PUBLIC UTILITIES EASEMENT

JOYCE L. LE CLERG, TRUSTEE OF THE LE CLERG REVOCABLE TRUST OF 6/10/93, hereinafter called GRANTOR, owner of the real property herein described, does hereby irrevocably offer for dedication to the COUNTY OF EL DORADO, a political subdivision of the State of California, a road right of way, and a public utilities easement, for all public purposes, over, under, and across that certain real property situate in the unincorporated area of the County of El Dorado, State of California, described as:

See Exhibits A & B, attached hereto and made a part hereof.

It is understood that this offer of dedication shall remain in effect and run with the land until such time as the County of El Dorado Board of Supervisors makes a finding of necessity for public purposes and accepts said offer by resolution.

IN WITNESS WHEREOF, GRANTOR has hereunto subscribed her name this <u>25th</u> day of <u>August</u>, 2006.

GRANTORS

Trustee

(A Notary Public must acknowledge all signatures)

County of El Dorado	_ } ss.
On <u>8-25-06</u> before me,	LE CLERG A. Doman Not
	Name(s) of Signer(s)
	personally known to me proved to me on the basis of satisfactory evidence
LETICIA A. DOMAN COMMISSION #1513938 NOTARY PUBLIC - CALIFORNIA EL DORADO COUNTY MY COMM. EXPIRES SEP 17, 2008	to be the person(e) whose name(e) is are subscribed to the within instrument and acknowledged to me that he spetthey executed the same in his (ne) their authorized capacity(ies), and that by his/(ne) their signature(s) on the instrument the person(e), or the entity upon behalf of which the person(e) acted, executed the instrument.
	WITNESS my hand and official seal.
Though the information below is not required by law, it may pl	TIONAL
fraudulent removal and reattach	rove variable to persons relying on the occument and could prevent ment of this form to another document.
fraudulent removal and reattach	rove valuable to persons relying on the document and could prevent ment of this form to another document.
Iraudulent removal and reattachi	ment of this form to another document.
traudulent removal and reattachi Description of Attached Document Title or Type of Document:	ment of this form to another document.
Iraudulent removal and reattachi Description of Attached Document Title or Type of Document:	ment of this form to another document.
Iraudulent removal and reattachi Description of Attached Document Title or Type of Document:	ment of this form to another document.
Iraudulent removal and reattachi Description of Attached Document Title or Type of Document: Document Date: Signer(s) Other Than Named Above:	ment of this form to another document.
Iraudulent removal and reattaching Description of Attached Document	ment of this form to another document.
Iraudulent removal and reattaching Description of Attached Document Title or Type of Document: Document Date: Signer(s) Other Than Named Above: Capacity(ies) Claimed by Signer Signer's Name:	RIGHT THUMBPRIN
Individual Individual	Top of thumber of Pages:
Traudulent removal and reattachi Description of Attached Document Title or Type of Document: Document Date: Signer(s) Other Than Named Above: Capacity(ies) Claimed by Signer Signer's Name: Individual Corporate Officer — Title(s):	Top of thumber of Pages:
<pre>fraudulent removal and reattachi Description of Attached Document Title or Type of Document: Document Date: Signer(s) Other Than Named Above: Signer(s) Other Than Named by Signer Signer's Name: Individual Corporate Officer — Title(s): Partner — □ Limited □ General</pre>	Top of thumber of Pages:
Individual	Top of thumber of Pages:
Iraudulent removal and reattaching Description of Attached Document	Internet of this form to another document. Internet of Pages: Intern

© 1999 National Notary Association • 6350 De Solo Ave., P.O. Box 2402 • Chatsworth, CA 91313-2402 • www.nationalnotary.org Prod. No. 5907 Reorder: Call Toll-Free 1-800-876-6827

a care a care e

CALIFORNIA ALL-PURPOSE ACKNOWLEDGMENT

.

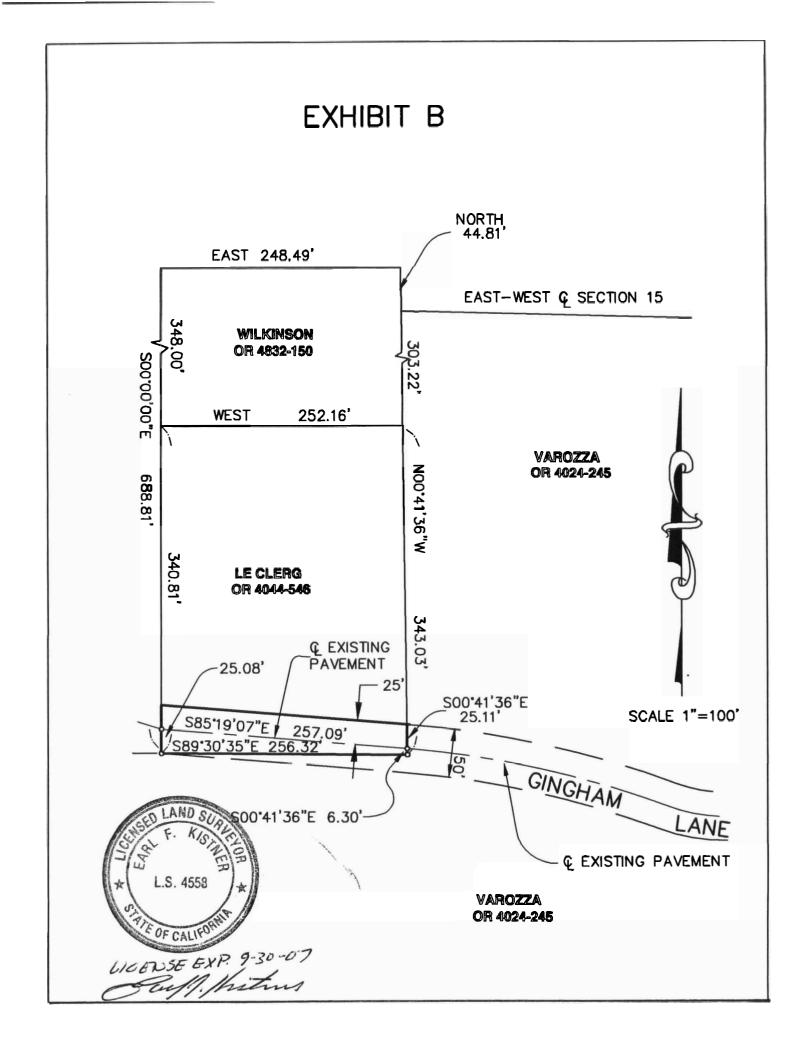
EXHIBIT A

All that portion of the Southwest quarter of Section 15, Township 10 North, Range 11 East, M.D.M., described as follows:

All that portion of that certain parcel of land conveyed by quitclaim deed to Joyce L. Le Clerg, Trustee of the Joyce L. Le Clerg Living Trust recorded in Book 4044 at Page 546, El Dorado County Official Records, described as follows:

A strip of land 50.00 feet in width lying 25.00 feet on each side of the centerline of an existing road and described as follows; beginning at a point in the centerline of said existing road and being a point in the west boundary line of said Le Clerg parcel, said point bears North 25.08 feet from a 3/4" capped iron pipe stamped LS 2725, at the southwest corner of said Le Clerg parcel; thence from said point of beginning along said centerline South $85^{\circ}19'07$ " East 257.09 feet to a point in the east boundary line of said Le Clerg parcel, and the termination of this centerline, said point of termination bears North $00^{\circ}41'36$ " West 6.30 feet of the southeast corner of said Le Clerg parcel.







RESOLUTION NO.

OF THE BOARD OF SUPERVISORS OF THE COUNTY OF EL DORADO Irrevocable Offer of Dedication #2006-23 Gingham Court

Assessor's Parcel Number 096-020-40

V. Wayne Varozza and Shirley Ann Varozza, Trustees of the Varozza Revocable Trust of 1/5/93

WHEREAS, the authority to invoke the process of dedicating an easement over, under and/or across property by the County is established under Section 7050 of the California Government Code and Section 66475 of the Subdivision Map Act; and

WHEREAS, the authority to accept right of way, road, slope, drainage and public utilities easements by the County, at its discretion, is established under Section 7050 of the California Government Code and Section 66477.1 of the Subdivision Map Act; and

WHEREAS, V. Wayne Varozza and Shirley Ann Varozza, Trustees of the Varozza Revocable Trust of 1/5/93, are the legal owners of the property identified as Assessor's Parcel Number 096-020-40, and are offering for dedication a road right of way and public utilities easement, located on Gingham Court in Placerville, to the County of El Dorado; and

WHEREAS, said easements are described in Exhibit A, and depicted in Exhibit B, attached to the Irrevocable Offer of Dedication; and

WHEREAS, said offer shall remain in effect and run with the land until such time the County of El Dorado Board of Supervisors accepts said offer; and

WHEREAS, the County of El Dorado Board of Supervisors has determined that it is in the public's best interest to acknowledge but reject said offer, at this time.

NOW, THEREFORE BE IT RESOLVED, that from and after the date this Resolution is recorded, said offer is hereby acknowledged but rejected at this time, by the County of El Dorado Board of Supervisors.

PASSED AND ADOPTED by the Board of Supervisors of the County of El Dorado at a regular meeting of said Board, held on the ______ day of ______, 2006, by the following vote of said Board:

ATTEST	
CINDY KECK	
Clerk of the Board of	Supervisors

Ayes: Noes: Absent:

Ву_____

Deputy Clerk

James R. Sweeney, Chairman, Board of Supervisors

CERTIFY THAT:		
THE FOREGOING INSTRUMENT IS A CORRECT	COPY OF THE ORIGINAL	ON FILE IN THIS OFFICE.

By_

Deputy Clerk

When recorded mail to: County of El Dorado Board of Supervisors 330 Fair Lane Placerville CA 95667 **APN: 096-020-40**

Mail Tax Statements to above. Exempt from Documentary Tax Transfer Per Revenue and Taxation Code 11922 Above section for Recorder's use

IRREVOCABLE OFFER OF DEDICATION ROAD RIGHT OF WAY AND PUBLIC UTILITIES EASEMENT

V. WAYNE VAROZZA and SHIRLEY ANN VAROZZA, TRUSTEES OF THE VAROZZA REVOCABLE TRUST OF 1/5/93, hereinafter called GRANTORS, owners of the real property herein described, do hereby irrevocably offer for dedication to the COUNTY OF EL DORADO, a political subdivision of the State of California, a road right of way, and a public utilities easement, for all public purposes, over, under, and across that certain real property situate in the unincorporated area of the County of El Dorado, State of California, described as:

See Exhibits A & B, attached hereto and made a part hereof.

It is understood that this offer of dedication shall remain in effect and run with the land until such time as the County of El Dorado Board of Supervisors makes a finding of necessity for public purposes and accepts said offer by resolution.

IN WITNESS WHEREOF, GRANTORS have hereunto subscribed their names this ______ day of ______, 2006.

GRANTORS TRUSTEE

(A Notary Public must acknowledge all signatures)

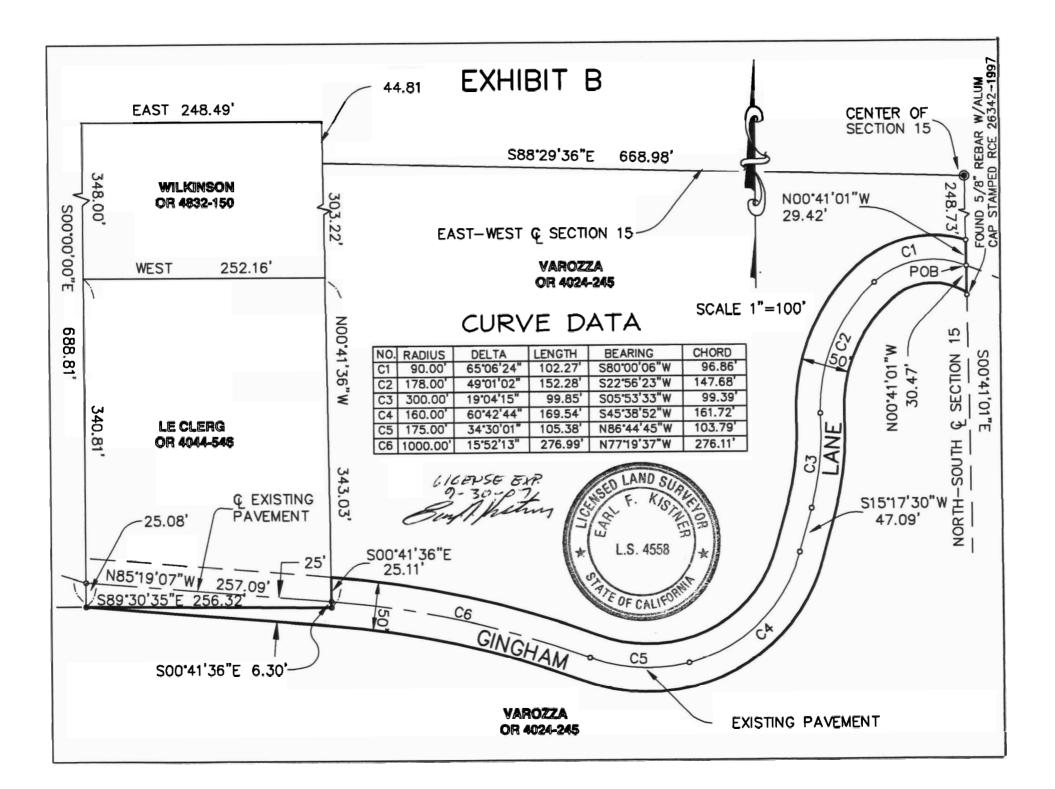
EXHIBIT A

All that portion of the Southwest quarter of Section 15, Township 10 North, Range 11 East, M.D.M., described as follows:

All that portion of that certain parcel of land conveyed by deed to V. Wayne Varozza and Shirley A. Varozza, Trustees of the Varozza Family Trust recorded in Book 4024 at Page 245, El Dorado County Official Records, described as follows:

A strip of land 50.00 feet in width lying 25.00 feet on each side of the centerline of an existing road and described as follows; beginning at a point in the centerline of said existing road and being in the east boundary line of said Varozza parcel, said point bears North 00°41'01" West 30.47 feet from a 5/8" rebar with aluminum cap stamped RCE 26342-1997; thence from said point of beginning along said centerline the following eight (8) courses, (1) along a curve concave to the southeast having a radius of 90.00 feet, through a central angle of 65°06'24", an arc distance of 102.27 feet, and having a chord which bears South 80°00'06" West 96.86 feet, (2) along a curve to the left having a radius of 178.00 feet, through a central angle of 49°01'02", an arc distance of 152.28 feet and having a chord which bears South 22°56'23" West 147.68 feet. (3) along a curve to the right having a radius of 300.00 feet, through a central angle of 19°04'15", an arc distance of 99.85 feet and having a chord which bears South 05°53'33" West 99.39 feet, (4) South 15°17'30" West 47.09 feet, (5) along a curve to the right having a radius of 160.00 feet, through a central angle of 60°42'44", an arc distance of 169.54 feet and having a chord which bears South 45°38'52" West 161.72 feet, (6) along a curve to the right having a radius of 175.00 feet, through a central angle of 34°30'01", an arc distance of 105.38 feet and having a chord which bears North 86°44'45" West 103.79 feet, (7) along a curve to the left having a radius of 1000.00 feet, through a central angle of 15°52'13", an arc distance of 276.99 feet and having a chord which bears North 77°19'37" West 276.11 feet, (8) North 85°19'07" West 257.09 feet to the termination of this centerline, said point of termination bears North 25.08 feet from a 3/4" capped iron pipe stamped LS 2725.






STATE OF CALIFORNIA County of Sacramento	Number	ype of Document of Pages Other than named belo	Date of Document _	199 17 Dedication 18-30-06
on August 30 2004 Shirley Cenn Warozza	before me	Tami R. Lyons, Notary P	ublic	_ personally appeared

personally known to me (or proved to me on the basis of satisfactory evidence) to be the person(s) whose name(s) is/are subscribed to the within instrument and acknowledged to me that he/she/they executed the same in his/her/their authorized capacity(ies), and that by this/her/their signature(s) on the instrument the person(s), or the entity upon behalf of which the person(s) acted, executed the instrument.

WITNESS my hand and official seal/ Signature Notary Public in and for said County and State

UD01 (Rev. 4/94)



STATE OF CALIFORNIA County of WCONOC	Title or type of DocumentDate of Document Number of PagesDate of Document Signer(s) Other than named below
on	before me SPKAUNO, Notary Public personally appeared
V. Wayne	Vavozze

personally known to me (or proved to me on the basis of satisfactory evidence) to be the person(s) whose name(s) is/are subscribed to the within instrument and acknowledged to me that he/she/they executed the same in his/her/their authorized capacity(ies), and that by this/her/their signature(s) on the instrument the person(s), or the entity upon behalf of which the person(s) acted, executed the instrument.

WITNESS my hand and official seal S. PISANO Notary Public - State of Nevada Recorded in Washoe County - Nonresident (Seal) Signature No: 99-51198-2 - Exorres December 11, 2006 Notary Public in and for said County and State

UD01 (Rev. 4/94)