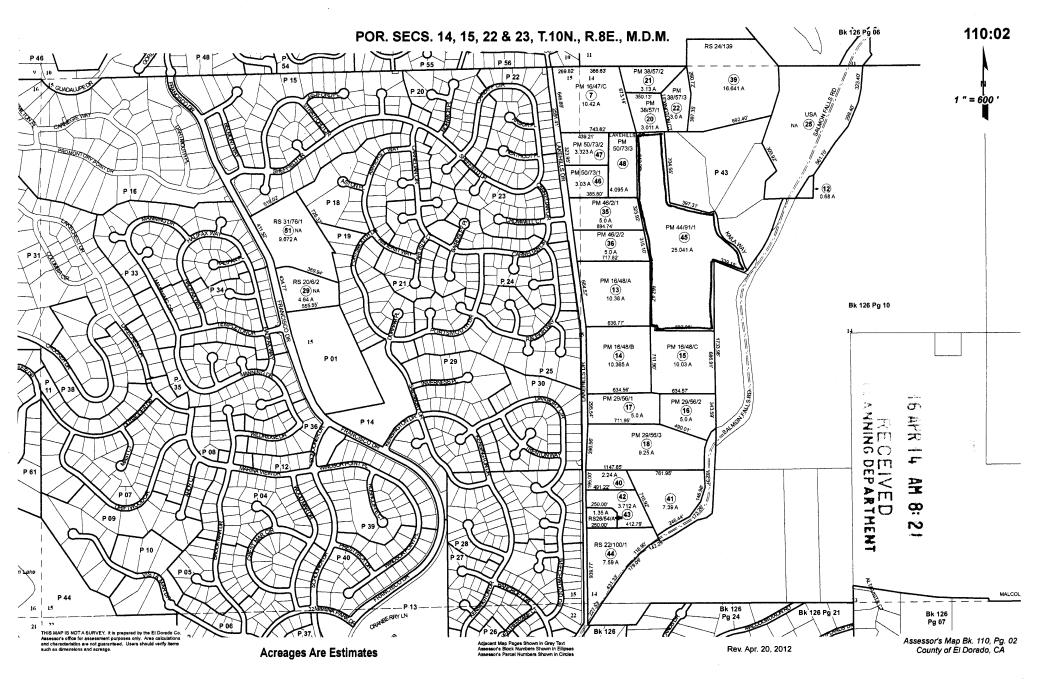


Migianella Tentative Subdivision Map Extension

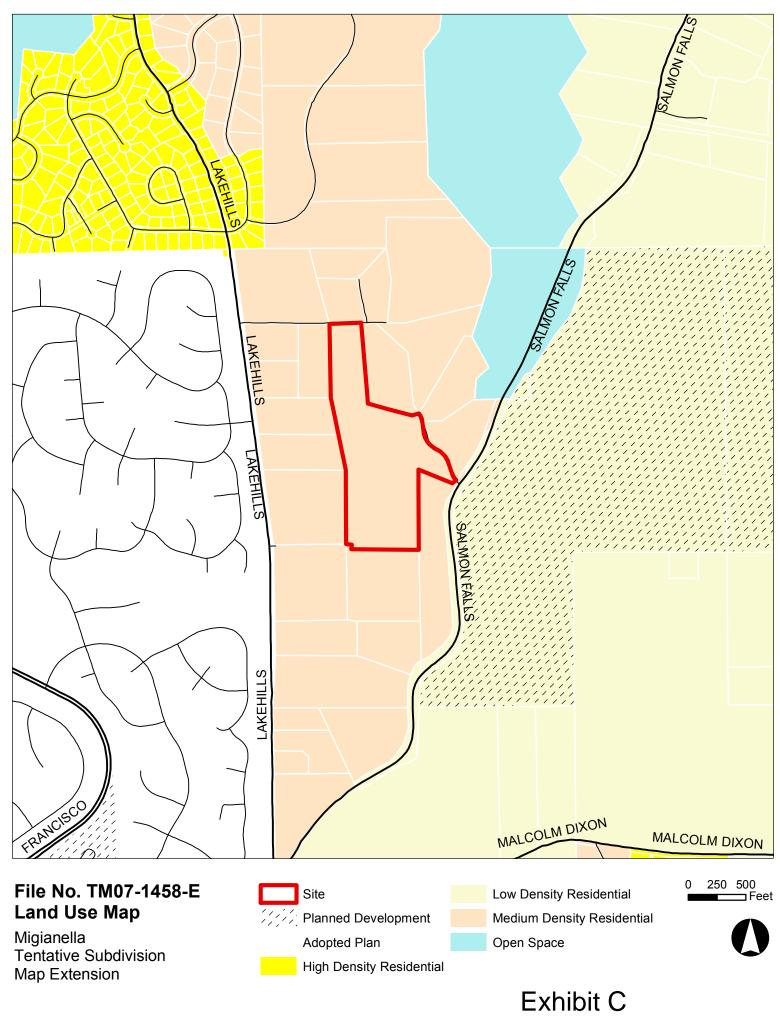
> Exhibit A 14-0176 3A 1 of 8



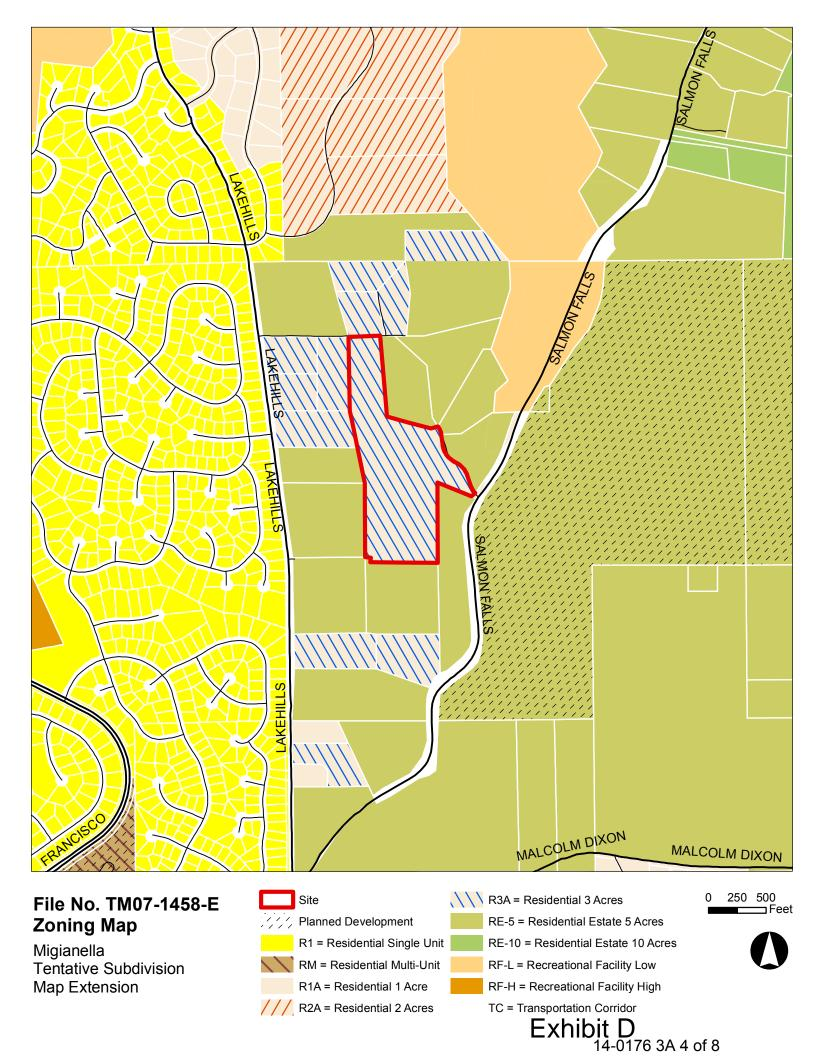
ТМ 07-1458-Е

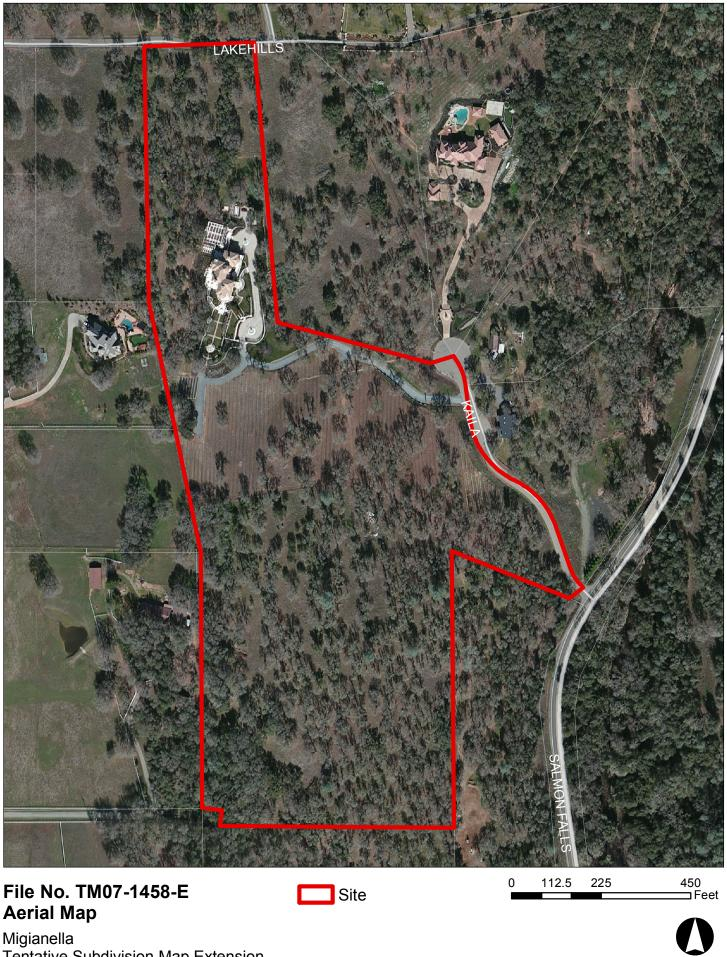
14-0176 3A 2 of 8

Exhibit B



14-0176 3A 3 of 8

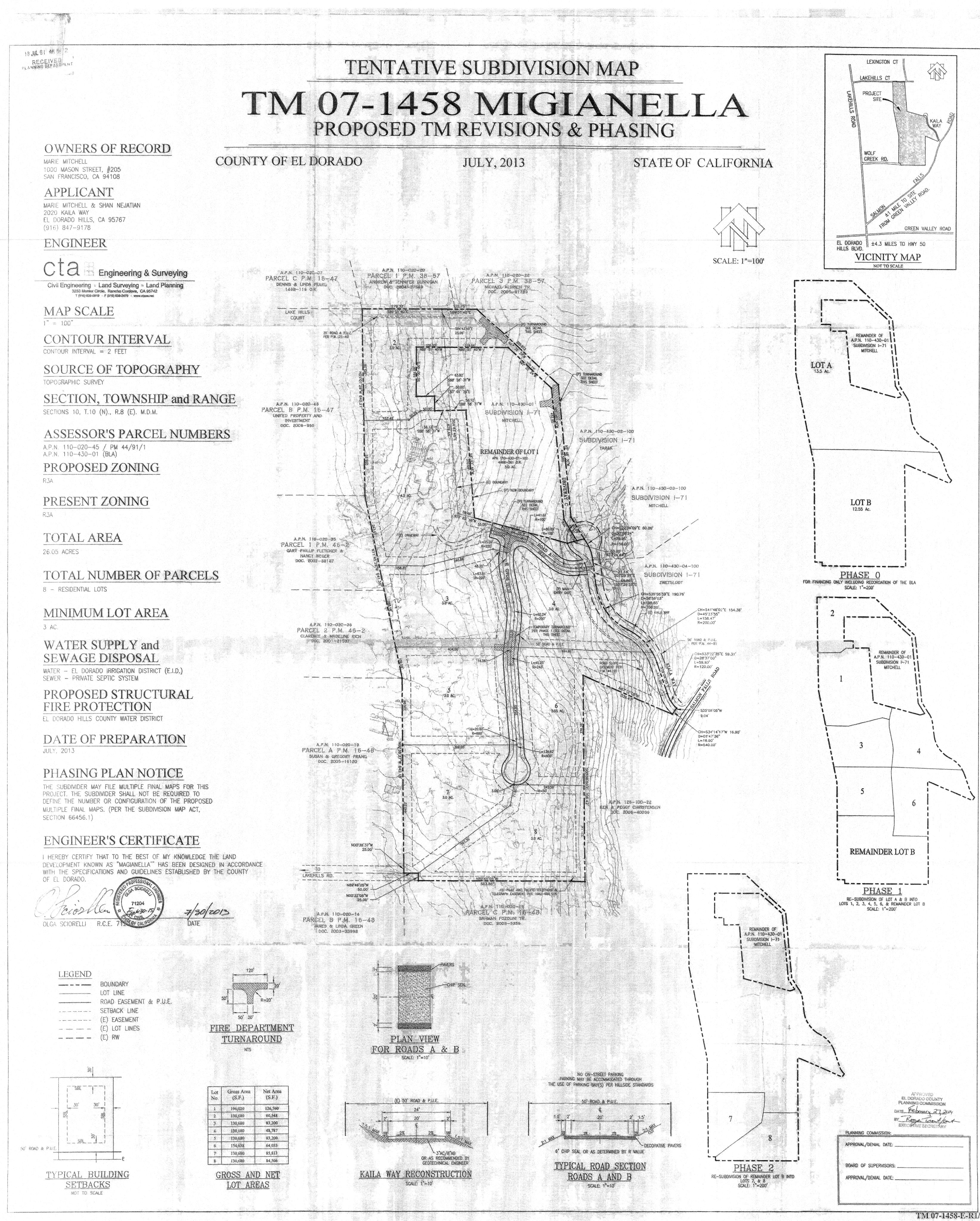




Tentative Subdivision Map Extension



Exhibit E



the second s

- reserver and the second

The second se

BLA13-0015

| Migianella Tentative Map Timeline and Expiration | | | | |
|--|-------------------------------|--|--------------------|-------------|
| ltem No. | Type of Action | Application | Dates (From/To) | Total Years |
| 1 | Discretionary | Original TM Approval Date | 5/12/09 | 3 |
| | | Original Expiration | 5/12/12 | |
| | | EDC code Sec. 120.74.020. | | |
| | | | | |
| 2 | Automatic | Automatic Time Extension | 5/12/12 | 2 |
| | | Revised Expiration | 5/12/14 | |
| | | Note :Two-year time extension under 66452.23 (AB 208, enacted on 07/11/11) | | _ |
| | | | | |
| 3 | Automatic | Time Extension | 5/12/14 | 2 |
| | | Revised Expiration | 5/12/16 | |
| | | Note: Two-year time extension under SMA 66452.24 (AB 116) | | 2 |
| Current Request | | | | |
| 4 | Discretionary/ Legislative | Time Extension | 5 | - |
| | | Revised Expiration if Approved | 5/12/21 | |
| | | Note: Request for five year time extension in accordance with SMA 66452.a. | | 5 |

Ctal Engineering & Surveying



Civil Engineering

Land Surveying
Land Planning

April 12, 2016

RECEIVED

Ms. Tiffany Schmid El Dorado County Community Development Agency Planning Division 2850 Fairlane Court, Bldg. C Placerville, CA 95667

RE: MIGIANELLA TM EXTENSION TM07-14758R

Dear Ms. Schmid:

On behalf of our Client, Marie Mitchell, CTA Engineering and Surveying is submitting a Tentative Map application to extend TM007-1458, a 8 lot single-family subdivision located in El Dorado Hills, CA and requests five one-year extensions to allow time to complete the COA and file the Final Map.

The project was approved by the Board of Supervisors on 5/12/2009. At the time of approval, the project was conditioned with a few challenging conditions of approval. The most notable was the offsite improvements for the secondary emergency vehicle access and obtaining the legal rights to do so. The 2008 economic downturn and collapse of the housing and residential lot market nationwide has prevented this project from moving forward and made it infeasible.

In 2012, CTA helped the applicant to revise the project and eliminate the offsite EVA through extensive work with the local fire department and the surrounding neighbors. The revised TM was approved in January 2014.

Currently, the project applicant is working on securing necessary funding for the completion of the project. The requested time extension will allow applicant to secure necessary funding by satisfying conditions of the landing institution, construct the project, and complete associated conditions of approval.

Based on the above stated reasons and El Dorado County Ordinance Code § 120.74.030 A passed in 2011 that states, in part:

"The subdivider may request up to six one-year extensions of the expiration date of the approved or conditionally approved tentative map... <u>The subdivider may request more than one time extension at a time, up to the maximum allowed by this subsection</u> or a development agreement applicable to the map for which the extension request is filed, but in no event shall the total time extension requested exceed six years..." (<u>emphasis added</u>), we request that all extensions allowed by law are granted.

We are looking forward to your determination. Please do not hesitate to contact me if you have any questions or need more information.

Sincerely,

CTA Engineering & Surveying

Olga Sciorelli, PE

OS/os

ТМ 07-1458-Е

3233 Monier Circle = Rancho Cordova, CA 95742 = T (916) 638-0919 = F (916) 638-2479 = www.ctaes.net

Exhibit Haors