

### WESTERN SLOPE CIP AND TIM FEE UPDATE

**BOARD STUDY SESSION #8** 

12/6/16

#### **AGENDA**

1. Background

2. Programmatic EIR

3. General Plan Amendments

4. 2016 CIP Book

5. TIM Fee Program

6. Amendments to the County Ordinance Code

7. Next Steps

# RECOMMEND BOARD APPROVE/ADOPT:

### Consistent with 10/27/16 Planning Commission Recommended Board Actions:

#### **Environmental Certification**

- 1. Resolution Certifying the Environmental Impact Report (EIR) for the Major CIP and TIM Fee Update
- 2. Mitigation Monitoring and Reporting Plan (MMRP)

#### **General Plan Amendments**

3. Resolution Amending the General Plan Transportation and Circulation Element

# RECOMMEND BOARD TO APPROVE/ADOPT:

#### 2016 CIP

4. 2016 Capital Improvement Program (CIP) Book

#### **TIM Fee Program**

- Resolution adopting the TIM Fee Program Nexus Study
- Authorize Auditor-Controller to create new TIM Fee Accounts
- 7. Approve and authorize Chair to sign budget transfer for TIM Fee accounts

# RECOMMEND BOARD TO APPROVE/ADOPT:

#### **Amendments to County Ordinance Code**

- 8. Approve 1<sup>st</sup> Reading of Frontage Improvement Ordinance
- 9. Approve 1st Reading of TIM Fee Ordinance
- 10. Waive full reading, by title only and continue the adoption of the Ordinances to December 13, 2016

### RECOMMEND BOARD TO RECEIVE & FILE:

- 11. Draft TIM Fee Administrative Manual
- 12. Final Outreach Summary Report
- 13. Responses to public comments

#### MEASURE E

#### Measure E did not change:

- LOS standards as stated in General Plan policy TC-Xd
- General Plan Land Use map
- Projected growth based on legally defensible:
  - Average historic growth rate
  - Adopted General Plan Policies and Goals

\*Forecasted impacts to the County's road network have not changed, and therefore the proposed CIP project list as presented in April remains unchanged

### 1. COUNTY DEPARTMENTS INVOLVED IN THE UPDATE

#### Community Development Agency

- Long Range Planning Division
  - Transportation Division
  - Development Services
  - Administration & Finance

Chief Administrative Office

**Economic Development** 

County Counsel

Auditor/Controller's Office

### 1. OTHER AGENCIES INVOLVED IN THE UPDATE

SACOG

Caltrans

El Dorado County Transportation Commission

El Dorado County Transit Authority

City of Folsom

City of Placerville

City of Rancho Cordova

Sacramento County

#### 1. CONSULTANT TEAM





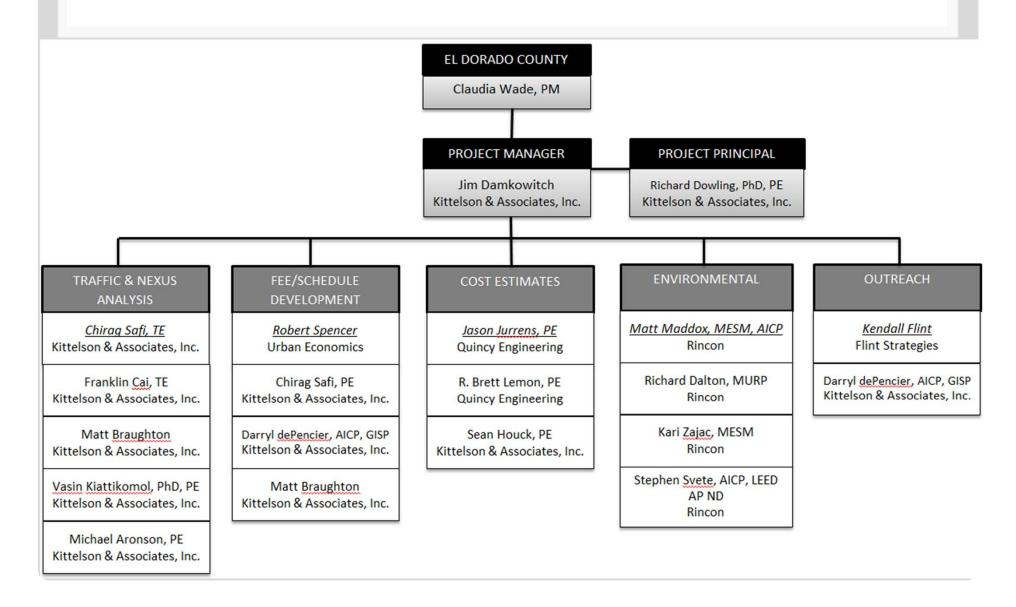


### Urban Economics

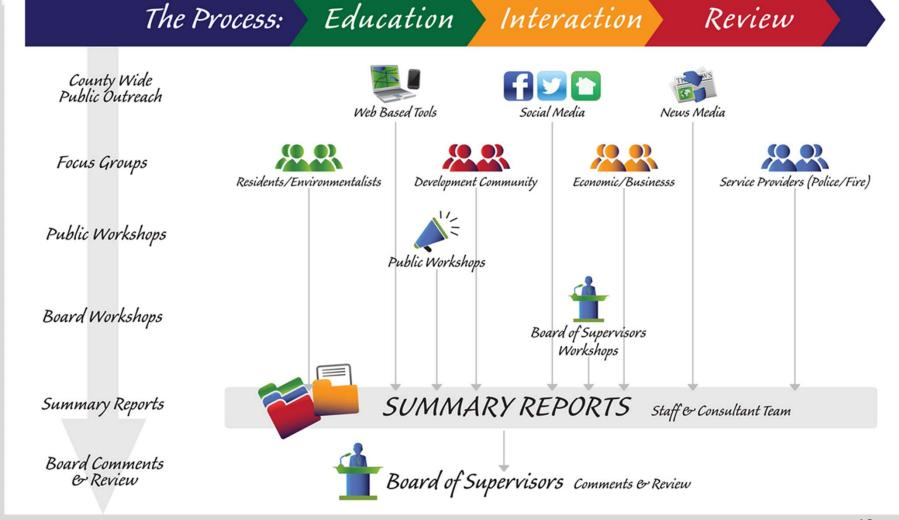
rincon

Rincon Consultants, Inc.
Environmental Scientists Planners Engineers

#### 1. THE CONSULTANT TEAM




#### 1. PUBLIC OUTREACH PROCESS



### 1. PROJECT WEBSITE & COMMUNICATION

- Launched Website in May 2015
- 5,600 individual site visits
- Over 1,300 active users
- 300+ online comments received
- Currently has 1,300 subscribers including all County news media
- Over 21 E-Blasts sent promoting meetings and documents
- 43% click-through rate



#### 1. FOCUS GROUPS

# Recruited 65 people to participate in 5 focus groups:

- 2 Resident Groups
- Economic Development
- Development Interests
- Public Safety and Special Districts



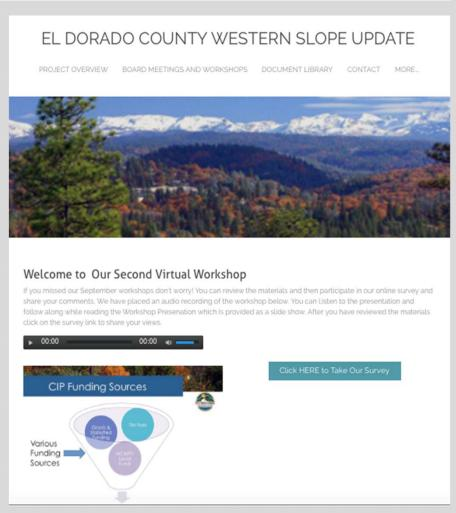
#### 1. FOCUS GROUPS

- Held two rounds of five 2-Hour Sessions (10 total) in May and August
- 90% of participants rated the TIM Fee & CIP development process as "Good" or "Excellent"



#### 1. PUBLIC WORKSHOPS

- Five workshops in 2015 – two in May, two in September, one in December
- Attended by 70+ people in-person
- Viewed by 155 people online



#### 1. RECENT STEPS

#### On September 20, 2016, the Board:

- Tentatively approved 2016 CIP Book
- Tentatively approved TIM Fee Project List
   & Nexus Report (Scenario 2)
- Conceptually approved and provided authorization to Amend the County Ordinance Code

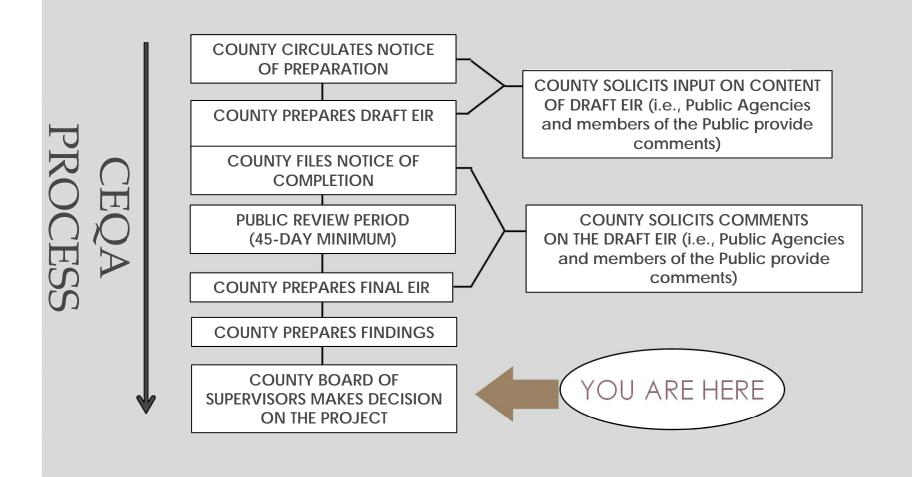
#### 2. ENVIRONMENTAL IMPACT REPORT

California Environmental Quality Act (CEQA) Review Process

Programmatic Environmental Impact Report (EIR)


Consistent with 2005 TIM Fee Update Environmental Review

# 2. CEQA PROCESS FOR THE CIP & TIM FEE UPDATE



#### 2. ENVIRONMENTAL IMPACT REPORT

Scoping Meeting held on 3/3/16 Comment Period for NOP closed on 3/7/16 Draft Programmatic EIR Released May 19th Public Review Period: May 19<sup>th</sup> – July 5<sup>th</sup> Response to Comments and Final EIR released on October 7, 2016



#### 2. ISSUES ANALYZED IN THE EIR

- Aesthetics (Visual Resources)
- Agricultural and Forest Resources
- Air Quality
- Biological Resources
- Cultural Resources
- Geology/Soils
- Greenhouse Gas Emissions
- Hazards/Hazardous Materials

- Hydrology/Water Quality
- Land Use/Planning
- Mineral Resources
- Noise
- Population/Housing
- Public Services/Recreation
- Transportation/Traffic
- Utilities/Service Systems

#### 2. ENVIRONMENTAL IMPACT REPORT

Mitigation Monitoring and Reporting Program

Findings of Environmental Impact Report

Statement of Overriding Considerations

#### 3. GENERAL PLAN AMENDMENT

**General Plan Amendment needed for:** 

Circulation Map (Figure TC-1)

Impact Fee Program Section

Policy TC-1t

Policy TC-1u and Measure TC-V(1)

Policy TC-1y

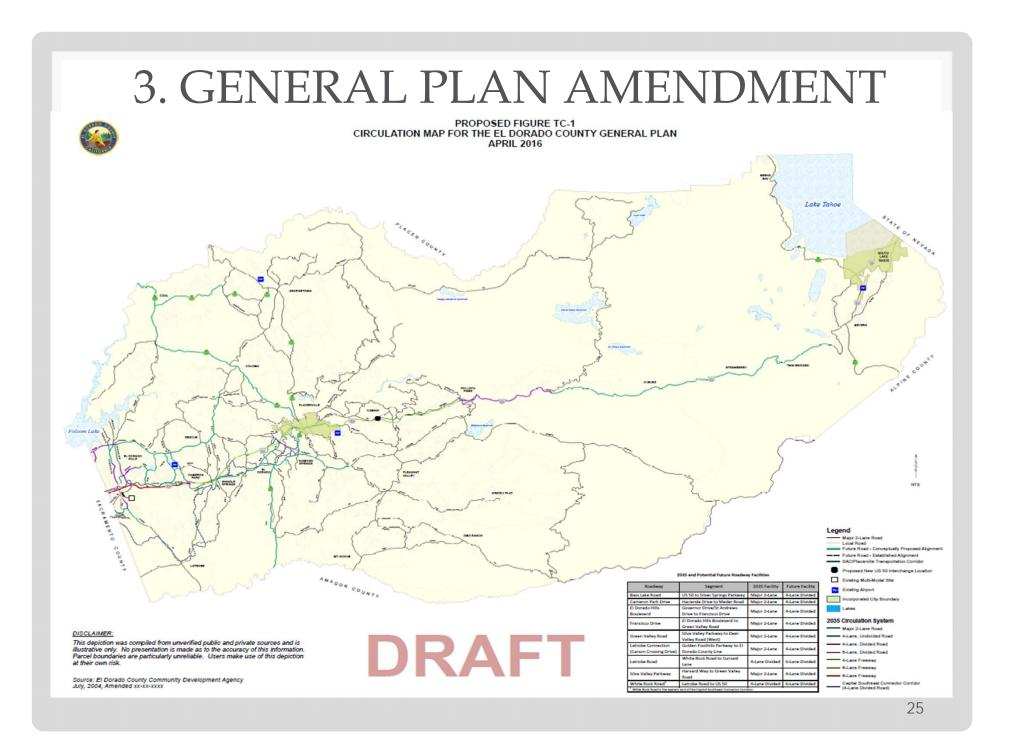
#### 3. GENERAL PLAN AMENDMENT

The Major Update to the CIP and TIM Fee Programs has necessitated the following changes to the Transportation and Circulation Element:

Changes to the size of the road needed by 2035 for nine roadway segments

Addition of two roadway segments

Changes to Figure TC-1



### 4. ANNUAL CIP AND TIM FEE PROGRAM UPDATE CYCLE\*

#### Step 1 Review current residential permit Acronyms: CIP: Capital Improvement Program Year housing trends TIM: Traffic Impact Mitigation Step 2 Step 5 Develop 10-Year Permit **Update CIP** Forecast for Board

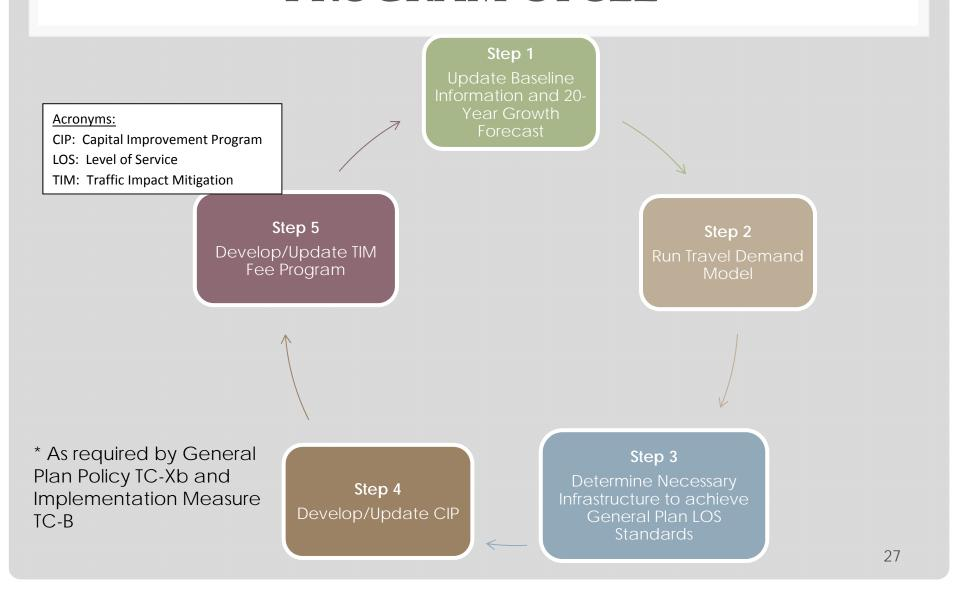
Step 4 Update TIM Fee Program

#### Step 3

Board to provide roadway priorities for Current Year and 5-Year CIP

\* As required by General Plan Policy TC-Xb and Implementation Measures TC-A and TC-B

### 4. MAJOR 5-YEAR CIP AND TIM FEE PROGRAM CYCLE\*



#### 4. THE 2016 CIP BOOK WILL INCLUDE:

West Slope Road/Bridge CIP

Tahoe Environmental Improvement Program (EIP)

Transportation Facilities Improvement Program (TFIP)

Capital Overlay and Rehabilitation Program (CORP)

Airport CIP (ACIP)

### 4. WEST SLOPE ROAD/BRIDGE CIP PROJECT PRIORITIZATION

Safety

Available Funding

**Economic Development** 

Site Limitations


Operational Deficiencies & Capacity

Development Projects' Conditions of Approval

Regulatory Requirements

General Plan Policies (e.g., TC-Xa)

#### 4. 2016 INTERIM CIP BOOK



- Approved by the Board on June 7, 2016
- Provides a work plan for the Transportation Division
- Proposed 2016 CIP book will replace the Interim Book

#### 4. PROPOSED 2016 CIP BOOK



Proposed 2016 Capital Improvement Program

EL DORADO COUNTY
COMMUNITY DEVELOPMENT AGENCY



Projects are identified in current year, 5, 10, and 20-Year timeline

For West Slope Road & Bridge CIP:

- Project list includes TIM Fee and Non-TIM Fee Projects
- Addition of an "Unfunded"
   CIP Project List

#### 4. UNFUNDED CIP PROJECT LIST

#### Roadway Improvements

 White Rock Rd Widening (2 to 4 lanes) –
 Manchester Dr. to Sacramento Co. line

#### Safety/ Operational

 U.S. 50/Camino Area Local Road Improvements – EDC Share

#### Bridge Projects

Bucks Bar Rd
 Bridge
 Replacement

#### Bike & Ped Projects

U.S. 50/El
 Dorado Hills
 Blvd.
 Interchange –
 Pedestrian
 Overcrossing








#### 4. UNFUNDED CIP PROJECT LIST

#### Sources include:

- Projects in the current CIP or TIM Fee programs that are not proposed for funding under the updated TIM Fee program
- Public comments through the project website (www.edcwesternslopeupdate.com)



#### 5. TIM FEE PROGRAM COMPONENTS

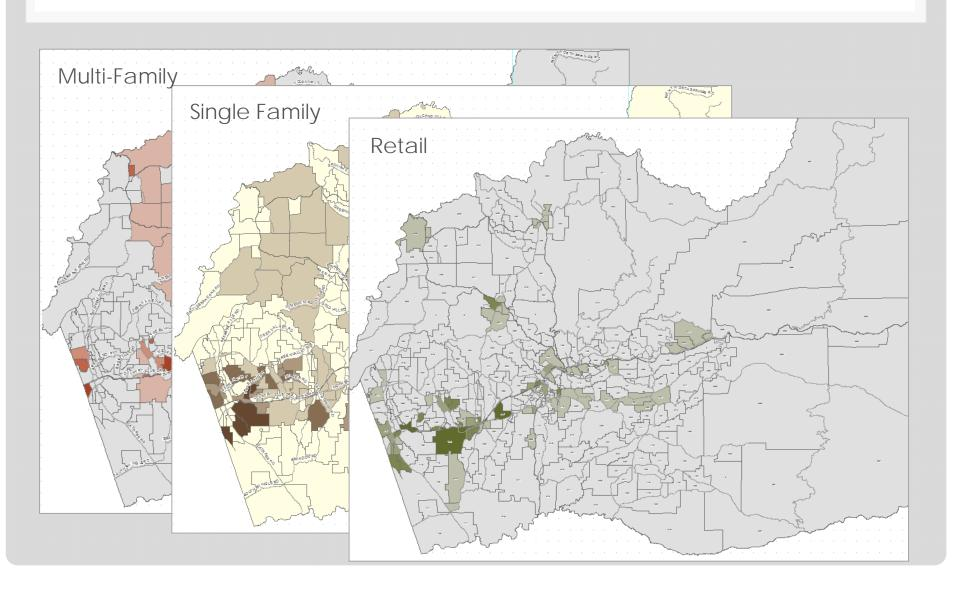
Growth Forecast

Project List

Zones

Land Use Categories

#### 5. 2015 – 2035 GROWTH FORECAST



#### 5. TIM FEE PROJECT LIST

#### Capacity Projects

- Local roadway widening
- Auxiliary lanes
- Interchange improvements
- Parallel capacity projects (e.g., Saratoga Way)

### Reimbursement Obligations

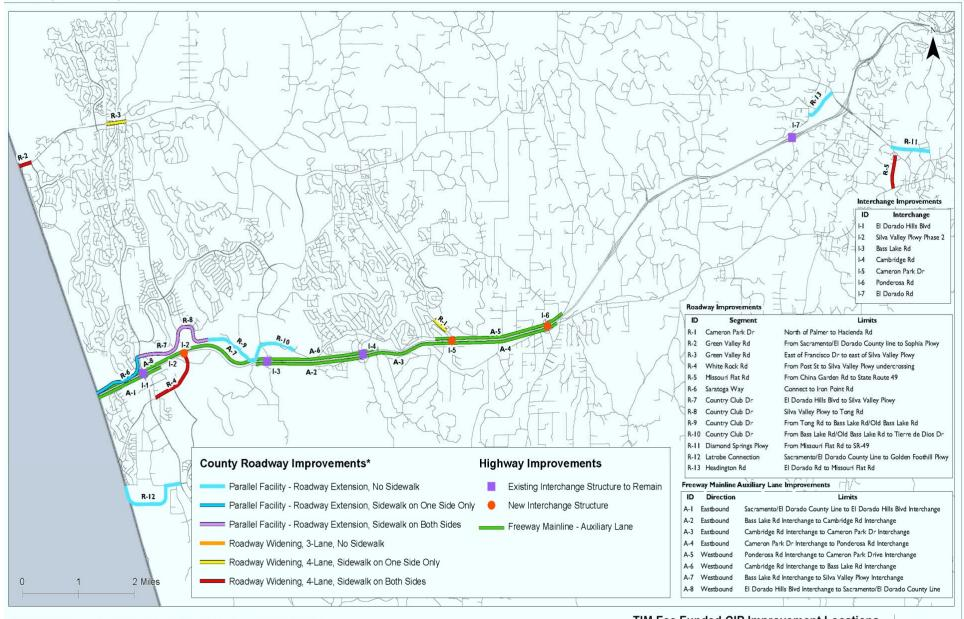
 Constructed projects (e.g., Silva Valley Parkway Interchange)

### Other Program Costs

- Bridge replacement grant match funds
- Intersection improvements
- Transit capital improvements
- Program administration

7666 - West Slope TIM Fee and CIP Update

March 2016



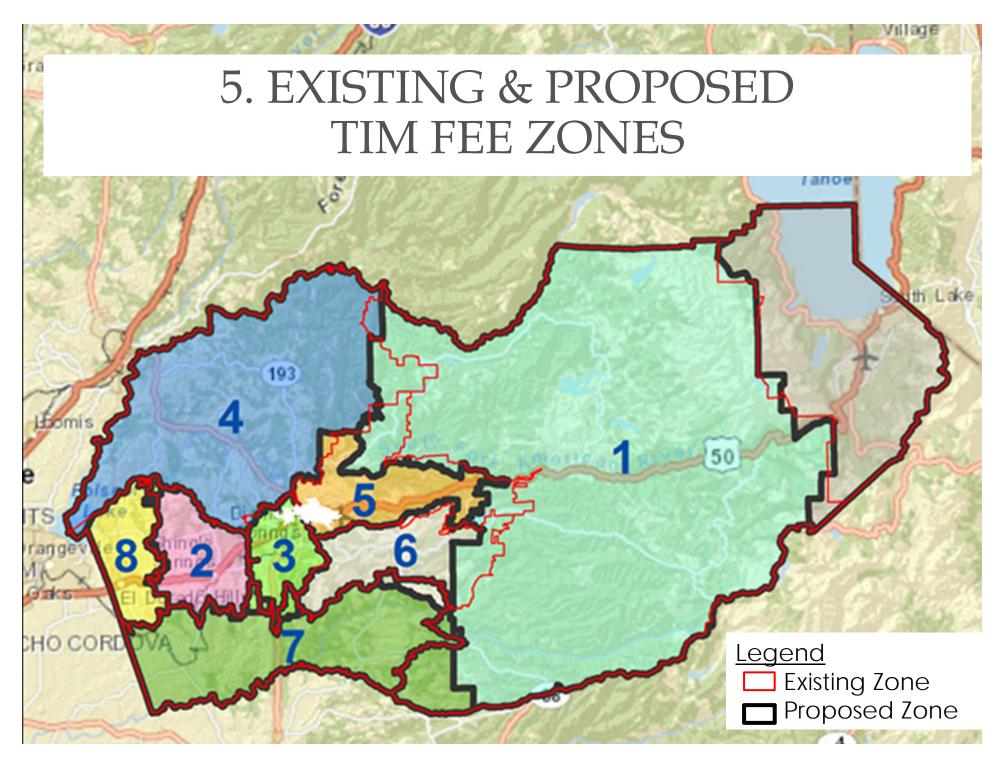
\* Descriptions indicate the portion of the projects included in the TIM Fee Program. The descriptions are not intended to indicate the roadway cross section.

TIM Fee Funded CIP Improvement Locations
West Slope Traffic Impact Mitigation Fee and Capital Improvement Program Update
El Dorado County, CA

Figure **2** 



Coordinate System: NAD 1983 StatePlane California II FIPS 0402 Feet Data Source: Kittelson & Associates, Inc., 2015; El Darado County, 2015.



### 5. LAND USE CATEGORIES

Current	Proposed (no changes)
Single Family	Single Family
Multi-family	Multi-family
Age-restricted Single Family	Age-restricted Single Family
Age-restricted Multi-Family	Age-restricted Multi-Family

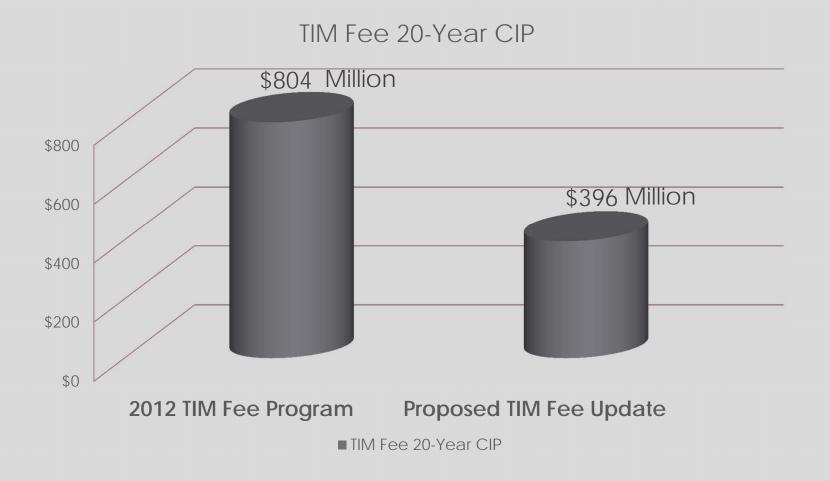




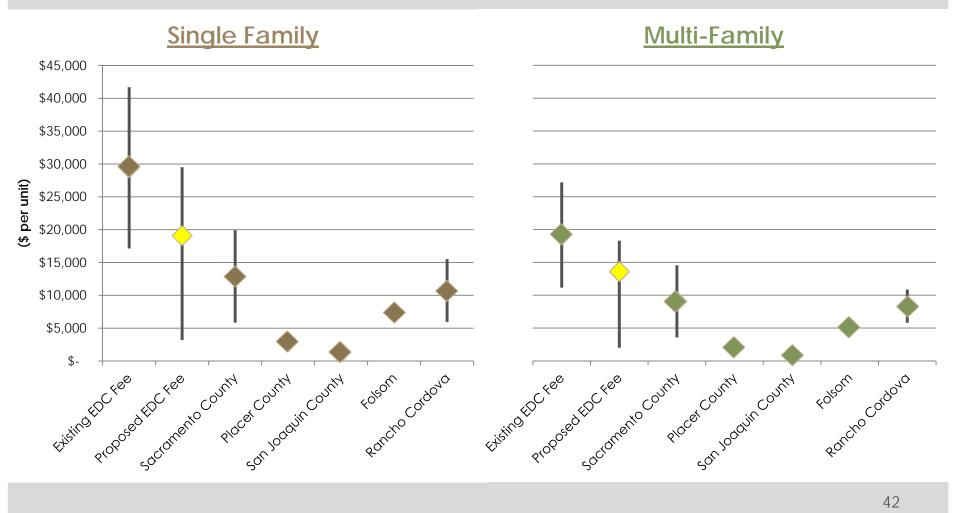
### 5. LAND USE CATEGORIES

Current	Proposed
High Trip Commercial	
General Commercial	Retail / Commercial
Gas Station	
Office	Office
Industrial	Industrial / Warehouse
Warehouse	
Church	Church
Golf Course	(Delete)
Campground	(Delete)
Bed & Breakfast	Hotel / Motel
(None)	Per Trip Fee

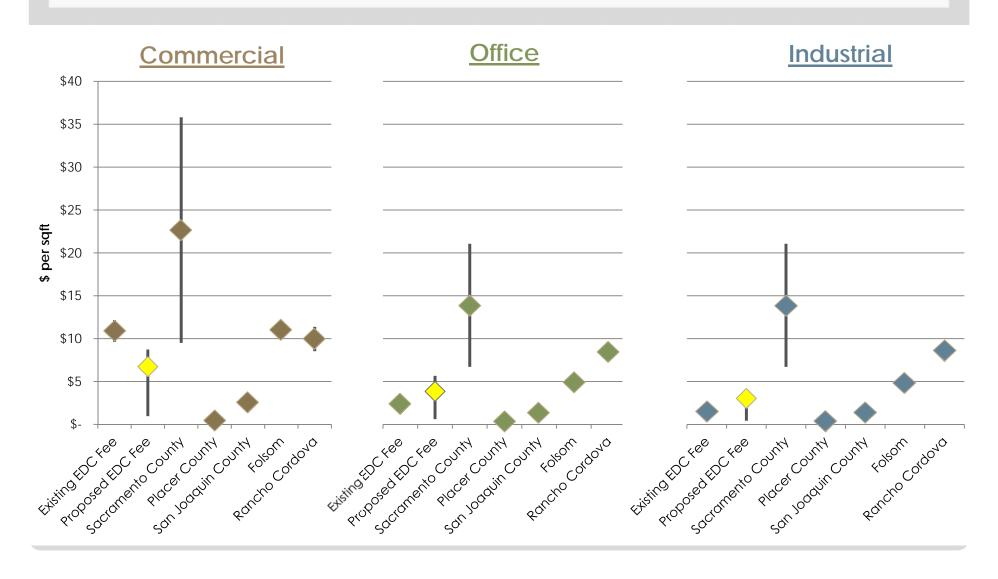
#### 5. REDUCED TIM FEE PROGRAM COST



### 5. PROPOSED TIM FEE RELATIVE TO OTHER JURISDICTIONS



# 5. PROPOSED TIM FEE RELATIVE TO OTHER JURISDICTIONS



## 5. TIM FEE PROGRAM – SUMMARY OF CHANGES

### MINOR UPDATES TO TIM FEE ZONE BOUNDARIES AND LAND USE CATEGORIES:

- Adjust zone boundaries to match model TAZs
- Combine and remove several nonresidential land use categories
- Add a "Per Trip Fee" rate for unusual land uses

### FEE REDUCTIONS ACROSS NEARLY ALL ZONES AND LAND USES:

- Single Family Homes reduced 17% 78%
- General Commercial reduced 16% 88%

\*TIM Administration Manual to be used for program to be administered consistently

44

## 6. AMENDMENT TO COUNTY ORDINANCE CODE

#### TIM Fee Ordinance

- Establishes basic structure.
- Fee schedule will be adopted via Resolution
- Requires a 2<sup>nd</sup> Reading by BOS prior to implementation

### Frontage Improvements Ordinance

- Requires development to construct frontage Improvements and dedicate right of way.
- Requires a 2<sup>nd</sup> Reading by BOS prior to implementation

#### 7. NEXT STEPS

Staff will return to the Board December 13, 2016 - 2<sup>nd</sup> Reading of the Frontage Improvement & TIM Fee Program Ordinance

Staff will return to the Board January/February 2017 - Approval of the TIM Fee Program Administrative Manual

Begin minor update to include revisions related to growth in Folsom, minor TIM Fee Zone boundary adjustments for 2017 TIM Fee Update

Cameron Park Drive Interchange Design Alternatives

#### RECOMMEND BOS APPROVE/ADOPT:

### Consistent with 10/27/16 Planning Commission Recommended Board Actions:

#### **Environmental Certification**

- Resolution Certifying the Environmental Impact Report (EIR) for the Major CIP and TIM Fee Update
- Mitigation Monitoring and Reporting Plan (MMRP)

#### **General Plan Amendments**

3. Resolution Amending the General Plan Transportation and Circulation Element

# RECOMMEND BOS TO APPROVE/ADOPT:

#### 2016 CIP

4. 2016 Capital Improvement Program (CIP) Book

#### TIM Fee Program

- Resolution adopting the TIM Fee Program Nexus Study
- Authorize Auditor-Controller to create new TIM Fee Accounts
- 7. Approve and authorize Chair to sign budget transfer for TIM Fee accounts

# RECOMMEND BOS TO APPROVE/ADOPT:

#### **Amendments to County Ordinance Code**

- 8. Approve 1<sup>st</sup> Reading of Frontage Improvement Ordinance
- 9. Approve 1st Reading of TIM Fee Ordinance
- 10. Waive full reading, by title only and continue the adoption of the Ordinances to December 13, 2016/January 3, 2017

## RECOMMEND BOS TO RECEIVE & FILE:

- 11. Draft TIM Fee Administrative Manual
- 12. Final Outreach Summary Report
- 13. Responses to public comments