

WESTERN SLOPE CIP AND TIM FEE UPDATE

BOARD STUDY SESSION #8

12/6/16

AGENDA

- 1. Background
- 2. Programmatic EIR
- 3. General Plan Amendments
 - 4. 2016 CIP Book
 - 5. TIM Fee Program
- 6. Amendments to the County Ordinance Code
 - 7. Next Steps

RECOMMEND BOARD APPROVE/ADOPT:

Consistent with 10/27/16 Planning Commission Recommended Board Actions:

Environmental Certification

- Resolution Certifying the Environmental Impact Report (EIR) for the Major CIP and TIM Fee Update
- 2. Mitigation Monitoring and Reporting Plan (MMRP)

General Plan Amendments

3. Resolution Amending the General Plan Transportation and Circulation Element

BOS Rcvd 12-6-16

RECOMMEND BOARD TO APPROVE/ADOPT:

2016 CIP

4. 2016 Capital Improvement Program (CIP) Book

TIM Fee Program

- 5. Resolution adopting the TIM Fee Program Nexus Study
- 6. Authorize Auditor-Controller to create new TIM Fee Accounts
- 7. Approve and authorize Chair to sign budget transfer for TIM Fee accounts

RECOMMEND BOARD TO APPROVE/ADOPT:

Amendments to County Ordinance Code

- 8. Approve 1st Reading of Frontage Improvement Ordinance
- 9. Approve 1st Reading of TIM Fee Ordinance
- 10. Waive full reading, by title only and continue the adoption of the Ordinances to December 13, 2016

RECOMMEND BOARD TO RECEIVE & FILE:

- 11. Draft TIM Fee Administrative Manual
- 12. Final Outreach Summary Report
- 13. Responses to public comments

MEASURE E

Measure E did not change:

- LOS standards as stated in General Plan policy TC-Xd
- General Plan Land Use map
- Projected growth based on legally defensible:
 - Average historic growth rate
 - Adopted General Plan Policies and Goals

*Forecasted impacts to the County's road network have not changed, and therefore the proposed CIP project list as presented in April remains unchanged 14-0245 Revised 22M 7 of 53

1. COUNTY DEPARTMENTS INVOLVED IN THE UPDATE

Community Development Agency

- Long Range Planning Division
 - Transportation Division
 - Development Services
 - Administration & Finance

Chief Administrative Office

Economic Development

County Counsel

Auditor/Controller's Office 45 Revised 22M 8 of 53
BOS Royd 12-6-16

1. OTHER AGENCIES INVOLVED IN THE UPDATE

SACOG

Caltrans

El Dorado County Transportation Commission

El Dorado County Transit Authority

City of Folsom

City of Placerville

City of Rancho Cordova

Sacramento County

14-0245 Revised 22M 9 of 53 BOS Rcvd 12-6-16

1. CONSULTANT TEAM







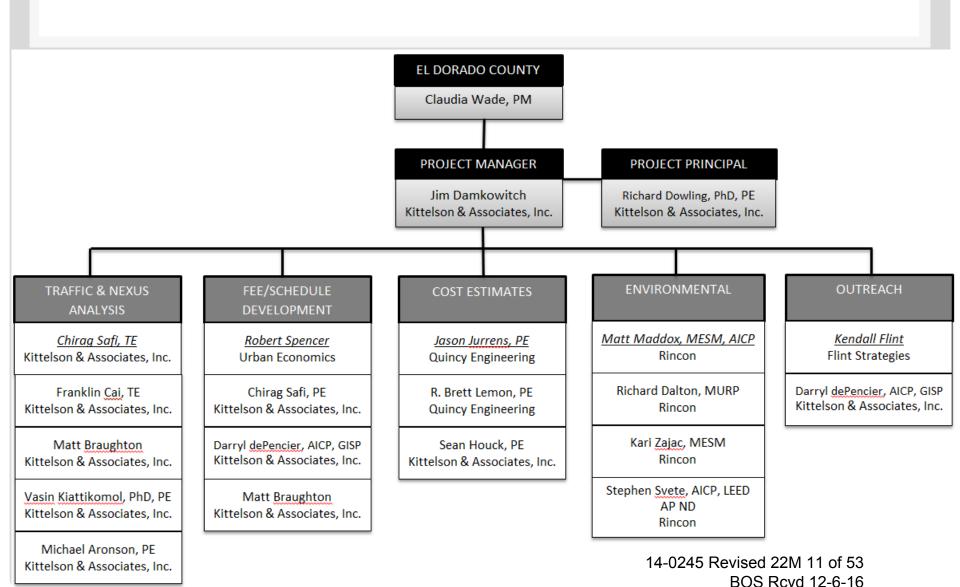
Urban Economics

rincon

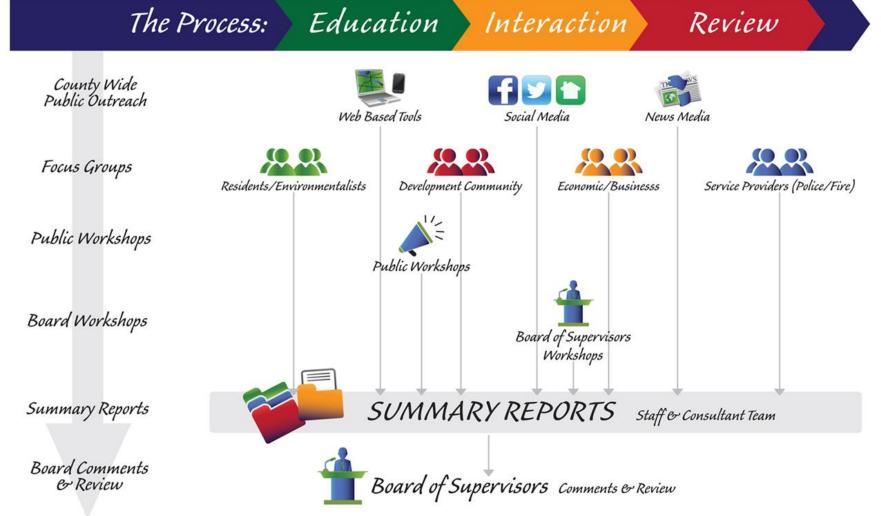
Rincon Consultants, Inc.

Environmental Scientists Planners Engineers

1. THE CONSULTANT TEAM



1. PUBLIC OUTREACH PROCESS



1. PROJECT WEBSITE & COMMUNICATION

- Launched Website in May 2015
- 5,600 individual site visits
- Over 1,300 active users
- 300+ online comments received
- Currently has 1,300 subscribers including all County news media
- Over 21 E-Blasts sent promoting meetings and documents
- 43% click-through rate

EL DORADO COUNTY WESTERN SLOPE UPDATE PROJECT OVERVIEW INTERACTIVE MAP MEETINGS AND WORKSHOPS DOCUMENT LIBRARY CONTACT CONTACT

Western Slope Capital Improvement Plan and Traffic Impact Mitigation Fee Program Updates

Welcome to our project websitel This site was developed to provide the public with easy access to all of the information pertaining to El Dorado County's Major Update to the West Slope Capital Improvement Program and Traffic impact Mitigation Fees. The project area includes the parts of the County that are outside the Tahoe basin, west of Echo Summit. We hope you will participate in this process by signing up for eNews, using our interactive map to help identify existing transportation issues, or by sending us your

What is this project?

This is the major update to the County's West Slope

Public Workshops!

Join us for our first round of workshops!

Wednesday, April 8, 2015 6:30 p.m. - 8:00 p.m. Pleasant Grove Middle School Multi-Purpose Room 2540 Green Valley Road Rescue, CA 95672

Thursday, April 9, 2015 6:30 p.m. to 8:00 p.m. El Dorado County Office of Education 6:767 Green Valley Road Placerville, CA 95667



Subscribe to our mailing list

	*
First Name	
Last Name	

1. FOCUS GROUPS

Recruited 65 people to participate in 5 focus groups:

- 2 Resident Groups
- Economic Development
- Development Interests
- Public Safety and Special Districts



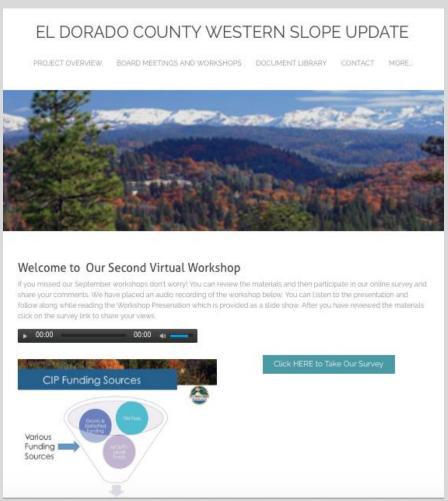
1. FOCUS GROUPS

- Held two rounds of five 2-Hour Sessions (10 total) in May and August
- 90% of participants rated the TIM Fee & CIP development process as "Good" or "Excellent"



1. PUBLIC WORKSHOPS

- Five workshops in 2015 – two in May, two in September, one in December
- Attended by 70+ people in-person
- Viewed by 155 people online



1. RECENT STEPS

On September 20, 2016, the Board:

- Tentatively approved 2016 CIP Book
- Tentatively approved TIM Fee Project List
 & Nexus Report (Scenario 2)
- Conceptually approved and provided authorization to Amend the County Ordinance Code

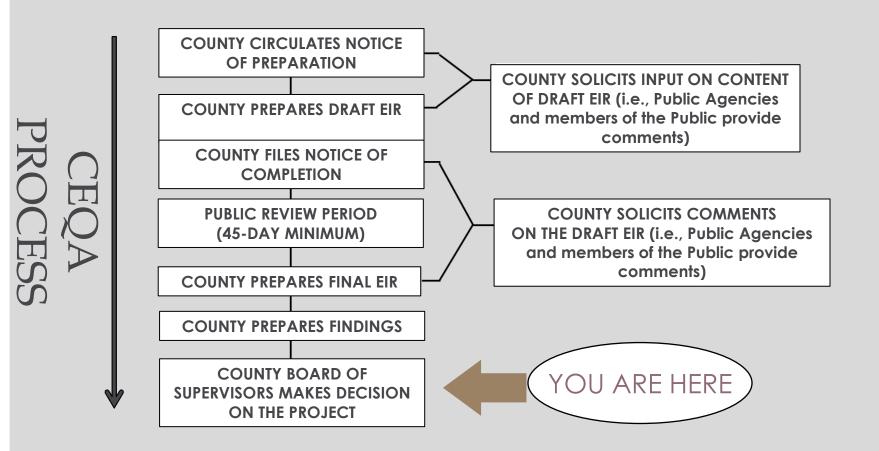
2. ENVIRONMENTAL IMPACT REPORT

California Environmental Quality Act (CEQA) Review Process

Programmatic Environmental Impact Report (EIR)

Consistent with 2005 TIM Fee Update Environmental Review

2. CEQA PROCESS FOR THE CIP & TIM FEE UPDATE



2. ENVIRONMENTAL IMPACT REPORT

Scoping Meeting held on 3/3/16


Comment Period for NOP closed on 3/7/16

Draft Programmatic EIR Released May 19th

Public Review Period:

May 19th - July 5th

Response to Comments and Final EIR released on October 7, 2016



2. ISSUES ANALYZED IN THE EIR

- Aesthetics (Visual Resources)
- Agricultural and Forest Resources
- Air Quality
- Biological Resources
- Cultural Resources
- Geology/Soils
- Greenhouse Gas Emissions
- Hazards/Hazardous Materials

- Hydrology/Water Quality
- Land Use/Planning
- Mineral Resources
- Noise
- Population/Housing
- Public Services/Recreation
- Transportation/Traffic
- Utilities/Service Systems

2. ENVIRONMENTAL IMPACT REPORT

Mitigation Monitoring and Reporting Program

Findings of Environmental Impact Report

Statement of Overriding Considerations

3. GENERAL PLAN AMENDMENT

General Plan Amendment needed for:

Circulation Map (Figure TC-1)

Impact Fee Program Section

Policy TC-1t

Policy TC-1u and Measure TC-V(1)

Policy TC-1y

3. GENERAL PLAN AMENDMENT

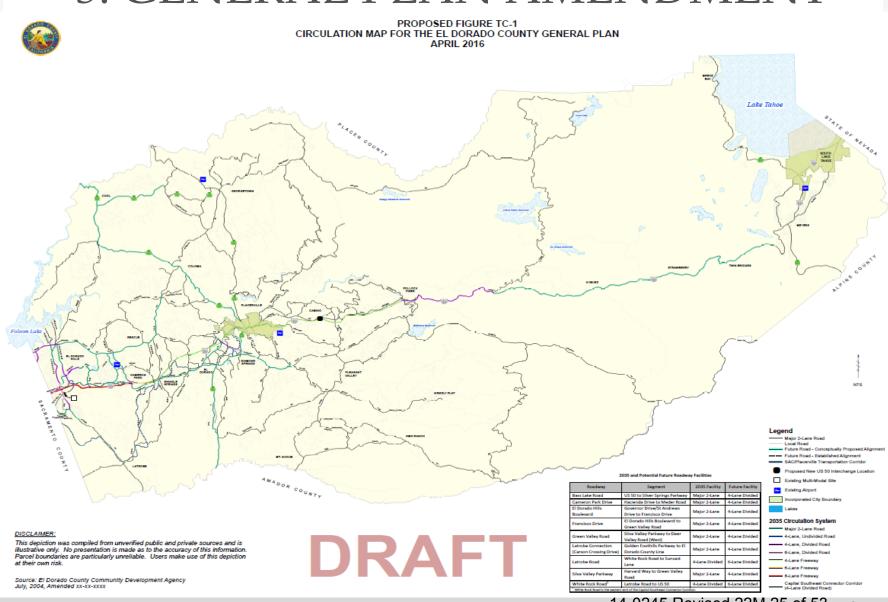
The Major Update to the CIP and TIM Fee Programs has necessitated the following changes to the Transportation and Circulation Element:

Changes to the size of the road needed by 2035 for nine roadway segments

Addition of two roadway segments

Changes to Figure TC-1

3. GENERAL PLAN AMENDMENT



4. <u>ANNUAL</u> CIP AND TIM FEE PROGRAM UPDATE CYCLE*

Acronyms:

CIP: Capital Improvement Program TIM: Traffic Impact Mitigation

Step 1

Review current residential permit activity; research 10-Year housing trends

Step 5Update CIP

Step 4
Update TIM Fee Program

Step 2

Develop 10-Year Permit Forecast for Board Adoption

Step 3

Board to provide roadway priorities for Current Year and 5-Year

* As required by General Plan Policy TC-Xb and Implementation Measures TC-A and TC-B

CIP 14-0245 Revised 22M 26 of 53 BOS Rcvd 12-6-16

4. MAJOR 5-YEAR CIP AND TIM FEE PROGRAM CYCLE*

Acronyms:

CIP: Capital Improvement Program

LOS: Level of Service

TIM: Traffic Impact Mitigation

Step 5

Develop/Update TIM Fee Program

Step 1

Update Baseline Information and 20-Year Growth Forecast

Step 2

Run Travel Demand Model

* As required by General Plan Policy TC-Xb and Implementation Measure TC-B

Step 4

Develop/Update CIP

Step 3

Determine Necessary Infrastructure to achieve General Plan LOS Standards

14-0245 Revised 22M 27 of 53

BOS Rcvd 12-6-16

4. THE 2016 CIP BOOK WILL INCLUDE:

West Slope Road/Bridge CIP

Tahoe Environmental Improvement Program (EIP)

Transportation Facilities Improvement Program (TFIP)

Capital Overlay and Rehabilitation Program (CORP)

Airport CIP (ACIP)

4. WEST SLOPE ROAD/BRIDGE CIP PROJECT PRIORITIZATION

Safety

Available Funding

Economic Development

Site Limitations

Operational Deficiencies & Capacity

Development Projects' Conditions of Approval

Regulatory Requirements

General Plan Policies (e.g., TC-Xa)

4. 2016 INTERIM CIP BOOK



Proposed Interim
2016 Capital Improvement Program

EL DORADO COUNTY
COMMUNITY DEVELOPMENT AGENCY



- Approved by the Board on June 7, 2016
- Provides a work plan for the Transportation Division
- Proposed 2016 CIP book will replace the Interim Book

4. PROPOSED 2016 CIP BOOK



Proposed 2016 Capital Improvement Program Projects are identified in current year, 5, 10, and 20-Year timeline

For West Slope Road & Bridge CIP:

- Project list includes TIM Fee and Non-TIM Fee Projects
- Addition of an "Unfunded"
 CIP Project List

EL DORADO COUNTY
COMMUNITY DEVELOPMENT AGENCY

14-0245 22D 1 of 378



4. UNFUNDED CIP PROJECT LIST

Roadway Improvements

 White Rock Rd Widening (2 to 4 lanes) –
 Manchester Dr. to Sacramento Co. line

Safety/ Operational

 U.S. 50/Camino Area Local Road Improvements – EDC Share

Bridge Projects

Bucks Bar Rd
 Bridge
 Replacement

Bike & Ped Projects

U.S. 50/El
 Dorado Hills
 Blvd.
 Interchange –
 Pedestrian
 Overcrossing








BOS Rcvd 12-6-16

4. UNFUNDED CIP PROJECT LIST

Sources include:

- Projects in the current CIP or TIM Fee programs that are not proposed for funding under the updated TIM Fee program
- Public comments through the project website (www.edcwesternslopeupdate.com)



5. TIM FEE PROGRAM COMPONENTS

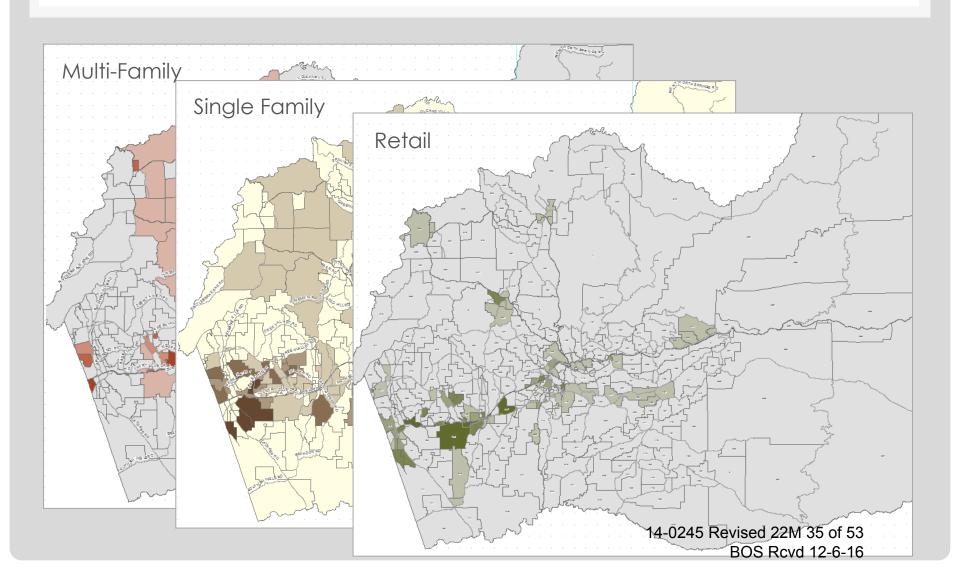
Growth Forecast

Project List

Zones

Land Use Categories

5. 2015 – 2035 GROWTH FORECAST



5. TIM FEE PROJECT LIST

Capacity Projects

- Local roadway widening
- Auxiliary lanes
- Interchange improvements
- Parallel capacity projects (e.g., Saratoga Way)

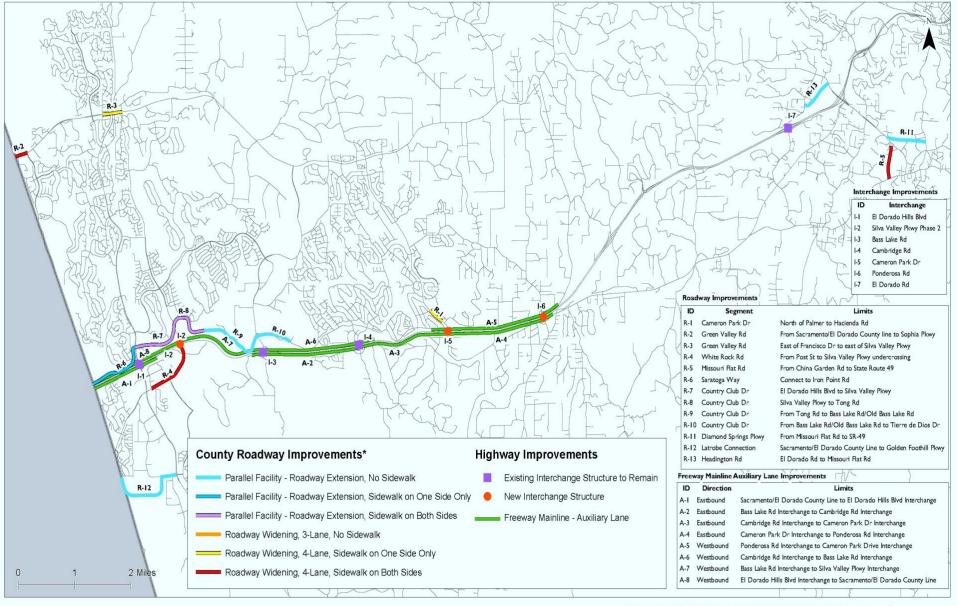
Reimbursement Obligations

 Constructed projects (e.g., Silva Valley Parkway Interchange)

Other Program Costs

- Bridge replacement grant match funds
- Intersection improvements
- Transit capital improvements
- Program administration

7666 - West Slope TIM Fee and CIP Update March 2016



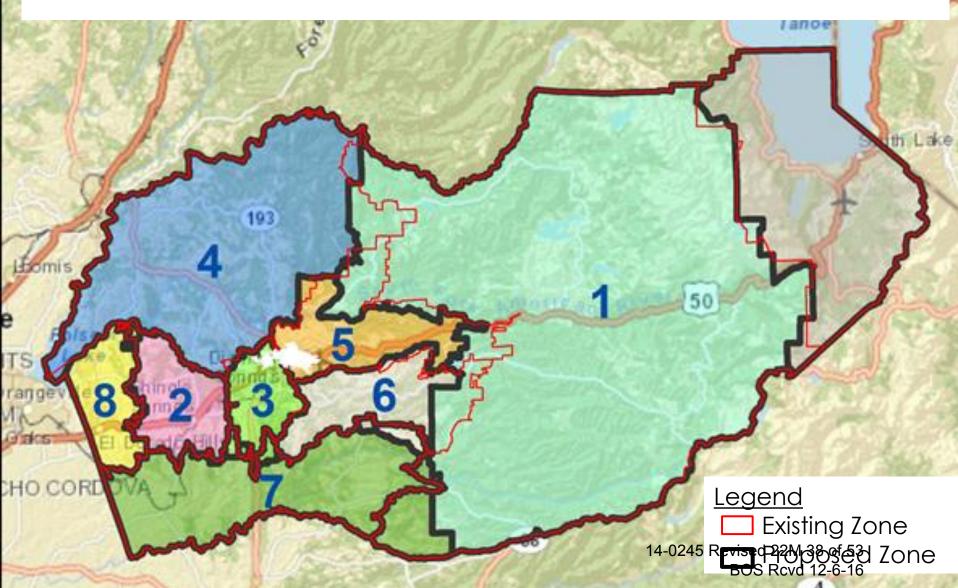
^{*} Descriptions indicate the portion of the projects included in the TIM Fee Program. The descriptions are not intended to indicate the roadway cross section.

TIM Fee Funded CIP Improvement Locations West Slope Traffic Impact Mitigation Fee and Capital Improvement Program Update El Dorado County, CA

Figure

14-0245 Revised 22M 37 of 53

5. EXISTING & PROPOSED TIM FEE ZONES



5. LAND USE CATEGORIES

Current	Proposed (no changes)
Single Family	Single Family
Multi-family	Multi-family
Age-restricted Single Family	Age-restricted Single Family
Age-restricted Multi-Family	Age-restricted Multi-Family

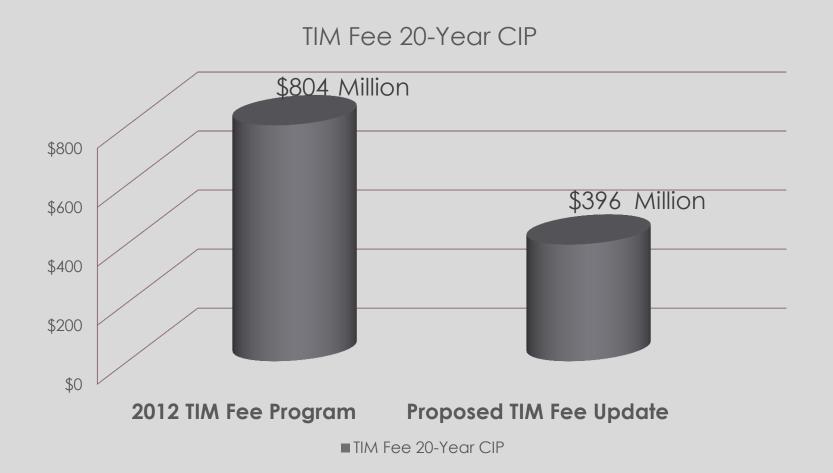




5. LAND USE CATEGORIES

Current	Proposed
High Trip Commercial	
General Commercial	Retail / Commercial
Gas Station	
Office	Office
Industrial	Industrial / Warehouse
Warehouse	
Church	Church
Golf Course	(Delete)
Campground	(Delete)
Bed & Breakfast	Hotel / Motel
(None)	Per Trip Fee

5. REDUCED TIM FEE PROGRAM COST



5. WHY DID TIM FEES GO DOWN?

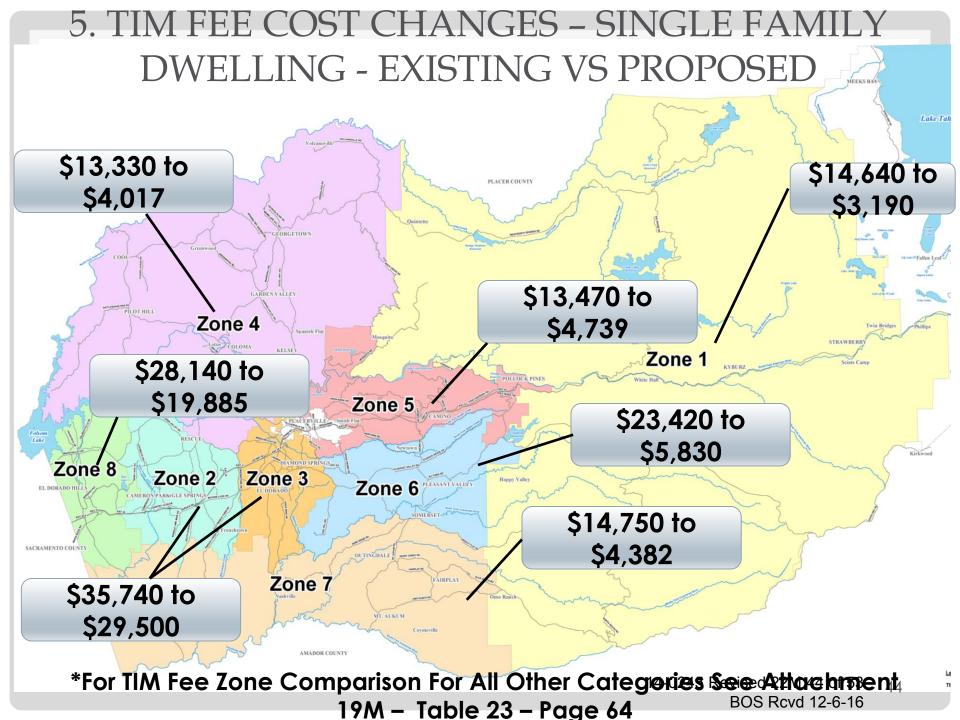
- Decrease in growth rate assumptions
 - ≥3% growth rate → 1% growth rate
 - > Results in less infrastructure required
- Successful TIM Fee Program resulted in completed projects (Over \$320 Million).

AHEAD

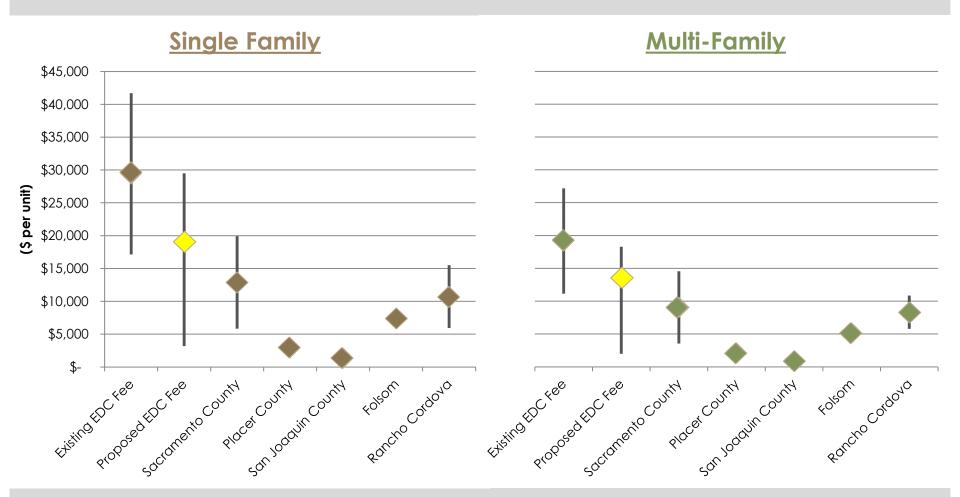
5. PROJECTS NOT INCLUDED THE PROPOSED CIP

- Projects were eliminated from the proposed CIP for the following reasons:
 - Project has been constructed, i.e., US Highway 50 HOV lanes
 - Project is no longer needed in the next 20 years, i.e., Bass Lake Road widening to four lanes from US Highway 50 to Silver Springs Parkway.
 - Project scope change, i.e. Latrobe Connection new arterial now only an intersection fix on existing facility.

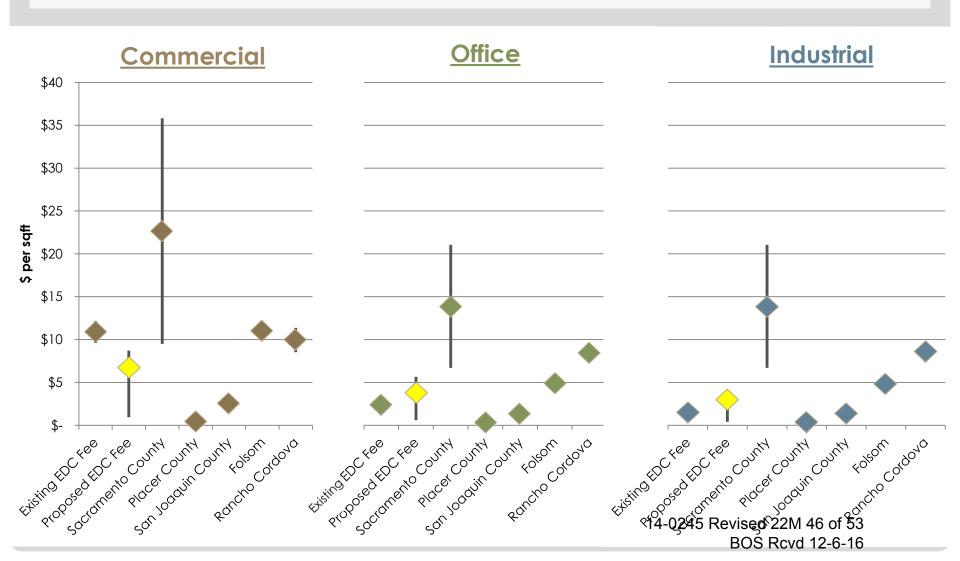
For a complete list of the projects deleted, revised or added to the 2016 CIP see Attachment 9G.



5. PROPOSED TIM FEE RELATIVE TO OTHER JURISDICTIONS



5. PROPOSED TIM FEE RELATIVE TO OTHER JURISDICTIONS



5. TIM FEE PROGRAM – SUMMARY OF CHANGES

MINOR UPDATES TO TIM FEE ZONE BOUNDARIES AND LAND USE CATEGORIES:

- Adjust zone boundaries to match model TAZs
- Combine and remove several nonresidential land use categories
- Add a "Per Trip Fee" rate for unusual land uses

FEE REDUCTIONS ACROSS NEARLY ALL ZONES AND LAND USES:

- Single Family Homes reduced 17% 78%
- General Commercial reduced 16% 88%

*TIM Administration Manual to be used for program to be administered consistently

14-0245 Revised 22M 47 of 53
BOS Royd 12-6-16

6. AMENDMENT TO COUNTY ORDINANCE CODE

TIM Fee Ordinance

- Establishes basic structure.
- Fee schedule will be adopted via Resolution
- Requires a 2nd Reading by BOS prior to implementation

Frontage Improvements Ordinance

- Requires development to construct frontage Improvements and dedicate right of way.
- Requires a 2nd Reading by BOS prior to implementation

7. NEXT STEPS

Staff will return to the Board December 13, 2016 - 2nd Reading of the Frontage Improvement & TIM Fee Program Ordinance

Staff will return to the Board January/February 2017 - Approval of the TIM Fee Program Administrative Manual

Begin minor update to include revisions related to growth in Folsom, minor TIM Fee Zone boundary adjustments for 2017 TIM Fee Update

Cameron Park Drive Interchange Design Alternatives

RECOMMEND BOS APPROVE/ADOPT:

Consistent with 10/27/16 Planning Commission Recommended Board Actions:

Environmental Certification

- Resolution Certifying the Environmental Impact Report (EIR) for the Major CIP and TIM Fee Update
- Mitigation Monitoring and Reporting Plan (MMRP)

General Plan Amendments

3. Resolution Amending the General Plan
Transportation and Circulation Electron 12 6 16

RECOMMEND BOS TO APPROVE/ADOPT:

2016 CIP

4. 2016 Capital Improvement Program (CIP) Book

TIM Fee Program

- Resolution adopting the TIM Fee Program Nexus Study
- Authorize Auditor-Controller to create new TIM Fee Accounts
- 7. Approve and authorize Chair to sign budget transfer for TIM Fee accounts

RECOMMEND BOS TO APPROVE/ADOPT:

Amendments to County Ordinance Code

- 8. Approve 1st Reading of Frontage Improvement Ordinance
- 9. Approve 1st Reading of TIM Fee Ordinance
- 10. Waive full reading, by title only and continue the adoption of the Ordinances to December 13, 2016/January 3, 2017

RECOMMEND BOS TO RECEIVE & FILE:

- 11. Draft TIM Fee Administrative Manual
- 12. Final Outreach Summary Report
- 13. Responses to public comments