•	El Dorado, County Recorder William Schultz Co Recorder Office
RECORDING REQUESTED BY:	DOC- 2016-0047813-00
Board of Supervisors WHEN RECORDED MAIL TO:	Acct 30-EL DORADO CO BOARD OF SUPERVISORS Thursday, OCT 06, 2016 15:25:48 Itl Pd \$0.00 Rcpt # 0001802628 MMP/C1/1-18
Board of Supervisors 330 Fair Lane Placerville, CA 95667	<pre>}</pre>

SPACE ABOVE THIS LINE RESERVED FOR RECORDER'S USE

TITLE (S)

RESOLUTION 157-2016 OF THE BOARD OF SUPERVISORS OF THE COUNTY OF EL DORADO

RESOLUTION TO ACCEPT IRREVOCABLE OFFER OF DEDICATION NO. 16-0009 Assessor's Parcel Number 051-250-46



RESOLUTION NO. 157-2016

OF THE BOARD OF SUPERVISORS OF THE COUNTY OF EL DORADO

Resolution to Accept Irrevocable Offer of Dedication No. 16-0009 Assessor's Parcel Number 051-250-46

WHEREAS, the authority to invoke the process of dedicating an easement over, under and/or across property by the County is established under Section 7050 of the California Government Code and Section 66475 of the Subdivision Map Act; and

WHEREAS, the authority to accept right of way, road, slope, drainage, and public utilities easements by the County, at its discretion, is established under Section 7050 of the California Government Code and Section 66477.1 of the Subdivision Map Act; and

WHEREAS, on December 1, 2009, GGV Missouri Flat, LLC, a California Limited Liability Company, executed an Irrevocable Offer of Dedication ("Offer") to the County of El Dorado for a public service easement; slope and drainage easement; along with a slope and drainage, and traffic signal appurtenances easement located along the proposed Diamond Springs Parkway, Attachment 1 hereto; and

WHEREAS, on May 25, 2010, the County of El Dorado Board of Supervisors signed the Consent to Making of Irrevocable Offer of Dedication; and

WHEREAS, said public service easement; slope and drainage easement; along with a slope and drainage, and traffic signal appurtenances easement are described in Exhibit A, and depicted in Exhibit B, attached to said Offer; and

WHEREAS, said Offer shall remain in effect and run with the land until such time as the County of El Dorado Board of Supervisors accepts said Offer; and

WHEREAS, the County of El Dorado Board of Supervisors has determined that it is in the public's best interest to accept siad Offer at this time.

NOW, THEREFORE, BE IT RESOLVED, that the County of El Dorado Board of Supervisors does hereby accept the Irrevocable Offcer of Dedication attached hereto and further consents to the recordation fo this Resolution.

PASSED AND ADOPTED by the Board of Supervisors of the County of El Dorado at a regular meeting of said Board, held the 27th day of September, 2016, by the following vote of said Board:

Attest: James S. Mitrisin Clerk of the Board of Supervisors

e Board of Supervisors

Ayes: Ranalli, Veerkamp, Mikulaco, Frentzen, Novasel Noes: None Absent: None

Shiva Frentzen, Vice-Chair, Board of Supervisors

05/27/2010,20100023370

RECORDING REQUESTED BY AND WHEN RECORDED RETURN TO:

County of El Dorado Board of Supervisors 330 Fair Lane Placerville, CA 95667

APN 051-250-46 For: Easements

Above section for Recorder's use

CONSENT TO MAKING OF IRREVOCABLE OFFER OF DEDICATION (Government Code §7050)

Pursuant to California Government Code section 7050, the County of El Dorado hereby consents to the making of the attached Irrevocable Offer of Dedication dated December 1, 2009 from GGV Missouri Flat, LLC, a California limited liability company (Grantor), to the County of El Dorado, a political subdivision of the State of California (Grantee) and to the recordation thereof by its duly authorized officer.

Dated this 25 th day of _____ , 2010.

COUNTY OF EL DORADO

Date: 5-25-10

By: Capping J. Hutter

By: Vice Chairman of the Board R Board of Supervisors

Raymond J. Nutting

ATTEST:

Suzanne Allen de Sanchez Clerk of the Board of Supervisors

RECORDING REQUESTED BY AND WHEN RECORDED RETURN TO:

Irrevocable Offer of Dedication

This Irrevocable Offer of Dedication, dated for reference purposes <u>December</u> 2009, is made by <u>GGV Missouri Flat, LLC, a California limited liability company</u> ("Landowner") the owner in fee of that certain real property located in El Dorado County, California (the "County") commonly known as <u>APN 051-250-46</u>, CA, and more particularly described in Exhibit "A" (the "Property"), attached hereto and incorporated herein by this reference.

Recitals

Whereas, the County is in the process of completing environmental review of, and designing and engineering, a new roadway to be known as the Diamond Springs Parkway (the "Parkway") which will connect Missouri Flat Road to Highway 49; and

Whereas, the studied alternative alignments of Parkway, although not fully designed, are anticipated to be constructed on an alignment which would require right of way through or along the boundary of the Property; and

Whereas, the County is seeking certainty in the ability to acquire the necessary right of way through the Property in accordance with the proposed plans and Landowner is willing to provide such assurance for a defined period of fifteen years through this irrevocable offer of dedication; and

Whereas, Landowner understands and agrees that it is in Landowner's best interest that the Parkway be constructed providing Landowner with frontage on a major County road and based on such consideration Landowner is willing to convey the portion of the Property associated with this irrevocable offer of dedication to County without charge. This Irrevocable Offer of Dedication is given in conjunction with the Funding Agreement for Diamond Springs Parkway Design and Environmental Costs. Nothing by way of this dedication to County for purpose of construction of the Parkway herein shall be deemed to preclude the County from imposing conditions of approval inclusive of additional dedication necessary to mitigate impacts in conjunction with the future development of Landowner's Property.

Now therefore, in consideration of the foregoing facts, Landowner declares as follows:

I, GGV Missouri Flat, LLC, a California limited liability company, 1. Landowner do hereby make this irrevocable offer of dedication to the County of El Dorado, a political subdivision of the State of California, of that property, in fee, more particularly described in the attached Exhibit "B" for a road and appurtenant easements and right of way inclusive of public utilities easements for all public purposes, and slope and maintenance easements, as depicted in Exhibit "B", attached hereto and incorporated by this reference. The area depicted in Exhibit "B" is not based on a final design of the Parkway and Landowner hereby acknowledges and agrees that the precise alignment determined by the County may change upon completion of the design and engineering of the Parkway, provided however, the final right of way area and all associated easements shall not be more than that depicted in Exhibit "B". At such time as the County accepts this irrevocable offer of dedication, the resolution of the County accepting the dedication will contain the final description of the right of way area, and any excess right-of-way not necessary for the Parkway shall be vacated back to Landowner in accordance with California Government Code section 7050.

2. During the term of the offer, County may accept the irrevocable offer of dedication made herein at such time as the County, after completion of all necessary environmental and engineering studies, and through action of its Board of Supervisors, has adopted the final alignment of the Parkway. In the event that County does not accept the irrevocable offer of dedication within fifteen years of the date this offer is recorded, then County shall vacate the offer in accordance with California Government Code section 7050.

3. Landowner makes no claim and waives any right to compensation for the conveyance of property as described in Exhibit "B".

4. Landowner shall cooperate with the County and will execute any subsequent agreements or documents that may be necessary to effectuate this irrevocable offer of dedication and its acceptance by County.

5. This irrevocable offer of dedication shall be recorded in the official records of El Dorado County and shall inure to the benefit of and be binding on the heirs,

10/26/09

Final

successors, assigns, and personal representatives of Landowner in accordance with the terms of this Agreement.

Landowner: GGV Missouri Flat, LLC, a California limited liability company

By: Granite Land Company a California Corporation It's Managing Member

Scott D. Wolcott President Date: 12-1-09

ACKNOWLEDGEMENT

)

)))

State of California County of El Dorado

On <u>12</u> <u>101</u>, 2009, before me, <u>Desired Holborg</u> Notary, public <u>Scott D. wolcott</u> who proved to me on the basis of satisfactory evidence to be the person(s) whose name(s) is/are subscribed to the within instrument and acknowledged to me that he/she/they executed the same in his/her/their authorized capacity(jes), and that by his/her/their signature(s) on the instrument the person(s), or the entity upon behalf of which the person(s) acted, executed the instrument.

I certify under PENALTY OF PERJURY under the laws of the State of California that the foregoing paragraph is true and correct.

WITNESS my hand and official seal.

Signature (Seal)



EXHIBIT A

All that certain real property in the State of California, County of El Dorado, Unincorporated Area, and is described as follows:

Parcel A, as shown on that certain Parcel Map filed February 23, 1998 in the office of the County Recorder of said County in Book 46 of Parcel Maps, Page 95, and amended by Certificate of Correction recorded August 31, 1998, Document No. 1998-0049943-00.

APN: 051-250-46

EXHIBIT B

This Exhibit B and the attachments hereto consist of the following legal descriptions and depictions, individually identified below and as shown in the Exhibit B-1, B-2, B-3 and B-4 attached thereto, collectively represent the land rights which are being conveyed by the Landowner(s) to the County.

- Public Service Easement- A public service easement, for any and all public purposes, over, under and across a portion of the subject property, as described in the Exhibit B-1 (a) and depicted on Exhibit B-1 (b), attached hereto.
- 2. Slope and Drainage Easement- A slope and drainage easement for slope construction and maintenance of drainage facilities together with any and all appurtenances appertaining thereto, to points five feet beyond top of cut slopes and toe of fill slopes, over, under, upon and across a portion of the subject property, as described in the Exhibit B-2 (a) and depicted on Exhibit B-2 (b), attached hereto.
- 3. Slope and Drainage, and Traffic Signal Appurtenance Easement- A slope and drainage easement for slope construction and maintenance of drainage facilities together with any and all appurtenances appertaining thereto, to points five feet beyond top of cut slopes and toe of fill slopes, over, under, upon and across a portion of the subject property, and a traffic signal appurtenance easement for the purpose of constructing, building, laying, patrolling, repairing, replacing, maintaining, and removing thereon certain appurtenances, including such repairs, replacements and removals as may from time to time be required, as described in the Exhibit B-3 (a) and depicted on Exhibit B-3 (b), attached hereto.
- 4. Temporary Construction and Access Easement- A temporary construction easement, including the right of the Grantee or its agents, employees and contractors, the right of ingress and egress as may be reasonably necessary for construction purposes, inclusive of such repairs, replacements, and removals as may from time to time be required as well as for other purposes incidental to the construction of the project, including any staging, stockpiling, and parking of construction vehicles or equipment, or any temporary roadways to serve as detours during construction of the primary roadways. This temporary construction easement shall not be revoked and shall not expire until the recordation of the Notice of Completion of the Project. Included within this temporary construction easement is the right of ingress and egress of Grantee, its agents, employees, and contractors for warranty repairs and the correction. This right during the one-year warranty period survives the expiration of the

temporary easement. The location of the temporary construction easement is as described in the Exhibit B-4 (a) and depicted on Exhibit B-4 (b), attached hereto.

.

Exhibit 'B-1 (a)' Legal Description Irrevocable Offer of Dedication Public Service Easement

All that real property situate in the County of El Dorado, State of California and lying within the Southwest One-Quarter of Section 19, Township 10 North, Range 11 East, M.D.M., being a portion of Parcel 'A', as shown on that certain Parcel Map filed in the office of the County Recorder of El Dorado County in Book 46 of Parcel Maps, Page 95 and being more particularly described as follows:

Commencing at the Northwest corner of said Parcel 'A'; thence along the Northeasterly line of said Parcel 'A', South 30°56'46" East, 24.72 feet to the Point of Beginning; thence continuing along said Northeasterly line, South 30°56'46" East, 6.25 feet to a point hereinafter refered to as Point 'A'; thence leaving said Northeasterly line, North 84°02'49" West, 10.06 feet to a point on the Westerly line of said Parcel 'A'; thence along said Westerly line, North 13°04'20" West, 5.29 feet; thence leaving said Westerly line South 84°02'49' East, 8.03 feet to the Point of Beginning, containing 0.001 acres, more or less.

TOGETHER WITH:

Commencing at the aforementioned Point 'A'; thence along the Northeasterly line of said Parcel 'A', South 30°56'46" East, 141.30 feet to the Point of Beginning; thence continuing along said Northeasterly line, South 30°56'46" East, 6.25 feet; thence leaving said Northeasterly line, North 84°02'49" West, 62.44 feet to a point on the Westerly line of said Parcel 'A'; thence along said Westerly line and the arc of a curve, concave to the West, having a radius of 594.91 feet, the chord of which bears North 06°28'42" West, 5.12 feet; thence leaving said Westerly line South 84°02'49" East, 59.79 feet to the Point of Beginning, containing 0.007 acres, more or less.

See Exhibit 'B-1 (b)' attached hereto and made a part of this description.

The Basis of Bearings for this description is grid North, California Coordinate System, Zone II, NAD 83 (Epoch 2004.69), based on GPS observations of NGS monuments "HPGN D CA 03 DM", "El Dorado" and "Airport". All distances are grid distances. Multiply grid distances by 1.000145 to obtain ground distances.

End of Description

Prepared by CTA Engineering & Surveying under the direct supervision of the undersigned.

A. Heeney, PLS 5914

11-23-09

A.P.N. 051-250-46



Page 1 of 1

F:\0-CTA OFFICE\09-001-001 Diamond Springs Parkway for EL Dorado Cty DOT\Word\Miscellaneous\2009\Legal Descriptions\051-250-46-PSE.doc

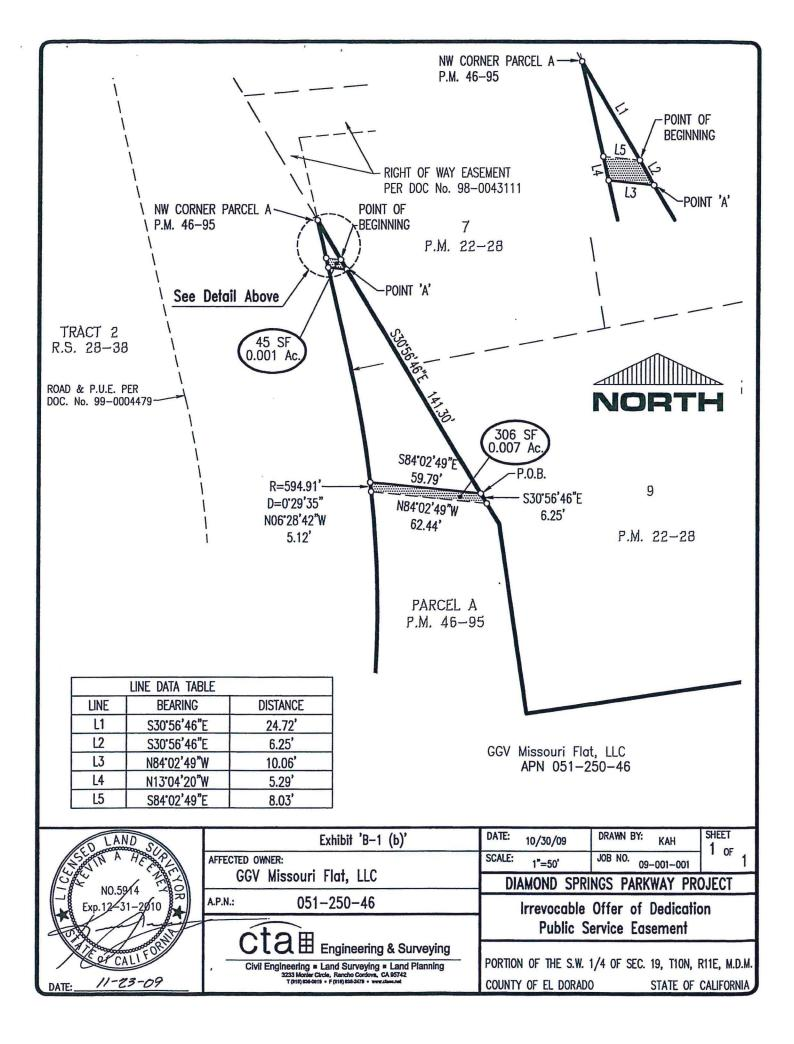


Exhibit 'B-2 (a)' Legal Description Irrevocable Offer of Dedication Slope and Drainage Easement

All that real property situate in the County of El Dorado, State of California and lying within the Southwest One-Quarter of Section 19, Township 10 North, Range 11 East, M.D.M., being a portion of Parcel 'A', as shown on that certain Parcel Map filed in the office of the County Recorder of El Dorado County in Book 46 of Parcel Maps, Page 95 and being more particularly described as follows:

Beginning at the Northwest corner of said Parcel 'A'; thence along the Northeasterly line of said Parcel 'A', South 30°56'46" East, 24.72 feet to a point hereinafter referred to as Point 'A'; thence leaving said Northeasterly line, North 84°02'49" West, 8.03 feet to a point on the Westerly line of said Parcel 'A'; thence along said Westerly line, North 13°04'20" West, 20.91 feet to the Point of Beginning, containing 0.002 acres, more or less.

TOGETHER WITH:

Commencing at the aforementioned Point 'A'; thence along the Northeasterly line of said Parcel 'A', South 30°56'46" East, 153.81 feet to the Point of Beginning; thence continuing along said Northeasterly line, South 30°56'46" East, 12.96 feet; thence South 08°08'28" East, 24.48 feet; thence leaving said Northeasterly line, North 82°52'14" West, 64.94 feet; thence South 51°05'13" West, 6.28 feet to a point on the Westerly line of said Parcel 'A'; thence along said Westerly line and the arc of a curve, concave to the West, having a radius of 594.91 feet, the chord of which bears North 04°24'35" West, 37.83 feet; thence leaving said Westerly line, South 84°02'49" East, 62.44 feet to the Point of Beginning, containing, 0.052 acres, more or less.

See Exhibit 'B-2 (b)' attached hereto and made a part of this description.

The Basis of Bearings for this description is grid North, California Coordinate System, Zone II, NAD 83 (Epoch 2004.69), based on GPS observations of NGS monuments "HPGN D CA 03 DM", "El Dorado" and "Airport". All distances are grid distances. Multiply grid distances by 1.000145 to obtain ground distances.

End of Description

Prepared by CTA Engineering & Surveying under the direct supervision of the undersigned.

A. Heeney, PLS 5914 Kev 11-23-09 Dated:

A.P.N. 051-250-46



Page 1 of 1

F:\0-CTA OFFICE\09-001-001 Diamond Springs Parkway for EL Dorado Cty DOT\Word\Miscellaneous\2009\Legal Descriptions\051-250-46-SLP.doc

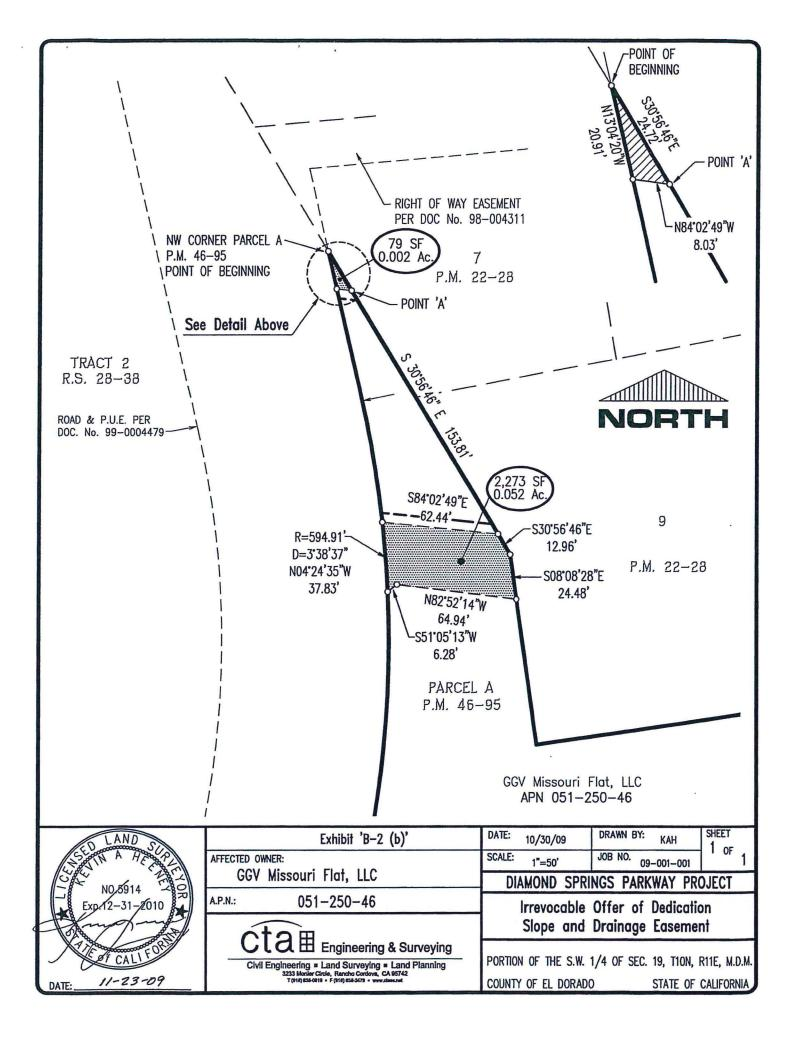


Exhibit 'B-3 (a)' Legal Description Irrevocable Offer of Dedication Slope and Drainage, and Traffic Signal Appurtenances Easement

All that real property situate in the County of El Dorado, State of California and lying within the Southwest One-Quarter of Section 19, Township 10 North, Range 11 East, M.D.M., being a portion of Parcel 'A', as shown on that certain Parcel Map filed in the office of the County Recorder of El Dorado County in Book 46 of Parcel Maps, Page 95 and being more particularly described as follows:

Commencing at the Northwest corner of said Parcel 'A'; thence along the Northeasterly line of said Parcel 'A', South 30°56'46" East, 172.28 feet; thence leaving said Northeasterly line, North 84°02'49" West, 17.93 feet to the Point of Beginning; thence South 11°41'45" West, 250.63 feet; thence North 78°18'15" West, 14.04 feet to a point on the Westerly line of said Parcel 'A'; thence along said Westerly line and the arc of a curve, concave to the West, having a radius of 594.91 feet, the chord of which bears North 05°18'17" East, 247.98 feet; thence leaving said Westerly line, South 84°02'49" East, 41.86 feet to the Point of Beginning, containing 0.110 acres, more or less.

See Exhibit 'B-3 (b)' attached hereto and made a part of this description.

The Basis of Bearings for this description is grid North, California Coordinate System, Zone II, NAD 83 (Epoch 2004.69), based on GPS observations of NGS monuments "HPGN D CA 03 DM", "El Dorado" and "Airport". All distances are grid distances. Multiply grid distances by 1.000145 to obtain ground distances.

End of Description

Prepared by CTA Engineering & Surveying under the direct supervision of the undersigned.

Heénev. 23-09 Dated

A.P.N. 051-250-46



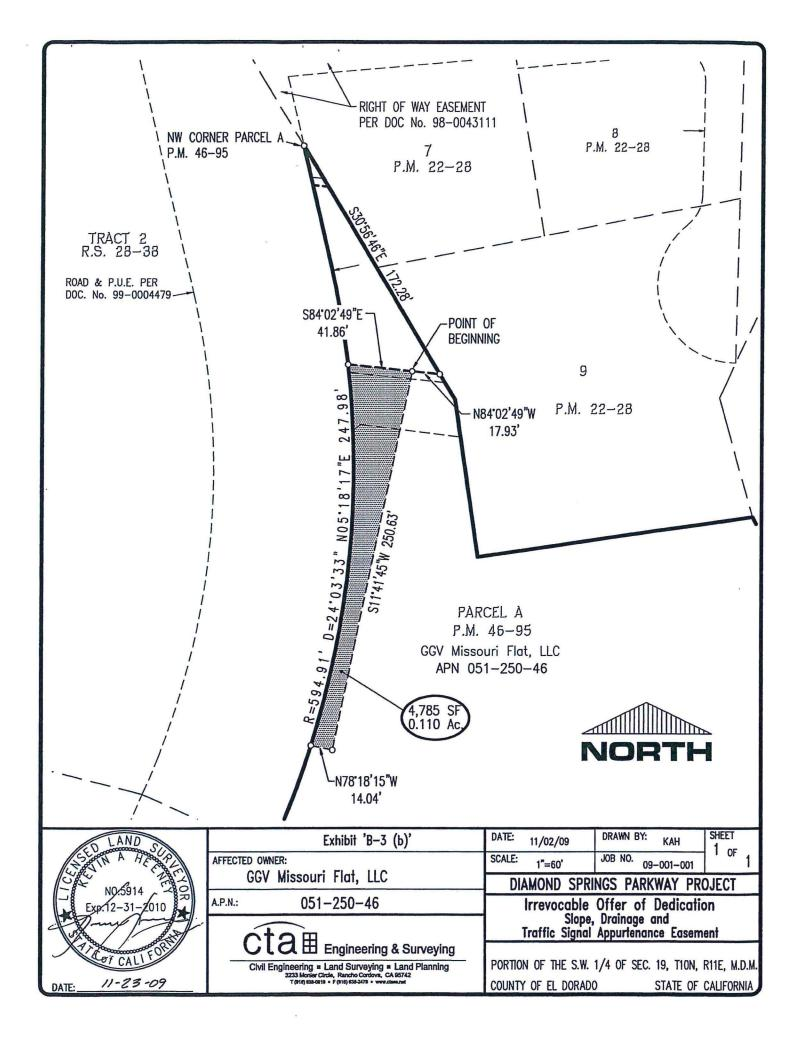


Exhibit 'B-4 (a)' **Legal Description Irrevocable Offer of Dedication Temporary Construction and Access Easement**

All that real property situate in the County of El Dorado, State of California and lying within the Southwest One-Ouarter of Section 19, Township 10 North, Range 11 East, M.D.M., being a portion of Parcel 'A', as shown on that certain Parcel Map filed in the office of the County Recorder of El Dorado County in Book 46 of Parcel Maps, Page 95 and being more particularly described as follows:

Beginning at the Northeast corner of said Parcel 'A'; thence along the Northerly line of said Parcel 'A', South 81°41'04" West, 180.83 feet; thence North 08°08'28" West, 78.90 feet; thence leaving said Northerly line, North 82°52'14" West, 64.94 feet; thence South 51°05'13" West, 6.28 feet to a point on the Westerly line of said Parcel 'A'; thence along said Westerly line and the arc of a curve, concave to the West, having a radius of 594.91 feet, the chord of which bears South 10°53'46" West, 277.44 feet; thence along the arc of a curve to the left, having a radius of 704.90 feet, the chord of which bears South 17°07'20" West, 178.13 feet; thence leaving said Westerly line, South 53°05'19" East, 119.89 to an angle point in the Southeasterly line of said Parcel 'A'; thence along said Southeasterly line the following six (6) courses:

- 1. North 64°48'34" East, 109.90 feet; thence
- 2. North 18°46'32" West, 40.99 feet; thence
- 3. North 60°13'10" East, 215.64 feet; thence
- 4. North 83°28'24" East, 98.99 feet; thence
- 5. North 36°28'24" East, 34.99 feet; thence
- 6. North 28°42'56" West, 258.29 feet to the Point of Beginning, containing 3.082 acres, more or less.

See Exhibit 'B-4 (b)' attached hereto and made a part of this description.

The Basis of Bearings for this description is grid North, California Coordinate System, Zone II, NAD 83 (Epoch 2004.69), based on GPS observations of NGS monuments "HPGN D CA 03 DM", "El Dorado" and "Airport". All distances are grid distances. Multiply grid distances by 1.000145 to obtain ground distances.

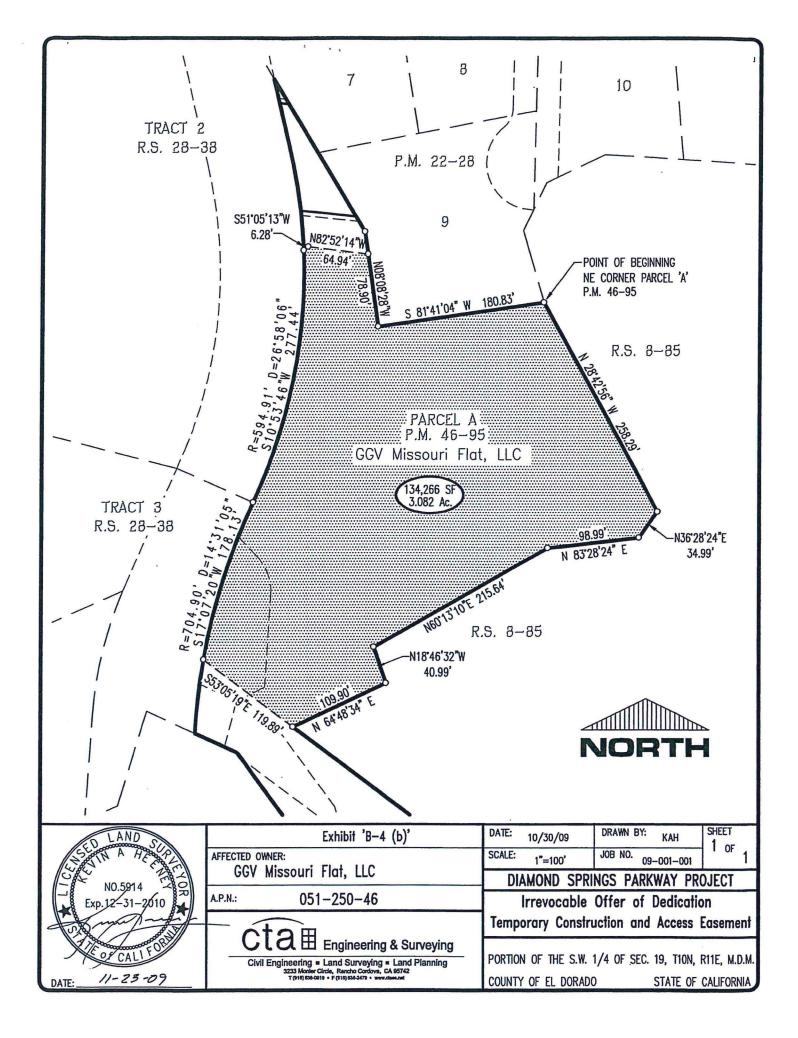
End of Description

Prepared by CTA Engineering & Surveying under the direct supervision of the undersigned.

in A. Heeney, PLS 5914

Dated: 11-23-09 A.P.N. 051-250-46





RECORDING REQUESTED BY AND WHEN RECORDED RETURN TO:

• •

County of El Dorado Board of Supervisors 330 Fair Lane Placerville, CA 95667

APN: 051-250-46 Seller: GGV Missouri Flat, LLC, a California Limited Liability Company Project: Diamond Springs Parkway - Phase 1B, Project 72334

CERTIFICATE OF ACCEPTANCE

This is to certify that the interest in real property conveyed by the Irrevocable Offer of Dedication, dated December 1, 2009 to the County of El Dorado, a political subdivision of the State of California, from GGV Missouri Flat, LLC, a California Limited Liability Company, is hereby accepted by order of the Board of Supervisors of the County of El Dorado on May 25, 2010 and the grantees consent to the recordation thereof by its duly authorized officer.

APN: 051-250-46

Dated this <u>27</u> day of <u>Sept-</u> , 20/6.

COUNTY OF EL DORADO

By:

Shiva Frentzen, Vice-Chair Board of Supervisors

ATTEST:

James S. Mitrisin Clerk of the Board of Supervisors

Halana By: **Deputy Clerk**