Road Maintenance Program Update

Community Development Agency Transportation Division

May 17, 2016

Legistar 14-0228



Presentation Objectives

1	Projects Completed/Remaining - FY 15/16
2	Carryover of Tribal Funds
3	Planned Projects – FY 16/17

14-0228 Revised 4A 2 of 23 BOS Rcvd 5-13-16

Areas of Responsibility



Highlights of Completed Projects FY 15/16

Rehabilitation

• Chip Seal – 64 Miles

Slurry Seal – 13 Miles



14-0228 Revised 4A 4 of 23 BOS Rcvd 5-13-16

Highlights of Completed Projects FY 15/16

- Storm Related Cleanup and Repairs
- After Hours
 Emergency Calls
- Brushing Projects with CalFire Crew

• Dirt Road Maintenance



Brushing Projects



Goldridge Trail - Before



Onyx Trail - Before



Goldridge Trail - After





Highlights of Completed Projects FY 15/16

 Repairs –
 White Meadow Rd and Wentworth Springs Rd

 Culvert Replacement -Deer Valley Rd



14-0228 Revised 4A 7 of 23 BOS Rcvd 5-13-16

Projects Planned for Remainder FY 15/16

- Public Maintenance Requests
- Rehabilitation
 - EDH Business Park
 - Cameron Woods and Highland Subdivisions
 - Various Road Repairs Throughout County.

Roadway Striping



Improved Customer Service

- County Roads Facebook Page
- Customer Contact Information via Email
 - Road.maintenance@edcgov.us



Carryover of Tribal Funds

- \$400K Carryover From \$2.5M Tribal Funds in FY 14/15.
- Funds to go towards rehab failures next Fiscal Year.

Planned Projects FY 16/17 Road Fund

- Brushing and Ditching
- Rehabilitation



Planned Projects in FY 16/17 Non-Road Fund

CIP Project

- Happy Valley Cutoff Road - Camp Creek Bridge
- Zones of Benefit
 Program
 - Assistance from Highway Maintenance Crews
 - Drainage and Surface Treatment Projects.



Technology for the Future

• Rubberized Cape Seal

Benefits

Grant Funding



14-0228 Revised 4A 13 of 23 BOS Rcvd 5-13-16

Before and After Examples



2007 – Before Repairs

2016 – After Rubber Cape Seal Application completed in 2007

> 14-0228 Revised 4A 14 of 23 BOS Rcvd 5-13-16

Board Contributions Over the Years

• FY 13/14 - \$2.3 Million – General Fund

• FY 14/15 - \$2.5 Million – Local Tribe Fund

• FY 15/16 - \$1.25 Million – Local Tribe Fund

General Fund Projects FY 13/14

Brushing

- Salmon Falls Rd
- Sly Park Rd
- Snows Rd
- Perry Creek Rd
- Slug Gulch Rd
- Cambridge Rd

Ditching

- Mt Aukum Rd
- Latrobe Rd
- Lotus Rd
- Durock Rd
- Pony Express Trail

- Surface Treatment
 - Kyburz Subdivision
- Vegetation Control
 - Smith Flat, Apple Hill, Georgetown, Omo Ranch Areas
- Sign Retro reflectivity Program
- Black Bart, Barbara, and Martin Ave Overlays

Local Tribe Projects FY 14/15

Gold Hill Overlay

Slurry Seal

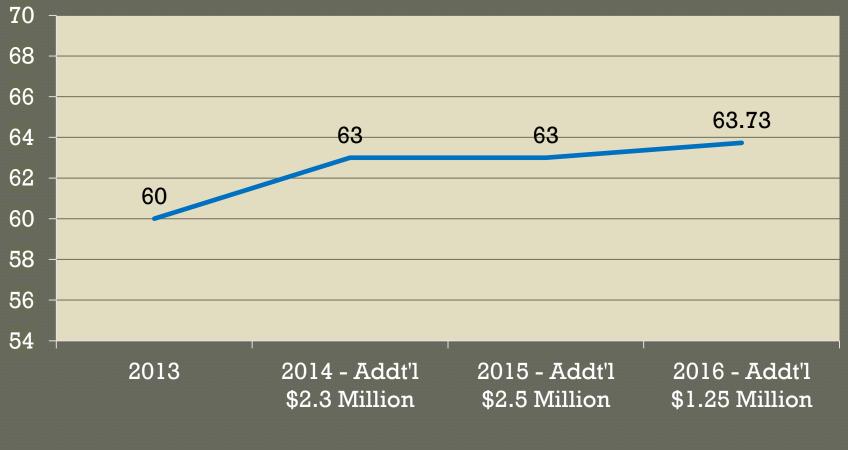
- Emerald Meadows
- Longview Estates
- Cameron Park North Unit 8 Subdivision Surface Treatment
- Sign Retro-Reflectivity Program

Rehab

- French Creek Rd (Sections)
- Old French Town Rd (Sections)
- South Shingle Rd (Sections)
- Meder Rd (Sections)
- Forni Rd (Sections)
- Gold Hill Rd
- Sunset Lane (Sections)
- Slurry Seal
 - Barnett Business Park

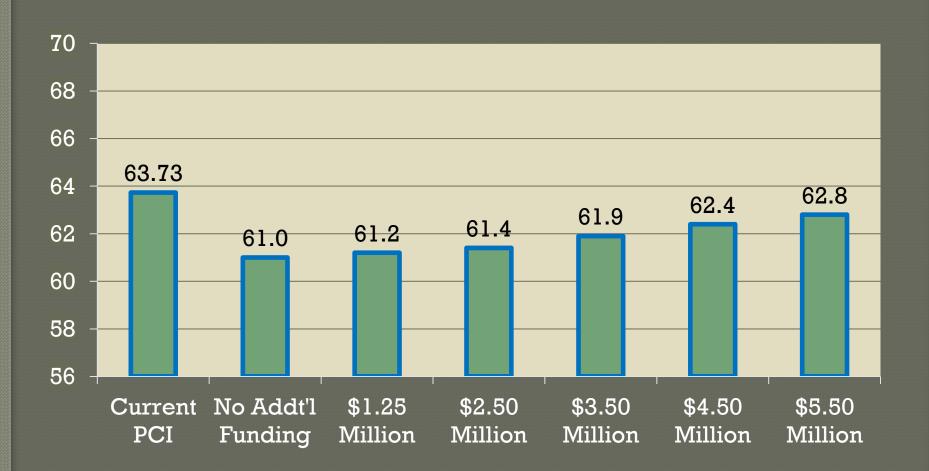
Current Pavement Condition Index (PCI)

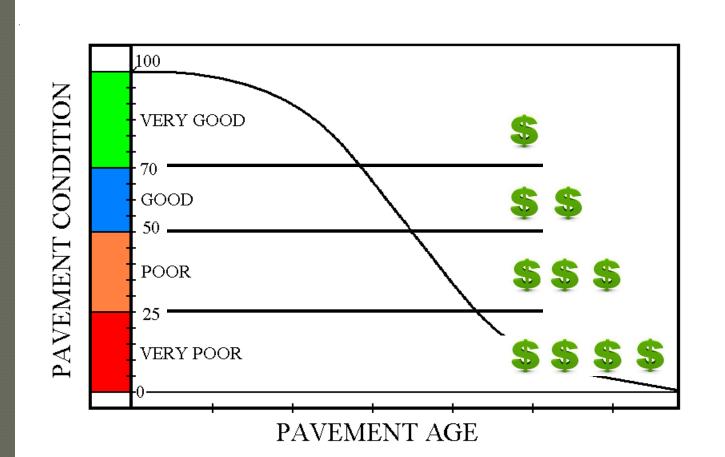
With Board Contribution



14-0228 Revised 4A 18 of 23 BOS Rcvd 5-13-16

Projected PCI If Additional Funding is Augmented





14-0228 Revised 4A 20 of 23 BOS Rcvd 5-13-16

General Fund Possibilities

\$1.0 Million	\$2.0 Million	\$3.0 Million
<u>Rehab</u> – Marshall Rd (Non- Tribe)	<u>Rehab</u> – EDH Blvd (Section) – Mtn Meadow Dr – Angora Creek Dr – Lower Apache Ave	<u>Rehab</u> – Mt. Aukum Rd (Section) – Grizzly Park Section 1
<u>Rubberized Cape Seal</u> – EDH Business Park	<u>Rubberized Cape Seal</u> – Marshall Road (Non-Tribe)	<u>Rubberized Cape Seal</u> – Grizzly Park Section 1
	<u>Slurry Seal</u> – Camino Hills Subdivision	

Tribal Contribution Possibilities

\$1.25 Million	\$2.50 Million	
<u>Rehab</u>	<u>Rehab</u>	
– Marshall Rd (Tribe Boundary)	– Diamond Springs Business Park – Country Club Drive (Cambridge Rd to Cameron Park Dr)	
Brushing		
– Cold Springs Rd		
<u>Striping</u>	Rubberized Cape Seal	
– Tribal Area	 Marshall Rd (Tribe Boundary) Diamond Springs Business Park Country Club Drive (Cambridge Rd to Cameron Park Dr) Pleasant Valley Rd from Oriental to Mother Lode Dr 	



14-0228 Revised 4A 23 of 23 BOS Rcvd 5-13-16