BASS LAKE HILLS SPECIFIC PLAN

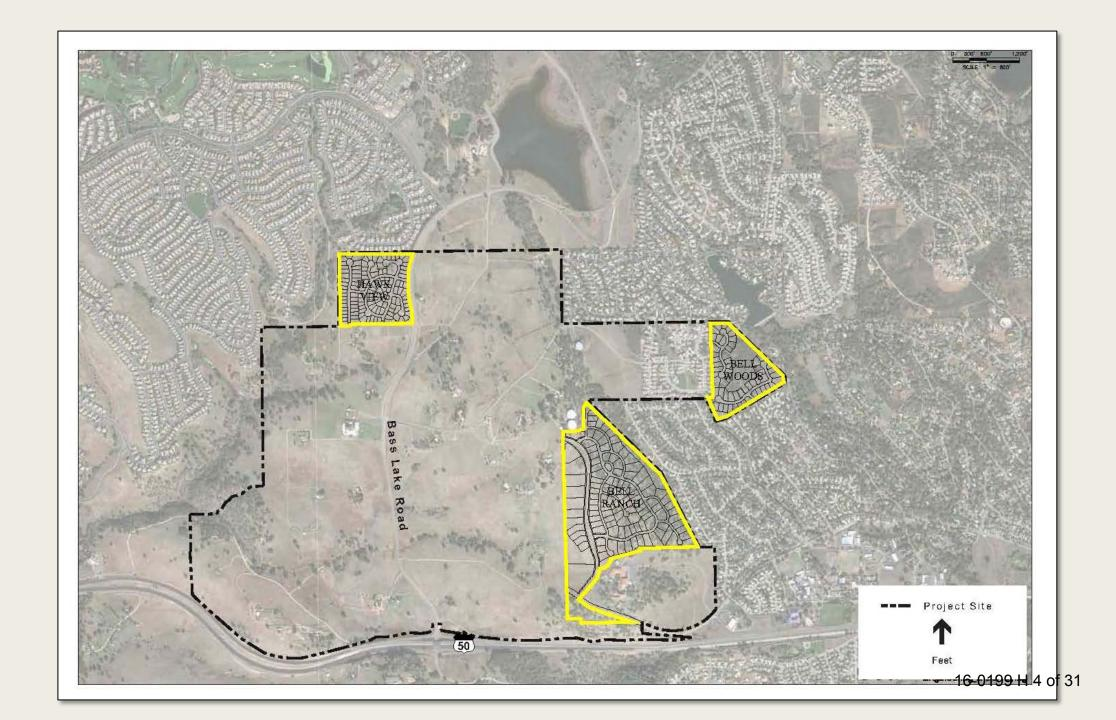
Amendments to Conditions of Approval

3 APPROVED TENTATIVE MAPS Proposing to Amend Conditions

- Transportation Improvements
- Other Condition Amendments Off Site
- Other Condition Amendments Bell Ranch
- One-year Map Extension

Background

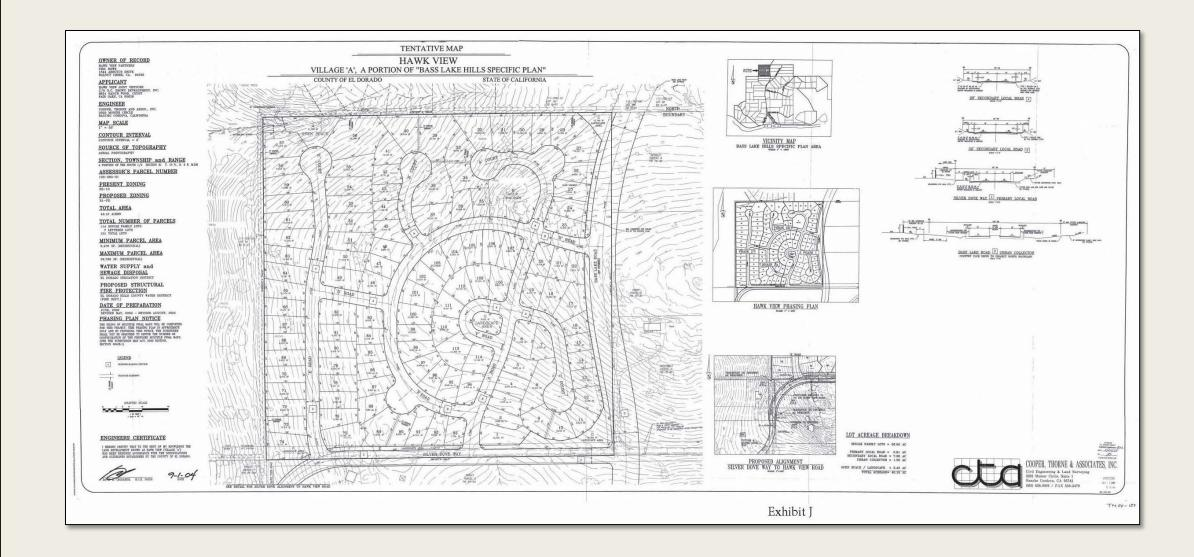
- Entitlement History
- NOT Amending PFFP
- Status of Each Project

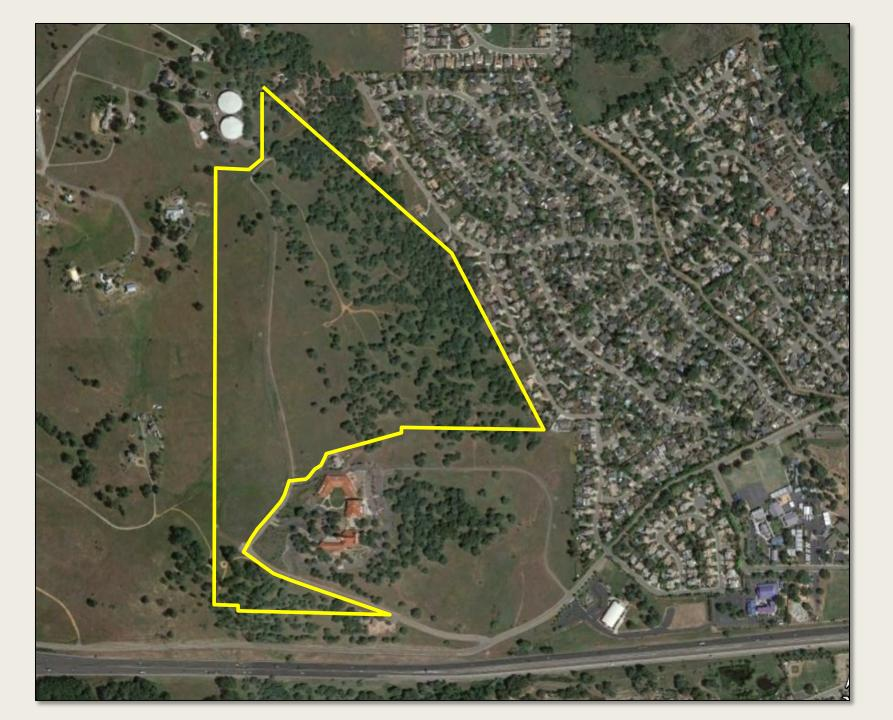




Hawk View - 114 Lots

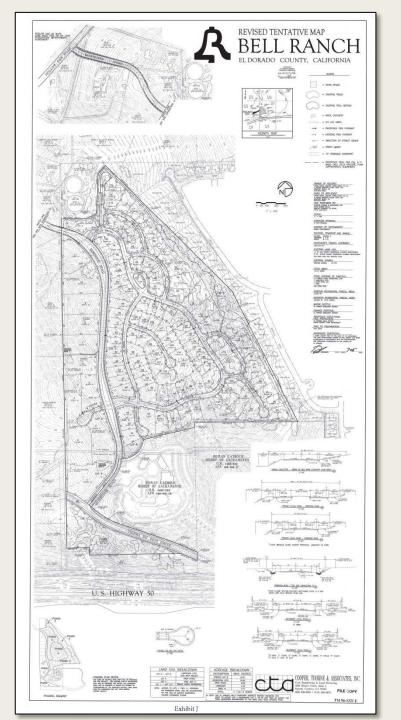
- Site has approved improvement plans
- Partially graded
- Likely first project to be built





Bell Ranch - 113 Lots

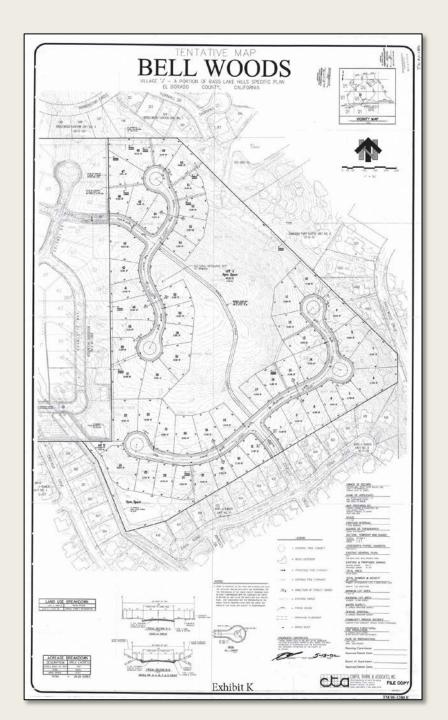
- Site has prepared improvement plans – 1st plan check
- Morrison Road graded
- Water line installed
- Environmental mitigation already purchased





Bell Woods - 54 Lots

- Site has completed improvement plans – ready to be signed
- Site cleared and ready for grading
- Shovel-ready project
- Necessary environmental permits in hand.



Goals:

- Allow the three approved maps to be built in a feasible manner.
- Build road facilities and direct traffic fees where they are needed.
- Solve traffic problems for existing residents.



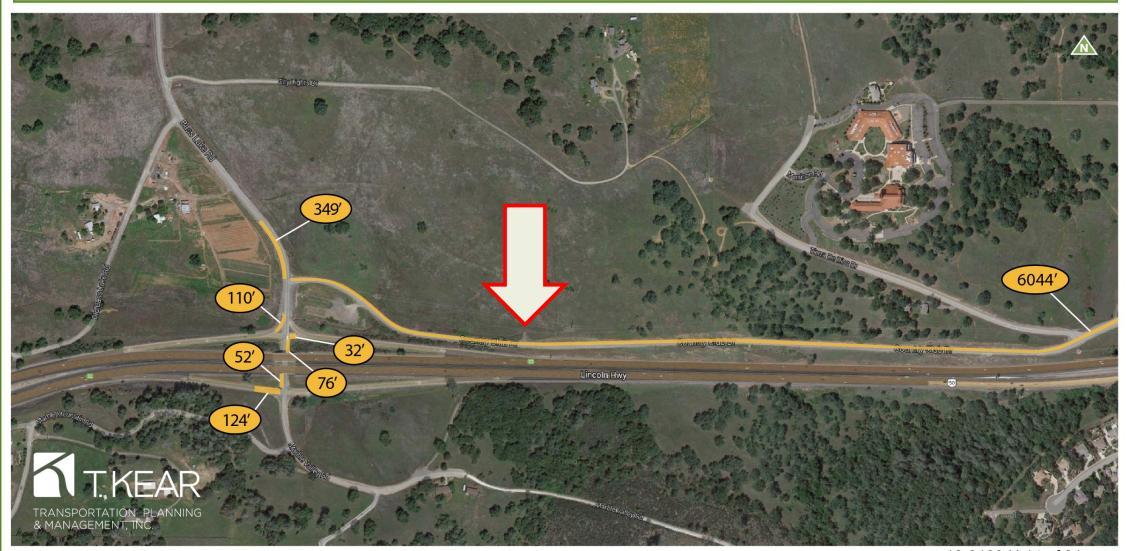


Vertical curve

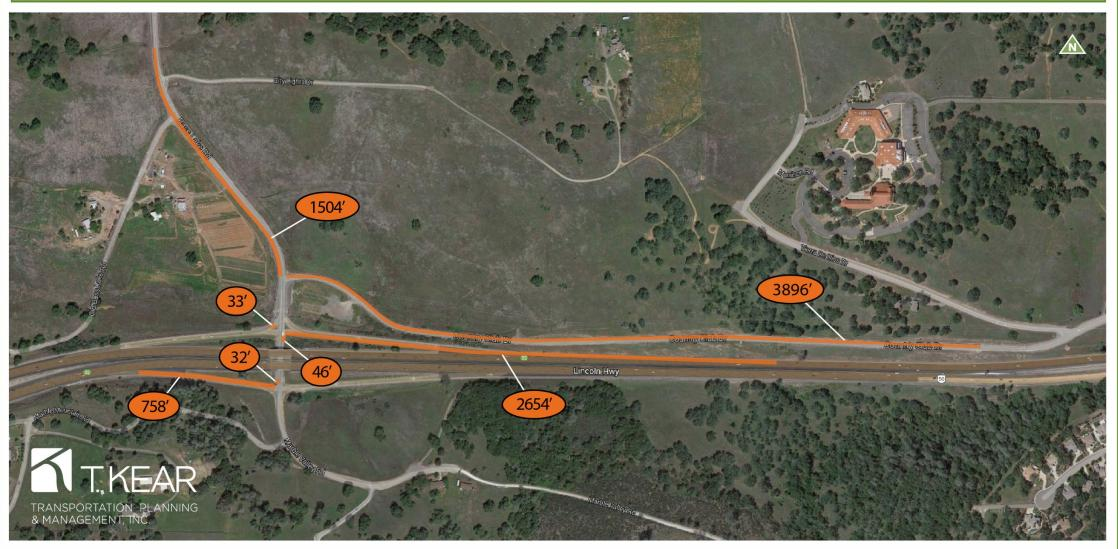
One- way stop Control

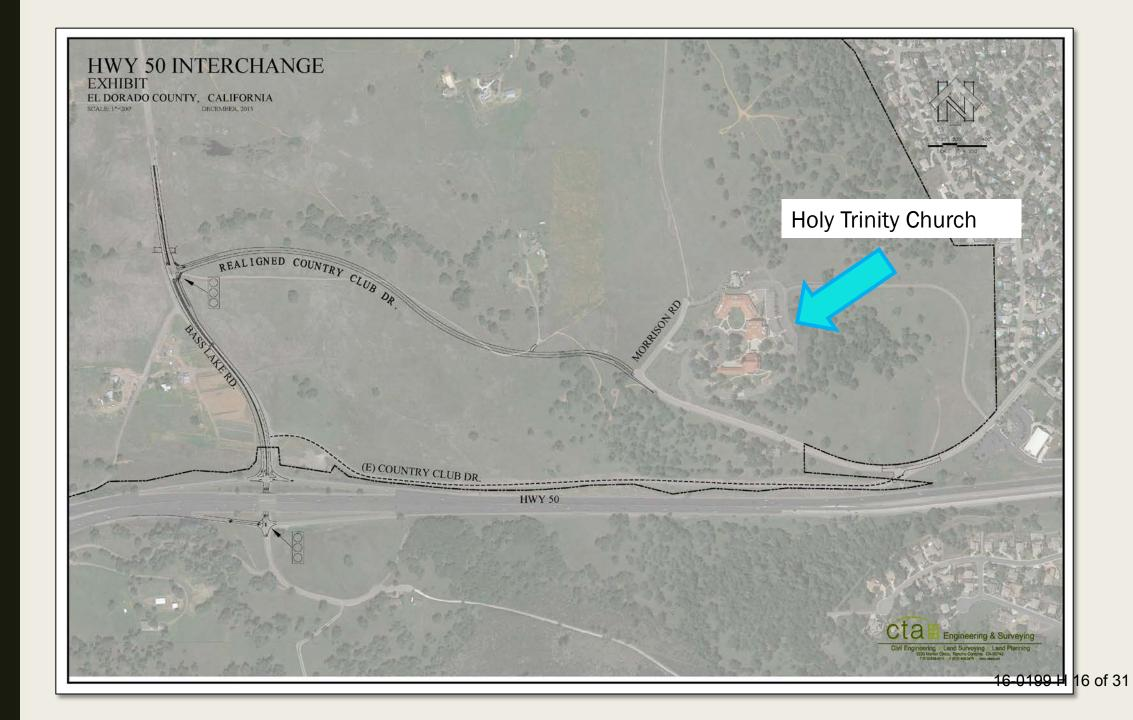
Peak period traffic

Bass Lake Road Interchange 2025 Existing Lanes and Control, No BLHSP Development Projected 95% AM Queues

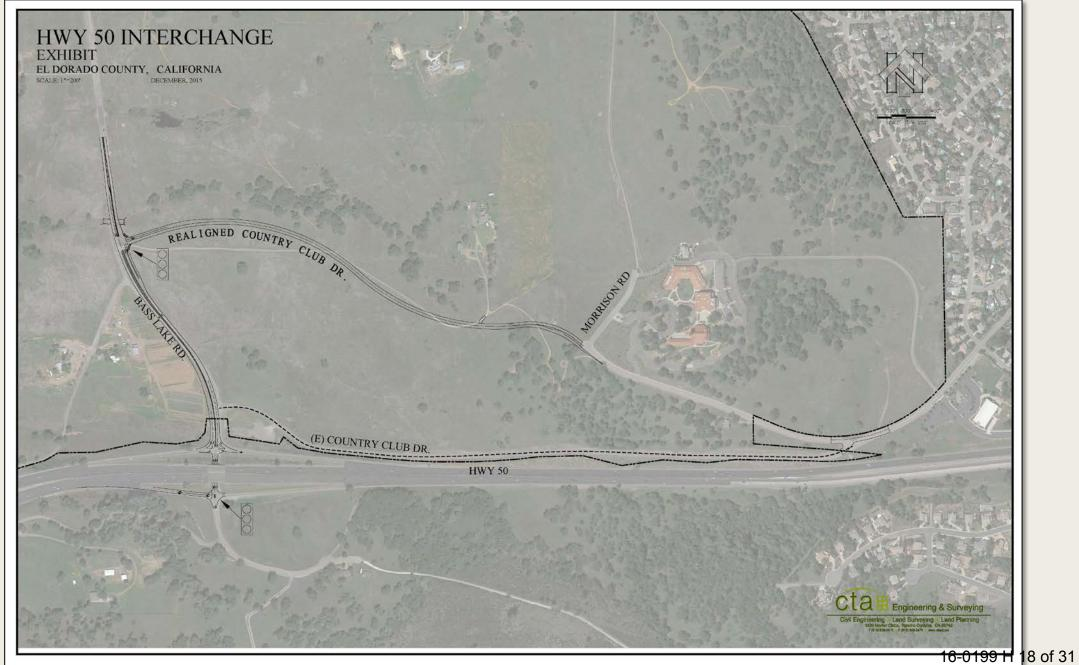


Bass Lake Road Interchange 2025 Existing Lanes and Control, No BLHSP Development Projected 95% PM Queues





View Video

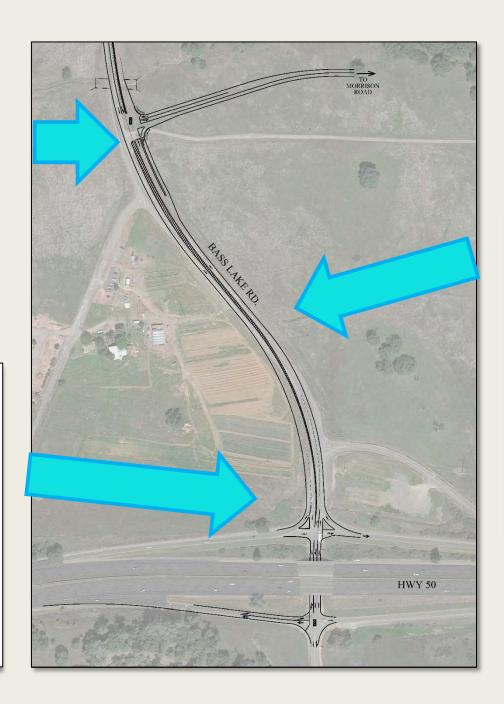


Improvements to New Bass Lake/Country Club Intersection

- Signalized
- SB 1 thru & 300' left turn
- WB 1 thru & 300' left turn
- NB 1 thru & 200' rt turn
 With pork chop for free right movement

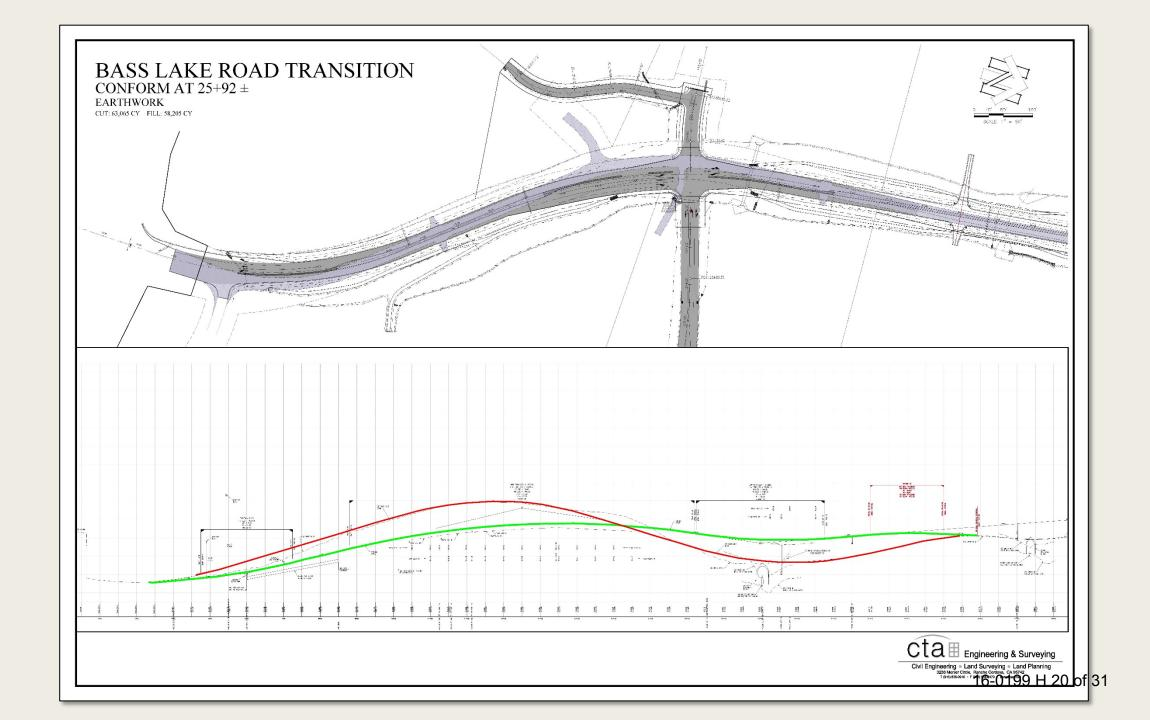
Improvements to Bass Lake Road Interchange

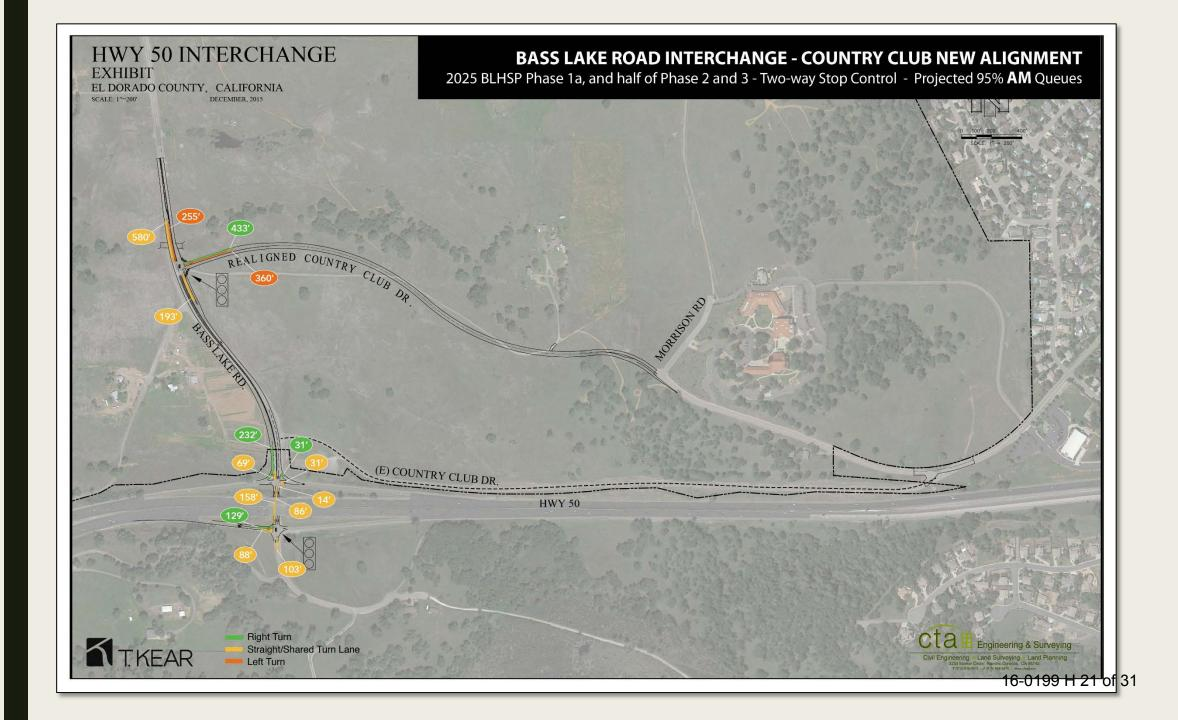
- EB off-ramp 2 lanes
- EB off-ramp signalized
- 2 lanes NB/1 lane SB between off/on ramps
- WB on-ramp SB approach lane /300' rt turn
- WB off-ramp departure merge lane NB

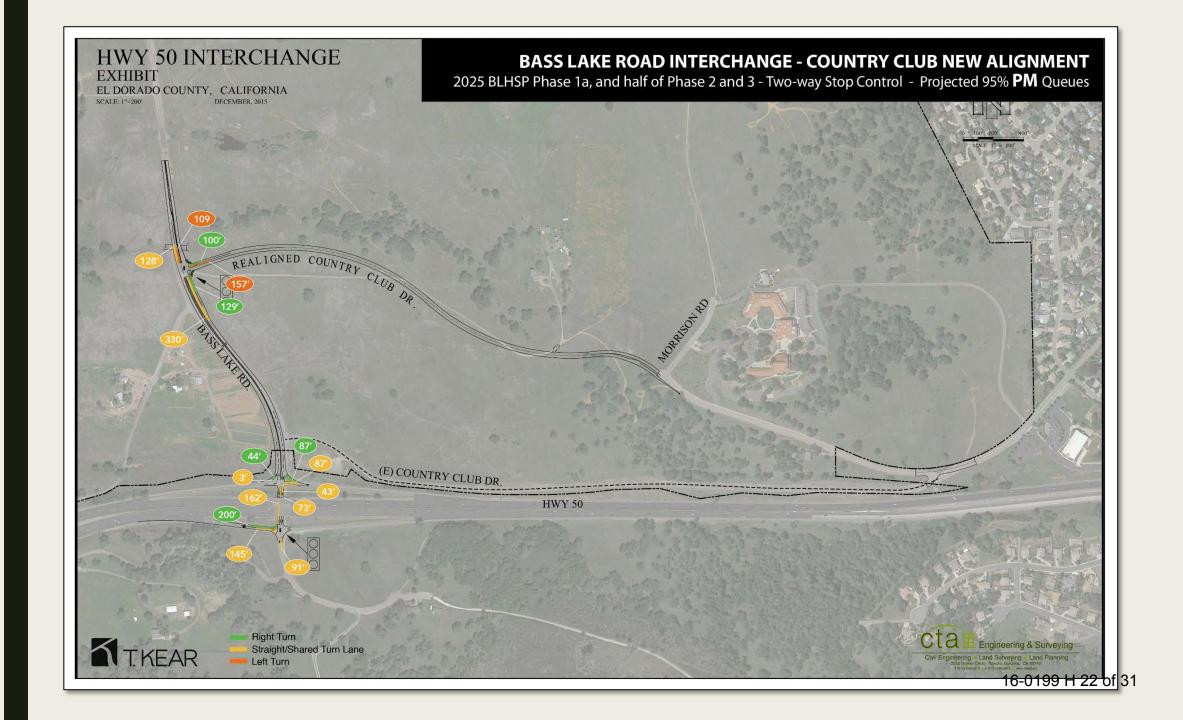


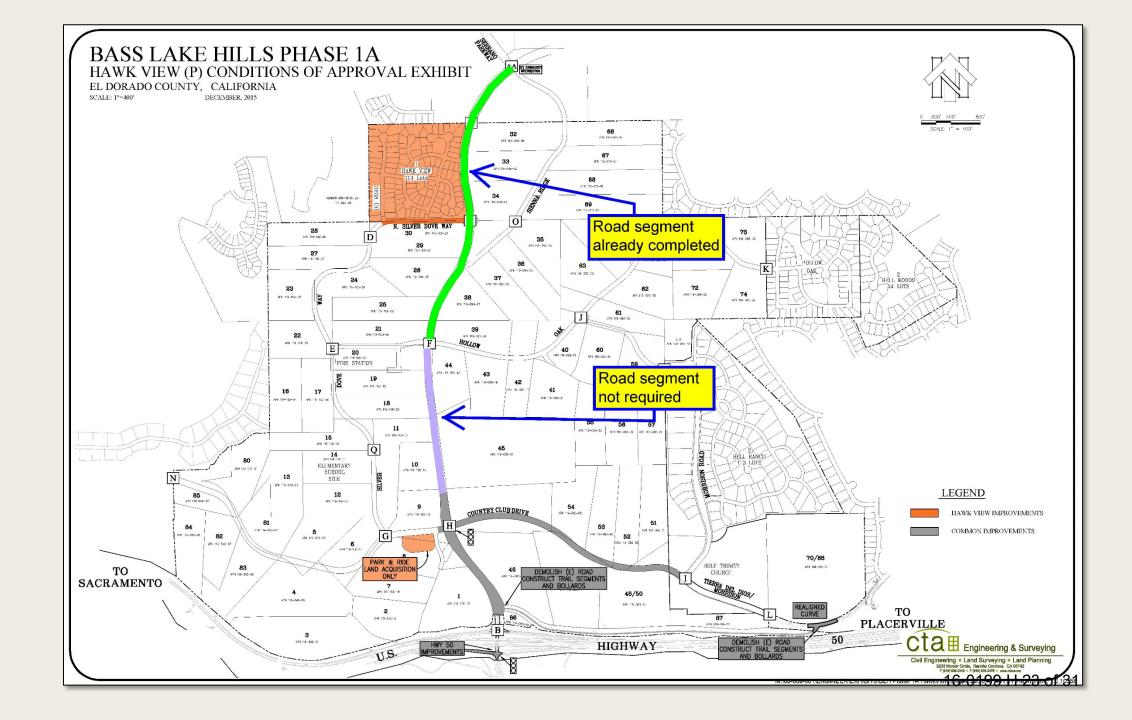
Improvements to lower Bass Lake Road

- Re-aligned divided2-lane road
- Grading for future 4-lane road
- Eliminate dangerous vertical curve
- Eliminate dangerous intersection with Country Club Drive





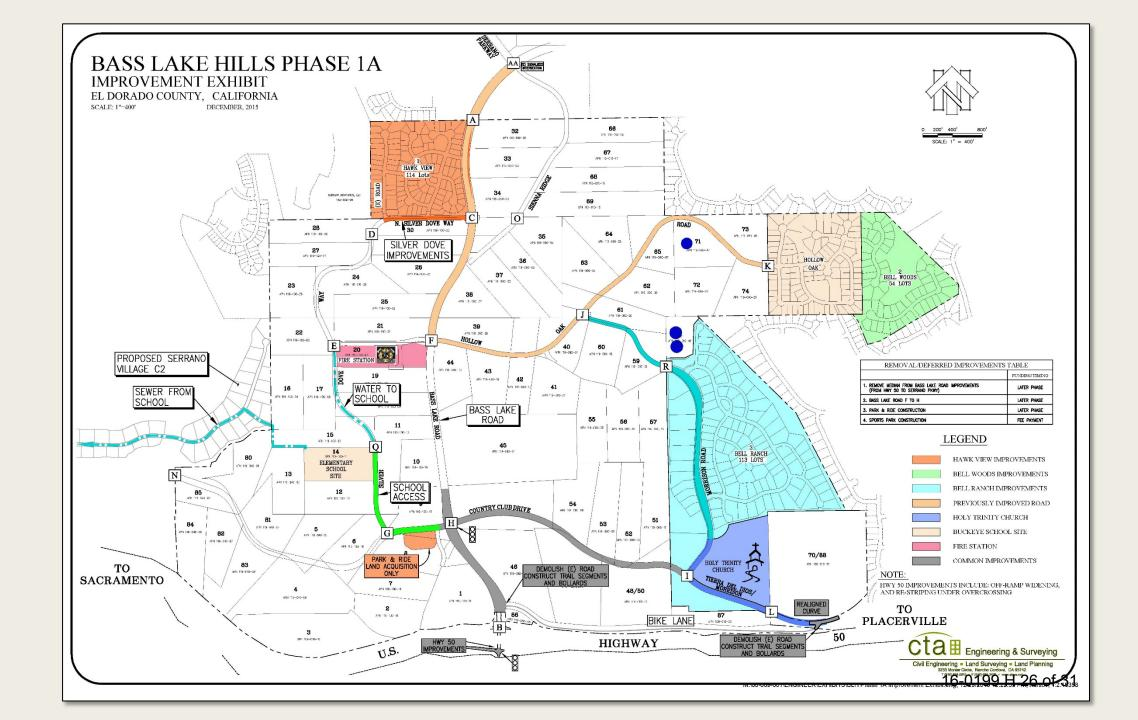




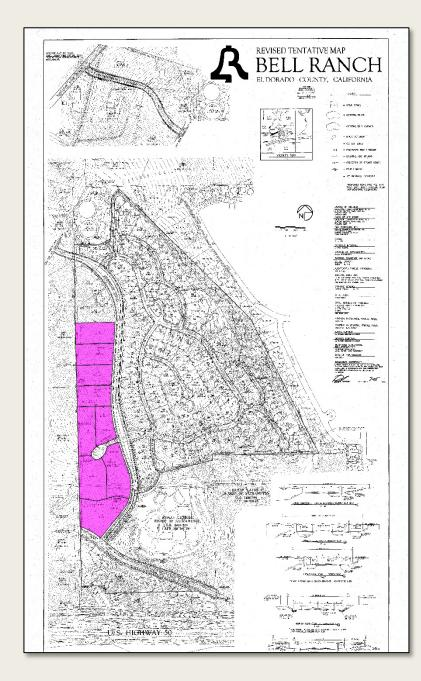


Other Condition Amendments – Off Site

- PARK SITE Already Acquired by El Dorado Hills CSD
- PARK AND RIDE LOT to be Acquired by Hawk View Project and Constructed by 600th Unit in Plan Area
- SCHOOL SITE INFRASTRUCTURE Not Supported by EID Acquiring Right-of-Way and Preparing Improvement Plans
- SCHOOL SITE ACCESS Acquiring Right-of-Way and Preparing Improvement Plans



Other Condition Amendments – Bell Ranch

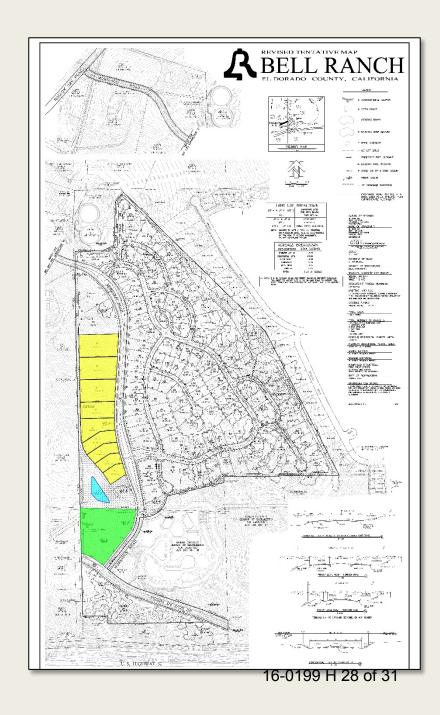


APPROVED



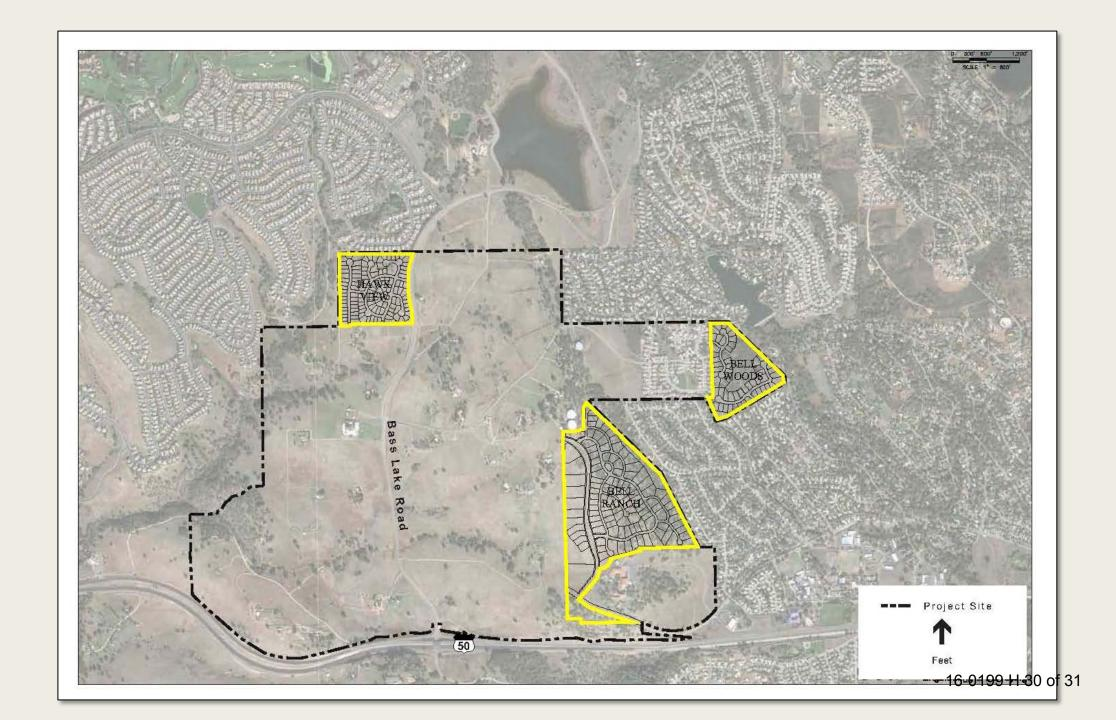
REVISED





Conclusion

- Approve Condition Amendments
- Approved Tentative Map Extensions



HAWK VIEW TM 00-1371 HAWK VIEW TM 00-1371 PROPOSED REVISION TO TENTATIVE MAP AND GRADING IMPROVEMENT PLANS & LANDSCAPE EASEMENT CITY OR COUNTY, CALIFORNIA CITY OR COUNTY, CALIFORNIA SCALE: 1"=100" SCALE: 1"=100" SECTION 'K-K' Exhibit K