



<image>

El Dorado County Planning Commission

November 9, 2017







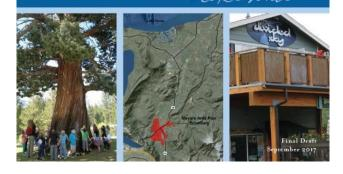


17-1210 | 1 of 41

Presentation Overview

- Background
- Meyers Area Plan update process
- Area Plan highlights
- Next steps
- Questions











17-1210 | 3 of 41



Meyers Vision



"Meyers is an ideally situated, spacious, historic, and walkable mountain community that values sustainability, health, wellbeing and the **natural** environment. Uniquely concentrated with year-round outdoor sport and *recreational opportunities*, the Meyers mountain culture is the hallmark of our thriving *local-based economy* boasting a diverse commercial and retail environment, welcoming visitors and providing residents with an extraordinary place to live, work and play."

Area Plan Purpose

- Replace existing 1993 Community Plan
- Comprehensive land use plan for Meyers
- Realize Meyers' Community Vision
- Local advisory council
- Provide consistent and simplified rules
- Assist in achieving TRPA's Thresholds
- Implement Sustainable Communities Strategy
- Implement policy direction of County's General Plan







Regional Plan Priority imagine. plan. achieve.




 Focus TRPA on Regional **Priorities**

LAKE TAHOE

 Implement the Regional Plan Goals & Policies through Area Plans

South Shore Area Plan

TAHOE REGIONA PLANNIN



TAHOE REGIONAL PLANNING AGENCY







Placer County Tahoe Basin



Process Summary

- Area Plan went through four Drafts
 - Extensive Community Engagement **Guided Changes**
 - Settled on Draft Version 4
- At least 14 Public Meetings
- Several dozen Meyers Advisory **Council Meetings**













Overall Process



- Community visioning
- Prepare initial Draft Plan
- Public comment period
- Community Workshop
- Informational sessions with El Dorado County and RPIC
- Revise the Area Plan
- Public comment period
- Community Workshops & Area Plan revisions
- El Dorado County Board of Supervisors direction
- Complete environmental review
- El Dorado County consideration & adoption
- TRPA conformance review & adoption







Feb. 2012 – Residents contacted County to initiate update

May 2012 – Community visioning workshop

June 2012 – Interviews with residents and business owners

August 2012 – Community workshop to seek volunteers to work through "nuts & bolts"







- **Sep. 2012 to Feb. 2013** County & advisory council reviewed community input
- **Feb. 2013** Community workshop to get feedback on priorities
- Feb. to Sep. 2013 Advisory council worked with staff
- to prepare initial draft Plan
- Sep. 2013 Community workshop
- to get feedback on draft Area Plan
- Sep. Nov. 2013 Public comment



17-1210 I 10 of 41





Nov. 2013 to Jan. 2014 – Revise initial draft plan in response to comments

Jan. 2014 – RPIC Information Meeting

February 2014 – Community workshop to compare draft Plan to existing

- March 2014 Community workshop
- June 2014 Community workshop
- Oct 2014 Planning Commission
- May 2015 Community workshop
- August 2015 Board of Supervisors





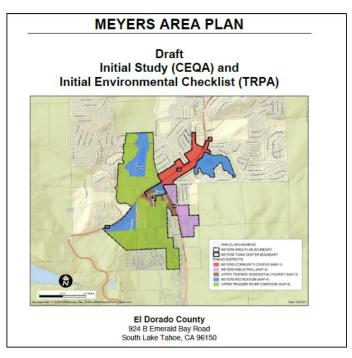
2016 – Transportation: Road Safety Audit, Sustainable Mobility Project, On Our Way Grant

January to March 2017 – First environmental review draft

LAKE TAHOE

imagine. plan. achieve.

April to August 2017 – Second environmental review draft





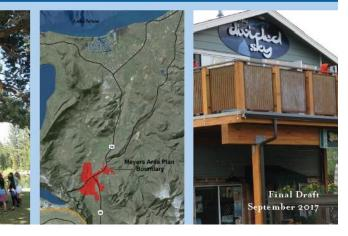
Highlights of the Meyers Area Plan



MEYERS AREA PLAN

EL DORADO COUNTY









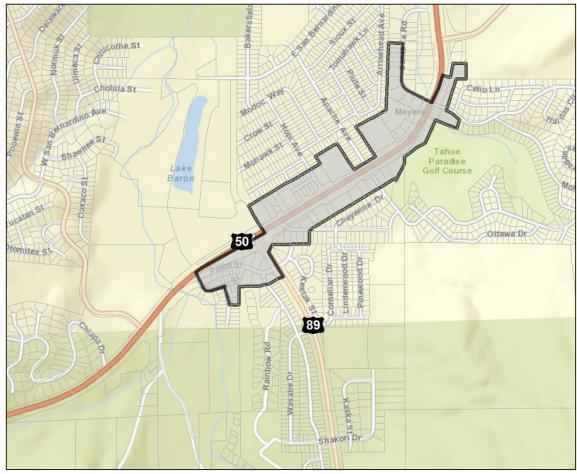
17-1210 | 13 of 41

1987 Regional Plan: Meyers Community Plan Area

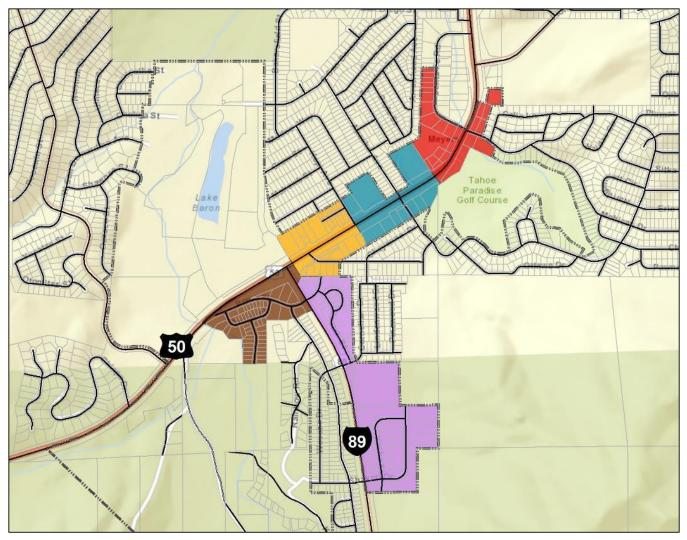


17-1210 | 14 of 41

2012 Regional Plan: Meyers Community Center



Land Use Districts: 1993 Plan

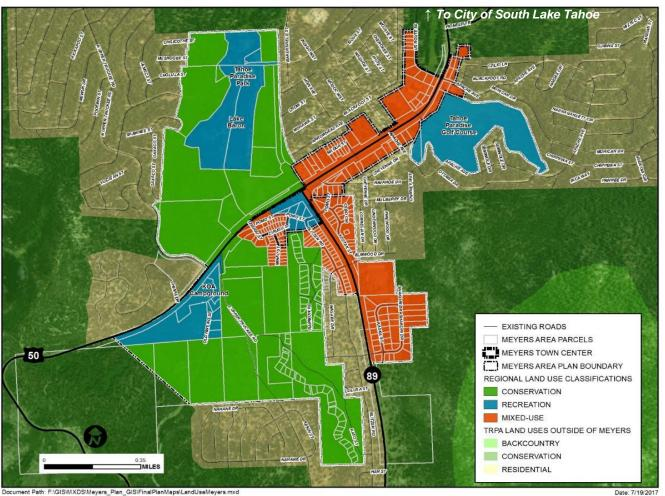


17-1210 | 16 of 41



Land Use Districts

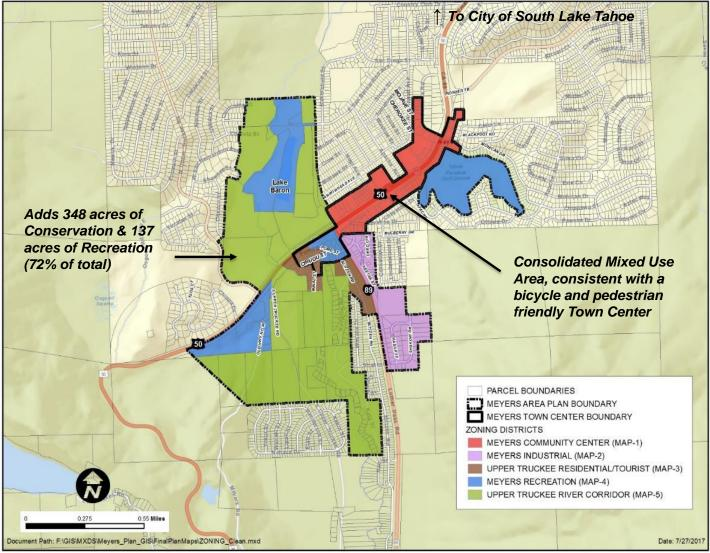






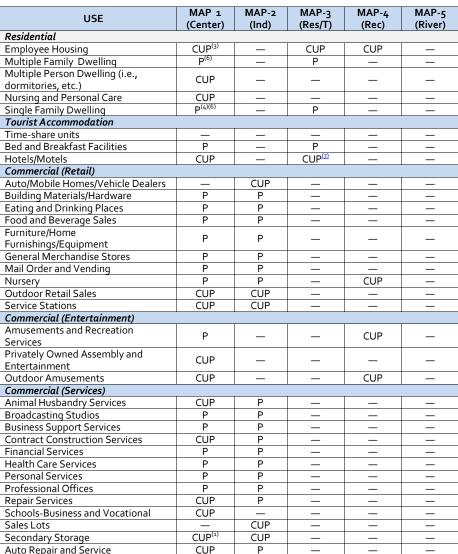
17-1210 | 17 of 41

Zoning Districts















Key Issues







Liras Market, approximately 36 ft.





Bob Dog Pizza, approximately 29 ft. 5 inches















Century 21, approximately 30 ft.

Visual Simulations

approximately 35 ft.



Building Height •

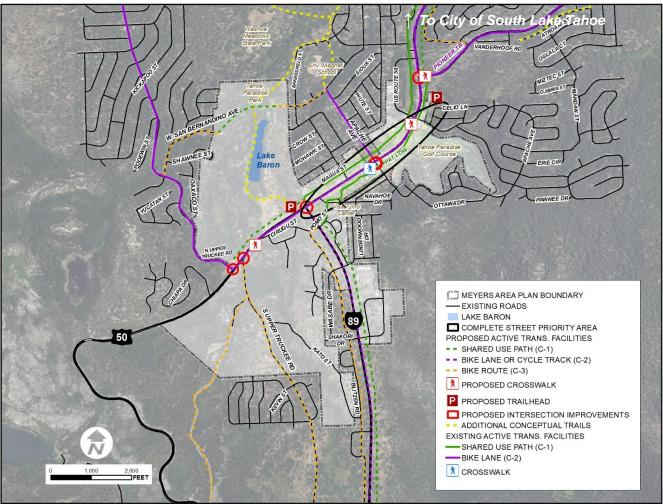
- Commercial Floor Area Allocations
- Density
- Land Use •
- Meyers Advisory ٠ Council



Transportation

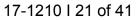






Document Path: F:\GIS\MXDS\Meyers_Plan_GIS\FinalPlanMaps\transportationRev.mxd

Date: 7/19/2017





TAHOE

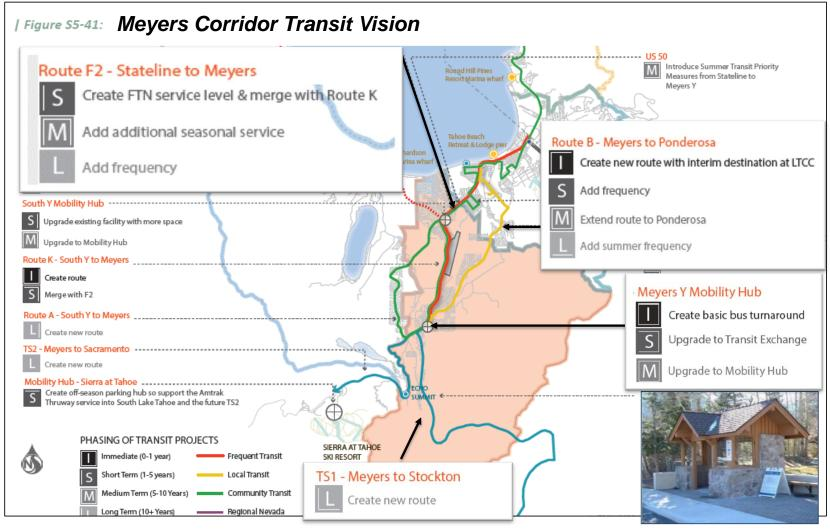
Main Street & Highway

- Highway 50 must operate as a main street Monday through Friday and a highway on Friday night and Sunday afternoon
- Main Gateway to Tahoe
- Corridor Connection Plan
 - Transit

Lake Tahoe

- Complete Streets
- Intersection Improvements
- Intelligent Transportation Systems (ITS)
- Bike Trail Connections

Tahoe Transportation District Transit Service Plan



17-1210 | 23 of 41

Traffic Calming Improvements



Rendering, Alta Planning + Design

US 50 & Pioneer Trail 17-1210 | 24 of 41



Traffic Calming Improvements

Intersection at Apache & US 50



Rendering, Alta Planning + Design

17-1210 | 25 of 41

Safe Routes to School



Rendering, Alta Planning + Design

17-1210 | 26 of 41

Investing in



Transportation Improvements

- Road Safety Audit Federal Highway Administration
- Sustainable Mobility Project On Our Way Grant
- Lake Tahoe Unified School District Safe Routes to School Master Plan
- Pioneer Trail Highway Safety Improvement Program Grant – Caltrans
- Apache Avenue Congestion Mitigation & Air Quality (CMAQ) Grant
- San Bernardino Bike Path CMAQ

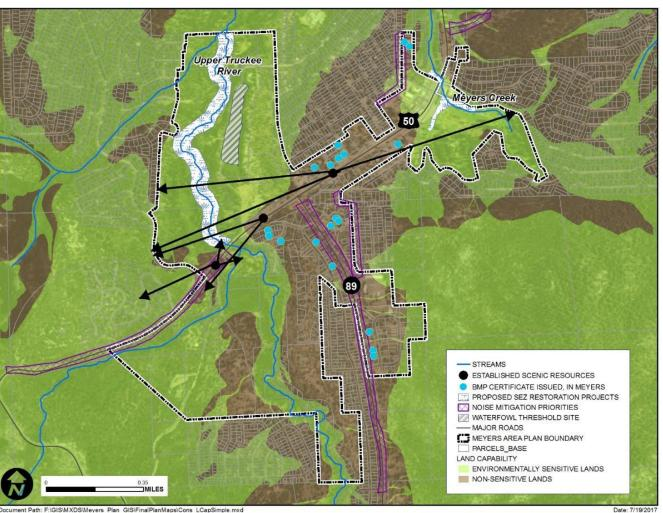
LAKE TAHOE

• Transit Service Plans – Tahoe Transportation District (TTD)



Conservation





Document Path: F:\GIS\MXDS\Meyers Plan GIS\FinalPlanMaps\Cons LCapSimple.mxd

17-1210 | 28 of 41



Date: 8/1/2017

Document Path: F:\GIS\MXDS\Meyers_Plan_GIS\FinalPlanMaps\WaterQuality_Projects_NeedsFixed.mxd

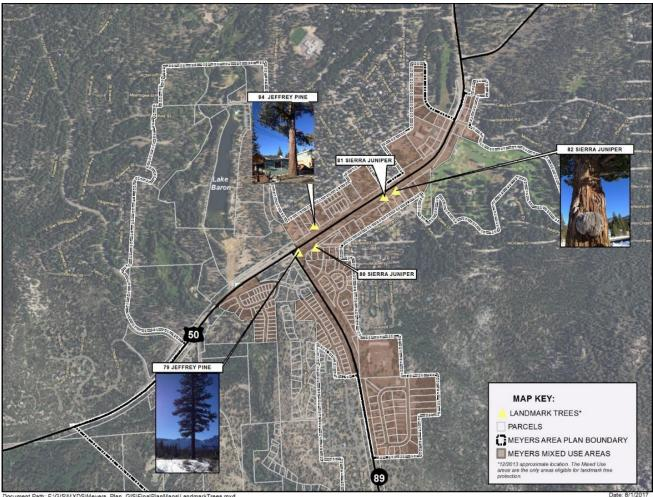
17-1210 | 29 of 41



Landmark Trees







Document Path: F:\GIS\MXDS\Meyers_Plan_GIS\FinalPlanMaps\LandmarkTrees.mxd

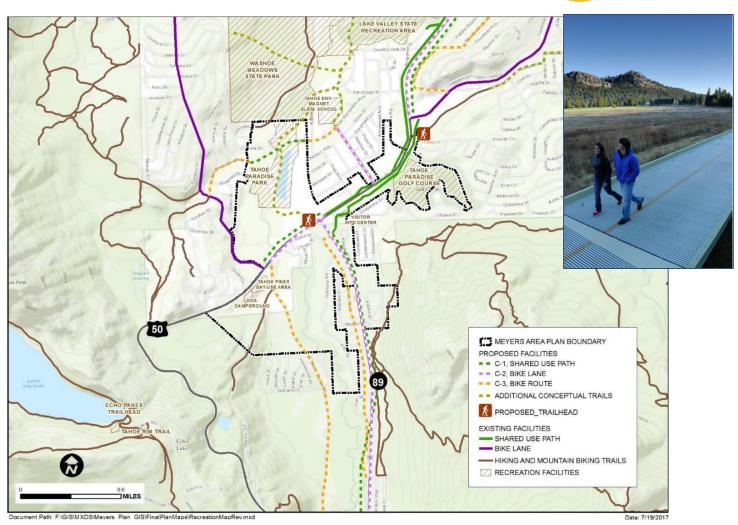
17-1210 | 30 of 41



Recreation





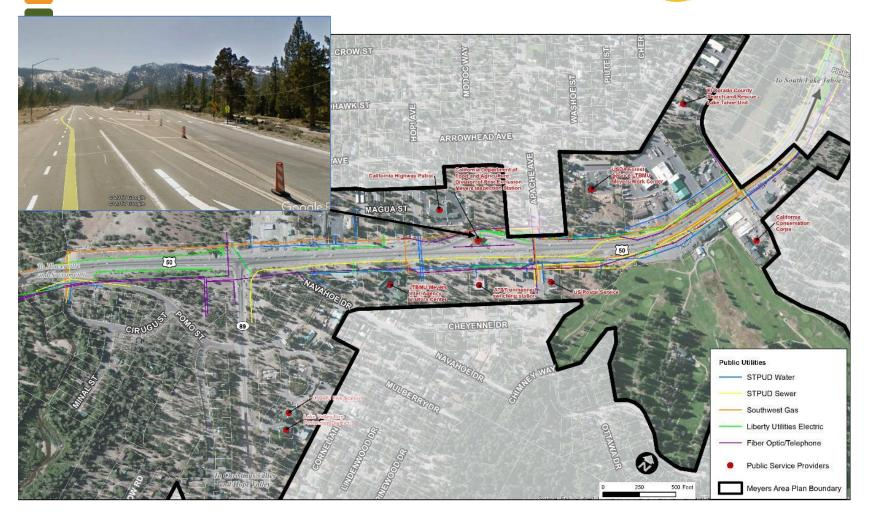


17-1210 | 31 of 41



Public Services





17-1210 | 32 of 41





Implementation





PRIORITY (As Ranked by Community Workshop Participants)	IMPLEMENTER	PROJECT	DESCRIPTION
18 (must do)	El Dorado County	Meyers Sustainable Mobility Project Phase 2	Roadway and intersection improvements to reduce congestion, calm traffic, and improve pedestrian safety. Improvements may include: stamped concrete center lane, an additional crosswalk, signage improvements, reverse ingress- egress at Visitor Center, turn lanes or other intersection improvements at US 50 and N. Upper Truckee, and US 50 and S. Upper Truckee.
12 (must do)	El Dorado County	US 50 Corridor Streetscape Improvements	Streetscape improvements along the US 50 corridor from the SR 89 intersection to the east end of the Plan Area. Improvements include landscaping and, seasonal planter and public art placement within the paved shoulder.
8 (should do)	Tahoe Transportation District or El Dorado County	Meyers Welcome Sign	Construct a "Welcome to Meyers" sign south of US 50 on the west side of the Town Center.
8 (should do)	CA Department of Agriculture	Agricultural Inspection Station Relocation Project	Relocate the existing agricultural inspection station to west of the Meyers Community Center.





Design Standards & Guidelines






MEYERS AREA PLAN ATTACHMENTS including Design Standards and Guidelines

EL DORADO COUNTY

lake Tahoe









17-1210 | 34 of 41





LAKE TAHOE



17-1210 | 35 of 41

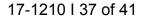




Corridor Improvements



17-1210 | 36 of 41



Environmental Review

- IS/MND & IEC/FONSE
- Five comments received
- Focused on transportation, land use and air quality












Return on Investment

- Approximately \$140k spent to date
- \$15k grant from TRPA
- ROI difficult to estimate
- Grant funding



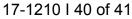
17-1210 | 38 of 41





Staff Recommendation to Board of Supervisors

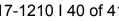
- Adopt Meyers Area Plan
- Certify CEQA Document
- Approve Resolution to Amend General Plan
- Approve Zoning Ordinance Amendment



Next Steps

Schedule and hold six hearings to consider project:

- County Planning Commission
- County Board of Supervisors
- TRPA Regional Plan Implementation Committee
- TRPA Advisory Planning Commission
- TRPA Governing Board
- County Board of Supervisors













Thank You!





17-1210 | 41 of 41