

# COUNTY OF EL DORADO COMMUNITY DEVELOPMENT AGENCY TRANSPORTATION DIVISION

## ROAD CLOSURE AUTHORIZATION

Date:

January 20, 2017

To:

Transportation Director

From:

Brian Franklin, Office Engineer

Jon Balzer, Project Manager

Subject:

Silver Fork Road at South Fork American River – Bridge Rehabilitation Project

CIP No. 77124, PW 16-31152, P&C No. 298-C1799, Lavender Log 16-21473

This Project consists of the following: removal and replacement of the bridge deck; abutment widening and bearing retrofit; widening and deck reconstruction of the existing steel plate girder bridge over the South Fork of the American River; construction of a new reinforced concrete retaining wall; guardrail construction; and grading, paving, drainage, fencing and pavement delineation work associated with the reconstruction of the roadway approaches.

Road closures are needed on this Project for four (4) separate nights at four (4) hours each to close Silver Fork Road between U.S. Highway 50 and Robin Circle. The road closures are necessary to accommodate crane set up and work access for the removal and relocation of the bridge girders for each of the two (2) stages of work. The closure times will be limited to 12:00 A.M. until 4:00 A.M. Access through the closed area will be accommodated for emergency personnel and law enforcement as needed. Detour notifications will be posted one week in advance of the closure. Transportation will coordinate with local businesses in advance of the closure. Transportation will also notify the public of this road closure via the County website. This Road Closure Authorization is drafted under Resolution No. 139-2016 approved by the Board on September 13, 2016 (Item No. 34). Additionally, Transportation has also communicated with emergency response, forest service, Kyburz Water, the associated Silver Fork campgrounds, and Caltrans to ensure these closure periods are not problematic. Communication will continue from now until the closures occur to ensure they are properly planned and coordinated in advance.

Included in this Road Closure Authorization package are the following documents:

- 1) Project Road Closure Detour Plan Sheet SC-2
- 2) Copy of the approved Caltrans Encroachment Permit

Please review this package and provide authorization for the road closures on this Project. The actual dates of the closures will be provided once the Notice to Proceed is issued and the contractor's schedule is known.

Road Closure Authorization Silver Fork Road at South Fork American River Bridge Rehabilitation Project PW 16-31152 / CIP No. 77124 / P&C No. 298-C1799 January 20, 2016 Page 2 of 2

Recommended By:

Matthew Smeltzer,

Deputy Director of Transportation

Reviewed By:

Bard Lower,

Transportation Director, Community Development Agency

Approved By:

Roger Niellø,

Interim Director, Community Development Agency



## RESOLUTION NO. 139-2016

## OF THE BOARD OF SUPERVISORS OF THE COUNTY OF EL DORADO

Resolution to Authorize the Community Development Agency Director to Approve Temporary Road Closures for Utility and Capital Improvement Program Projects

WHEREAS, the Community Development Agency, Transportation Division, periodically needs to temporarily close roads in support of utility projects and Capital Improvement Program projects when in the best interest of public health and safety;

WHEREAS, delegating authority to approve such road closures would allow such requests to be processed more quickly and efficiently;

WHEREAS, pursuant to California Vehicle Code section 21101(e), the Board of Supervisors is authorized to temporarily close a portion of any street for the safety and protection of persons who are to use that portion of the street during the temporary closing;

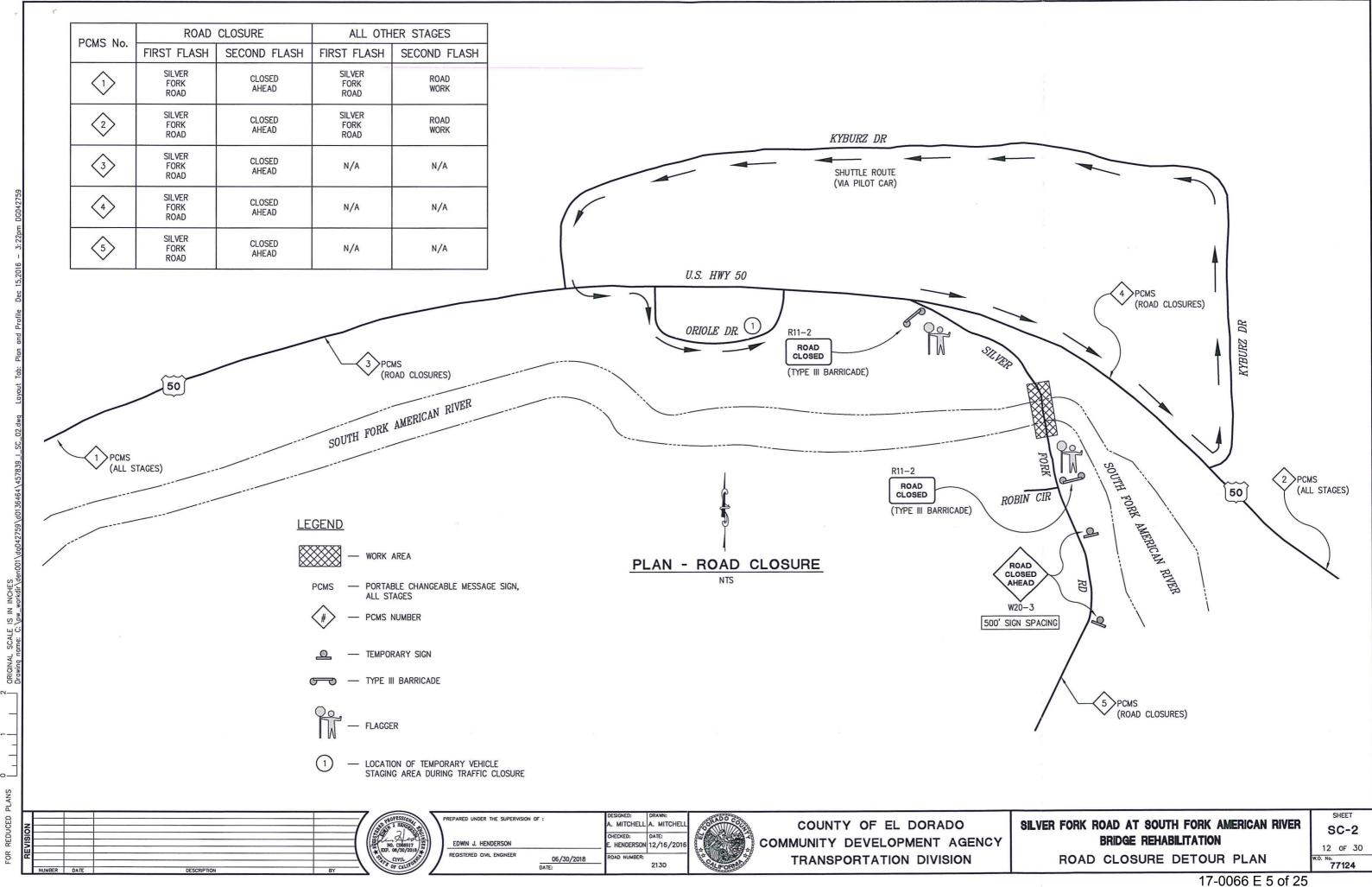
WHEREAS, pursuant to California Vehicle Code section 21101(e) and California Streets and Highways Code section 942.6, the Board of Supervisors may delegate the powers associated with road closures to the County Road Commissioner; and

WHEREAS, the County of El Dorado Ordinance Code section 12.04.020 vests the administration of County highways in the Director of the Community Development Agency and section 12.04.030 defines the Road Commissioner as the Director of the Community Development Agency.

NOW, THEREFORE, BE IT RESOLVED that the Board of Supervisors hereby authorizes the Director of the Community Development Agency to approve and order the temporary closure of any County highway for a consecutive period of no more than 60 days and to establish an alternate access route for traffic use during the time of the temporary closure. The Director of the Community Development Agency, or his designee shall determine the precise dates of any such temporary closure and shall provide notification of the temporary closure and alternate route to the County Supervisor for the affected district, business owners, residents, the general public, the El Dorado County Transit Authority, and safety and law enforcement agencies in the project area. Such notice shall be provided through direct communication, signage, flyers, or other means at the sole discretion of the Director of the Community Development Agency. Any extension beyond this initial period will require Board of Supervisors authorization.

BE IT FURTHER RESOLVED that this authorization shall remain in effect for a period of five (5) years from its effective date, unless earlier terminated or extended by resolution of the Board of Supervisors.

Resolution 139-2016 Page 2 of 2	
PASSED AND ADOPTED by the Board of Super Board, held the 13th day of September	visors of the County of El Dorado at a regular meeting of said, 2016, by the following vote of said Board:
Attest: James S. Mitrisin Clerk of the Board of Supervisors	Ayes: Veerkamp, Ranalli, Mikulaco, Frentzen, Novasel Noes: None Absent: None
By: Mancu Machandard  Deputy Clerk	Chair, Board of Supervisors Ron Mikulaco



		EPARTMENT OF TRANSPORTATION				
	CROACHMENT 20 (REV 6/2012)	PERMIT	Permit No. 0316-NT	K0403		
In c	ompliance with (Che	eck one):		м )-48.65/49.13		
M	V	May 26, 2016	June 16,	2016		
Ø	Your application of		Fee Paid \$ Exempt		Deposit S N/A	
	Utility Notice No.	of	Performance s N/A	Bond Amount (1)	Payment Bond	d Amount (2)
	Agreement No.	of		ny	V	
	R/W Contract No.	of	Bond Number	(1)	Bond Number	(2)
			<u> </u>			
TO:	County of El D 2850 Fairlane		771	0.4		
	Placerville, CA		77.1	24		
	Attn: Jon Bal					
	(530) 6	21-5920		, PERMITTEE		
1. La (916 CAL LOG WEE	y: ane closures are not a -859-7900) at the bea LED IN TO TMC (10 a SHALL BE PROVID EK.		C. All lane closures shall be ay. PERMITTEE SHALL K ME OF THE DISPATCH PE DEPARTMENT REPRESEN on Page 2	e called in to Calt EEP A LOG OF RSON AT THE T ITATIVE AT THE	rans dispate ALL THE C MC. A COR E END OF E	ch LOSURES PY OF THE ACH
		RTY RIGHT AND DOES NOT TRANSFER WI		In addition to fe	- 11	u
	_	s are also included as part of this pe	тті (Спеск аррисавіе).	be billed actua		ttee wiii
		General Provisions Utility Maintenance Provisions		☐ Yes	⊠ No	Review
=	—	Special Provisions TK		☐ Yes	⊠ No	Inspection
	Yes 🛛 No 🚜	Cal-OSHA permit, if required: Perm		⊠ Yes		Field work
		As-Built Plans Submittal Route Slip f Storm Water Pollution Protection Pla			ans effort ex	nended)
				("any oun	and chon ex	
	Yes 🛭 No	The information in the environ approval of this permit.	nental documentation has be	en reviewed and	considered p	orior to
	•	the work is completed before	November 1			
		construed and no other work other ommenced until all other necessary				d
Tara	McCann-Mook, Permit	Inspector	APPROVED:			
cc: (	Chris Smith, Sunrise Ma	aint. Region	AMARJEET BENIPAL, Distri	ct Director	1	
			BY: Berinde 1	Shaliwal		
			CHARLES W. LAUGHLIN, C	chief-Encroachmen	t Permits Bra	nch

ADA Notice For individuals with sensory disabilities, this document is available in alternate formats. For information call (916) 654-6410 or TDD (916) 654-3880 or write Records and Forms Management, 1120 N Street, MS-89, Sacramento, CA 95814.

#### PERMISSIONS Conditions Continued:

- 2. Permittee shall arrange the on site pre-job meeting with Department representative a minimum of Seven (7) working days prior to start of work to discuss scope of work and traffic control plans, and if closures are required contact Department Representative three (3) weeks in advance.
- 3. Additional Changeable Message Signs shall be added for road closure information in advance and during work. Contact Department representative to discuss the traffic control and location of signs.
- 4. If the work for this permit is to be performed by other than the permittee's forces, the following requirement is in full force and effect: Notwithstanding General Provision #4, your contractor is required to apply for and obtain an encroachment permit (double permit) prior to starting work. A fee of \$492.00 is required at the time of application.

The Department representative's contact information is: Tara McCann - Cell: (530) 755-7371, Email: tara.mccann@dot.ca.gov

- AUTHORITY: The Department's authority to issue encroachment permits is provided under, Div. 1, Chpt. 3, Art. 1, Sect. 660 to 734 of the Streets and Highways Code.
- 2. REVOCATION: Encroachment permits are revocable on five days notice unless otherwise stated on the permit and except as provided by law for public corporations, franchise holders, and utilities. These General Provisions and the Encroachment Permit Utility Provisions are subject to modification or abrogation at any time. Permittees' joint use agreements, franchise rights, reserved rights or any other agreements for operating purposes in State highway right of way are exceptions to this revocation.
- DENIAL FOR NONPAYMENT OF FEES: Failure to pay permit fees when due can result in rejection of future applications and denial of permits.
- ASSIGNMENT: No party other than the permittee or permittee's authorized agent is allowed to work under this permit.
- ACCEPTANCE OF PROVISIONS: Permittee understands and agrees to accept these General Provisions and all attachments to this permit, for any work to be performed under this permit.
- 6. BEGINNING OF WORK: When traffic is not impacted (see Number 35), the permittee shall notify the Department's representative, two (2) days before the intent to start permitted work. Permittee shall notify the Department's Representative if the work is to be interrupted for a period of five (5) days or more, unless otherwise agreed upon. All work shall be performed on weekdays during regular work hours, excluding holidays, unless otherwise specified in this permit.
- 7. STANDARDS OF CONSTRUCTION: All work performed within highway right of way shall conform to recognized construction standards and current Department Standard Specifications, Department Standard Plans High and Low Risk Facility Specifications, and Utility Special Provisions. Where reference is made to "Contractor and Engineer," these are amended to be read as "Permittee and Department representative."
- PLAN CHANGES: Changes to plans, specifications, and permit provisions are not allowed without prior approval from the State representative.
- 9. INSPECTION AND APPROVAL: All work is subject to monitoring and inspection. Upon completion of work, permittee shall request a final inspection for acceptance and approval by the Department. The local agency permittee shall not give final construction approval to its contractor until final acceptance and approval by the Department is obtained.
- 10. PERMIT AT WORKSITE: Permittee shall keep the permit package or a copy thereof, at the work site and show it upon request to any Department representative or law enforcement officer. If the permit package is not kept and made available at the work site, the work shall be suspended.
- CONFLICTING ENCROACHMENTS: Permittee shall yield start
  of work to ongoing, prior authorized, work adjacent to or within the
  limits of the project site. When existing encroachments conflict with
  new work, the permittee shall bear all cost for rearrangements, (e.g.,
  relocation, alteration, removal, etc.).
- PERMITS FROM OTHER AGENCIES: This permit is invalidated
  if the permittee has not obtained all permits necessary and required by

- law, from the Public Utilities Commission of the State of California (PUC), California Occupational Safety and Health Administration (Cal-OSHA), or any other public agency having jurisdiction.
- 13. PEDESTRIAN AND BICYCLIST SAFETY: A safe minimum passageway of 4' shall be maintained through the work area at existing pedestrian or bicycle facilities. At no time shall pedestrians be diverted onto a portion of the street used for vehicular traffic. At locations where safe alternate passageways cannot be provided, appropriate signs and barricades shall be installed at the limits of construction and in advance of the limits of construction at the nearest crosswalk or intersection to detour pedestrians to facilities across the street. Attention is directed to Section 7-1.09 Public Safety of the Department Standard Specifications.
- 14. PUBLIC TRAFFIC CONTROL: As required by law, the permittee shall provide traffic control protection warning signs, lights, safety devices, etc., and take all other measures necessary for traveling public's safety. While providing traffic control, the needs and control of all road users [motorists, bicyclists and pedestrians, including persons with disabilities in accordance with the Americans with Disabilities Act of 1990 (ADA)] shall be an essential part of the work activity.
  - Day and night time lane closures shall comply with the California Manual on Uniform Traffic Control Devices (Part 6, Temporary Traffic Control), Standard Plans, and Standard Specifications for traffic control systems. These General Provisions are not intended to impose upon the permittee, by third parties, any duty or standard of care, greater than or different from, as required by law.
- 15. MINIMUM INTERFERENCE WITH TRAFFIC: Permittee shall plan and conduct work so as to create the least possible inconvenience to the traveling public; traffic shall not be unreasonably delayed. On conventional highways, permittee shall place properly attired flagger(s) to stop or warn the traveling public in compliance with the California Manual on Uniform Traffic Control Devices (Chapter 6E, Flagger Control).
- 16. STORAGE OF EQUIPMENT AND MATERIALS: The storage of equipment or materials is not allowed within State highway right-of-way, unless specified within the Special Provisions of this specific encroachment permit. If Encroachment Permit Special Provisions allow for the storage of equipment or materials within the State right of way, the equipment and material storage shall comply with Standard Specifications, Standard Plans, Special Provisions, and the Highway Design Manual. The clear recovery zone widths must be followed and are the minimum desirable for the type of facility indicated below: freeways and expressways 30', conventional highways (no curbs) 20', conventional highways (with curbs) 1.5'. If a fixed object cannot be eliminated, moved outside the clear recovery zone, or modified to be made yielding, it should be shielded by a guardrail or a crash cushion.
- 17. CARE OF DRAINAGE: Permittee shall provide alternate drainage for any work interfering with an existing drainage facility in compliance with the Standard Specifications, Standard Plans and/or as directed by the Department's representative.
- RESTORATION AND REPAIRS IN RIGHT OF WAY: Permittee
  is responsible for restoration and repair of State highway right of way
  resulting from permitted work (State Streets and Highways Code,
  Sections 670 et. seq.).

- 19. RIGHT OF WAY CLEAN UP: Upon completion of work, permittee shall remove and dispose of all scraps, brush, timber, materials, etc. off the right of way. The aesthetics of the highway shall be as it was before work started.
- 20. COST OF WORK: Unless stated in the permit, or a separate written agreement, the permittee shall bear all costs incurred for work within the State right of way and waives all claims for indemnification or contribution from the State.
- ACTUAL COST BILLING: When specified in the permit, the Department will bill the permittee actual costs at the currently set hourly rate for encroachment permits.
- 22 AS-BUILT PLANS: When required, permittee shall submit one (1) set of folded as-built plans within thirty (30) days after completion and approval of work in compliance with requirements listed as follows:
  - Upon completion of the work provided herein, the permittee shall send one vellum or paper set of As-Built plans, to the State representative. Mylar or paper sepia plans are not acceptable.
  - All changes in the work will be shown on the plans, as issued with the permit, including changes approved by Encroachment Permit Rider.
  - 3. The plans are to be stamped or otherwise noted AS-BUILT by the permittee's representative who was responsible for overseeing the work. Any original plan that was approved with a State stamp, or Caltrans representative signature, shall be used for producing the As-Built plans.
  - 4. If As-Built plans include signing or striping, the dates of signing or striping removal, relocation, or installation shall be shown on the plans when required as a condition of the permit. When the construction plans show signing and striping for staged construction on separate sheets, the sheet for each stage shall show the removal, relocation or installation dates of the appropriate staged striping and signing.
  - As-Built plans shall contain the Permit Number, County, Route, and Post Mile on each sheet.
  - 6. Disclaimer statement of any kind that differ from the obligations and protections provided by Sections 6735 through 6735.6 of the California Business and Professions Code, shall not be included on the As-Built plans. Such statements constitute non-compliance with Encroachment Permit requirements, and may result in the Department of Transportation retaining Performance Bonds or deposits until proper plans are submitted. Failure to comply may also result in denial of future permits, or a provision requiring a public agency to supply additional bonding.
- 23. PERMITS FOR RECORD PURPOSES ONLY: When work in the right of way is within an area under a Joint Use Agreement (JUA) or a Consent to Common Use Agreement (CCUA), a fee exempt permit is issued to the permittee for the purpose of providing a notice and record of work. The Permittee's prior rights shall be preserved without the intention of creating new or different rights or obligations. "Notice and Record Purposes Only" shall be stamped across the face of the permit.
- 24. BONDING: The permittee shall file bond(s), in advance, in the amount set by the Department. Failure to maintain bond(s) in full force and effect will result in the Department stopping of all work and revoking permit(s). Bonds are not required of public corporations or privately owned utilities, unless permittee failed to comply with the provision and conditions under a prior permit. The surety company is responsible for any latent defects as provided in California Code of Civil Procedures, Section 337.15. Local agency permittee shall comply with requirements established as follows: In recognition that

project construction work done on State property will not be directly funded and paid by State, for the purpose of protecting stop notice claimants and the interests of State relative to successful project completion, the local agency permittee agrees to require the construction contractor furnish both a payment and performance bond in the local agency's name with both bonds complying with the requirements set forth in Section 3-1.02 of State's current Standard Specifications before performing any project construction work. The local agency permittee shall defend, indemnify, and hold harmless the State, its officers and employees from all project construction related claims by contractors and all stop notice or mechanic's lien claimants. The local agency also agrees to remedy, in a timely manner and to State's satisfaction, any latent defects occurring as a result of the project construction work.

- 25. FUTURE MOVING OF INSTALLATIONS: Permittee understands and agrees to relocate a permitted installation upon notice by the Department. Unless under prior property right or agreement, the permittee shall comply with said notice at his sole expense.
- 26. ARCHAEOLOGICAL/HISTORICAL: If any archaeological or historical resources are revealed in the work vicinity, the permittee shall immediately stop work, notify the Department's representative, retain a qualified archaeologist who shall evaluate the site, and make recommendations to the Department representative regarding the continuance of work.
- 27. PREVAILING WAGES: Work performed by or under a permit may require permittee's contractors and subcontractors to pay appropriate prevailing wages as set by the Department of Industrial Relations. Inquiries or requests for interpretations relative to enforcement of prevailing wage requirements are directed to State of California Department of Industrial Relations, 525 Golden Gate Avenue, San Francisco, California 94102.
- RESPONSIBILITY FOR DAMAGE: The State of California and all officers and employees thereof, including but not limited to the Director of Transportation and the Deputy Director, shall not be answerable or accountable in any manner for injury to or death of any person, including but not limited to the permittee, persons employed by the permittee, persons acting in behalf of the permittee, or for damage to property from any cause. The permittee shall be responsible for any liability imposed by law and for injuries to or death of any person, including but not limited to the permittee, persons employed by the permittee, persons acting in behalf of the permittee, or for damage to property arising out of work, or other activity permitted and done by the permittee under a permit, or arising out of the failure on the permittee's part to perform his obligations under any permit in respect to maintenance or any other obligations, or resulting from defects or obstructions, or from any cause whatsoever during the progress of the work, or other activity or at any subsequent time, work or other activity is being performed under the obligations provided by and contemplated by the permit.

The permittee shall indemnify and save harmless the State of California, all officers, employees, and State's contractors, thereof, including but not limited to the Director of Transportation and the Deputy Director, from all claims, suits or actions of every name, kind and description brought for or on account of injuries to or death of any person, including but not limited to the permittee, persons employed by the permittee, persons acting in behalf of the permittee and the public, or damage to property resulting from the performance of work or other activity under the permit, or arising out of the failure on the permittee's part to perform his obligations under any permit in respect to maintenance or any other obligations, or resulting from defects or obstructions, or from any cause whatsoever during the progress of the work, or other activity or at any subsequent time, work or other activity is being performed under the obligations provided by and contemplated by the permit, except as otherwise provided by statute.

The duty of the permittee to indemnify and save harmless includes the duties to defend as set forth in Section 2778 of the Civil Code. The permittee waives any and all rights to any type of expressed or implied indemnity against the State, its officers, employees, and State contractors. It is the intent of the parties that the permittee will indemnify and hold harmless the State, its officers, employees, and State's contractors, from any and all claims, suits or actions as set forth above regardless of the existence or degree of fault or negligence, whether active or passive, primary or secondary, on the part of the State, the permittee, persons employed by the permittee, or acting on behalf of the permittee.

For the purpose of this section, "State's contractors" shall include contractors and their subcontractors under contract to the State of California performing work within the limits of this permit.

 NO PRECEDENT ESTABLISHED: This permit is issued with the understanding that it does not establish a precedent.

## 30. FEDERAL CIVIL RIGHTS REQUIREMENTS FOR PUBLIC ACCOMMODATION:

- A. The permittee, for himself, his personal representative, successors in interest, and assigns as part of the consideration hereof, does hereby covenant and agree that:
- 1. No person on the grounds of race, color, or national origin shall be excluded from participation in, be denied the benefits of, or be otherwise subjected to discrimination in the use of said facilities.
- 2. That in connection with the construction of any improvements on said lands and the furnishings of services thereon, no discrimination shall be practiced in the selection and retention of first-tier subcontractors in the selection of second-tier subcontractors.
- 3. That such discrimination shall not be practiced against the public in their access to and use of the facilities and services provided for public accommodations (such as eating, sleeping, rest, recreation), and operation on, over, or under the space of the right of way.
- 4. That the permittee shall use the premises in compliance with all other requirements imposed pursuant to Title 15, Code of Federal Regulations, Commerce and Foreign Trade, Subtitle A. Office of the Secretary of Commerce, Part 8 (15 C.F.R. Part 8) and as said Regulations may be amended.
- 5. That in the event of breach of any of the above nondiscrimination covenants, the State shall have the right to terminate the permit and to re-enter and repossess said land and the land and the facilities thereon, and hold the same as if said permit had never been made or issued.
- 31. MAINTENANCE OF HIGHWAYS: The permittee agrees, by acceptance of a permit, to properly maintain any encroachment. This assurance requires the permittee to provide inspection and repair any damage, at permittee's expense, to State facilities resulting from the encroachment.
- 32. SPECIAL EVENTS: In accordance with subdivision (a) of Streets and Highways Code Section 682.5, the Department of Transportation shall not be responsible for the conduct or operation of the permitted activity, and the applicant agrees to defend, indemnify, and hold harmless the State and the city or county against any and all claims arising out of any activity for which the permit is issued.

The permittee understands and agrees to comply with the obligations of Titles II and III of the Americans with Disabilities Act of 1990 in the conduct of the event, and further agrees to indemnify and save harmless the State of California, all officers and employees thereof, including but not limited to the Director of Transportation, from any claims or liability arising out of or by virtue of said Act.

 PRIVATE USE OF RIGHT OF WAY: Highway right of way shall not be used for private purposes without compensation to the State.

- The gifting of public property use and therefore public funds is prohibited under the California Constitution, Article 16.
- 34. FIELD WORK REIMBURSEMENT: Permittee shall reimburse State for field work performed on permittee's behalf to correct or remedy hazards or damaged facilities, or clear debris not attended to by the permittee.
- 35. NOTIFICATION OF DEPARTMENT AND TMC: The permittee shall notify the Department's representative and the Transportation Management Center (TMC) at least 7 days before initiating a lane closure or conducting an activity that may cause a traffic impact. A confirmation notification should occur 3 days before closure or other potential traffic impacts. In emergency situations when the corrective work or the emergency itself may affect traffic, TMC and the Department's representative shall be notified as soon as possible.
- 36. SUSPENSION OF TRAFFIC CONTROL OPERATION: The permittee, upon notification by the Department's representative, shall immediately suspend all lane closure operations and any operation that impedes the flow of traffic. All costs associated with this suspension shall be borne by the permittee.
- 37. UNDERGROUND SERVICE ALERT (USA) NOTIFICATION: Any excavation requires compliance with the provisions of Government Code Section 4216 et. seq., including, but not limited to notice to a regional notification center, such as Underground Service Alert (USA). The permittee shall provide notification at least 48 hours before performing any excavation work within the right of way.

OIST COUNTY ROUTE TOTAL PROJECT SHEET SHEE

TO ACCOMPANY PLANS DATED

TABLE 1

				RITERIA VICE SP			
SPEED (S)		MINIMUM TA	MAXIMUM CHANNELIZING DEVICE SPACING				
	POR H	oth or or	X	Y	Z **		
	TANGENT 2L	MERGING L	SHIFTING	SHOULDER L/3	TAPER	TANGENT	CONFLICT
mph	ft	ft	Pt	ft	ft	ft	ft
20	160	80	40	27	20	40	10
25	250	125	63	42	25	50	12
30	360	180	90	60	30	60	15
35	490	245	123	82	35	70	17
40	640	320	160	107	40	80	20
45	1080	540	270	180	45	90	22
50	1200	600	300	200	50	100	25
55	1320	660	330	220	55	110	27
60	1440	720	360	240	60	120	30
65	1560	780	390	260	65	130	32
70	1680	840	420	280	70	140	35

\* - For other offsets, use the following merging toper length formula for L: For speed of 40 mph or less, L = MS<sup>2</sup>/60 For speed of 45 mph or more, L = MS

Where: L = Taper length in feet

- W = Width of offset in feet
- S = Posted speed limit, off-peak 85th-percentile speed prior to work atarting, or the anticipated operating speed in mph
- \*\* Use for taper and tangent sections where there are no pavement markings or where there is a conflict between existing pavement markings and channelizers (CA).

TABLE 2

	FLAGGER	STATION	SPACING				
		DOWNGRADE MIN D					
SPEED *	Min D**	-3%	-6%	-9%			
mph	ft	ft	ft	ft			
20	115	116	120	126			
25	155	158	165	173			
30	200	205	215	227			
35	250	257	271	287			
40	305	315	333	354			
45	360	378	400	427			
50	425	446	474	507			
55	495	520	553	593			
60	570	598	638	686			
65	645	682	728	785			
70	730	771	825	891			

- \* Speed is posted speed limit, off-peak 85th-percentile speed prior to work starting, or the anticipated operating speed in mph
- \*\* Longitudinal buffer space or flagger station spacing
- \*\*\* Use on sustained downgrade steeper than -3 percent and longer than 1 mile.

TABLE 3

ADVANCE WARNING SI	GN SPAC	ING	
	DISTANCE	E BETWEEN	A SICHS N
ROAD TYPE	A	8	C
	ft	ft	ft
URBAN - 25 mph OR LESS	100	100	100
URBAN - MORE THAN 25 mph TO 40 mph	250	250	250
URBAN - MORE THAN 40 mph	350	350	350
RURAL	500	500	500
EXPRESSWAY / FREEWAY	1000	1500	2640

\* - The distances are approximate, are intended for guidance purposes only, and should be applied with engineering judgment. These distances should be adjusted by the Engineer for field conditions, if necessary, by increasing or decreasing the recommended distances.

STATE OF CALIFORNIA
DEPARTMENT OF TRANSPORTATION

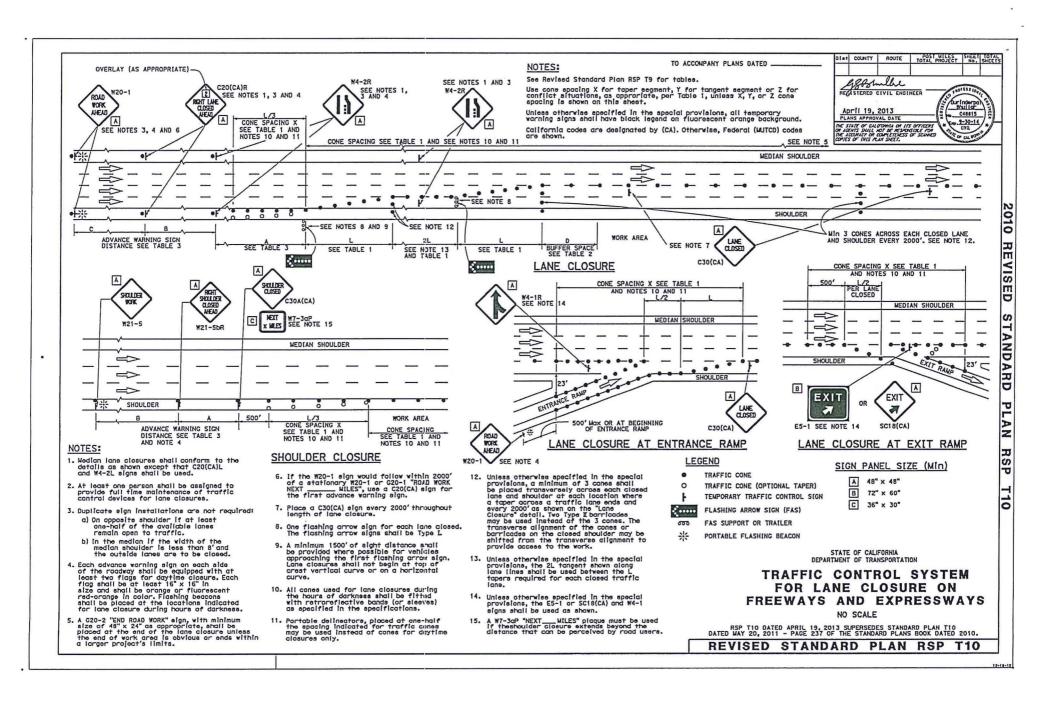
# TRAFFIC CONTROL SYSTEM TABLES FOR LANE AND RAMP CLOSURES

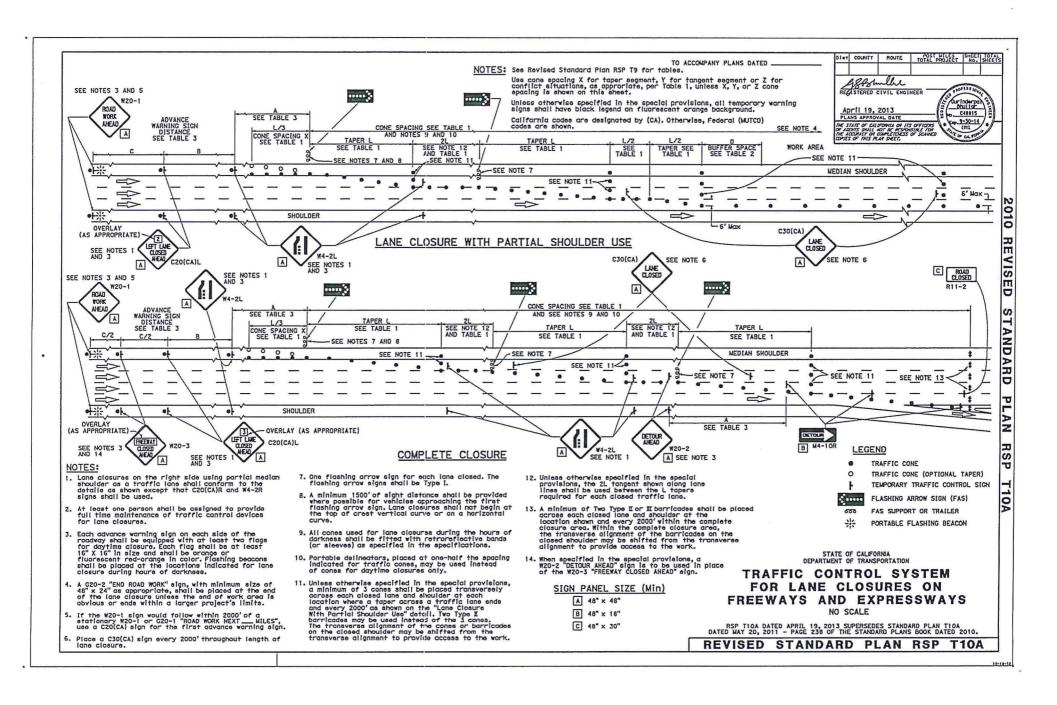
NO SCALE

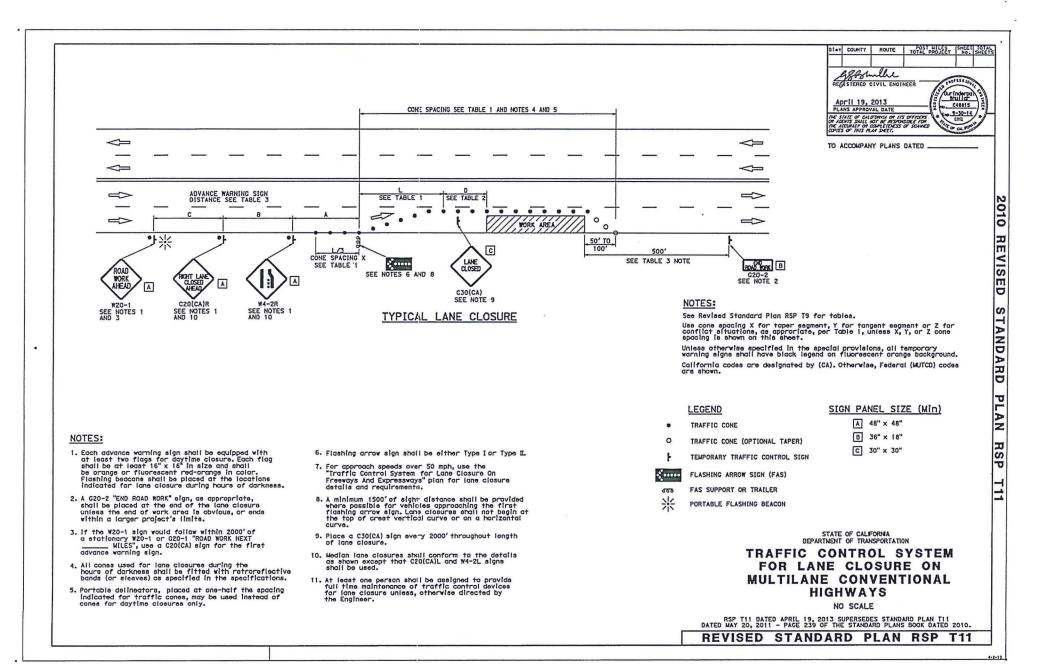
RSP T9 DATED JULY 19, 2013 SUPERSEDES RSP T9 DATED APRIL 19, 2013 THAT SUPPLEMENTS THE STANDARD PLANS BOOK DATED 2010.

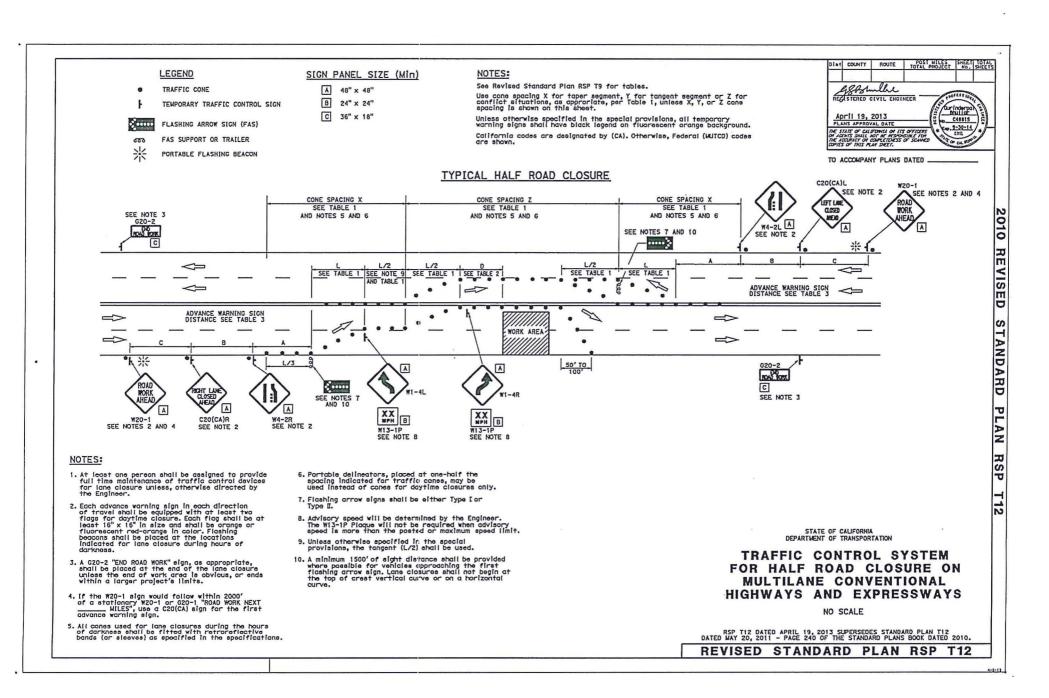
REVISED STANDARD PLAN RSP T9

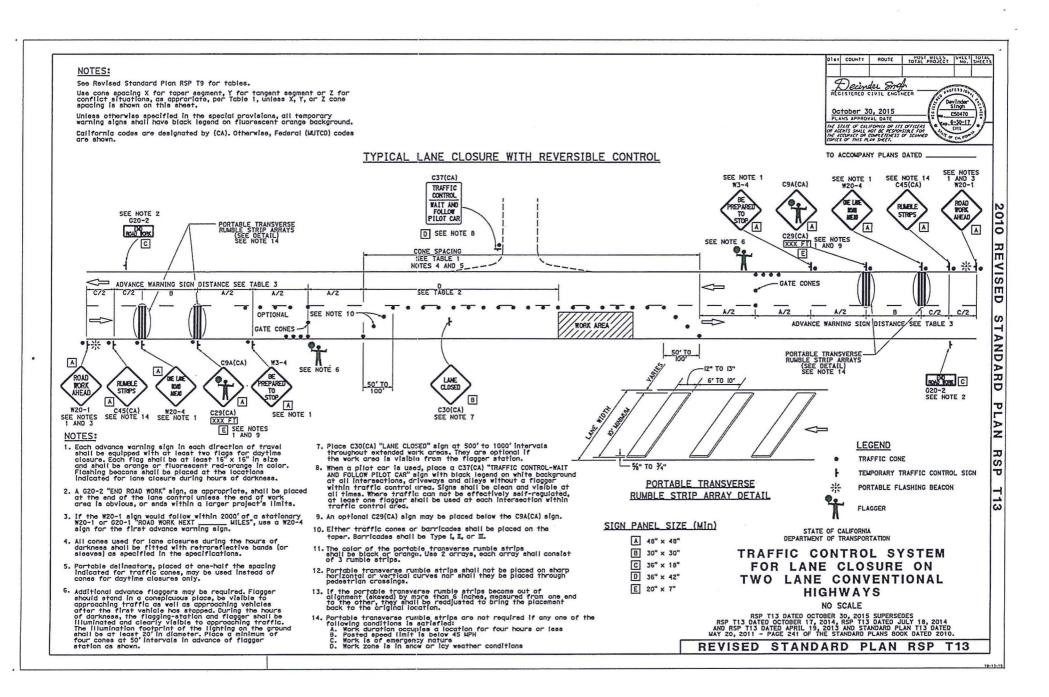
1-32-1

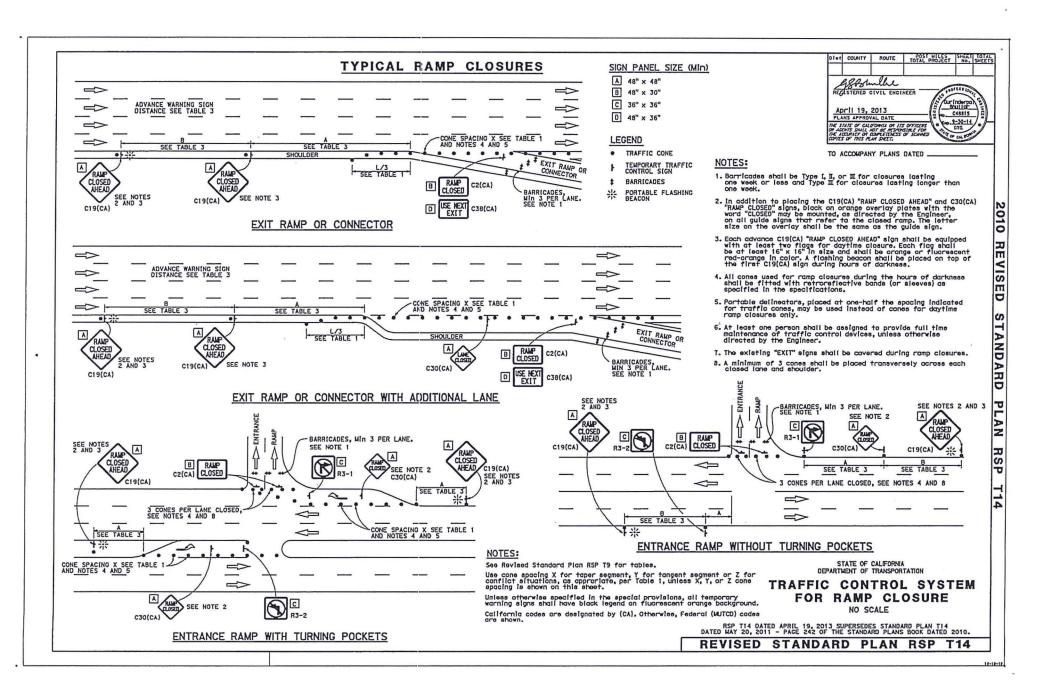


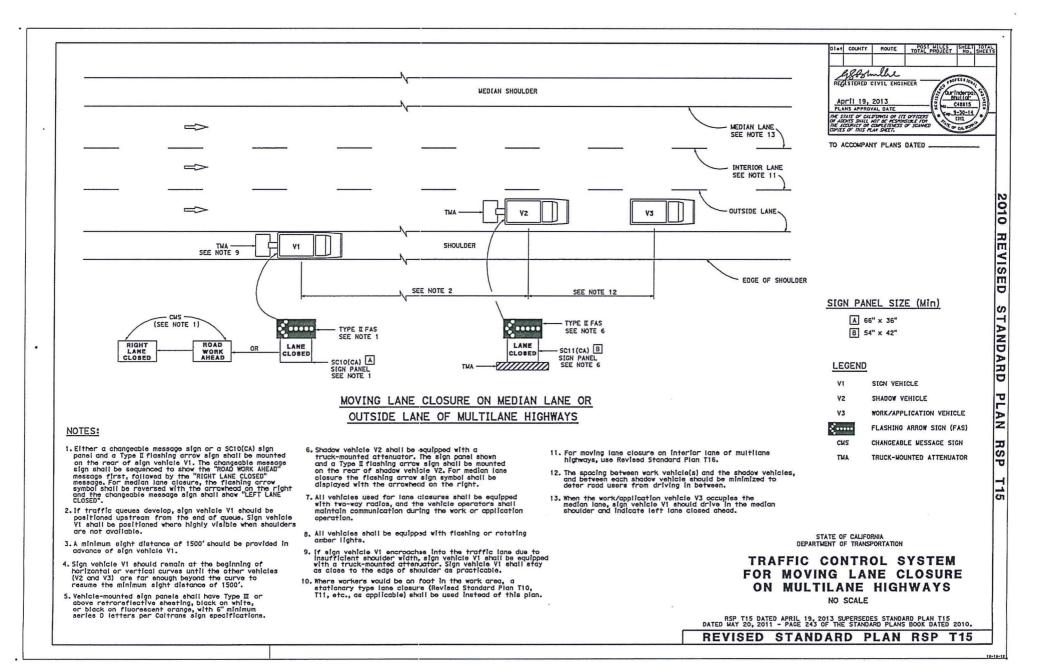




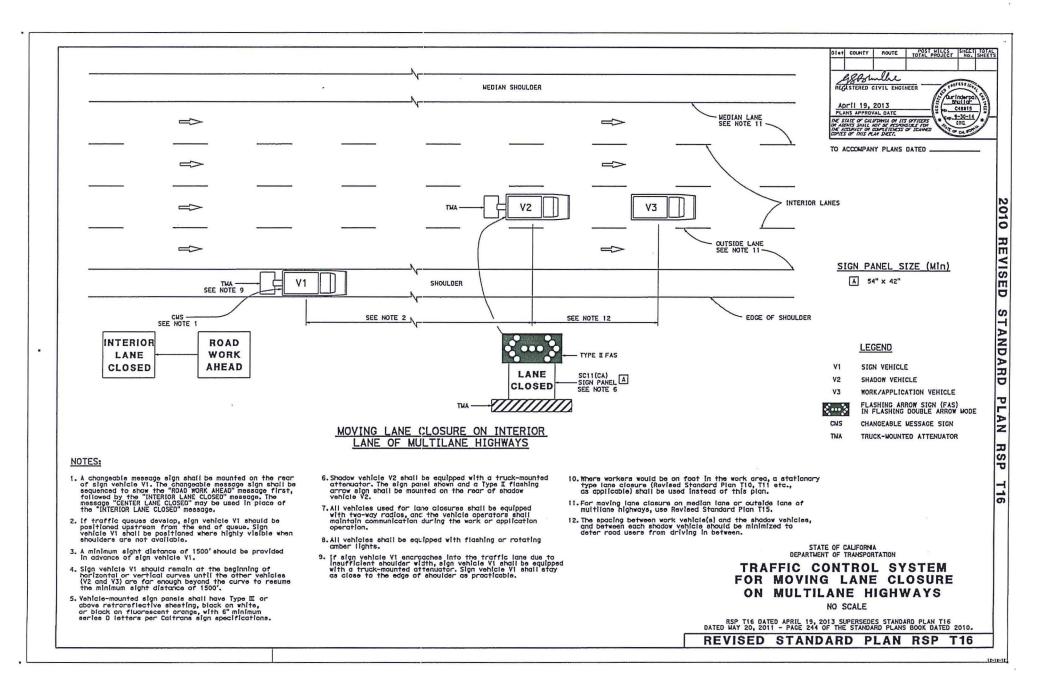


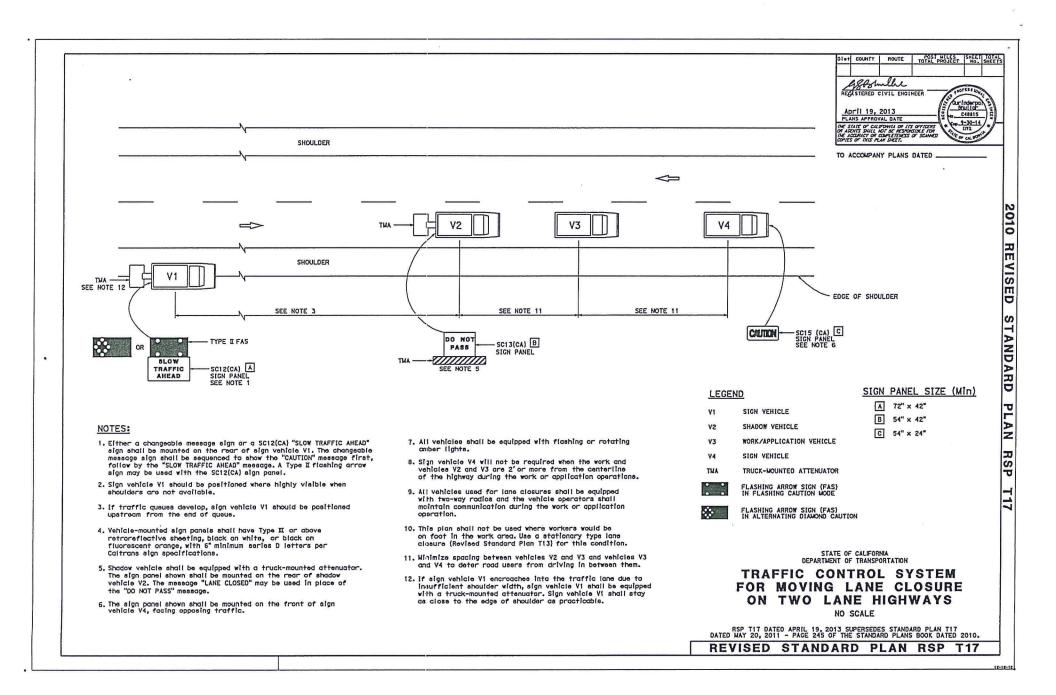


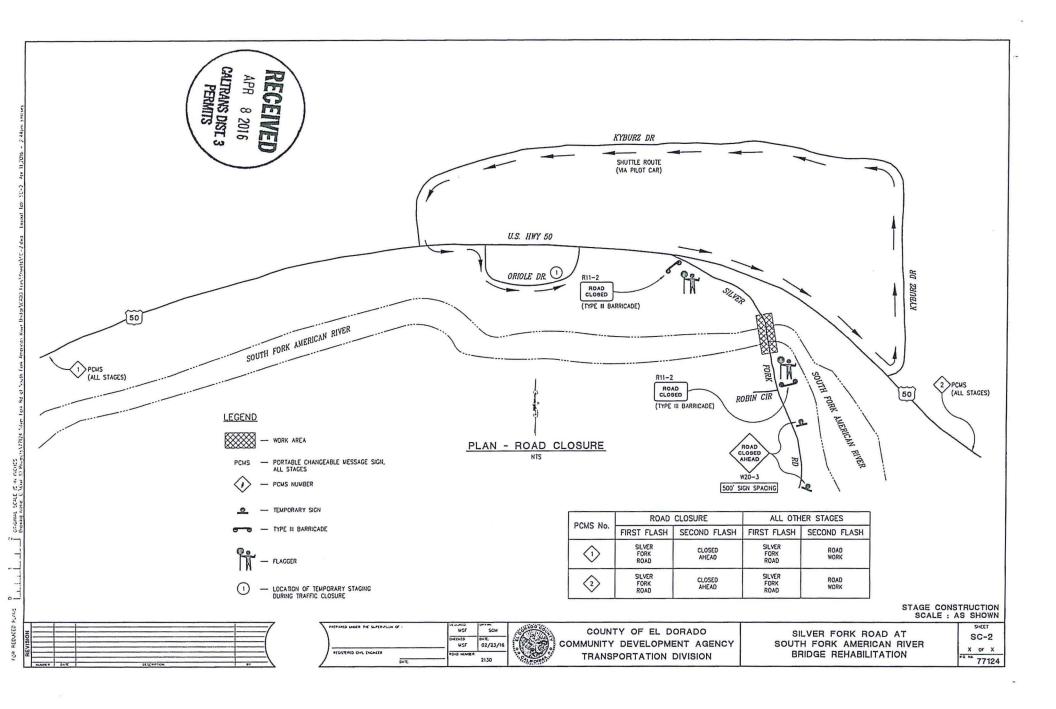




17-0066 E 18 of 25









## **COUNTY OF EL DORADO** COMMUNITY DEVELOPMENT AGENCY TRANSPORTATION DIVISION 2850 FAIRLANE COURT, PLACERVILLE, CA 95667

(530) 621-5900 Fax: (530) 626-0387

TO:	District Encroachmer	nt Permit	Office		
	Caltrans, District 03				
	703 B Street				
	Marysville, CA 95901				
Attent	ion: Encroachment	Permits		Date: March	23, 2016
Regar	ding: Silver Fork Roa	d Bridge	at South For	k American River	
We are sending you: ☐ Sho			p Drawings	□ Attached	□ Specifications
		□ Copy	of letter	□ Prints	□ Agreement
		□ Plan	IS	☐ Change Order	X Encroachment Permit App.
Copie: Descr	s: 1 Date: 3/23/20 iption: Completed En		ent Permit Ap	plication	
These	are transmitted as c	hecked	below:		
	X For approval		□ Approved	as submitted □ Re	esubmit Copies for approval
	☐ For your records		□ Approved	as noted	ubmitCopies for distribution
	□ As requested		□ Returned	for corrections□ R	eturnCorrected prints
	☐ For review/comm	ent	□ Other (in	compliance with gra	ant requirements)
	☐ For bids/proposa	ls, due	□ Prints ret	urned after loan to ເ	ıs
Signe	d:				
	Jon Balzer, S	Senior C	ivil Engineer		

STATE OF CALL	FURNIA • DEPAR	KINENI OF I	KANSP	ORIATION				<b>.</b>		
STANDARD ENCROACHMENT PERMIT APPLICATION							FOR CALTRANS USE			
TR-0100 (REV. 03/2015)  Please type or print clearly your answers. Complete ALL fields, write "N/A" if not applicable.							PERMIT NO. 0315-NTK0679			
Please type or print clearly your answers. Complete <u>ALL</u> fields, write "N/A" if not applicable. This application is not complete until all requirements have been approved.						DIST/CO/RTE/PM				
Permission is requested to encroach on the State Highway right-of-way as follows:						SIMPLEX STAMP				
1. COUNTY   2. ROUTE   3. POSTMILE										
E	El Dorado		US	50	48.649 to	49.130	)	9		
4. ADDRESS OR	STREET NAME			5. CITY						
US 50				Kyburz						
	T (Distance and dire (West) to Kyb				N OF RIGHT-OF-W			DATE OF SIMPLEX STAMP		
8. WORK TO BE I		Juiz Di (La		IMATED ST		oriouidei	_	10. ESTIMATED COMPLETION DATE		
	S CONTRAC	TOR	0. 201	IIIIA CI	5/1/2017			10/31/2017		
11. EXCAVATION		AVG. DEPTH	AVG. V		LENGTH	1/0		SURFACE TYPE		
Service San American	N/A COST WITHIN STAT	N/A		N/A	FUNDING SOUR	I/A		N/A		
12. ESTIMATED		00.00	GH1-0F-1	WAI	FEDER		☐ STA	TE LOCAL PRIVATE		
13.	PRODUCT TYPE	.00.00	DIAME	TER	VOLTAGE / PSIG			14. CALTRANS' PROJECT CODE (ID)		
PIPES	N/A	Α	and occupation	N/A		I/A		N/A		
15. Double P	ermit Parent Pe	ermit Number			N/A					
Applicant's	Reference Number	r / Utility Work	order Nu	mber	771	24				
16. Have your pla	ans been reviewed	by another Ca	Itrans bra	anch?	✓NO	YES (If "Y	YES")	Who?		
17. Completely d	lescribe work to be	e done within S	TATE Hig	hway right-	of-way:					
Attach 6 complete	sets of plans (folder	d to 8.5" x 11") a	ind any at	oplicable spe	cifications, calculati	ons, maps, etc	3.			
	is for TRAFF									
The point	10 101 110 11 1	10 001111	.02 01							
								t the South Fork of the American		
								is anticipated that closure of Silver		
								nd reinstall the bridge girders. The		
				•		•	-	ow traffic volumes. A total of 4 g to travel southbound on Silver Fork		
								oad is re-opened. Additionally, the		
								c control lane closures where traffic		
								o 10 minutes. During the stoppage,		
queues will	not be allowe	ed to reach	US 50	). After e	ach stoppag	e, all accu	umul	ated traffic in both directions will be		
allowed to p	ass through	the work z	one be	fore and	ther stoppag	e is made	€.			
Work dono	within the ST	ATE Highw	vov ria	ht of wa	v is anticipat	nd to inclu	ıdo t	he following: Placement of W20-1,		
								liver Fork Road, CMS boards		
								riate) and piloting of vehicles to/from		
, ,								Silver Fork Road.		
18. Is a City. Cou	nty or other public	agency involve	ed in the	approval of	this project?					
-	ES", check type o	-				d conditions	of ann	proval)		
	RCIAL DEVELOPME									
☐ CATEGOR	RICALLY EXEMPT	☐ NEGATIVE	DECLAR	ATION 🗆	ENVIRONMENTAL	IMPACT REPO	ORT [	☑ OTHER Mitigated Negative Declaration		
								ons A - K on page 2)		
	Y OR ROAD APPR							FENCE		
	ITILITY MODIFICAT	remain distriction of the second section in			LITTIOL ON NEOU	AOING		☐ MAILBOX		
-					EBRATIONS			☐ EROSION CONTROL		
☐ FLAGS, SIGNS, BANNERS, DECORATIONS, PARADES AND CELEBRATIONS ☐ OTHER						V.	LANDSCAPING			

## STATE OF CALIFORNIA • DEPARTMENT OF TRANSPORTATION

#### Page 2 of 3

## STANDARD ENCROACHMENT PERMIT APPLICATION

TR-0100 (REV. 03/2015)

PERMIT NO.		

The following questions must be completed when a City, County or other public agency IS NOT involved in the approval of this project.

Your answers to these questions will assist Departmental staff in identifying any physical, biological, social or economic resources that may be affected by your proposed project within State Highway right-of-way and to determine which type of environmental studies may be required to approve your application for an encroachment permit.

It is the applicant's responsibility for the production of all required environmental documentation and supporting studies and in some cases this may be costly and time consuming. If possible, attach photographs of the location of the proposed project. Please answer these questions to the best of your ability. Provide a description of any "YES" answers (type, name, number, etc.)

A. Will any existing vegetation and/or landscaping within State Highway right-of-way be disturbed?
B. Are there waterways (e.g. river, creek, pond, natural pool or dry streambed) adjacent to or within the limits of the project or State Highway right-of-way?
C. Is the proposed project located within five miles of the coast line?
D. Will the proposed project generate construction noise levels greater than 86 dBA (e.g. jack-hammering, pile driving)?
E. Will the proposed project incorporate land from a public park, recreation area or wildlife refuge open to the public?
F. Are there any recreational trails or paths within the limits of the proposed project or State Highway right-of-way?
G. Will the proposed project impact any structures, buildings, rail lines or bridges within State Highway right-of-way?
H. Will the proposed project impact access to any businesses or residences?
I. Will the proposed project impact any existing public utilities or public services?
J. Will the proposed project impact existing pedestrian facilities, such as sidewalks, crosswalks or overcrossings?
K. Will new lighting be constructed within or adjacent to State Highway right-of-way?
Will this project cause a substantial change in the significance of a historical resource (45 years or older), or cultural resource?  "YES", provide a description)
Is this project on an existing State Highway or street where the activity involves removal of a scenic resource including a significant tree or stand of trees, a k outcropping or a historic building? YES NO (If "YES", provide a description)
Is work being done on the applicant's property?  YES NO (If "YES", attach 6 complete sets of site and grading plans.)
Will the proposed project require the disturbance of soil?  If "YES", estimate the area within State Highway right-of-way in square feet AND acres:  o (ft²) AND 0 (acres)  estimate the area outside of State Highway right-of-way in square feet AND acres:  6,000 (ft²) AND 0.14 (acres)
Will the proposed project require dewatering?  If "YES", estimate total gallons AND gallons/month
. How will any storm water or ground water be disposed of from within or near the limits of the proposed project?  ✓ Storm Drain System ☐ Combined Sewer / Storm System ☐ Storm Water Retention Basin  ☐ Other (explain):

### STANDARD ENCROACHMENT PERMIT APPLICATION

TR-0100 (REV. 03/2015)

PERMIT	NO.			
II.				

#### PLEASE READ THE FOLLOWING CLAUSES PRIOR TO SIGNING THIS ENCROACHMENT PERMIT APPLICATION.

The applicant, understands and herein agrees that an encroachment permit can be denied, and/or a bond required for non-payment of prior or present encroachment permit fees. Encroachment Permit fees may still be due when an application is withdrawn or denied, and that a denial may be appealed, in accordance with the California Streets and Highways Code, Section 671.5. All work shall be done in accordance with the California Department of Transportation's (Department) rules and regulations subject to inspection and approval.

The applicant, understands and herein agrees to the general provisions, special provisions and conditions of the encroachment permit, and to indemnify and hold harmless the State, its officers, directors, agents, employees and each of them (Indemnitees) from and against any and all claims, demands, causes of action, damages, costs, expenses, actual attorneys' fees, judgments, losses and liabilities of every kind and nature whatsoever (Claims) arising out of or in connection with the issuance and/or use of this encroachment permit and the placement and subsequent operation and maintenance of said encroachment for: 1) bodily injury and/or death to persons including but not limited to the Applicant, the State and its officers, directors, agents and employees, the Indemnities, and the public; and 2) damage to property of anyone. Except as provided by law, the indemnification provisions stated above shall apply regardless of the existence or degree of fault of Indemnities. The Applicant, however, shall not be obligated to indemnify Indemnities for Claims arising from the sole negligence and willful misconduct of State, its officers, directors, agents or employees.

An encroachment permit is not a property right and does not transfer with the property to a new owner.

COMPLIANCE WITH THE AMERICANS WITH DISABILITIES ACT (ADA) OF 1990: All work within State Highway right-of-way shall be conducted in compliance with all applicable Federal, State and Local Access laws, regulations and guidelines including but not limited to the Americans with Disabilities Act Accessibility Guidelines (ADAAG), the Public Rights-of-Way Guidelines (PROWG), the Department's current Design Information Bulletin 82, "Pedestrian Accessibility Guidelines for Highway Projects", the Department's Encroachment Permits Manual and encroachment permit.

DISCHARGES OF STORM WATER AND NON-STORM WATER: All work within State Highway right-of-way shall be conducted in compliance with all applicable requirements of the National Pollutant Discharge Elimination System (NPDES) permit issued to the Department, to govern the discharge of storm water and non-storm water from its properties. Work shall also be in compliance with all other applicable Federal, State and Local laws and regulations, and with the Department's Encroachment Permits Manual and encroachment permit. Compliance with the Department's NPDES permit requires amongst other things, the preparation and submission of a Storm Water Pollution Protection Plan (SWPPP), or a Water Pollution Control Program (WPCP), and the approval of same by the appropriate reviewing authority prior to the start of any work. Information on the requirements may also be reviewed on the Department's Construction Website at:

http://www.dot.ca.gov/hg/construc/stormwater

25. NAME OF APPLICANT OR ORGANIZATION					•
County of El Dorado, Community Develor	nent Agency, Transp	oortation Divis	sion		
ADDRESS OF APPLICANT OR ORGANIZATION WHERE PEF 2850 Fairlane Court, Placerville, CA 9566	RMIT IS TO BE MAILED (Inc.)	clude City and Zip C	ode)		
E-MAIL ADDRESS		PHONE NUMBER		FAX NUMBER	
jon.balzer@edcgov.us		530-621-592	0	530-626-038	7
26. NAME OF AUTHORIZED AGENT / ENGINEER (A "Letter	d if different from #	25) ISALE	TTER OF AUTHORIZ	RIZATION ATTACHED?	
				☐ YES	□ №
ADDRESS OF AUTHORIZED AGENT / ENGINEER (Include Ci	ity and Zip Code)				
E-MAIL ADDRESS	1	PHONE NUMBER		FAX NUMBER	
27. NAME OF BILLING CONTACT (Same as #25 🗸 Same	as #26 🔲 )				
BILLING ADDRESS WHERE INVOICE(S) IS/ARE TO BE MAIL		ode)			
2850 Fairlane Court, Placerville, CA 95	667				
E-MAIL ADDRESS		PHONE NUMBER		FAX NUMBER	
28. SIGNATURE OF APPLICANT OR AUTHORIZED AGENT	29. PRINT OR TYPE NAME		30.TITLE		31. DATE
A. I	Jon Balzer		Senior Civ	il Engineer	03/23/16
1			17	-0066 E 25 c	