

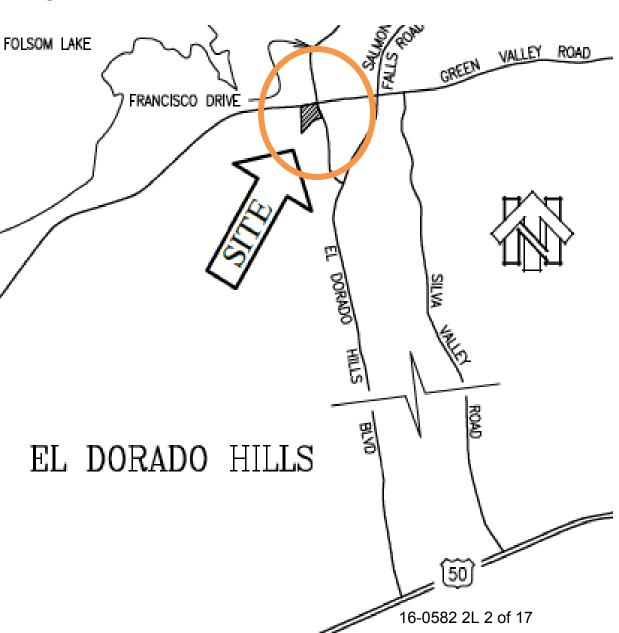
The Pavilions (El Dorado Hills Memory Care)
Planned Development Permit PD16-0003
Applicant: JDA Architects

Planning Commission December 14, 2017

Project Location

 Located in El Dorado Hills

- Approximately4 miles north ofU.S. 50
- Southwest corner of Green Valley Road and Francisco Drive

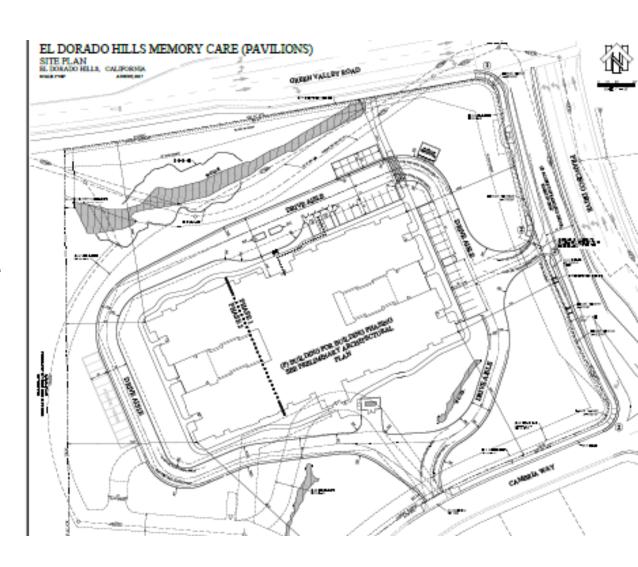


Project Location

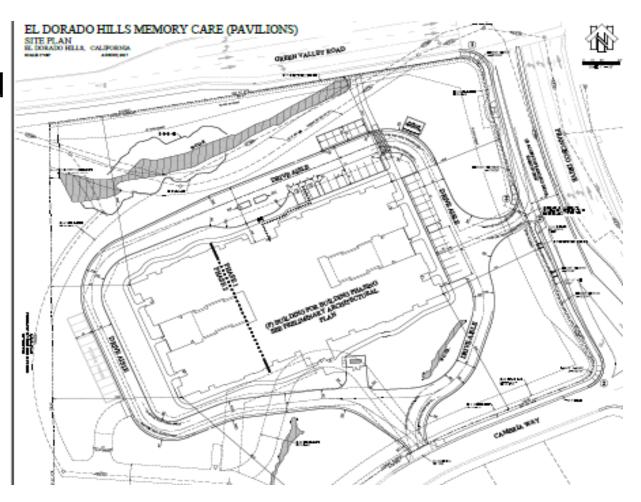
- Vacant Site
- 6.85 acres in size
- Commercial
 Land Use and
 Zoning
 Designations
- Surrounding Commercial/R esidential Uses



- Proposed MemoryCare Facility
 - ➤ Dementia and Alzheimer's
 - >38,784 square
 - feet
 - ➤64-resident beds



- Accesses offFrancisco Drive andCambria Way
- ➤ 42 off-street parking stalls (including 12 reserve stalls)
- ➤ Public Water and Sewer service



- On-site landscaping
- ➤On-site pedestrian walkways
- ➤ Monument Signs





ELEVATION PLAN



RENDERING | SOUTH ELEVATION



THE PAVILIONS AT EL DORADO HILLS





RENDERING | NORTH ELEVATIO

FRONTIER Sierra Capital & Investment THE PAVILIONS AT EL DORADO HILLS



ANALYSIS

- Consistent
 - ➤ General Plan
 - > Zoning Ordinance
- Environmental Analysis
 - Initial Study/Mitigated Negative Declaration prepared
 - > Impacts to Biological Resources
 - Mitigation Measures applied
- > Conditions of Approval applied

Recommendation

➤ Planning Commission:

 Adopt Mitigated Negative Declaration and Mitigation Monitoring Reporting Program

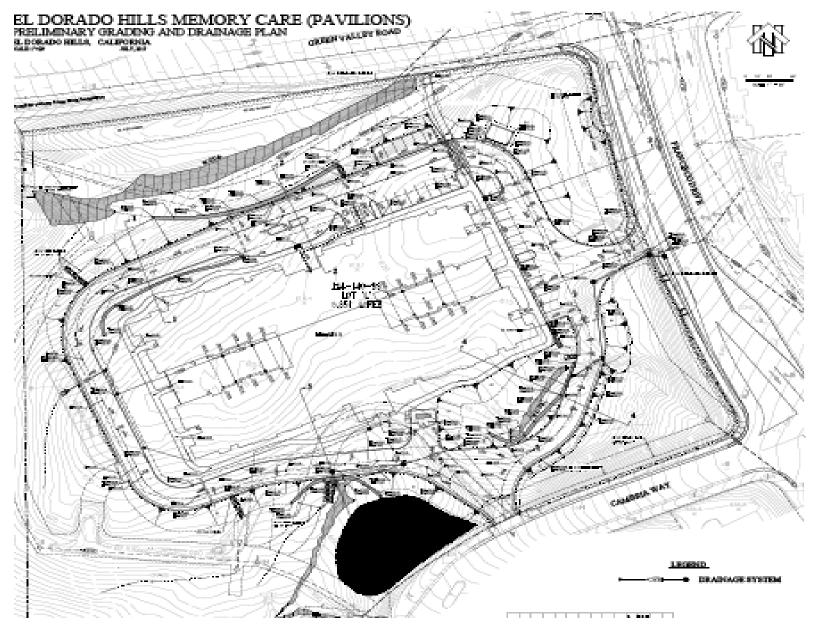
 Approve Planned Development Permit PD16-0003 based on the Findings and Conditions of Approval

 Adopt the Map Amendment removing a portion of vehicular access restriction along Francisco Drive

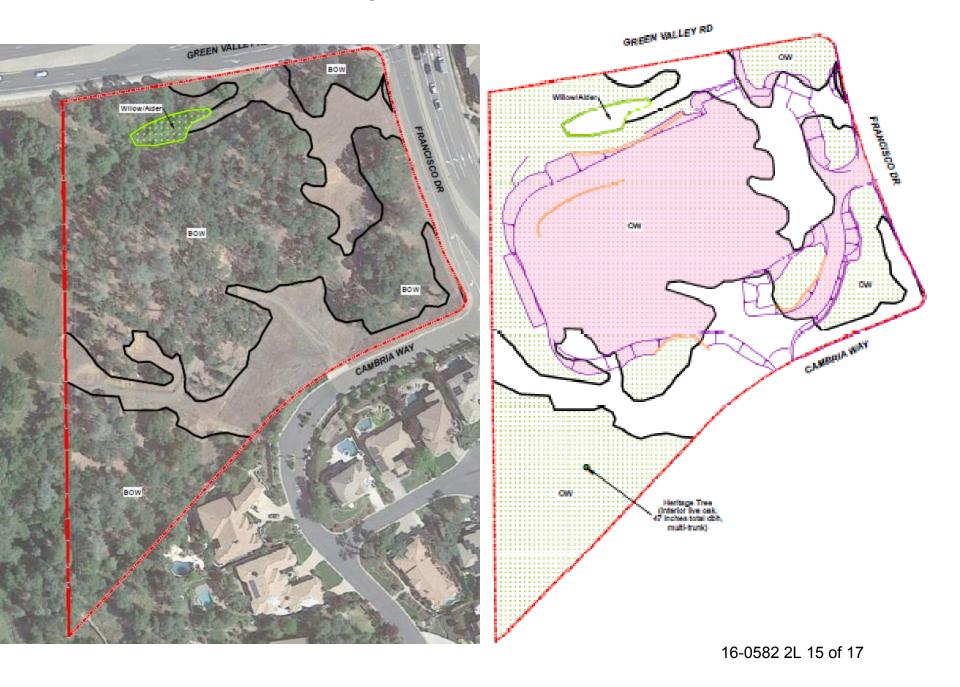
END of Presentation

Supplemental slides

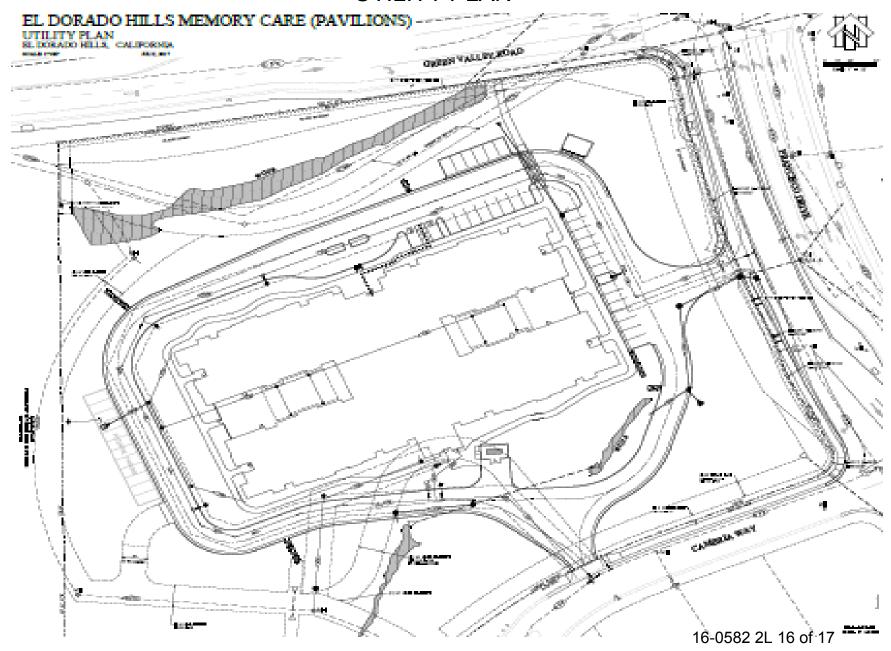
PRELIMINARY GRADING/DRAINAGE PLAN



OAK TREE PLAN



UTILITY PLAN



EXTERIOR ELEVATION- PHASE 1 AND 2



PHASE 1 (SCREENED BACK) & PHASE 2 | SCHEMATIC ELEVATIONS & SECTION