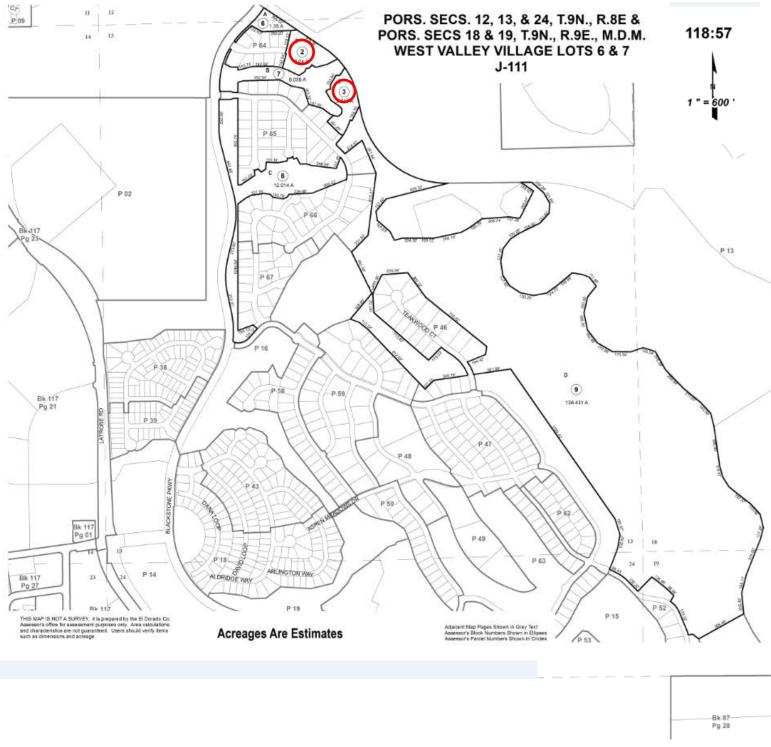


### West Valley Village Lot 6 and 7, Unit 2 Final Map File No. TM06-1409 F-3

18-0174 D 1 of 25



Rev. Feb 28, 2014

Assessor's Map Bk. 118, Pg. 57 County of El Dorado, CA

### Exhibit B – Assessor's Parcel Map

18-0174 D 2 of 25

## **OWNERS OF RECORD**

WEST VALLEY LLC (LOT 6 & 7) 1073 CREEKSIDE RIDGE DRIVE ROSEVILLE, CA 95678

CH BLACKSTONE, LP (LOT 5) 1073 CREEKSIDE RIDGE DRIVE ROSEVILLE, CA 95678

APPLICANT WEST VALLEY LLC 1073 CREEKSIDE RIDGE DRIVE ROSEVILLE, CA 95678

## ENGINEER

Civil Engineering \* Land Surveying \* Land Planning 3233 Monier Circle, Rancho Cordova, CA 95742 T (916) 638-0919 + F (816) 638-2479 + www.ctaes.net

 $\frac{\text{MAP SCALE}}{1" = 100'}$ 

**CONTOUR INTERVAL** CONTOUR INTERVAL = 5 FEET

SOURCE OF TOPOGRAPHY AERIAL PHOTOGRAPHY

SECTION, TOWNSHIP and RANGE SECTIONS 13 & 24, T.9 N., R.8 E. M.D.M.

**ASSESSOR'S PARCEL NUMBERS** A.P.N. 118-160-22 (LOT 6), A.P.N. 118-160-16 (LOT 7), A.P.N. 118-160-27, A.P.N. 118-160-21, AND A.P.N. 118-160-15

### EXISTING ZONING

VALLEY VIEW SPECIFIC PLAN ESTATE RESIDENTIAL DISTRICT, ER-2 MULTI-USE OPEN SPACE, VV-0S TOTAL AREA 218.03 ACRES

## TOTAL NO. of LOTS/AREA per LARGE LOT

105 ER-2 LOTS 38.27 AC.
LOT R1 (ROADWAY) 1.30 AC.
LOT R2 (ROADWAY) 3.85 AC.
LOT R3 (ROADWAY) 4.75 AC.
LOT A (UTILITY CORRIDOR) 0.31 AC.
LOTS AA, BB, CC, DD (OPEN SPACE)169.55 AC.
TOTAL AREA 218.03 AC.

. 0.51

# UNITS PER ACRE. MINIMUM LOT AREA

12,000 SQUARE FEET

WATER SUPPLY and SEWAGE DISPOSAL EL DORADO IRRIGATION DISTRICT

### PROPOSED STRUCTURAL FIRE PROTECTION

EL DORADO HILLS COUNTY WATER DISTRICT (FIRE DEPARTMENT)

### DATE OF PREPARATION

MARCH, 2006 REVISED: OCTOBER, 2006 REVISED: APRIL, 2007 REVISED: OCTOBER, 2008 REVISED: NOVEMBER, 2008 REVISED: MAY, 2014

### PHASING PLAN NOTICE

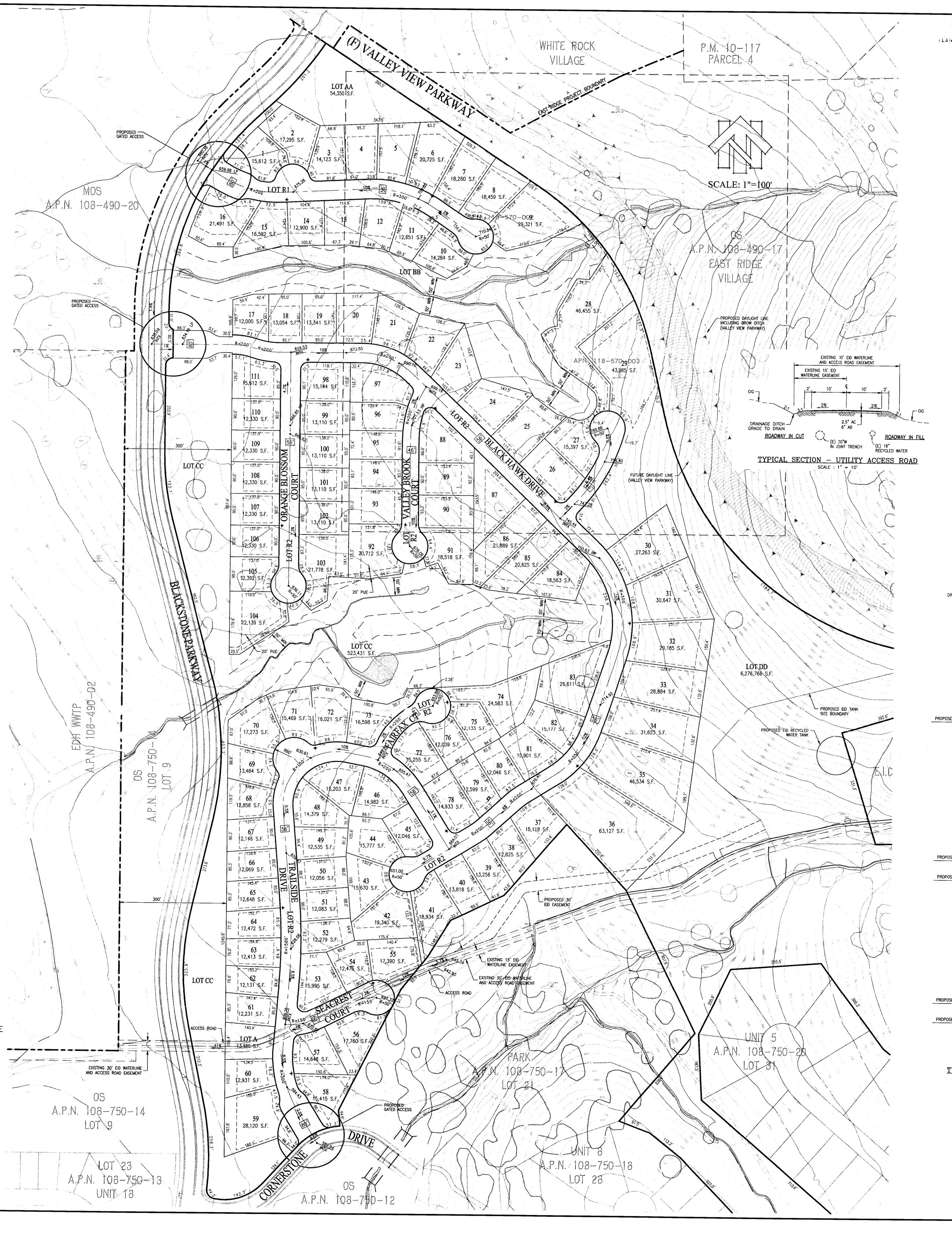
THE SUBDIVIDER MAY FILE MULTIPLE FINAL MAPS FOR THIS PROJECT. THE SUBDIVIDER SHALL NOT BE REQUIRED TO DEFINE THE NUMBER OR CONFIGURATION OF THE PROPOSED MULTIPLE FINAL MAPS. (PER THE SUBDIVISION MAP ACT, SECTION 66456.1)

### **ENGINEER'S CERTIFICATE**

I HEREBY CERTIFY THAT TO THE BEST OF MY KNOWLEDGE THE LAND DEVELOPMENT KNOWN AS "WEST VALLEY VILLAGE, LOTS 4, 5, 6, 7 & 8 OF THE "VALLEY VIEW SPECIFIC PLAN" HAS BEEN DESIGNED IN ACCORDANCE WITH THE SPECIFICATIONS AND GUIDELINES ESTABLISHED BY THE COUNTY OF EL DORADO.

DAVID R. CROSARIOL R.C.E. 34520

DATE



22 A. D. 5 FLANNING DEPARTMENT

# **REVISED TENTATIVE MAP**

# WEST VALLEY VILLAGE, LOT 6 & 7 LOTS 2 & 3 OF S.D. J-111

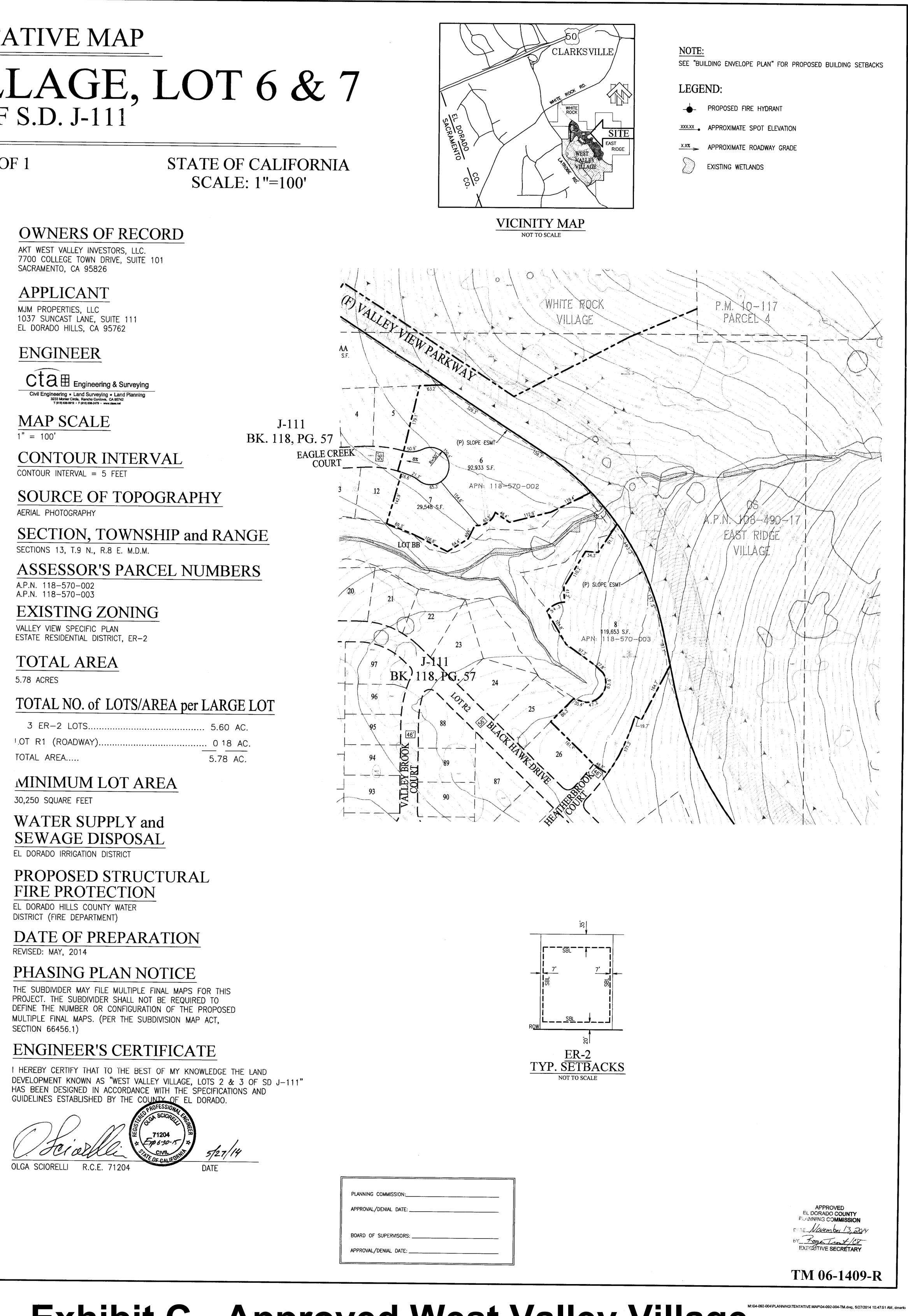
### COUNTY OF EL DORADO MAY, 2014 62' RIGHT OF WAY DRAINAGE DITCH TYPICAL ROUGH GRADE SECTION VALLEY VIEW PARKWAY (FROM BLACKSTONE PARKWAY TO STA. 46+00±) SCALE : 1" = 20' 62' RIGHT OF WAY DRAINAGE DITCH-TYPICAL ROUGH GRADE SECTION VALLEY VIEW PARKWAY (FROM STA. 49+00± TO 55+00±) SCALE : 1" = 20' 62' RIGHT OF WAY DRAINAGE DITCH-TYPICAL ROUGH GRADE SECTION VALLEY VIEW PARKWAY (FROM STA. 46+00± TO 49+00±) SCALE : 1" = 20' EXISTING 30' EID EASEMENT 9.5' 20 PROPOSED PAD 2:1 MAX NAX POSED PAD 9.5' (P) 16" RECYCLED WATER <u> → > | </u> RECYCLED WATER (P)8"SS DOMESTIC WATER (E) 30"W-/ IN JOINT TRENCH <u>TYPICAL SECTION – A COURT</u> 60' RIGHT OF WAY SCALE : 1" = 10' 56' 9.5' 18' <sup>1</sup> 9.5' PROPOSED PAD 2:1 MAX 16' 16' PROPOSED PAD PROPOSED PAD 2:1 MAX 2:1 MAX PROPOSED PAD (P) RECYCLED WATER (P) SANITARY SEWER $\frac{\text{TYPICAL SECTION} - D \text{ COURT}}{56' \text{ RIGHT OF WAY}}$ $\frac{56' \text{ RIGHT OF WAY}}{\text{SCALE : 1" = 10'}}$ PROPOSED PAD 2:1 MAX PROPOSED PAD PROPOSED PAD 2:1 MAX 2:1 MAX PROPOSED PAD (P) RECYCLED WATER (P) SANITARY SEWER <u> TYPICAL SECTION – TRAILSIDE STREET, BLACK HAWK DRIVE & EAGLE CREEK COURT</u> 56' RIGHT OF WAY SCALE : 1'' = 10'PROPOSED PAD 2:1 MAX PROPOSED PAD 2:1 MAX PROPOSED PAD PROPOSED PAD 2: (P) RECYCLED WATER -

<u>TYPICAL SECTION – HEATHERBROOK, FAIRFAX & SEACREST COURTS</u> <u>46' RIGHT OF WAY</u> SCALE : 1" = 10'

# SHEET 1 OF 1

5.78 ACRES

30,250 SQUARE FEET



# Exhibit C - Approved West Valley Village Lot 6 & 7, Unit 2 Tentative Map

# WEST VALLEY VILLAGE, LOT 6 & 7 UNIT 2

BEING LOTS 2 & 3 OF LARGE LOT FINAL MAP OF WEST VALLEY VILLAGE LOTS 6 & 7, S.D. J-111 LYING WITHIN THE WEST  $\frac{1}{2}$  OF SECTION 13. T.9N, R.8E., M.D.M.

COUNTY OF EL DORADO DECEMBER, 2017 STATE OF CALIFORNIA SHEET 1 OF 3



#### **OWNER'S STATEMENT**

THE UNDERSIGNED OWNER OF RECORD TITLE INTEREST HEREBY CONSENTS TO THE PREPARATION AND FILING OF THIS MAP AND HEREBY CONVEYS AND OFFERS FOR DEDICATION TO THE COUNTY OF EL DORADO LOT R AS SHOWN HEREON, INCLUDING THE UNDERLYING FEE THERETO FOR ANY AND ALL PUBLIC PURPOSES.

THE UNDERSIGNED FURTHER MAKES AN IRREVOCABLE OFFER OF DEDICATION TO THE COUNTY OF EL DORADO FOR OTHER PUBLIC WAYS AND DRAINAGE FACILITIES SHOWN HEREON OR CONSTRUCTED WITHIN THE SUBDIVISION FOR ANY AND ALL PUBLIC PURPOSES INCLUDING IMPROVEMENTS AND MAINTENANCE, SUBJECT TO THE PROVISION THAT SAID STREETS AND OTHER PUBLIC WAYS, DRAINAGE EASEMENTS AND FACILITIES WILL NOT BE IMPROVED OR MAINTAINED BY THE COUNTY OF EL DORADO BUT WILL BE THE RESPONSIBILITY OF THE OWNERS OF THE LOTS IN THE SUBDIVISION ACTING THROUGH A LEGAL ENTITY APPROVED BY THE BOARD OF SUPERVISORS OF THE COUNTY OF EL DORADO HAVING THE POWER OF ASSESSMENT. IF FOR ANY REASON THE ENTITY IS NOT FORMED OR IS DISSOLVED, MAINTENANCE SHALL BE THE RESPONSIBILITY OF THE OWNERS OF THE LOTS IN THE SUBDIVISION. THE OWNER RESERVES AND SHALL FURTHER RESERVE THROUGH ANY CONVEYANCE OF TITLE HEREAFTER GRANTED, THE RIGHT TO CONVEY EASEMENTS FOR ROAD AND UTILITY PURPOSES WHICH SHALL BE BENEFICIAL TO ANY OR ALL LOTS SHOWN HEREON OR FOR ADJACENT PROPERTIES HERETO, OVER, UNDER AND ACROSS THE STREETS, OTHER PUBLIC WAYS AND EASEMENTS SHOWN OR CONVEYED HEREON.

THE UNDERSIGNED OWNER ALSO HEREBY OFFERS TO THE COUNTY OF EL DORADO, ON BEHALF OF THE PUBLIC, THE FOLLOWING EASEMENTS FOR THOSE CERTAIN COMPANIES AND PUBLIC ENTITIES, WHICH WILL PROVIDE SERVICES:

A. PUBLIC UTILITY EASEMENTS FOR OVERHEAD AND UNDERGROUND WIRES, CONDUITS, PIPELINES, POLES, GUY WIRES, ANCHORS AND APPURTENANT FIXTURES, WITH THE RIGHT TO TRIM AND REMOVE LIMBS, TREES AND BRUSH THEREFROM, OVER, UNDER AND ACROSS THE STREETS AND OTHER PUBLIC WAYS SHOWN OR CONVEYED HEREON, TOGETHER WITH THE FIVE FEET (5') ON BOTH SIDES OF ALL SIDE LOT LINES, EXTENDING FROM THE STREET RIGHT-OF-WAYS SHOWN HEREON ALONG SAID SIDE LOT LINES A DISTANCE OF FIFTY FEET (50') AND THOSE STRIPS OF LAND DELINEATED AS PUBLIC UTILITY EASEMENTS (P.U.E.) HEREON.

B. RIGHTS OF ACCESS OVER AND ACROSS ANY PORTION OF LOT "R" AND THOSE STRIPS OF LAND DELINEATED AS PUBLIC UTILITY EASEMENTS (P.U.E.) HEREON FOR THE PURPOSE OF INSPECTING, MAINTAINING OR REPLACING ON SITE FACILITIES.

C. SLOPE EASEMENTS, 12.5' WIDE, OR AS SHOWN HEREON, CONTIGUOUS TO ALL STREETS OR FIVE FEET (5') BEYOND THE TOP OF CUT OR TOE OF FILL, WHICHEVER IS LARGER FOR ROAD SLOPE MAINTENANCE PURPOSES.

D. EASEMENTS FOR DRAINAGE AND APPURTENANT DRAINAGE STRUCTURES AND PIPES WITHIN THE DRAINAGE EASEMENTS SHOWN HEREON AND FIVE FEET (5') ON EACH SIDE OF ALL NATURAL OR CONSTRUCTED DRAINAGE WAYS WHICH EXIST WITHIN THE SUBDIVISION.

E. POSTAL EASEMENTS, FIVE FEET (5') ADJACENT TO ALL STREET RIGHT-OF-WAYS.

ALL OFFERS MADE HEREIN ARE IRREVOCABLE AND SHALL REMAIN OPEN IN PERPETUITY DESPITE A REJECTION OF SUCH OFFER BY THE APPLICABLE PUBLIC ENTITY.

AKT WEST VALLEY INVESTORS, LLC., A CALIFORNIA LIMITED LIABILITY COMPANY

#### PLANNING AND BUILDING DIRECTOR'S STATEMENT

I, ROGER TROUT, HEREBY STATE THAT THIS FINAL MAP CONFORMS SUBSTANTIALLY TO THE TENTATIVE MAP OF THIS SUBDIVISION APPROVED ON NOVEMBER 13, 2014 BY THE PLANNING COMMISSION AND ANY APPROVED ALTERATIONS THEREOF AND THAT ALL CONDITIONS IMPOSED UPON SAID APPROVALS HAVE BEEN SATISFIED.

DATE: \_\_\_\_\_

ROGER TROUT DIRECTOR, PLANNING AND BUILDING DEPARTMENT COUNTY OF EL DORADO, CALIFORNIA BY: \_\_\_\_\_

PRINCIPAL PLANNER COUNTY OF EL DORADO, CALIFORNIA

### COUNTY ENGINEER'S STATEMENT

I, ANDREW S. GABER, HEREBY STATE THAT ALL THE REQUIRED CONSTRUCTION PLANS AND SPECIFICATIONS WERE APPROVED AND THAT THE SUBDIVIDER HAS EXECUTED THE NECESSARY AGREEMENT AND SUBMITTED THE REQUIRED SECURITY TO SECURE COMPLETION OF THE REQUIRED IMPROVEMENTS FOR THE SUBDIVISION.

DATED:\_\_\_\_\_

ANDREW S. GABER RCE 45187 COUNTY ENGINEER, DEPARTMENT OF TRANSPORTATION COUNTY OF EL DORADO, CALIFORNIA

#### COUNTY SURVEYOR'S STATEMENT

I HAVE EXAMINED THE MAP, THE SUBDIVISION AS SHOWN IS SUBSTANTIALLY THE SAME AS IT APPEARED ON THE TENTATIVE MAP, IF REQUIRED, AND ANY APPROVED ALTERATIONS THEREOF. ALL PROVISIONS OF CHAPTER 2 OF THE SUBDIVISION MAP ACT AND OF ANY LOCAL ORDINANCES APPLICABLE AT THE TIME OF APPROVAL OF THE TENTATIVE MAP, IF REQUIRED, HAVE BEEN COMPLIED WITH. I AM SATISFIED THAT THE MAP IS TECHNICALLY CORRECT.

NAME:
TITLE:

#### NOTARY ACKNOWLEDGMENT

A NOTARY PUBLIC OR OTHER OFFICER COMPLETING THIS CERTIFICATE VERIFIES ONLY THE IDENTITY OF THE INDIVIDUAL WHO SIGNED THE DOCUMENT TO WHICH THIS CERTIFICATE IS ATTACHED, AND NOT THE TRUTHFULNESS, ACCURACY, OR VALIDITY OF THAT DOCUMENT.

STATE OF CALIFORNIA )
SS
COUNTY OF \_\_\_\_\_\_\_)
ON \_\_\_\_\_\_, BEFORE ME,\_\_\_\_\_\_

PERSONALLY APPEARED \_\_\_\_\_\_, WHO PROVED TO ME ON THE BASIS OF SATISFACTORY EVIDENCE, TO BE THE PERSON(S) WHOSE NAME(S) IS/ARE SUBSCRIBED TO THE WITHIN INSTRUMENT AND ACKNOWLEDGED TO ME THAT HE/SHE/THEY EXECUTED THE SAME IN HIS/HER/THEIR AUTHORIZED CAPACITY(IES), AND THAT BY HIS/HER/THEIR SIGNATURE(S) ON THE INSTRUMENT THE PERSON(S), OR THE ENTITY UPON BEHALF OF WHICH THE PERSON(S) ACTED, EXECUTED THE INSTRUMENT.

I CERTIFY UNDER PENALTY OF PERJURY UNDER THE LAWS OF THE STATE OF CALIFORNIA THAT THE FOREGOING PARAGRAPH IS TRUE AND CORRECT.

WITNESS MY HAND.

PRINCIPLE COUNTY OF BUSINESS

\_\_\_\_

NAME \_\_\_\_\_

COMMISSION EXPIRES: \_\_\_\_\_

COMMISSION NO: \_\_\_\_

#### SURVEYOR'S STATEMENT

THIS MAP WAS PREPARED BY ME OR UNDER MY DIRECTION, THE SURVEY IS TRUE AND COMPLETE AND IS BASED UPON A FIELD SURVEY IN CONFORMANCE WITH THE REQUIREMENTS OF THE SUBDIVISION MAP ACT AND LOCAL ORDINANCES AT THE REQUEST OF AKT WEST VALLEY INVESTERS, LLC IN DECEMBER, 2015. I HEREBY STATE THAT THIS FINAL MAP SUBSTANTIALLY CONFORMS TO THE CONDITIONALLY APPROVED TENTATIVE MAP AND THAT THE MONUMENTS WILL BE OF THE CHARACTER AND WILL OCCUPY THE POSITIONS INDICATED AND WILL BE SET BY DECEMBER, 2018 AND THAT SAID MONUMENTS WILL BE SUFFICIENT TO ENABLE THE SURVEY TO BE RETRACED.

	NO.5914 Exp.12-31-2018
LS 5914	Contraction of the second seco
	Pression OR
-	

DATE: \_\_\_\_\_

RICHARD L. BRINER, L.S. 5084 COUNTY SURVEYOR COUNTY OF EL DORADO, CALIFORNIA

BY:\_\_\_\_

. A

PHILIP R. MOSBACHER, L.S. 7189 DEPUTY SURVEYOR COUNTY OF EL DORADO, CALIFORNIA

### COUNTY TAX COLLECTOR'S STATEMENT

I, C.L. RAFFETY, HEREBY STATE THAT, ACCORDING TO THE RECORDS OF THIS OFFICE, THERE ARE NO LIENS AGAINST THIS SUBDIVISION OR ANY PART THEREOF FOR UNPAID STATE, COUNTY, MUNICIPAL OR LOCAL TAXES OR SPECIAL ASSESSMENTS COLLECTED AS TAXES, EXCEPT TAXES OR SPECIAL ASSESSMENTS NOT YET PAYABLE, PROVIDED THAT THE FINAL MAP IS ACCEPTED FOR RECORD AND FILED PRIOR TO THE NEXT SUCCEEDING LIEN DATE.

BY: \_\_\_\_

DATE: \_\_\_\_\_

C.L. RAFFETY TAX COLLECTOR COUNTY OF EL DORADO, CALIFORNIA DEPUTY

#### **BOARD CLERK'S STATEMENT**

I, JAMES S. MITRISIN, HEREBY STATE THAT THE BOARD OF SUPERVISORS, BY ORDER ON \_\_\_\_\_\_, ADOPTED AND APPROVED THIS FINAL MAP OF THIS SUBDIVISION, AND ACCEPT ON BEHALF OF THOSE PUBLIC ENTITIES WHICH WILL PROVIDE SERVICES, SUBJECT TO THE PURVEYORS CONSTRUCTION STANDARDS, THE EASEMENTS SHOWN HEREON AND AS OFFERED FOR DEDICATION EXCEPT DRAINAGE EASEMENTS AND FACILITIES, AND LOT 'R', WHICH ARE HEREBY REJECTED AND DID ALSO ABANDON THE EASEMENT REFERENCED IN THE NOTES.

DATE: \_\_\_\_\_

JAMES S. MITRISIN CLERK OF THE BOARD OF SUPERVISORS COUNTY OF EL DORADO, CALIFORNIA

BY: \_\_\_\_\_ DEPUTY

#### COUNTY RECORDER'S CERTIFICATE

FILED THIS \_\_\_\_\_\_ DAY OF \_\_\_\_\_\_, 20\_\_\_\_ AT \_\_\_\_:\_\_\_., IN BOOK \_\_\_\_\_, OF MAPS, AT

PAGE\_\_\_\_\_, DOCUMENT NO.\_\_\_\_\_, AT THE REQUEST OF AKT WEST VALLEY INVESTORS LLC.

TITLE TO THE LAND INCLUDED IN THIS SUBDIVISION IS GUARANTEED BY TITLE CERTIFICATE NO.

\_\_\_\_ PREPARED BY PLACER TITLE COMPANY AND IS ON FILE IN THIS OFFICE.

WILLIAM E. SCHULTZ COUNTY RECORDER, CLERK COUNTY OF EL DORADO, CALIFORNIA

DEPUTY



BY:

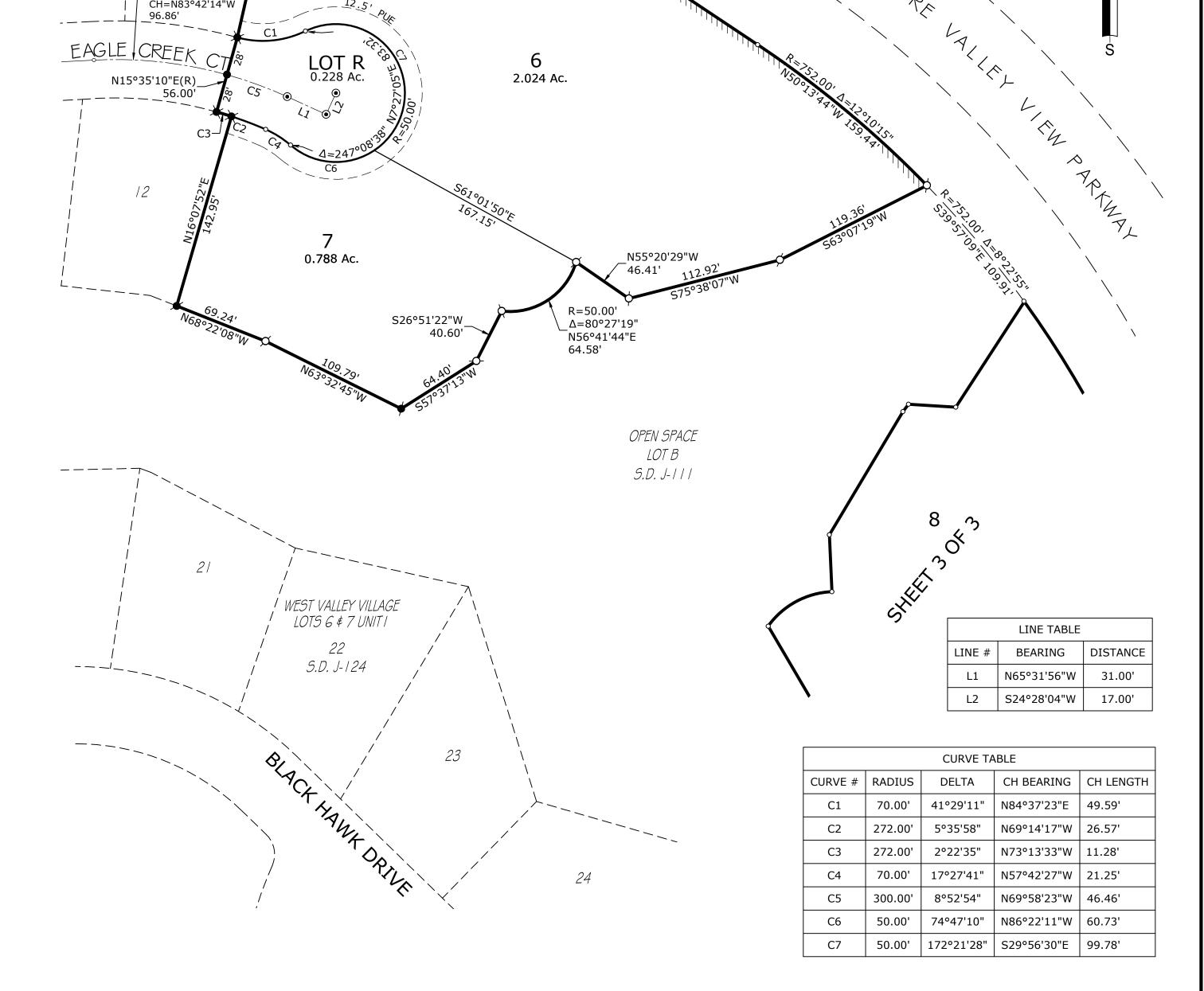




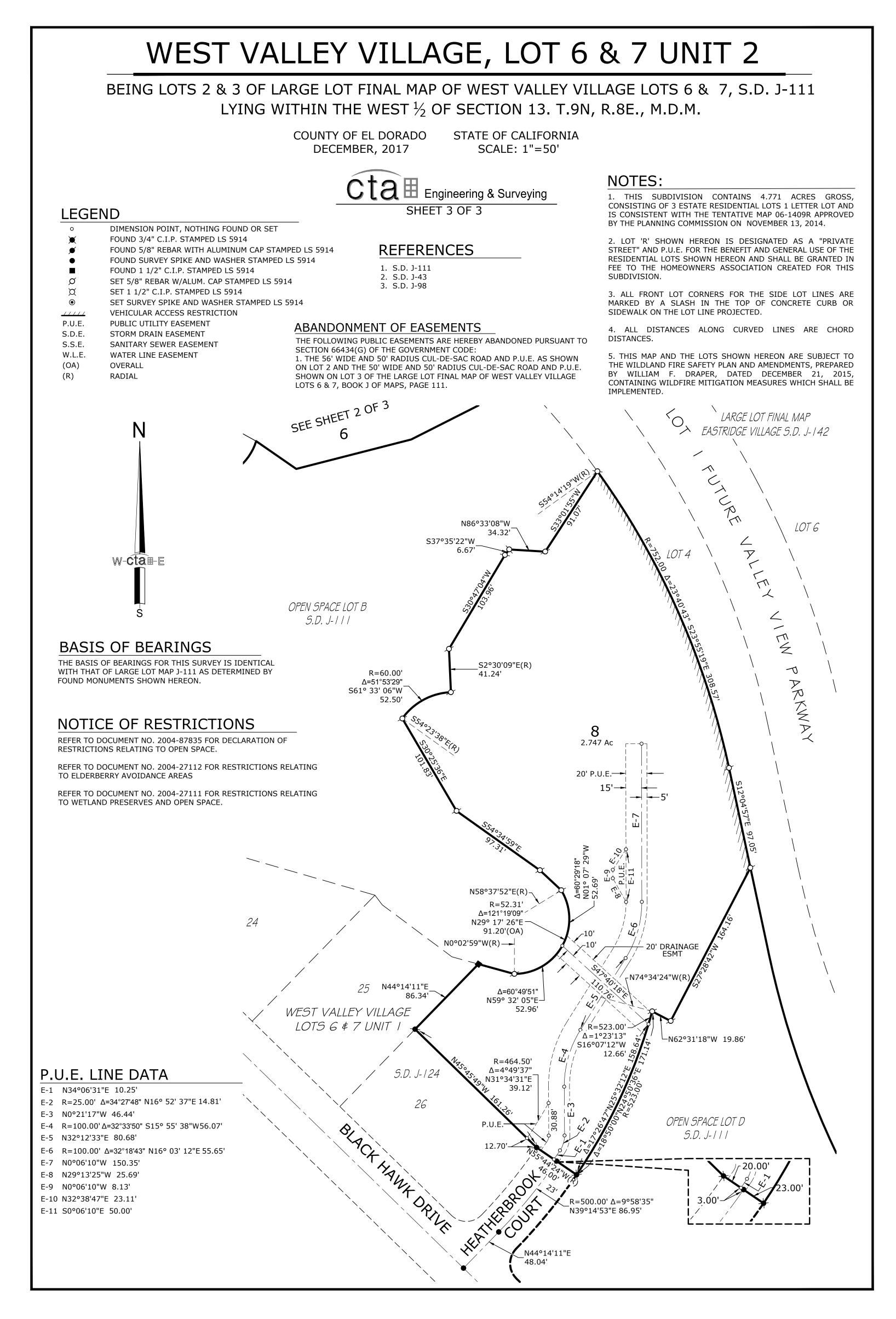
# WEST VALLEY VILLAGE, LOT 6 & 7 UNIT 2

BEING LOTS 2 & 3 OF LARGE LOT FINAL MAP OF WEST VALLEY VILLAGE LOTS 6 & 7, S.D. J-111 LYING WITHIN THE WEST  $\frac{1}{2}$  OF SECTION 13. T.9N, R.8E., M.D.M.

LYING WITHIN	I THE WEST $\frac{1}{2}$ OF SECTION 13. 1.9	N, R.8E., M.D.M.
NOTES:	UNTY OF EL DORADO STATE OF CALIFOR DECEMBER, 2017 SCALE: 1"=50'	NIA
1. THIS SUBDIVISION CONTAINS 4.771 ACRES GROSS, CONSISTING OF 3 RESIDENTIAL LOTS AND 1 LETTER LOT AND IS CONSISTENT WITH THE TENTATIVE MAP 06-1409R APPROVED BY THE PLANNING COMMISSION ON NOVEMBER 13, 2014.	Ctal Engineering & Surveying	REFERENCES 1. S.D. J-111 2. S.D. J-43
2. LOT 'R' SHOWN HEREON IS DESIGNATED AS A "PRIVATE STREET" AND P.U.E. FOR THE BENEFIT AND GENERAL USE OF THE	SHEET 2 OF 3	3. S.D. J-98 4. S.D. J-142
RESIDENTIAL LOTS SHOWN HEREON AND SHALL BE GRANTED IN THE HOMEOWNERS ASSOCIATION CREATED FOR THIS SUBDIVISION.	BASIS OF BEARINGS THE BASIS OF BEARINGS FOR THIS SURVEY IS IDENTICAL	○ DIMENSION POINT, NOTHING FOUND OR SET
3. ALL FRONT LOT CORNERS FOR THE SIDE LOT LINES ARE MARKED BY A SLASH IN THE TOP OF CONCRETE CURB OR SIDEWALK ON THE LOT LINE PROJECTED.	WITH THAT OF LARGE LOT MAP J-111 AS DETERMINED BY FOUND MONUMENTS SHOWN HEREON.	<ul> <li>FOUND 3/4" C.I.P. STAMPED LS 5914</li> <li>FOUND 5/8" REBAR WITH ALUMINUM CAP STAMPED LS 5914</li> <li>FOUND SURVEY SPIKE AND WASHER STAMPED LS 5914</li> </ul>
. ALL DISTANCES ALONG CURVED LINES ARE CHORD ISTANCES.	NOTICE OF RESTRICTIONS REFER TO DOCUMENT NO. 2004-87835 FOR DECLARATION OF RESTRICTIONS RELATING TO OPEN SPACE.	<ul> <li>FOUND 1 1/2" C.I.P. STAMPED LS 5914</li> <li>Ø SET 5/8" REBAR W/ALUM. CAP STAMPED LS 5914</li> <li>∅ SET 1 1/2" C.I.P. STAMPED LS 5914</li> <li>④ SET SURVEY SPIKE AND WASHER STAMPED LS 5914</li> </ul>
. THIS MAP AND THE LOTS SHOWN HEREON ARE SUBJECT TO THE WILDLAND FIRE SAFETY PLAN AND AMENDMENTS, PREPARED Y WILLIAM F. DRAPER, DATED DECEMBER 21, 2015, CONTAINING WILDFIRE MITIGATION MEASURES WHICH SHALL BE	REFER TO DOCUMENT NO. 2004-27112 FOR RESTRICTIONS RELATING TO ELDERBERRY AVOIDANCE AREAS REFER TO DOCUMENT NO. 2004-27111 FOR RESTRICTIONS	VEHICULAR ACCESS RESTRICTIONP.U.E.PUBLIC UTILITY EASEMENTS.D.E.STORM DRAIN EASEMENT
MPLEMENTED.	RELATING TO WETLAND PRESERVES AND OPEN SPACE.	S.S.E.SANITARY SEWER EASEMENTW.L.E.WATER LINE EASEMENT(OA)OVERALL
THE FOLLOWING PUBLIC EASEMENTS ARE HEREBY ABANDONED PURSUA SECTION 66434(G) OF THE GOVERNMENT CODE: 1. THE 56' WIDE AND 50' RADIUS CUL-DE-SAC ROAD AND P.U.E. AS SHO ON LOT 2 AND THE 50' WIDE AND 50' RADIUS CUL-DE-SAC ROAD AND F SHOWN ON LOT 3 OF THE LARGE LOT FINAL MAP OF WEST VALLEY VILLA LOTS 6 & 7, BOOK J OF MAPS, PAGE 111.	DWN P.U.E. AGE PARCEL I	(R) RADIAL
LOT A S.D. J-111	P.M. 51-29	Ň
		、
4 5 5.D. J-124 5.0. J-124 5.0. J-124		LOT 5 LARGE LOT FINAL MAP EASTRIDGE VILLAGE S.D. J-142
WEST VALLEY VILLAGE LOTS 6 \$ 7 UNIT 1 R=300.00'		









The following details the conditions of approval for the West Valley Village, Lot 6 & 7 Unit 2 Tentative Map as approved on November 13, 2014. As applicable, each condition is substantiated with a response verifying conformance of the Final Map with the approved Tentative Map.

#### **PROJECT DESCRIPTION**

1. The Tentative Subdivision Map Revision is based upon and limited to compliance with the project description, the Planning Commission hearing exhibits marked Exhibits A through H and conditions of approval set forth below. Any deviations from the project description, exhibits or conditions must be reviewed and approved by the County for conformity with this approval. Deviations may require approved changes to the permit and/or further environmental review. Deviations without the above described approval will constitute a violation of permit approval. The project description is as follows:

A Tentative Subdivision Map of 218-acre property within the West Valley Village portion of the Valley View Specific Plan Area consisting of the following:

- 1. Large-Lot Tentative Map creating five (5) lots for financing purpose;
- 2. Small-Lot Tentative Map creating one hundred and five (105) Class I custom residential lots, ranging from approximately 12,000 to 119,700 square feet in size, four (4) Open Space lots; two (2) private roadway lots; and one (1) open space/utility lot; and

Lot Designation	Type/Use	Lot Size	Note
1-111	Estate Residential	Approximately 12,000 to 119,700 sf	Gross residential density at 0.48 du/ac (maximum in ER district at 2 du/ac); Required setbacks for each lot shown on the map; Lots <del>,</del> 17, 23, 24, 43, 55, 57, and 87 include specific building setbacks in accordance with the Building Envelope Standards under the ER Zone District Standards; Large Lot/Phasing Plan consists of: Phase 1 - Lots R1 (por), 1-5, 12-16; Phase 2 - Lots R2, 17- 26, 30-111; Phase 3 - Lots R1 (por), 6 and 7; and Phase 4 - Lot 8
AA, BB, CC, DD	Open Space	Approximately 54,350 to 6,272,750 sf	Some of the lots would contain and preserve wetland areas

3. Phasing Plan identifying four (4) phases of subdivision development and construction.

### Exhibit E

R1 and R2	Private Road	Approximately 1.10 acres and 8.29 acres	R1 (C Street) would serve residential lots 1 through 7 and 12 through 16; R2 (A-E Courts and A-B Streets) would serve residential lots 8, 17 through 26 and 30 through 111
A	Open Space/Utility	Approximately 13,846 sf	Location of existing EID waterline easement

The grading, development, use, and maintenance of the property, the size, shape, arrangement, and location of structures, parking areas and landscape areas, and the protection and preservation of resources shall conform to the project description above and the hearing exhibits and conditions of approval below. The property and any portions thereof shall be sold, leased or financed in compliance with this project description and the approved hearing exhibits and conditions of approval hereto. All plans must be submitted for review and approval and shall be implemented as approved by the County.

**Response:** Acknowledged. No response necessary.

#### PLANNING SERVICES

2. In the event of any legal action instituted by a third party challenging the validity of any provision of this approval, the developer and landowner agree to be responsible for the costs of defending such suit and shall hold County harmless from any legal fees or costs County may incur as a result of such action, as provided in Section 66474.9(b) of the California Government Code.

The applicant shall defend, indemnify, and hold harmless El Dorado County and its agents, officers, and employees from any claim, action, or proceeding against El Dorado County or its agents, officers, or employees to attack, set aside, void, or annul an approval of El Dorado County concerning a subdivision, which action is brought within the time period provided for in Section 66499.37.

**Response:** There were no legal challenges to the approval of the tentative subdivision map.

3. Prior to approval of Final Map, the applicant shall remit payment of any outstanding fees as detailed and required in the *Agreement for Payment of Processing Fees* authorized and executed for this project.

**Response:** Condition satisfied. All application fees have been paid.

4. If blasting activities are to occur in conjunction with subdivision improvements, the subdivider shall ensure that such blasting activities are conducted in compliance with state and local regulations.

**Response:** Condition satisfied. This condition has been incorporated as item No.33 under "Standard General Notes Roadwork, Grading and Drainage" of the approved Improvement Plans.

5. If burning activities are to occur during the construction of the subdivision improvements, the subdivider shall obtain the necessary burning permits from the California Department of Forestry and air pollution permits from the County prior to said burning activities.

**Response:** Condition satisfied. This condition has been incorporated as item No.34 under "Standard General Notes Roadwork, Grading and Drainage" of the approved Improvement Plans.

6. Prior to filing a Final Map, if the subject property is subject to liens for assessment or bonds, pursuant to the provisions of Government Code Section 66493, the owner or subdivider shall either: (a) Pay the assessment or bond in full, or (b) File security with the Clerk of the Board of Supervisors, or (c) File with the Clerk of the Board of Supervisors the necessary certificate indicating provisions have been made for segregation of bond assessment responsibility pursuant to Government Code Section 66493 (d).

**Response:** Acknowledged. Any outstanding liens shall be the responsibility of the subdivider.

7. If human remains are discovered at any time during the subdivision improvement phase, the County Coroner and Native American Heritage Commission shall be contacted per Section 7050.5 of the Health and Safety Code and Section 5097.89 of the Public Resources Code. The procedures set forth in Supplementary Document J, Section VIII, of the California Environmental Quality Act (CEQA) Guidelines concerning treatment of the remains shall be followed. If archaeological sites or artifacts are discovered, the subdivider shall retain an archaeologist to evaluate the resource.

**Response:** Condition satisfied. This condition has been incorporated as item No.44 under "Standard General Notes Roadwork, Grading and Drainage" of the approved Improvement Plans.

8. If the resource is determined to be important, as defined in Appendix K of the CEQA Guidelines, mitigation measures, as agreed to by the subdivider, archaeologist, and Planning Services shall be implemented. Treatment of Native American remains and/or archaeological artifacts shall be the responsibility of the subdivider and shall be subject to review and approval by the County Planning Director.

**Response:** Acknowledged. No response necessary.

9. This project is proposing mass pad grading. Chapter 15.14 of the County of El Dorado Grading, Erosion and Sedimentation Ordinance (Amended Ordinance No. 4719, 3/13/07)

states that a final mass pad grading project application shall be transmitted for comment to the supervisor of the district where the project is located, prior to the issuance of grading permit. If the final grading plan substantially differs from the preliminary grading plan reviewed during the tentative map stage, the district supervisor will be allowed 15 calendar days to respond, before the grading permit is issued.

**Response:** Condition satisfied. In accordance with County Grading Ordinance, a Grading Permit has been approved and issued for the subdivision.

10. A meter award letter or similar commitment to provide water and sewer service to each lot by the El Dorado Irrigation District shall be submitted to the Planning Services prior to Final Map application submittal.

**Response:** Condition satisfied. A meter award letter has been issued for the subdivision.

#### DEPARTMENT OF TRANSPORTATION

Project Specific Conditions

11. The applicant shall construct all roads in conformance with the Design and Improvements Standard Manual (DISM), as shown in Table 1. The improvements shall be completed to the satisfaction of the Transportation Division (EDCTD) or the applicant shall obtain an approved improvement agreement with security, prior to the filing of the final map: (the requirements outlined in Table 1 are minimums)

Table 1. Road Standards for West Valley Village Lot 6 and 7				
ROAD NAME	DESIGN STANDARD PLAN	ROAD WIDTH*	RIGHT OF WAY**	EXCEPTIONS/ NOTES
А, В,	Modified Std Plan	36ft	56ft	Curb, gutter and 4-foot
and C	101B			detached sidewalk along both
Street				sides.
А	Modified Std Plan	40ft	60ft	Curb and gutter along both
Court	101B			sides of the road. Sidewalks not required.
B,C	Modified Std Plan	28ft	46 ft	Curb and gutter along both
and E	101B			sides of the road.
Court				
D	Modified Std Plan	36ft	56ft	Curb and gutter along both
Court	101B			sides of the road. No sidewalk.

\* Road widths are measured from curb face to curb face or edge of pavement to edge of pavement if no curb (traveled way). Curb face for rolled curb and gutter is 6" from the back of the curb.

\*\* Non-exclusive road and public utility easements included

**Response:** Condition satisfied. Department of Transportation approved the Improvement Plans in conformance to the Design and Improvements Standard Manual.

12. The applicant shall improve the on-site portion of Blackstone Parkway (providing access to Latrobe Road) and Valley View Parkway (Blackstone Pkwy. to White Rock Road). These improvements are currently under construction and pending EDCTD acceptance for final approval. All of these improvements shall be completed and approved by EDCTD, prior to the issuance of any building permit for this project.

**Response:** Condition satisfied. The required improvements for the on-site portion of Blackstone Parkway and Valley View parkway have been completed with Phase 1.

13. A vehicular access restriction shall be established along lots 1, 2, and 16 adjacent to Blackstone Parkway and lots 6 and 8, along the proposed Valley View Parkway (Sta 34+00 to Sta 55+00) prior to or concurrently with filing of the final map.

**Response:** Condition satisfied. The vehicular access restriction is shown on the Final Map.

14. The applicant shall provide all required easements (slope, drainage, landscape, utility), for the proposed Valley View Parkway (Sta 34+00 to Sta 55+00) and all on-site roadways, as required by the approved improvement plans and/or the provisions to the El Dorado Hills Valley View Specific Plan. The required slope easements shall extend 5 feet beyond top of cut/ toe of fill, all to be accomplished prior to filing the Final Map.

**Response:** Condition satisfied. All required easements have been provided. The site design was revised so that the required slope easement on Lot 6 is no longer applicable and approved to the satisfaction of the Department of Transportation.

15. The applicant shall rough grade the undeveloped portion of Valley View Parkway from Blackstone Parkway intersection Sta 34+00 to Sta 55+00. This required grading for the extension of Valley View Parkway shall comprise the ultimate road section per the provisions of the El Dorado Hills Valley View Specific Plan. The required grading improvements shall be accomplished prior to the issuance of any building permit for lots within Phase 3 (Lot 6) and Phase 4 (Lot 8) of the tentative map.

**Response:** Condition satisfied. Rough grading has already been accomplished to the satisfaction of the Department of Transportation.

- 16. Pursuant to Resolution 205-2008, this project is subject to the following fees:
  - a. *El Dorado Hills/Salmon Falls Area Road Impact Fee:* Said fee shall be due upon issuance of a building permit. If at the issuance of the building permit, it has been determined that the prepayment of these fees or a portion thereof have been pre-paid on the property, the property will be credited for those pre-paid fees. If prior to the

issuance of each building permit for said project a revised fee is established and in effect, such revised amount shall be paid.

- b. *El Dorado Hills Transportation Impact Mitigation Fee for State System Capacity and Interchanges:* Said fee shall be due upon the issuance of a building permit. If prior to the issuance of each building permit for said project a revised fee is established and in effect such revised amount shall be paid.
- c. *Interim Highway 50 Variable Traffic Impact Fee Program:* Said fee shall be due upon the issuance of a building permit. If prior to the issuance of each building permit for said project a revised fee is established and in effect, such revised amount shall be paid.
- 17. Turnarounds shall be constructed at any proposed entry gates within this subdivision and are subject to the review and approval by the EDCTD at the improvement plan stage.

**Response:** Condition satisfied. Gates have been installed as part of Phase 1 development.

18. The applicant shall fund the Silva Valley Parkway interchange in the manner set forth below.

The applicant shall, immediately upon recording of the first small lot Final Map, begin the design, engineering and processing necessary with EDCTD and Caltrans to achieve all necessary approvals for bidding the contract for construction of the improvements described below, as conceptually depicted in the Supplemental Traffic Analysis for the West Valley TM99-1359 of the Valley View Specific Plan, December, 2003, or as subsequently modified through the project approval process with the County, Caltrans, or other regulatory agencies, except to the extent the work and improvements are completed by third parties. As a method of measuring progress, the following scheduling milestones are provided herein and are considered non-binding target milestones and, further, the applicant shall submit the engineering design contract and other consulting contracts for the Silva Valley Parkway interchange, which shall contain schedules for completion, to the County for review and approval prior to the applicant executing said contracts: preliminary design, preliminary right-of-way mapping and a circulation ready draft environmental document shall be completed by the applicant upon the issuance of the 200th building permit within the tentative map, final approved design, final approved right-of-way mapping and a certified final environmental document shall be completed by the applicant by before the issuance of the 400th building permit, right-of-way certification and necessary regulatory permits shall be obtained by the applicant by the issuance of the 700th building permit. A complete package shall include all necessary Caltrans' permits and all other necessary regulatory permits for constructing the improvement. Once the complete package for the improvement is provided to the County by the applicant, this condition with respect to such improvement shall be deemed satisfied and the County shall thereafter take full responsibility for causing the construction of the improvement.

- a) Improvements including the extension of a minimum of two lanes beginning at Silva Valley Parkway from the existing four lane improvements located adjacent to the School site to a connection with the existing White Rock Road, together with the construction of the bridge abutments for the new Parkway overpass. The applicant shall provide the funding for the construction of the north and south bridge abutments. The roadway improvements are the obligation of a third party and should be constructed, or under construction, prior to the funding obligation contained herein. However, if such roadway improvements are not substantially completed, as determined by the EDCTD, the applicant shall secure the funding for the roadway improvements, subject to reimbursement. In addition, the project includes the construction of auxiliary lanes eastbound from the El Dorado Hills Boulevard interchange on-ramp to the planned Silva Valley Parkway Interchange off ramp, west bound from the Silva Valley interchange west bound on ramp to the El Dorado Hills interchange westbound off ramp, and east bound from the Silva Valley Parkway Interchange on ramp to the Bass Lake truck climbing lanes. No improvement to the existing bridge crossing at White Rock Road shall be required for this improvement.
- b) Improvements including all four on and off ramps from US Highway 50 both in the eastbound and westbound directions, including traffic signals as warranted at the interchange.

The County shall appropriate the entire balance of the Silva Valley Parkway Interchange set-aside account fund, for payment of the cost of the improvements at such time as a contract is awarded for the construction of such improvements less any prior reimbursements to County, Serrano Associates, LLC, or other third parties for Silva Valley Interchange related facilities constructed by these parties prior to the award of the construction contract under this condition of approval. The applicant shall fund the difference in cost for the construction of the improvement and the amount that has been collected in the set-aside account at such time as the County is prepared to put the project contract out to bid. The applicant's contribution of funding improvements once made shall be creditable/ reimbursable against the Silva Valley Parkway Interchange set-aside amount in the following manner: (1) the applicant shall be entitled to a credit/reimbursement of the 30 percent of the prevailing RIF Fee which would otherwise be paid by the applicant into the Silva Valley Parkway Interchange set-aside fund; (2) reimbursement from revenues into the Silva Valley Parkway Interchange set-aside fund from other sources until such time as the applicant has been fully reimbursed for the construction costs, subject to additional set-aside that might be necessary to construct the final phased improvement; and (3) any other applicable fee. The preceding points shall be incorporated into a credit/reimbursement agreement between the applicant and the County, consistent with Board of Supervisors' adopted reimbursement policies. The agreement shall be entered into prior to the recording of the first Final Map.

Notwithstanding the foregoing, the amount of the advance for Lots Y and Z for the Silva Valley Parkway Interchange project shall not exceed the Silva Valley Parkway Interchange fees generated by the Lot Y and Z Final Map. The calculation of the obligation shall be limited to the number of lots that have not obtained a building permit multiplied by the Silva Valley Parkway Interchange set-aside amount. Any advance of the Silva Valley Parkway Interchange impact fee for Lot Y and Z shall be credited and/or reimbursed in accordance with the terms and conditions of the Funding, Credit and Reimbursement Agreement between West Valley, LLC and the County of El Dorado.

**Response:** Condition satisfied. Silva Valley Parkway interchange has been completed.

19. It is anticipated as part of the current General Plan update process that a comprehensive update of the County's various impact fee programs will be completed. This update may substantially alter the existing impact fee programs. The developer shall be responsible to pay fees associated with all impact fee programs in effect at the time building permits are issued.

**Response:** Condition satisfied. Payment of fees is reflected in the Building permits condition.

20. Trenches greater than five feet in depth shall be shored, sloped back at a 1:1 (horizontal to vertical) slope angle or reviewed for stability by the County's geotechnical engineer in accordance with the Occupational Safety and Health Administration (OSHA) regulations (described in 29 CFR 1926.650 to 1926.653) if personnel are to enter the excavations. Require trench excavations to conform to local ordinances. Monitor shearing and high groundwater associated with the Bear Mountains fault during trench construction and require additional shoring and/or de-watering as necessary.

**Response:** Acknowledged.

21. Prior to Final Map approval, each lot potentially affected by the proximity to the Bear Mountain Fault, pursuant to the geologic mapping locating said Fault on the West Valley Village site shall have a disclosure informing all potential home buyers of the potential seismic risk associated with the Foothills Fault System.

**Response:** Acknowledged. Disclosure for each lot of any potential affect due to its proximity to the Bear Mountain Fault shall be provided to the homebuyers at the home selling stage of this development.

#### Standard EDCTD Conditions

22. The developer shall obtain approval of project improvement plans and cost estimates consistent with the Subdivision Design and Improvement Standards Manual from the County EDCTD, and pay all applicable fees prior to filing of the Final Map.

**Response:** Condition satisfied. EDC has approved Phase 2 Improvement Plans, fulfilling this condition and all applicable fees have been paid.

23. The developer shall enter into an Improvement Agreement with the County and provide security to guarantee performance of the Improvement Agreement as set forth within the County of El Dorado Major Land Division Ordinance, prior to filing the Final Map.

**Response:** Condition satisfied. A Subdivision Improvement Agreement has been executed for the subdivision, subject to approval by the Board of Supervisors. The related bonds are included with the Final Map filing.

24. A secondary access road, providing permanent or temporary looped circulation for each phase of development, shall be constructed prior to the first building permit being issued for any residential structure except where the issuance of building permits is for model homes, which shall be unoccupied. Such looped circulation shall be subject to the approval of, or may be modified by, the EDCTD or by the El Dorado Hills Fire District, and shall be in conformance with the approved West Valley Wildfire Safety Plan.

**Response:** Condition satisfied. The secondary access road no longer is applicable to Phase 2.

25. The construction of all required improvements shall be completed with the presentation of the Final Map to the Development Services Director before presentation of the Final Map to the Board of Supervisors for its approval. For improvements not completed, the subdivider shall provide a 100 percent performance surety and a 50 percent labor and materialmen surety by separate bond, cash deposit, assignment, or letter of credit from a financial institution. For improvements which have been completed, the subdivider shall provide a ten percent maintenance surety in any of the above-mentioned forms. Verification of construction, or partial construction, and cost of completion shall be determined by the EDCTD. The developer shall pay the traffic impact fees in effect at the time a building permit is issued for any parcel created by the subdivision.

**Response:** Condition satisfied. A Subdivision Improvement Agreement has been executed for the subdivision, subject to approval by the Board of Supervisors. The related bonds are included with the Final Map filing.

26. Prior to the filing of the Final Map, the applicant shall enter into an agreement pursuant to Government Code Section 66462.5 to complete the required offsite improvements, including the full costs of acquiring any real property interests necessary to complete the required improvements. In addition to the agreement, the applicant shall provide a cash deposit, letter of credit, or other acceptable surety in the amount sufficient to pay such costs, including legal costs, subject to the approval of County Counsel.

**Response:** There are no off-site improvements required for this subdivision.

- 27. As specified in the Conditions of Approval, the applicant is required to perform off-site improvements. If it is determined that the applicant does not have or cannot secure sufficient title or interest of such lands where said off-site improvements are required, the County may, at the applicant's expense and within 120 days of filing the Final Map, acquire by negotiation or commence proceedings to acquire an interest in the land which will permit the improvements to be made, including proceedings for immediate possession of the property. In such cases, prior to filing of any Final Map, the applicant shall submit the following to the EDCTD Right of Way Unit, and enter into an agreement pursuant to Government Code Section 66462.5 and provide acceptable security to complete the offsite improvements, including costs of acquiring real property interest to complete the required improvements, construction surveying, construction management and a 20% contingency:
  - a. A legal description and plat, of the land necessary to be acquired to complete the offsite improvements, prepared by a civil engineer or land surveyor.
  - b. Approved improvement plans and specifications of the required off-site improvements, prepared by a civil engineer.
  - c. An appraisal prepared by a certified appraiser of the cost of land necessary to complete the off-site improvements.

In addition to the agreement the applicant shall provide a cash deposit, letter of credit, or other acceptable surety in an amount sufficient to pay such costs including legal costs subject to the approval of County Counsel.

**Response:** There are no off-site improvements required for this subdivision.

28. An irrevocable offer of dedication, in fee, for the required rights-of-way shall be made for all the proposed roads, with slope easements where necessary. Said offer may be rejected at the time of the Final Map, in which case, a homeowner's agreement and association, or other entity, shall be established in order to provide for the long-term maintenance of the roads.

**Response:** Condition satisfied. Lot R is shown on the Final Map in compliance with this condition.

29. The Final Map shall show all utility, road and drainage easements per the recommendation of the utility purveyors and the County Engineer. Final determination of the location of said easements shall be made by the County Engineer. Said easements shall be irrevocably offered to the County.

**Response:** Condition satisfied. All required easements are shown on the Final Map.

30. Prior to the filing of a Final Map, the applicant shall construct and/or bond to ensure the construction of all drainage facilities as described in the Preliminary Engineering Report for West Valley View Specific Plan Master Drainage Study, dated September 28, 1999.

**Response:** Condition satisfied. Drainage facilities have been completed under prior West Valley units.

31. A final drainage study shall be prepared by the project proponent and submitted with the subdivision grading and improvement plans to the approval of the EDCTD. All drainage facilities identified in the drainage study shall be included in the subdivision grading and improvement plans.

**Response:** Condition satisfied. The approved Improvement Plan includes necessary drainage facilities designed in accordance with County design standards and ordinance.

32. All new or reconstructed drainage inlets shall have a storm water quality message stamped into the concrete, conforming to the Storm Water Quality Design Manual for the Sacramento and South Placer Regions, Chapter 4, Fact Sheet SD-1. All stamps shall be approved by the El Dorado County inspector prior to being used.

**Response:** Condition satisfied. Department of Transportation approved the Improvement Plans in compliance with this condition.

33. Grading plans shall incorporate appropriate erosion control measures as provided in the El Dorado County Grading Ordinance and El Dorado County Storm Water Management Plan. Appropriate runoff controls such as berms, storm gates, detention basins, overflow collection areas, filtration systems, and sediment traps shall be implemented to control siltation, and the potential discharge of pollutants into drainages.

**Response:** Condition satisfied. Department of Transportation approved the Improvement Plans in compliance with this condition.

34. The applicant shall submit soils and geologic hazards report (meeting the requirements for such reports provided in the El Dorado County Grading Ordinance) to, and receive approval from the EDCTD. Grading design plans shall incorporate the findings of detailed geologic and geotechnical investigations.

**Response:** Condition satisfied. Department of Transportation approved the Improvement Plans in compliance with this condition.

35. Grading plans shall be prepared and submitted to the El Dorado County Resource Conservation District (RCD) and the EDCTD. The RCD shall review and make appropriate recommendations to the County. Upon receipt of the review report by the RCD, the EDCTD shall consider imposition of appropriate conditions for reducing or mitigating erosion and sedimentation from the project. The County shall issue no building permits until the EDCTD approves the final grading and erosion control plans and the grading is completed.

**Response:** Condition satisfied. Department of Transportation approved the Improvement Plans in compliance with this condition.

36. The timing of construction and method of revegetation shall be coordinated with the El Dorado County Resource Conservation District (RCD). If grading activities are not completed by September, the developer shall implement a temporary grading and erosion control plan. Such temporary plans shall be submitted to the RCD for review and recommendation to the EDCTD. The EDCTD shall approve or conditionally approve such plans and cause the developer to implement said plan on or before October 15.

**Response:** Acknowledged. No response necessary.

37. Subdivision improvements shall include rough grading of driveways for all lots with street cuts or fills along the frontage of six feet or more difference in elevation, or as found necessary for reasonable access by the County Engineer. Construction of said driveways shall conform to the Design and Improvements Standards Manual and the Encroachment Ordinance. As an alternative, a Notice of Restriction shall be filed against all downhill lots with fill in excess of 6 feet which allows structural driveway access only.

**Response:** Condition satisfied. Department of Transportation approved the Improvement Plans in compliance with this condition.

38. The responsibility for, and access rights for, maintenance of any fences and walls constructed on property lines shall be included in the Covenants Codes and Restrictions (CC&Rs).

**Response:** Condition satisfied. In the approved CC&Rs, the section on fences (Section 8.11) addresses this issue.

39. Cross lot drainage shall be avoided. When cross lot drainage does occur, it shall be contained within dedicated drainage easements, and included in the County Service Area Zone of Benefit (ZOB), Home Owners Association, or other entity acceptable to the County. This drainage shall be conveyed via closed conduit or v-ditch, to either a natural drainage course of adequate size or an appropriately sized storm drain system within the public roadway.

**Response:** Condition satisfied. The Zone of Benefit dated September 2006 was approved by the Department of Transportation on July 20, 2016.

40. Upon completion of the improvements required, and prior to acceptance of the improvements by the County, the developer will provide a CD to EDCTD with the drainage report, structural wall calculations, and geotechnical reports in PDF format and the record drawings in TIF format.

**Response:** Acknowledged. No response necessary.

41. Construction activities shall be conducted in accordance with the County noise regulation or limited to the following hours and days: 7:00 a.m. and 5:00 p.m. on any weekday; 8:00 a.m. and 5:00 p.m. on Saturdays; and prohibited on Sundays and holidays.

**Response:** Condition satisfied. This condition has been incorporated as item No. 41 under the approved Improvement Plans.

42. This project disturbs more than one acre of land area (43,560 square feet). The Developer shall file a "Notice of Intent" (NOI) to comply with the Statewide General NPDES Permit for storm water discharges associated with construction activity with the State Water Resources Control Board (SWRCB). This condition is mandated by the State of California. A filing form, a filing fee, a location map, and a Storm Water Pollution Prevention Plan (SWPPP) are required for this filing. A copy of the Application shall be submitted to the SWRCB, with a duplicate copy submitted to the County, prior to building permit issuance, and by state law must be done prior to commencing construction.

**Response:** Condition satisfied. Department of Transportation approved the Improvement Plans, and WDID #5S09C378934 has been issued to this project.

43. Erosion control and drainage design from residential areas into the open space areas shall employ natural appearing methods. The use of native plant materials is required where revegetation is proposed.

**Response:** Condition satisfied. The approved Improvement Plans included review of natural appearing erosion control and drainage design.

44. Should asbestos-containing rock be exposed during grading, construction of rods, excavation for underground facilities, building foundations, or any construction related activity, County Ordinance No. 4569 shall apply.

**Response:** Condition satisfied. Department of Transportation of the Improvement Plans warrants compliance with this condition.

#### EL DORADO HILLS FIRE DEPARTMENT

45. The potable water system for the purpose for the fire protection for this residential development shall provide a minimum fire flow of 1,500 gpm with a minimum residual pressure of 20 psi for 2-hour duration. This requirement is based on a single family dwelling 4,800 square feet or less in size. Any home larger than 4,800 square feet shall be required to provide the fire flow for the square footage of that dwelling or shall be fire sprinklered in accordance with NFPA 13D and Fire Department requirements. This fire flow rate shall be in excess of the maximum daily consumption rate for this development. A set of engineering calculations reflecting the fire flow capabilities of this system shall be supplied to the Fire Department for review and approval. This condition is shall be verified and enforced prior to issuance of building permit.

**Response:** Condition satisfied. Fire Department and Department of Transportation approved the Improvements Plans in compliance with this condition.

46. This development shall install Mueller Dry Barrel fire hydrants conforming to El Dorado Irrigation District specifications for the purpose of providing water for fire protection. The spacing between locations of each hydrant shall not exceed 500 feet. The exact location of each hydrant shall be determined by the Fire Department. This condition shall be verified during review and prior to approval of Improvement Plans.

**Response:** Condition satisfied. Fire Department and Department of Transportation approved the Improvements Plans in compliance with the El Dorado Irrigation district specifications.

47. In order to provide this development with adequate fire and emergency medical response during construction, all access roadways and fire hydrant systems shall be installed and in service prior to framing of any combustible members as specified by El Dorado Hills Fire Department Standard 103. This condition shall be verified during review and prior to approval of Improvement Plans.

**Response:** Condition satisfied. Fire Department and Department of Transportation approved the Improvements Plans in compliance with Standard 103.

48. The lots that back up to Wildland Open Space shall be required to use non-combustible type fencing. The fencing shall include three-foot gates spaced approximately 300 feet apart or as required by the Fire Department. These gates would be used by the Fire Department to access the open space during an emergency. This condition shall be verified during review and prior to approval of Improvement Plans.

**Response:** Condition satisfied. Fire Department and Department of Transportation approved the Improvements Plans in compliance with this condition.

49. The driveways serving Lots 8 and 30-32 shall be a minimum of 12 feet in width and designed to a maximum of 20% grade as required by the Uniform Fire Code. This condition shall be verified during review and prior to approval of Improvement Plans.

**Response:** Condition satisfied. Fire Department and Department of Transportation approved the Improvements Plans in compliance with this condition.

50. The applicant shall revise and implement the existing Wildland Fire Safe Plan to include Lots 6 and 7. A final copy of the document shall be provided prior to approval of the Final Map.

**Response:** Condition satisfied. A Wildlife Fire Safe Plan dated August of 1998 was approved which already includes these lots.

51. This development shall be prohibited from installing any type of traffic calming device that utilizes a raised bump/dip section of roadway. This condition shall be verified during review and prior to approval of Improvement Plans.

**Response:** Condition satisfied. Fire Department and Department of Transportation approved the Improvements Plans in compliance with this condition.

52. The driveway to Parcel 8 (old parcel numbers 27, 28 & 29) exceeds 150 feet in length and shall be required to provide a turnout near the midpoint of the driveway and an additional turnaround within 50 feet of the house.

**Response:** Condition satisfied. Fire Department and Department of Transportation approved the Improvements Plans in compliance with providing the turnout of this condition.

53. The EID access gate at the end of A Court shall have a low priority Knox lock installed for emergency service access. This condition shall be verified as a note during review and prior to approval of Improvement Plans.

**Response:** Condition satisfied. Not applicable to Phase 2.

54. All electronic gates shall comply with the El Dorado Hills Fire Department Gate Standard. Plans shall be submitted for approval prior to installation. This condition shall be verified as a note during review and prior to approval of Improvement Plans.

**Response:** Condition satisfied. Gates were installed with Phase 1.

55. Any proposed gates in West Valley Village shall be reviewed and approved by the El Dorado Hills Fire District.

**Response:** Condition satisfied. Gates were installed with Phase 1.

#### **OFFICE OF COUNTY SURVEYOR**

56. All survey monuments must be set prior to the representation of the Final Map to the Board of Supervisors for approval, or the developer shall a surety of work to be done by bond or cash deposit. Verification of set survey monuments, or amount of bond or deposit to coordinated with the County Surveyor's Office.

**Response:** Condition satisfied. All survey monuments have been established.

57. The roads serving the development shall be named by filing a completed Road Name Petition with the County Surveyor's Office prior to filing the Final Map.

**Response:** Condition satisfied. Roads serving this development have already been named.

58. Situs addressing for the project shall be coordinated with the El Dorado Hills Fire Department and County Surveyor's Office prior to Final Map.

**Response:** Acknowledged. No response necessary.

#### EL DORADO HILLS COMMUNITY SERVICES DISTRICT

59. Prior to Final Map approval, the subdivider shall provide a will serve letter from the designated franchise refuse hauler providing waste management services, including recycling service.

**Response:** Condition satisfied. Required documentation from the CSD has been provided and reviewed.

60. All construction debris resulting from development of the village shall be disposed of in a manner consistent with the solid waste diversion plan practiced by El Dorado Hills CSD and as mandated by AB 939, and in compliance with El Dorado County Construction and Demolition Debris Recycling Ordinance, Section 1, Chapter 8.43 of Title 8 of the El Dorado County Ordinance. This condition shall be verified as a note during review and prior to approval of Improvement Plans.

**Response:** Condition satisfied. This condition has been incorporated as item No.60 in the approved Improvement Plans.

#### AIR QUALITY MANAGEMENT DISTRICT

61. All applicable AQMD standard measures and provisions shall be coordinated with the district and verified on all grading/construction permit plans. The provisions shall include applicable mitigation measures identified in the VVSP EIR.

**Response:** Condition satisfied. All applicable AQMD requirements have been incorporated into the approved Improvement Plan for the subdivision.

### VALLEY VIEW SPECIFIC PLAN EIR MITIGATION MONITORING REPORTING PROGRAM CHECKLIST

62. As further detailed in Attachment 3, the following are selected VVSP EIR mitigation measures applicable to the project, subject to specific timing requirements for completion and verification by the corresponding enforcement agency. The applicant shall provide written justification of conformance to these measures for verification during review and prior to Final Map approval.

Identified	Mitigation	Timing	Enforcement Agency
Impact	Measure	Requirement	Enforcement Agency

	Reference		
Lond Use	LU-2	Prior to Final Map Approval	El Dorado County
Land Use			Planning Services
	V-1	Prior to Final Map Approval	El Dorado County
Visual/			Planning Services
Aesthetic	V-6	Prior to Project Occupancy	El Dorado County
			Planning Services
Transportation	T-14	Prior to Project Occupancy	EDCTD
Transportation	T-15	Prior to Project Occupancy	EDCTD
	PF-1	Prior to Final Map Approval;	El Dorado County
		Prior to Issuance of Grading	Planning Services
		Permit; Prior to Issuance of	
-		Building Permit	
	PF-2	Prior to Final Map Approval	El Dorado County
			Planning Services
	PF-3	Prior to Final Map Approval	El Dorado County
Public Facilities			Planning Services
and Services	PF-4	Prior to Final Map Approval	EDCTD
	PF-5	Prior to Final Map Approval	El Dorado Hills Fire
			Department
	PF-6	Prior to Final Map Approval	El Dorado Hills Fire
			Department
	BR-6	Prior to Final Map Approval	El Dorado County
			Planning Services
Biological	BR-7	Prior to Issuance of Grading	El Dorado County
Resources		Permit	Planning Services
	BR-12	During Project Construction	El Dorado County
-			Planning Services
	BR-13	During Project Construction	El Dorado County
-			Planning Services
	BR-15	Prior to Final Map Approval	El Dorado County
	2.2.1		Planning Services
	SG-1	Prior to Final Map Approval	EDCTD; El Dorado
			County Building
-			Department
	SG-2	Prior to Issuance of Grading	EDCTD; El Dorado
Geology and		Permit	County Building
Soils	SC 2	Drive to Final Mar Argener-1	Department
	SG-3	Prior to Final Map Approval	EDCTD; El Dorado
			County Building
	SG-4	Prior to Issuance of Grading	Department
	50-4	Prior to Issuance of Grading	El Dorado County Building Department
	SC 7	Permit	Building Department
	SG-7	Prior to Final Map Approval	El Dorado County
			Building Department

r	~~ ~		
	SG-8	Prior to Final Map Approval	El Dorado County
			Building Department
	SG-10	Prior to Final Map Approval	El Dorado County
			Building Department
	H-1	Prior to Final Map Approval	EDCTD
I Insiducito casa can d	H-4	Prior to Final Map Approval	EDCTD
Hydrology and Water Quality	H-5	Prior to Issuance of Grading Permit	EDCTD
	H-6	Prior to Final Map Approval	EDCTD
	AQ-1a	During Project Construction	El Dorado County
			Planning Services
	AQ-1b	During Project Construction	El Dorado County
			Planning Services
Air Quality	AQ-2	Prior to Final Map Approval	El Dorado County
	-		Planning Services
	AQ-3	Prior to Issuance of Building	El Dorado County
		Permit	Building Department
	N-5	During Project Construction	El Dorado County
NT '			Planning Services; El
Noise			Dorado County Building
			Department
	PHS-2	Prior to Final Map Approval	El Dorado County
			Planning Services; El
Public Health			Dorado County
and Safety			Environmental Health
	PH-4	Prior to Final Map Approval	El Dorado County
			Planning Services
	CR-6	During Project Construction	El Dorado County
			Planning Services
Cultural Resource	CR-7	During Project Construction	El Dorado County
			Planning Services
	E-1	Prior to Issuance of Building	El Dorado County
Energy		Permit	Building Department
<u> </u>			

**Response:** Condition satisfied. All measures have been incorporated in the approved improvement Plans and, where applicable, have been executed during subdivision construction. Other measures shall be applied and/or verified during construction of the residential units.



This serves as an award for:

Date: December 4, 2017

SUBDIVISION PARCEL SPLIT

APPLICANT/S NAME AND ADDRESS

AKT West Valley Investors LLC

7700 College Town Dr. Ste. 101

Sacramento, CA 95826

 SPLIT
 OTHER

 PROJECT NAME, LOCATION & APN

 West Valley Village Lots 6 & 7 Phase 2

 Eagle Creek Ct., El Dorado Hills, CA

 APN:<u>118-570-02, 118-570-03</u>

This METER AWARD LETTER is issued to the - OWNER / AGENT (Circle one) Note: If the agent is making the application, a duly notarized authorization must be attached.

SUBDIVISION - Applicant has met the following requirements:

- 1. District has approved the final Facility Plan Report.
- 2. Applicant submits verification of a valid Tentative Parcel Map from the County/City.
- 3. Applicant has satisfied all applicable engineering, environmental, right-of-way, and bonding requirements.
- Applicant has paid all applicable water and wastewater fees, connection charges, and Bond Segregation Fees if applicable.
- 5. Applicant has satisfied all other District requirements.
- PARCEL SPLIT Applicant has met the following requirements for a Parcel Split:
- 1. Applicant submits Facility Improvement Letter.
- 2. Applicant completes Water Service Application form.
- 3. Applicant submits verification of a valid Tentative Parcel Map from the County/City.
- 4. Applicable water/wastewater connection fees paid.
- 5. Applicant pays Bond Segregation Fees; if applicable.
- 6. Bond Requirements (e.g. Performance/Guarantee) have been met if applicable.

#### The District hereby grants this award for:

WATER: 1.5 EDUs (Equivalent Dwelling Unit).

RECYCLED WATER 1.5 EDUs (Equivalent Dwelling Unit).

WASTEWATER: 3 EDUs (Equivalent Dwelling Unit).

Project No. / Work Order No: Service Purchase Project No.: 2403DEV 741466 2780SP

**Please Note:** Building Permits will not be signed off until released by EID Inspection. Water meters will not be installed until the final map has been approved, new parcel numbers and addresses have been assigned and a release has been obtained from EID Inspection. It is the property owner's responsibility to notify the District upon final map.

Applicant has read the above information and acknowledges receipt of a copy of this Meter Award Letter.

Owner/Applicant Signature

Development Services

### Exhibit F -Meter Award Letter