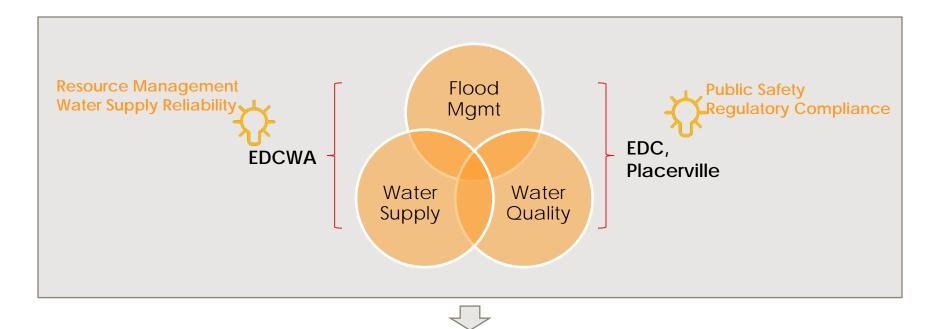


# El Dorado County Board of Supervisors Presentation West Slope Stormwater Resource Plan

April 10, 2018

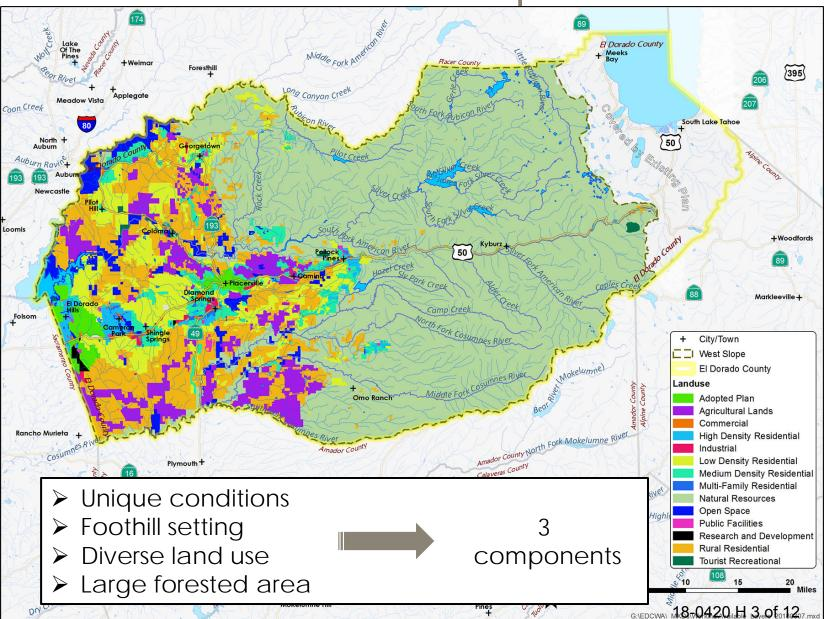


## Stormwater as a Resource



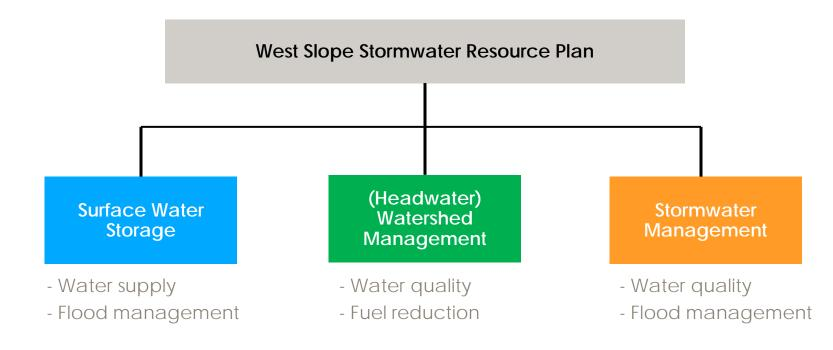
Integrated Water Management for Sustainability and Economic Development Organizational Development and Capacity Building Opportunities for State and Federal Technical and Financial Assistance

## Land Use in West Slope



## West Slope SWRP

- An SWRP is needed for Proposition 1 grant eligibility
- West Slope SWRP developed in conformance with State Water Board Guidelines
- Broken into 3 components to recognize unique settings and needs



# Collaboration with Agencies

#### **Received Information From:**

- 1. City of Placerville
- 2. El Dorado County
  - Community Development Services
  - Department of Environmental Management
- 3. EDCWA
- 4. American River Conservancy
- 5. El Dorado County & Georgetown Divide Resource Conservation Districts
- 6. El Dorado Irrigation District
- 7. U.S. Forest Service
- 8. Caltrans



#### Contacted:

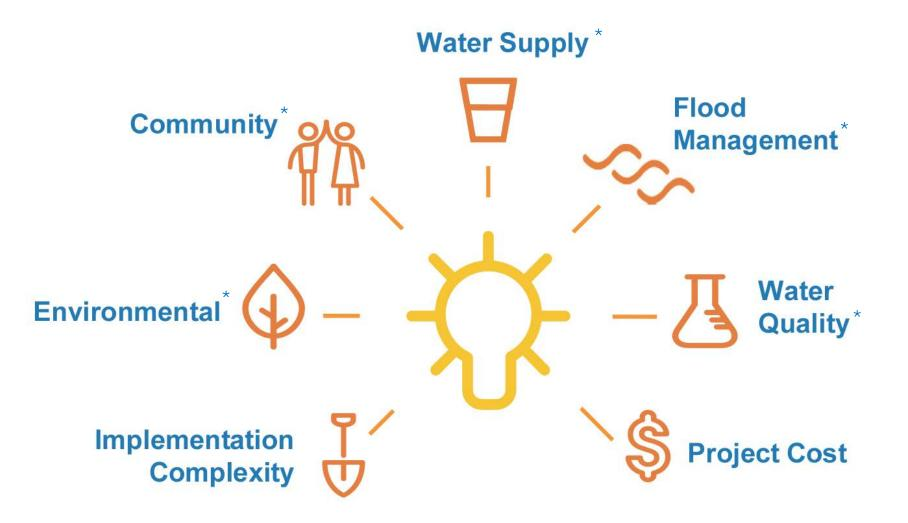
El Dorado County Department of:

- 1. Environmental Management
- 2. Transportation
- 3. Planning and Building
- 4. Parks and Trails
- 5. Code Enforcement
- 6. Agriculture
- 7. Surveyor

Additional Agencies:

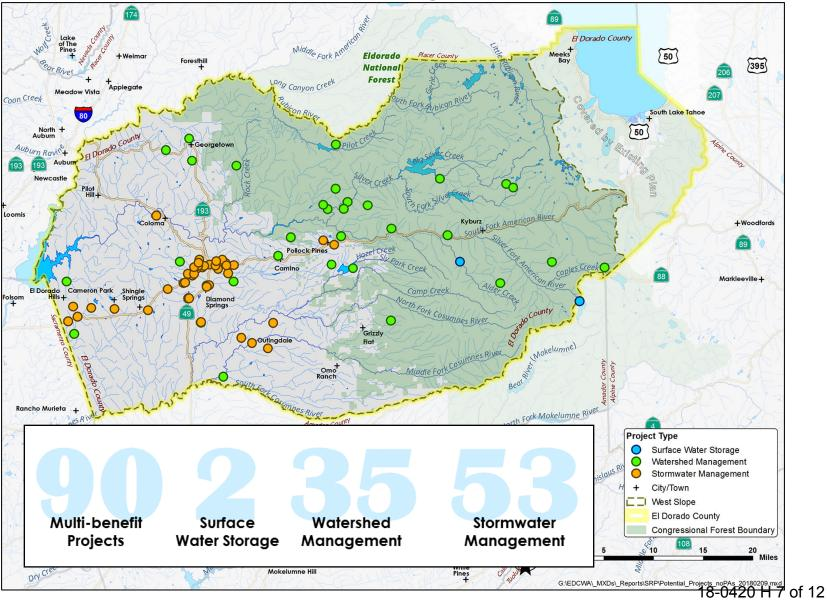
 Cosumnes, American, Bear & Yuba (CABY) Integrated Regional Water Management Group

## Multi-Benefit Project Considerations

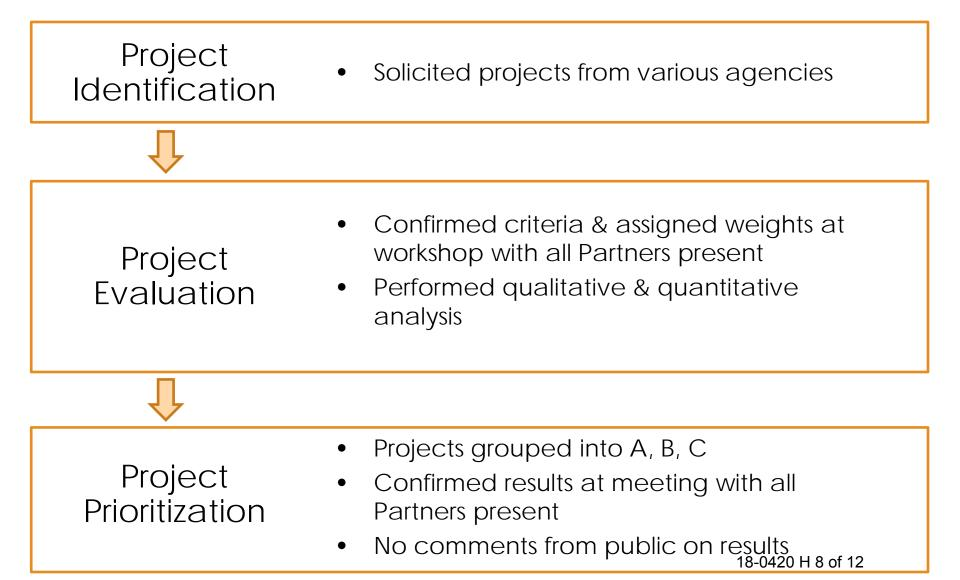


\* Required by State Water Board SWRP Guidelines; other categories developed to aid in prioritization.

## Multi-Benefit Projects



# **Project Evaluation Process**



## 15 Top Priority Projects

#### Surface Water Storage Component

- Alder Reservoir
- Silver Lake Dam Remediation

#### Watershed Management Component

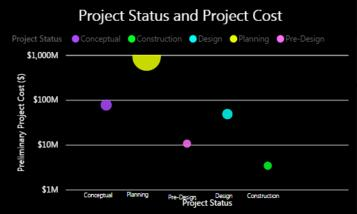
- Fire Adaptive along Highway 50-Fuels Reduction
- Caples Watershed Improvement

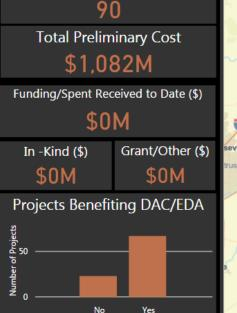
#### Stormwater Management Component

- Headington Yard Wash Rack
- Diamond Springs Parkway-Roadway and Drainage Improvement Project
- Town of El Dorado Drainage Improvements
- Town of El Dorado Green Street Project
- Splash in the Class-Outreach Program
- Union Mine Landfill Retention Pond
- Upper Main Ditch Stormwater Improvements
- BMP Countywide Demonstration Projects
- Cameron Park Drainage Improvements
- Stormwater Detention Basin-Hangtown Creek Flood Damage Reduction Project
- Cedar Ravine Road Drainage Improvement

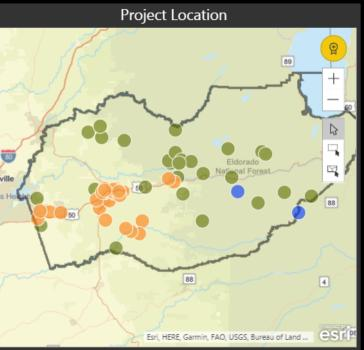
# Data Management Tool

## West Slope SWRP Project Summary





**Total Number of Projects** 



Project Summary					
Project ID	Project Component	Project Name	Project Type	Grouping	Responsible Agency
100	Surface Water Storage	Alder Reservoir	Reservoir Creation	A	EDCWA
104	Surface Water Storage	Silver Lake Dam Remediation	Reservoir Upgrade	С	EID
200	Watershed Management	Biomass Plant-Union Mine	Renewable Energy	A	EDCWA
202	Watershed Management	Slate Creek Monitoring Project	Water Quality Management	В	El Dorado County - Community Development Serv
206	Watershed Management	Carson Creek Restoration	Creek Restoration	A	El Dorado County- Community Development Servi
207	Watershed Management	New York Creek Restoration	Creek Restoration	А	El Dorado County- Community Development Servi
208	Watershed Management	Weber Creek Restoration	Creek Restoration	A	El Dorado County- Community Development Servi
209	Watershed Management	King Fire Watershed Restoration & Reforestation Project	Fire Restoration	В	El Dorado County & Georgetown Divide Resource

18-0420 H 10 of 12

# SWRP Implementation

### **Presentations and Adoptions**

- EDCWA Board of Directors March 14<sup>th</sup>
- Placerville City Council March 27<sup>th</sup>
- EDC Board of Supervisors April 10<sup>th</sup>

Future Updates: Every 5 years, with annual progress assessments; EDCWA continue to lead this collaborative effort

### Near-Term Next Steps

- 1. EDCWA to complete data management tool
- 2. CABY to incorporate projects into IRWMP
- 3. SWRCB to review SWRP for concurrence
- 4. Partner Agencies to further develop top priority projects for implementation

