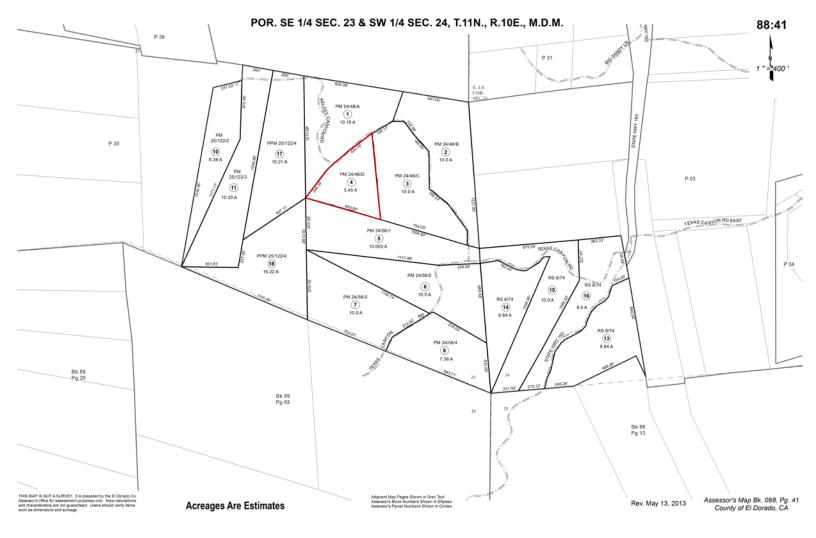


**Exhibit A-Location Map** 

18-1211 D 1 of 7



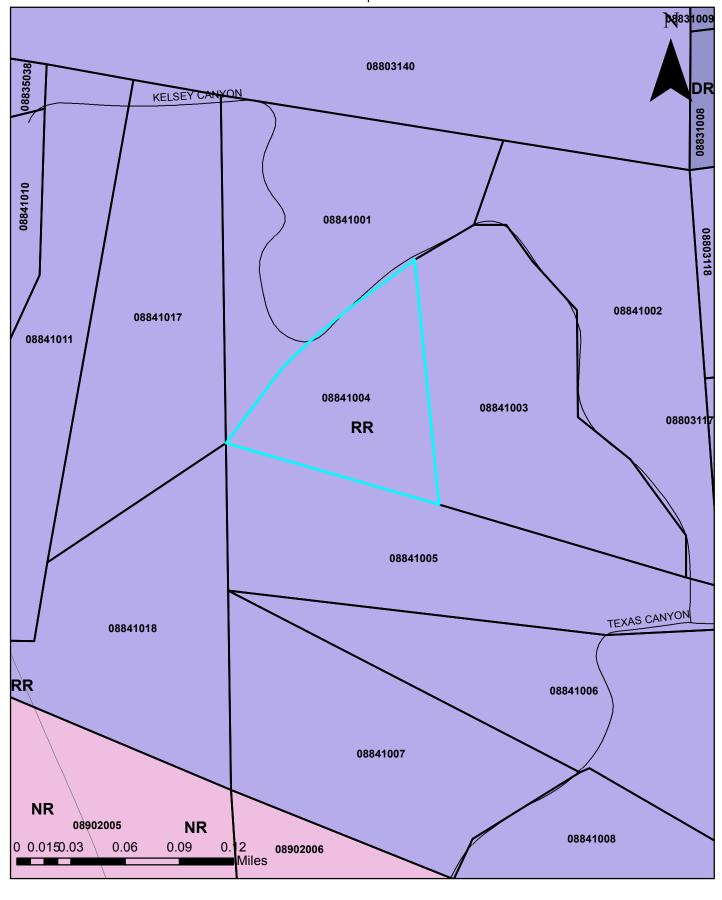


Exhibit C-Land Use Designation Map 18-1211 D 3 of 7

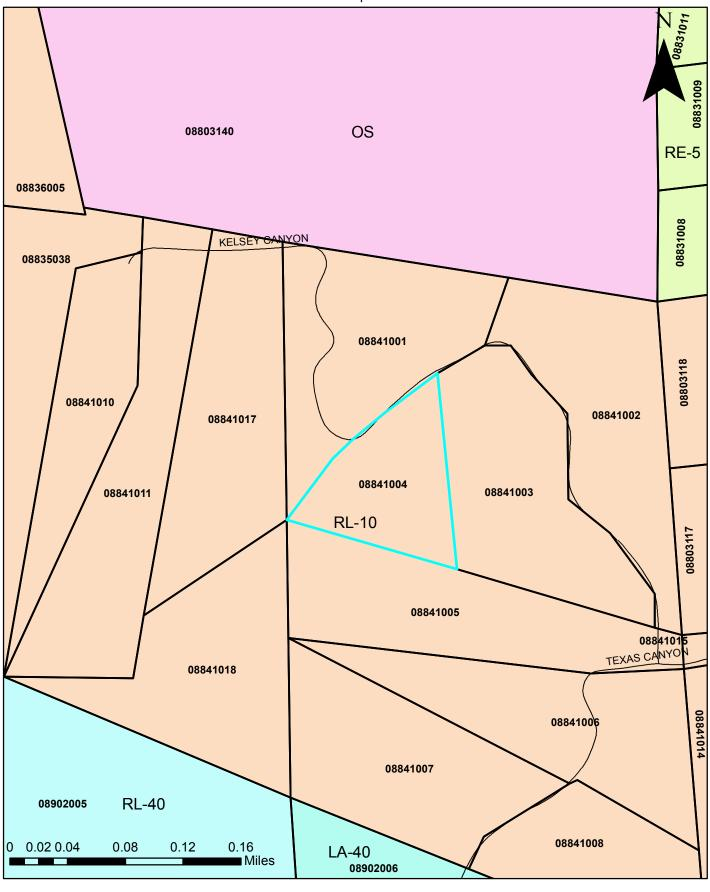


Exhibit D1-Zoning Map

18-1211 D 4 of 7

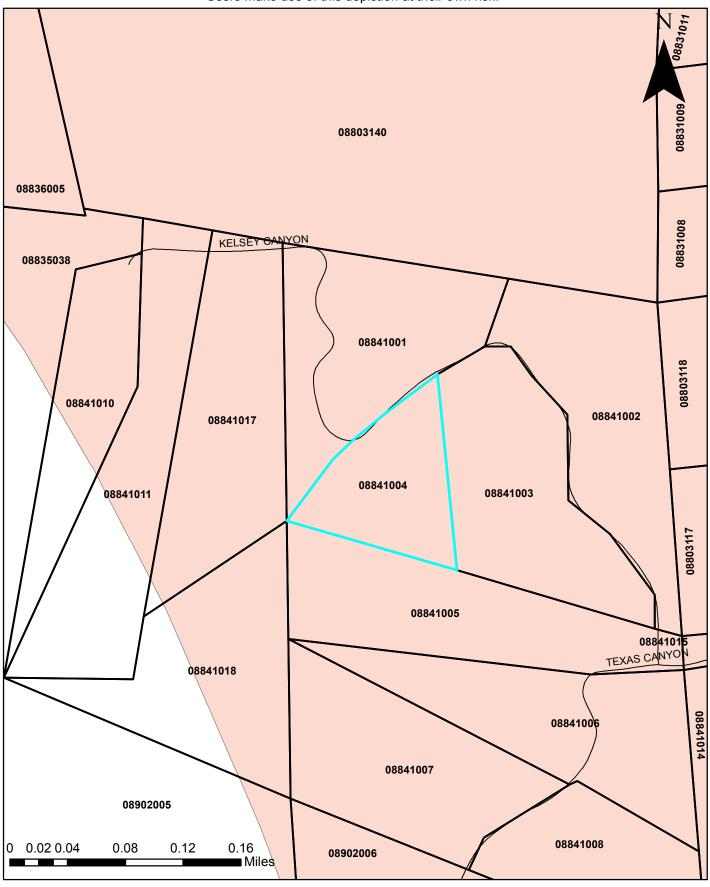
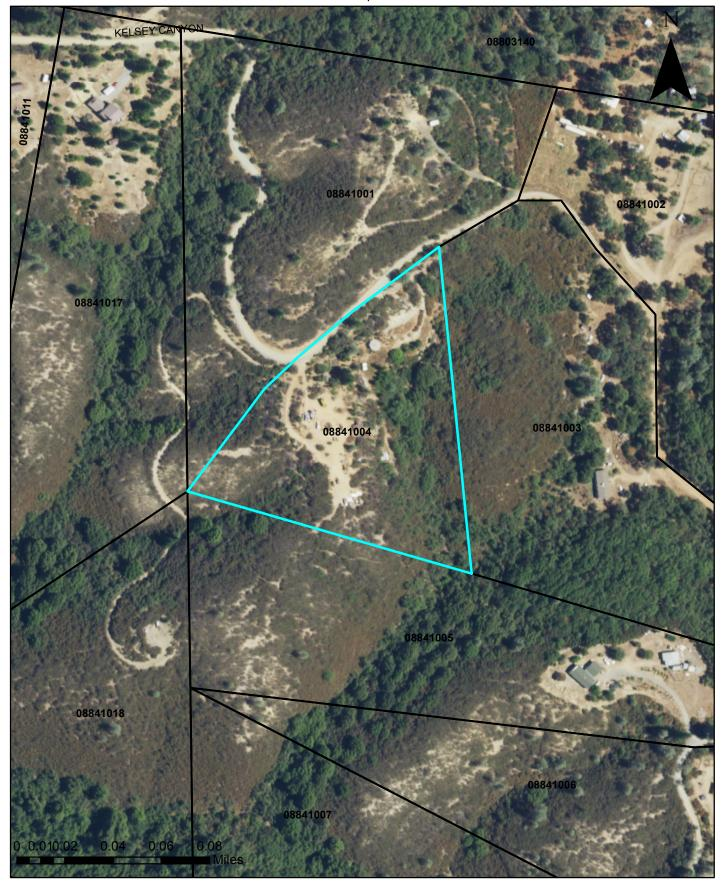
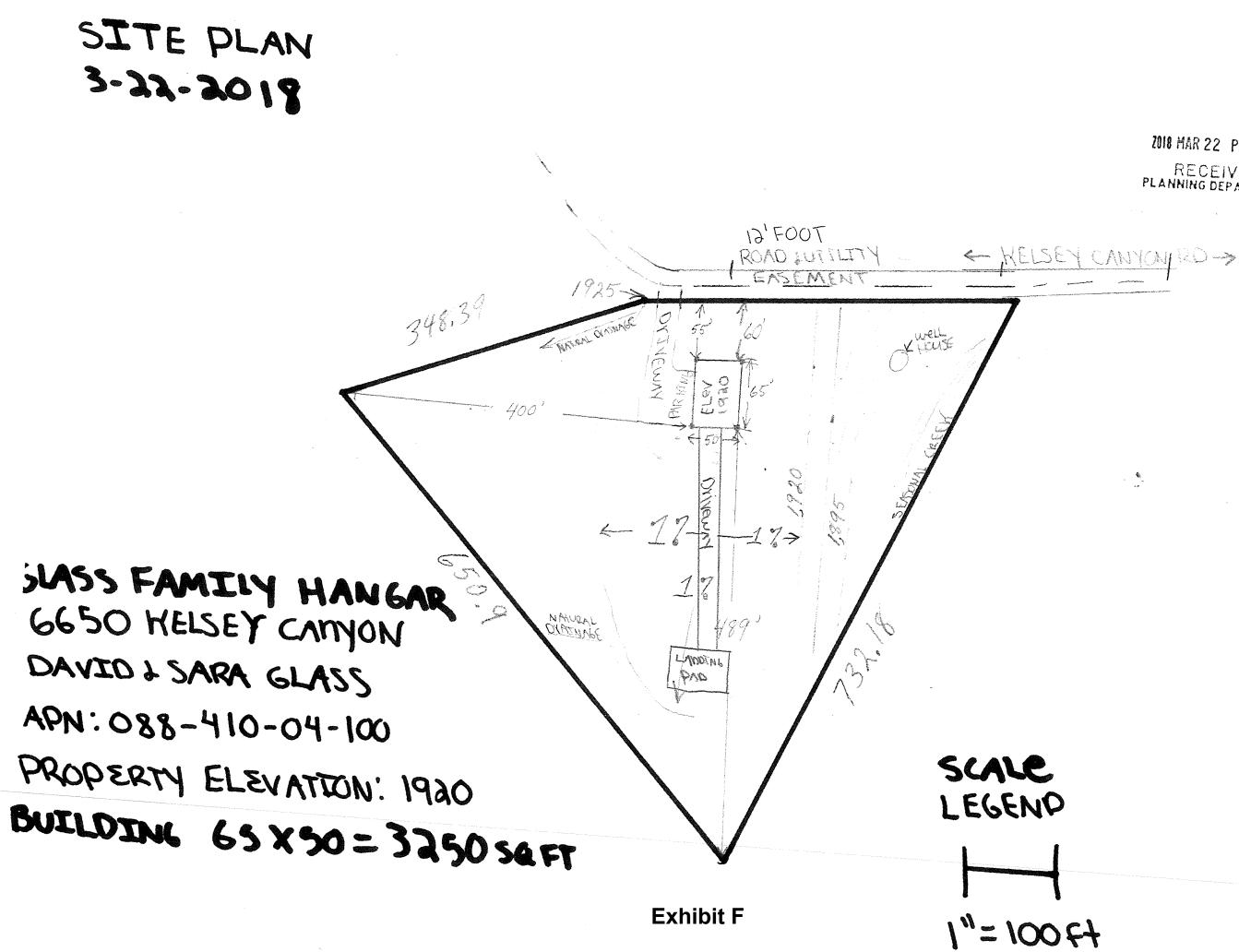


Exhibit D2-Zoning Map:Mineral Resource Combining Zone



**Exhibit E-Aerial Map** 

18-1211 D 6 of 7



2018 MAR 22 PM 2: 10 RECEIVED PLANNING DEPARTMENT

## 18-1211 D 7 of 7