Final Staff Report Including the Substitute Environmental Documentation

Amendment to the Water Quality Control Plan for the Ocean Waters of California to Control Trash and Part 1 Trash Provisions of the Water Quality Control Plan for Inland Surface Waters, Enclosed Bays, and Estuaries of California



DIVISION OF WATER QUALITY STATE WATER RESOURCES CONTROL BOARD CALIFORNIA ENVIRONMENTAL PROTECTION AGENCY

# CALIFORNIA TRASH POLICY

# **Why the Trash Policy**

### Provide statewide consistency for Water Boards' regulatory approach to protect aquatic life, public health, beneficial uses, and environment



18-1763 C 2 of 19

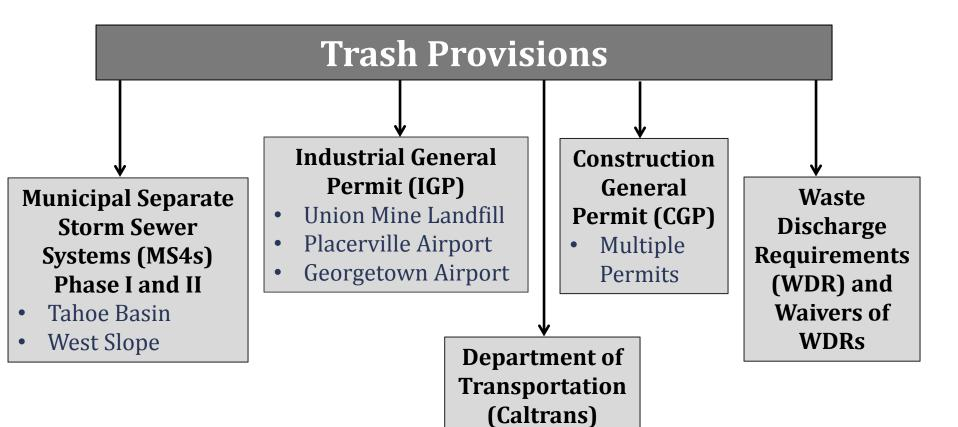
# What's Required

Install full trash capture devices and/or implement institutional controls to attain full trash capture equivalency for Priority Land Use Areas in jurisdiction:

- 1. High Density Residential (10 units/acre)
- 2. Industrial
- 3. Commercial
- 4. Mixed Urban
- 5. Public Transportation Stations

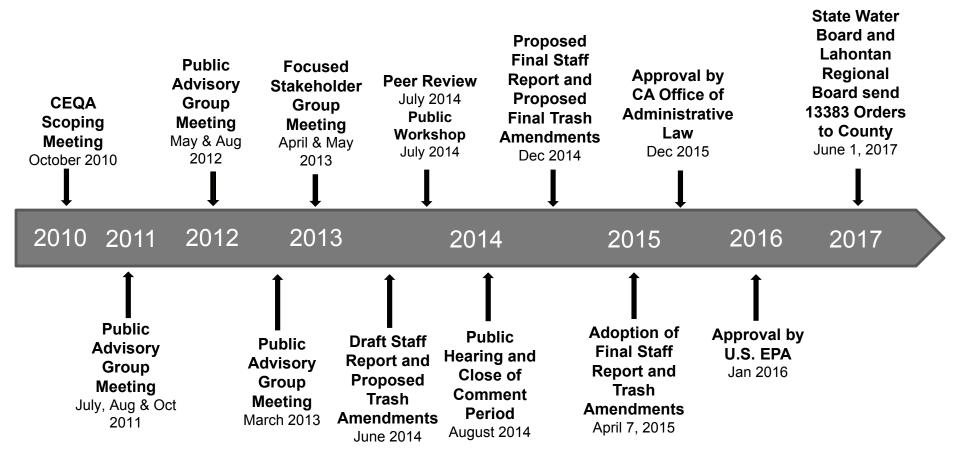


# <u>Applicability = NPDES Permits</u>





## **Trash Policy Development**



## **Trash Policy Compliance Timeline**



### **County's Track Selection**

### **Tahoe Basin – Track 2**

## West Slope – Track 2

### \*Track 2 requires submittal of an Implementation Plan

18-1763 C 7 of 19

# <u>Track 2</u>

### **Full Trash Capture System Equivalency**

- Full/Partial capture devices
- Multi-benefit projects
- Institutional Controls:
  - Street Sweeping
  - Public Outreach/Campaigns
  - Enforcement/Ordinances/Product Bans
  - Waste Management/Trash Receptacles
  - Land/Water Cleanups









# **Implementation Plan Purpose**

- A description of the controls selected by the MS4 permittee and the rationale for the selection
- The rationale for how the controls will achieve Full Capture System Equivalency (FCSE)
- The rationale for how FCSE will be demonstrated

# **Implementation Plan Process**

#### West Slope

- PLU Mapping
- Map Scrubbing
- Baseline Assessments
- Baseline Trash Load
- Functionally Equivalent Actions
- Monitoring
- Adaptive Management

#### Tahoe

- PLU Mapping
- Map Scrubbing
- Baseline Assessment
- Monitoring



# **Baseline Assessments**

- Staff trained on Water Board approved methods
- Conducted two Assessments on WS and one in Tahoe
- Majority of PLUs in low category (all in Tahoe)
- Medium and high WS PLUs approximately 420 acres
- WS Baseline Trash load approximately 2,562 gallons/year





1 of 19

# **County's West Slope Strategy**

#### Jurisdiction-wide FE actions

- Increased education at all levels
- Antilittering campaigns

#### Strategic cleanups

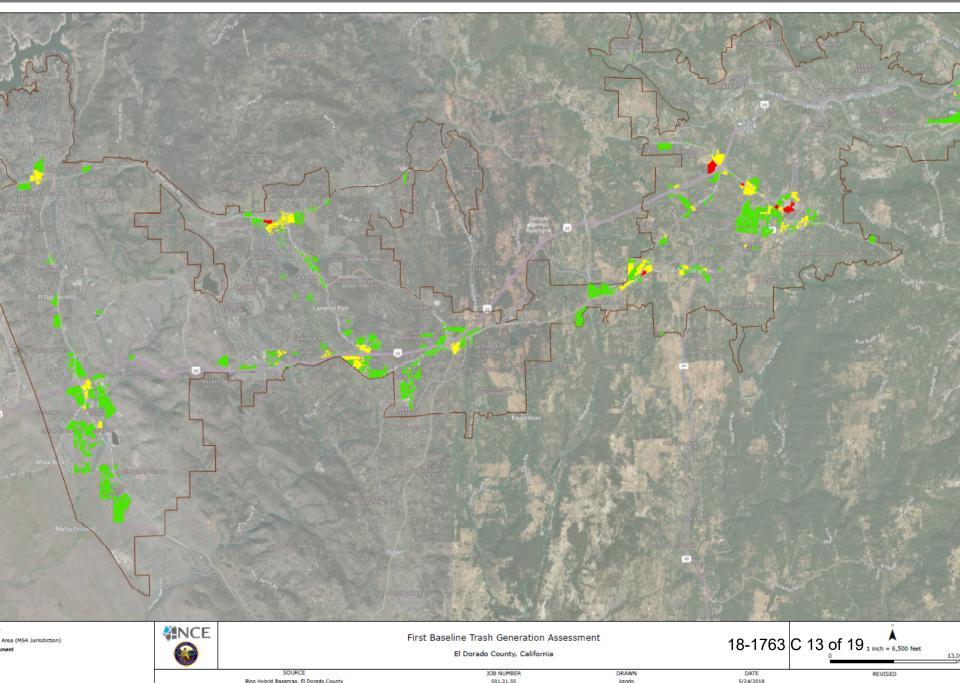
- Increased street sweeping
- Litter abatement crews
- FTC device installation

#### Partnership with private landowners

- Increased education and outreach
- Incentive based programs
- Increased ordinance development and enforcement

\*Need to turn all PLUs not in low category to low





Bing Hybrid Basemap, El Dorado County

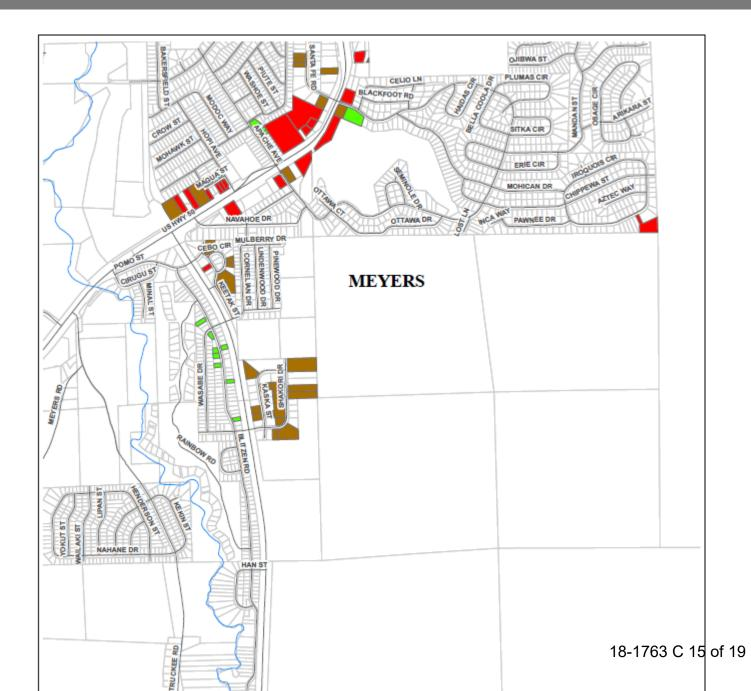
JOB NUMBER 501.31.55

kando

# **County's Tahoe Strategy**

- All PLUs in compliance
- Continue existing trash reduction actions
- Monitor annually





# <u>Cost</u>

- Implementation Plan designed to minimize cost
- At least two new FTEs for West Slope
- Possible new General Fund money needed
- Will learn more as Implementation Plan is realized

## **Costs for Non-Compliance**

§ 13385 (a) (California Water Code)

Up to \$10,000 per day of violation plus an additional liability of \$10 per gallon for each gallon over 1,000 gallons where there is a discharge that is not cleaned up.

# **Next Steps/Critical Tasks**

### For County

- Submit Implementation Plans to Water Board
- Implement West Slope Plan
- Further explore costs and funding options
- Asset Management for West Slope

### **For New Private Projects**

- Develop Standards and Details
- Immediate compliance for applicable projects

# **Staff Recommendations**

1) Endorse staff's recommended Track 2 strategy to demonstrate full trash capture equivalency for both the West Slope and the Lake Tahoe Basin to comply with the Trash Policy; and

 Direct staff to send the required submittals to the State Water Resources Control Board and the Lahontan Regional Water Quality Control Board by December 1, 2018.