



# CALFIRE FIRE PREVENTION ACTVITIES IN EL DORADO COUNTY

El Dorado County Board of Supervisors Meeting Tuesday January 15, 2019

19-0073 A 1 of 39

Burn <u>SMART!</u> Burn <u>SAFE!</u> Give your pile some <u>SPACE!</u>



### CALFIRE FIRE PREVENTION ACTIVITIES

- ► Fuels Reduction Projects
- Defensible Space Inspections (PRC 4291)
   & Fire Prevention Education
- Prevention Signs
- ▶ Forest Practice Enforcement





County Tree Mortality Mitigation –

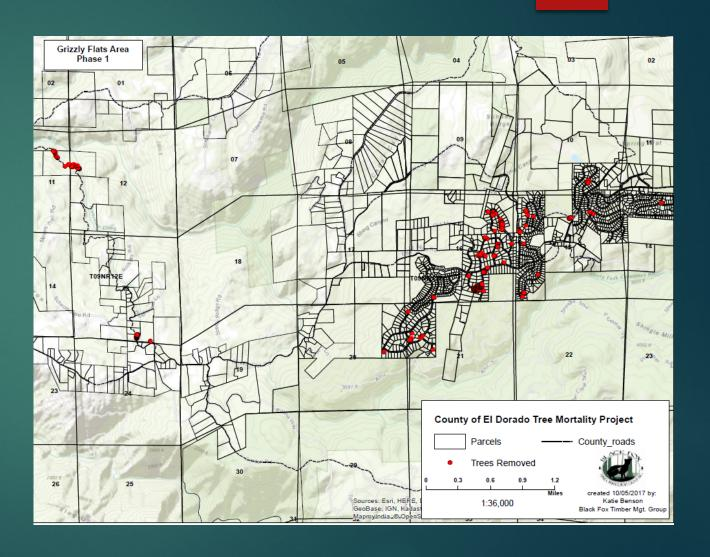
Pursuant to the Governor's Emergency Declaration on October 30, 2015 Directive #2.

"Directs that available resources be used to help remove dead and dying trees that pose threats to life safety and critical infrastructure."





- ▶ Growlersburg Camp crews assist County Tree Mortality Contractor (Black Fox Timber Management) with tree slash mitigation resulting from the removal of dead and dying trees. Fuels treatment mitigation consists of piling and burning, chipping and/or mastication.
- Phase 1 Grizzly Flats Area
- Phase II Grizzly Flats Area
- Phase III Camino Area





### Vegetation Management Plans (VMPs)

- ► The Vegetation Management Program (VMP) is a costshare cooperative program that focuses on the use of prescribed fire, and mechanical means, for addressing wildland fire fuel hazards, firefighter training and resource management issues (noxious weed reduction) on State Responsibility Area (SRA) lands.
- ► VMP allows private landowners and other cooperators to enter into a contract with CAL FIRE to use fuels treatments to accomplish a combination of fire protection and resource management goals. Implementation of VMP projects is by CAL FIRE Units.
- ► VMPs are approved for a 10 year period, then must renewed.



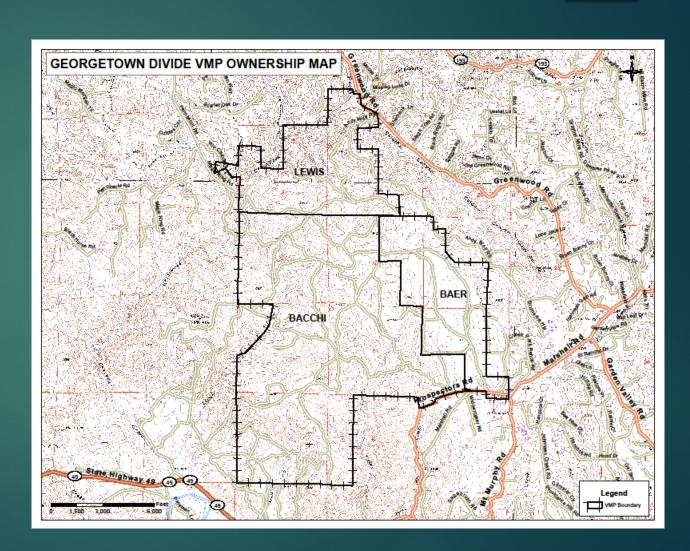
Currently CAL FIRE has 4 active VMPs (10,723 acres), 1(Ladies Valley - renewal) and 3 proposed for development (Blodgett, Shake Omo & Tahoe) in EL

**Dorado County** Blodgett East Division Battalion 2 **Battalion 8** Battalion 1 Battalion 5 Shake/Omo Battalion 3



#### Georgetown Divide VMP

- Cooperators: Bacchi, Lewis and Baer Families
- Active for 8 years
- ► Total project area is 4888 acres
- ► Total acres treated 1045
- Expires November 1,2019
- Vegetation/fuel type grass, brush and timber
- ▶ Battalion 2
- Heavy Fire Equipment Operator (HFEO) training class.



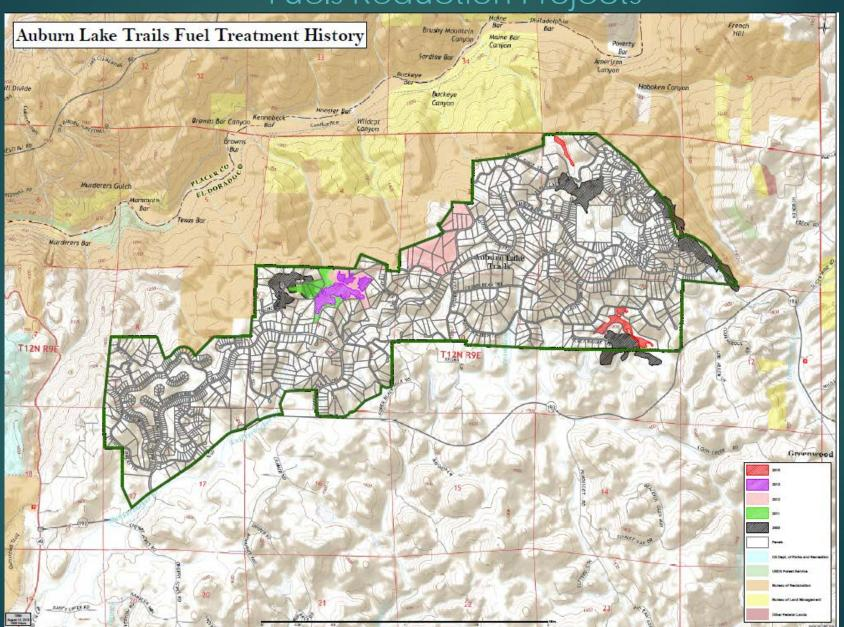


#### **Auburn Lake Trails VMP**

- Cooperators Auburn Lake Trails Homeowners Association – private landowers
- ► Active for 19 years
- ► Total project area is 426 acres
- ► Total acres treated 100
- Expires May 31, 2019
- Vegetation/fuel type Chaparral / Oak Woodland
- ▶ Battalion 2
- ► California Conservation Corps (3C's)














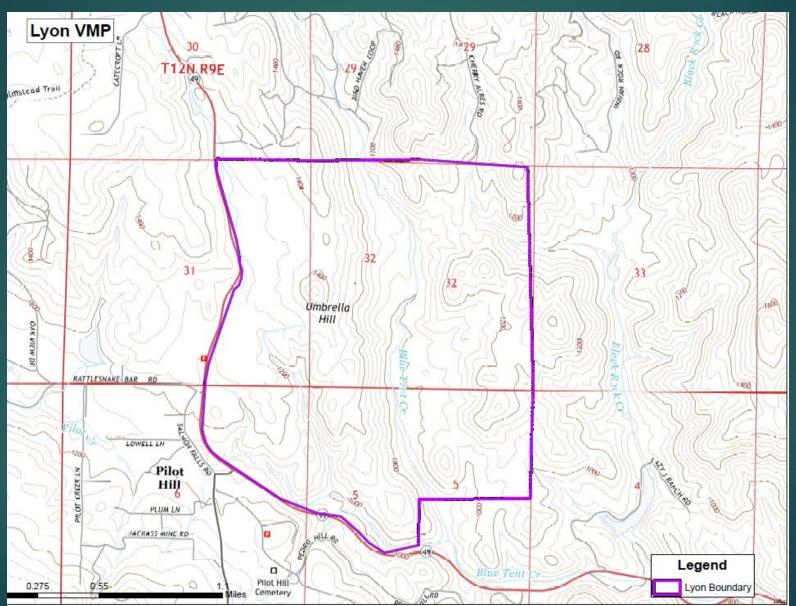


### Lyons VMP

- Cooperators Lyons Family
- ► Active for 2 years
- ► Total project area is 1500 acres
- ► Total acres treated 110
- Expires March 31st, 2020
- Vegetation/fuel type Oak/brush
- ► Battalion 2
- California Conservation Corps (3C's)







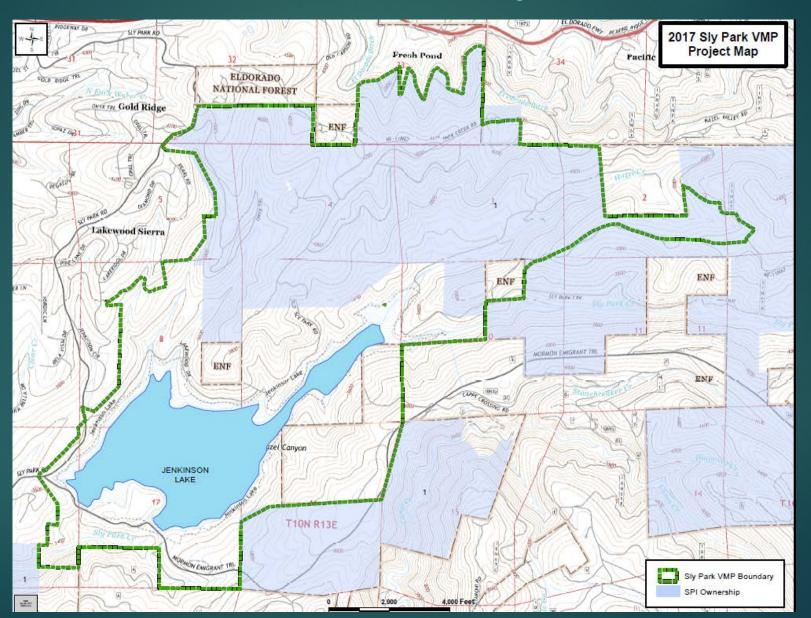


### Sly Park VMP

- Cooperators Sierra Pacific Industries (SPI) and El Dorado Irrigation District (EID)
- Active for 38 years, longest active
   VMP in California
- ► Total project area is 3909 acres
- ► Total acres treated 1250
- ► Expires November 30, 2028
- Vegetation/fuel type timber/brush
- Battalion 1
- Fire Adapted 50 (FA50) phases I &1.a













- AEU East Division (Tahoe Basin & Alpine County). CAL FIRE engine companies and Growlersburg Camp crews assist cooperators.
- CAL FIRE's remotely controlled tracked chipper being used in Lake Valley Fire Protection District.
- Pile burning at South Lake Tahoe Airport with assistance from California Conservation Corps (CCC) and California Tahoe Conservancy (CTC).





California State Parks – D.L
 Bliss, Sugar Pine Point and
 Emerald Bay with pile burning
 and broadcast burning





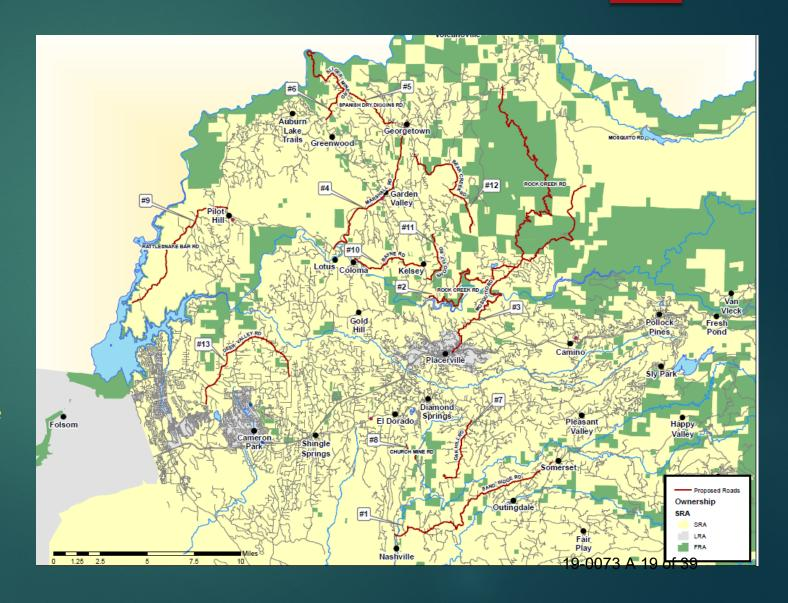
- ▶ Biomass Removal on California Tahoe Conservancy lands by CAL FIRE.
- ► Logs will be utilized at the CAL FIRE Growlersburg Camp Sawmill.





#### **County Roads**

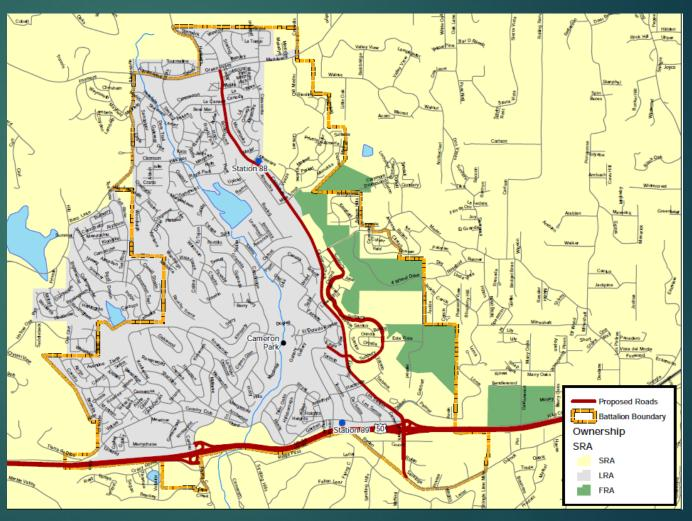
- CAL FIRE engine companies & Growlersburg Camp crews assist the El Dorado County Department of Transportation with roadside clearance within the right of way.
- Maintenance
- ▶ Ingress/Egress for life safety
- Evacuation routes
- Approximately 21 miles to date
- Roadside clearance partially supported by CAL FIRE project fund dollars





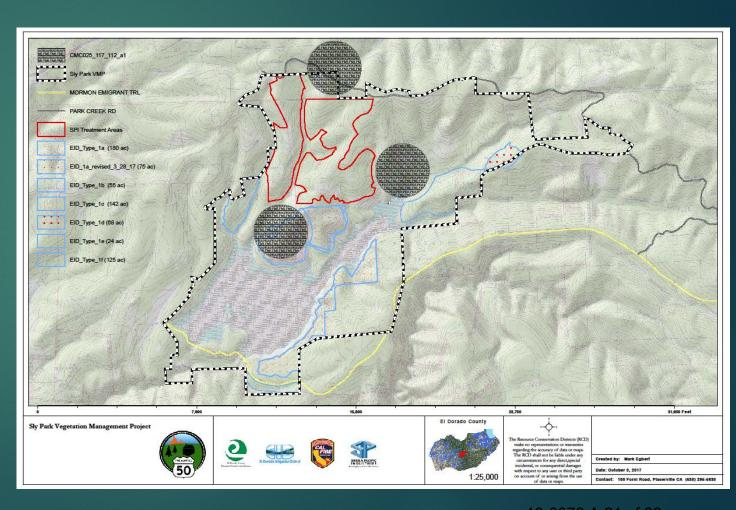
#### **County Roads**

- Rattlesnake Bar
- Volcanoville Road
- Starkes Grade Road
- Sand Ridge Road
- Marshall Road
- Shoofly Road
- Garden Valley Road
- Mt. Murphy
- Cameron Park Drive
- Palmer Drive
- Grizzly Flat





- ► Fire Adapted 50
- Landscape level pilot project across jurisdictional boundaries for fuels reduction in high fire hazard areas.
- ► Three goals: Forest Resiliency, Fire Adaptive Communities and Safe & Effective Wildfire response.
- Phase I Around Jenkinson Lake and the Sly Park Recreation area. Approximately 645 acres completed. Cooperators EID and SPI.
- Phase I.a fuels reduction on approximately 1000 acres of EID and SPI land.
- CAL FIRE contracted with El Dorado County Resource Conservation District (RCD) to oversee, administer and implement fuels work. Funding provided by CAL FIRE.





### Before

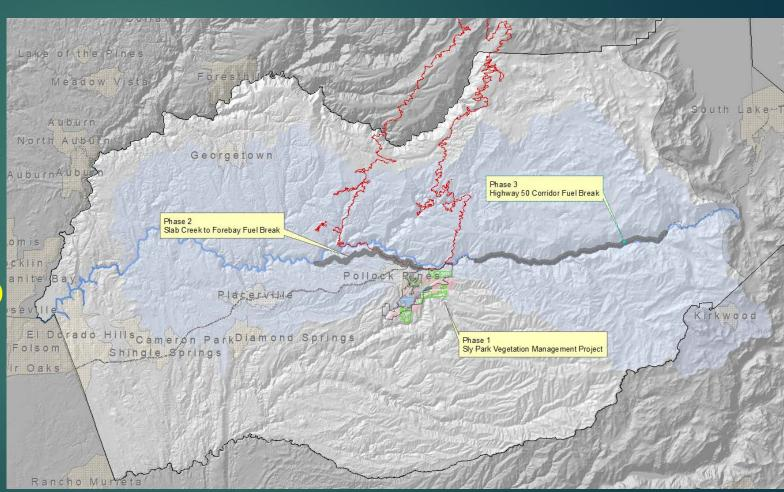
### After







- ► Fire Adapted 50
- Phase II Slab Creek Dam to Pollock Pines (King Fire suppression line)
- Approximately 1600 acres of fuels treatment.
- Phase III Icehouse Road to Echo Summit.
- ▶ Good Neighbor Authority (GNA) agreement with El Dorado
   National Forest. Fuels reduction
   300 foot wide, north side of
   U.S. 50.
- Approximately 400 acres of fuels treatment.





- Cooperators, we can only be successful with your help.
- ▶ U.S. Forest Service El Dorado National Forest
- California State Parks
- California Department of Fish and Wildlife
- California Conservation Corp.
- ► El Dorado County Fire Safe Council and affiliates
- ► El Dorado County & Georgetown Divide Resource Conservation Districts – RCD's
- ► El Dorado Irrigation District
- Sierra Pacific Industries
- Black Fox Timber Management
- ► El Dorado County DOT



- ▶ PRC 4291.
- ▶ (a) A person who owns, leases, controls, operates, or maintains a building or structure in, upon, or adjoining a mountainous area, forest-covered lands, brush-covered lands, grass-covered lands, or land that is covered with flammable material, shall at all times do all of the following.....
- Goal to break up both the vertical and horizontal continuity of fuels.

State Board of Forestry and Fire Protection (BOF)
California Department of Forestry and Fire Protection

Adopted by BOF on February 8, 2006 Approved by Office of Administrative Law on May 8<sup>th</sup>, 2006









#### Target Hazard Areas

- ► The following is a list of criteria Battalion Chiefs will consider when determining target hazard areas for defensible space inspections:
- Number of calls run in a specific area within a Battalion (call volume)
- Number of SRA habitable structures in a specific area (structural density)
- Evacuation concerns (ingress/egress, dead-end roads, road clearance, etc.)
- Fire Hazard Severity Zone rating (Very High, High, Moderate)
- Fire History/Ignition History and Ignition Cause (AEU Ignition Management Plan data)
- Assets at Risk (Infrastructure- hydro-electric power generation facility, EID ditch system, timber resource etc.)
- Prevailing weather patterns
- Communities at Risk (WUI)
- Topography
- Existing fuels modification work (CAL MAPPER, CWPP, AEU Fire Plan, SRA Fire Prevention Fee/CCI Projects)
- Existing 4291 data (passes, fails, citations)



2018

DEFENSIBLE SPACE INSPECTION PLAN

AMADOR-EL DORADO UNIT

PRE-FIRE DIVISION

FIRE PREVENTION-LAW ENFORCEMENT BUREAU

Unit Chief Scott Lindgren
Pre-Fire Division Chief Tom Tinsley
Prevention Battalion Chief Nathan Barcklay
Fire Captain Specialist Darin McFarlin
Fire Captain Specialist Erik Fiedler
Fire Captain, Pre-Fire Engineer Brian Newman







1



- CAL FIRE has completed 13,489 Defensible Space inspections in El Dorado County from January 1, 2015 through November 30, 2018.
- ▶ Defensible space inspections are conducted by both CAL FIRE engine companies from all stations and seasonal Defensible Space Inspectors (Forestry aides).
- Only habitable structures in State Responsibility Area (SRA) are inspected.



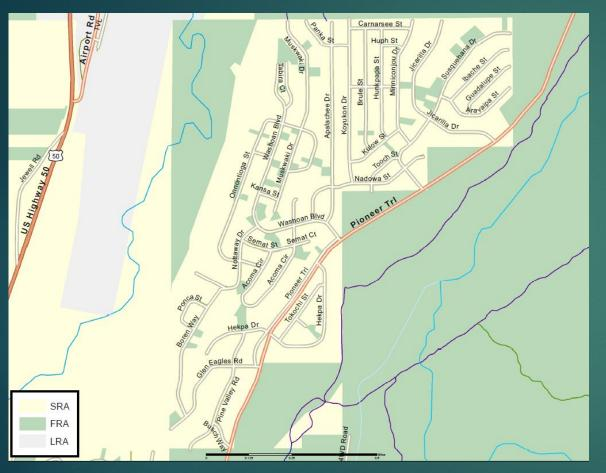


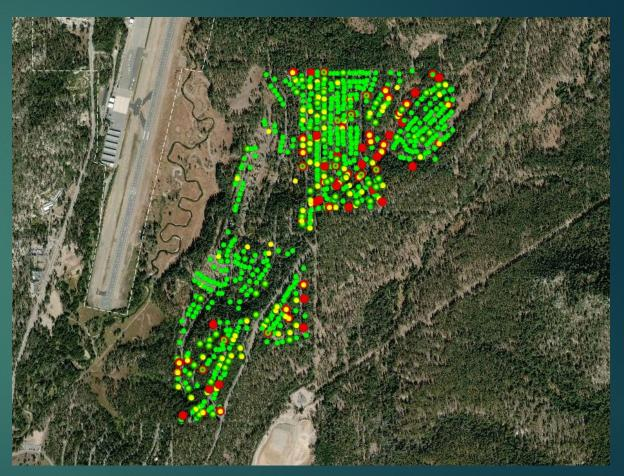
#### Collector App.

- Easy to use.
- Download app. to a state phone and/or tablet.
- Electronic database of inspections, no more paper copies.
- Ability to use defensible space inspection data on initial and extended attack fires.
- ► Education hours tracking: Jan. 1 through Oct. 30, 2018 534 hours in entire Unit. Fairs, personal DSI contacts, and schools.











### Defensible Space Orientation Training

- ► Each year in the Spring CAL FIRE in conjunction with El Dorado Fire Safe Council puts on 4291 orientation training for council members and other volunteers
- Approximately 45 participants attended the training last year 2018
- Receiving 4291 evaluator forms from volunteers in the Auburn Lake Trails, Grizzly Flat, and Sierra Springs FSC's.









Prevention signs are for educational and/or informational purposes.

- Asking the public to do something"Burn it where you buy it"
- Asking the public a question "Wildfire is coming. Is your home READY?
- Reminding the public "100"
   Defensible Space, Be FIRE SAFE"
- Direct/inform the public where to seek further information – websites: preventwildfireca.org





Prevention signs currently can be found in 4 location in El Dorado County.

- CAL FIRE's El Dorado(43) Station/Pleasant Valley Road
- ► Highway 49/Bacchi Road
- ▶ Highway 50 eastbound
- Highway 50 westbound
- 2 additional new sign locations have been identified
- ► E16/ Pioneer Fire Protection District
- Evergreen Road Grizzly Flats
















#### Forest Practice Enforcement

# Forest Practice Rules and Regulations

- Pertain to the harvesting of timber/trees for commercial purposes on non-federal private land in California.
- Active timber management/the harvesting of trees is a form of fire prevention.
- ► Forest stands are manipulated through even-aged and non-even-aged harvest prescriptions to improve a stands overall condition/health. Making them more resistant/resilient to insect attacks, disease and fire.





#### Forest Practice Rules and Regulations


- CAL FIRE Area Foresters inspect timber harvest operations in El Dorado County to ensure compliance with Forest Practice Rules and Regulations.
- Hazard Reduction rules provide standards for the treatment of snags and logging slash in order to reduce fire and pest safety hazards in the harvest area and surrounding area.
   Timber operations are required to address slash (limbs, tops, branches) generated from harvest operations in close proximity to habitable structures, and public and private roads.
- Slash must be lopped, removed, chipped, piled and burned or buried.





### Forest Practice Rules and Regulations

- Since the beginning of 2015 500 harvest documents have been filed in El Dorado County.
- CAL FIRE has conducted approximately 644 Forest Practice inspections during this time frame.





## THANK YOU

