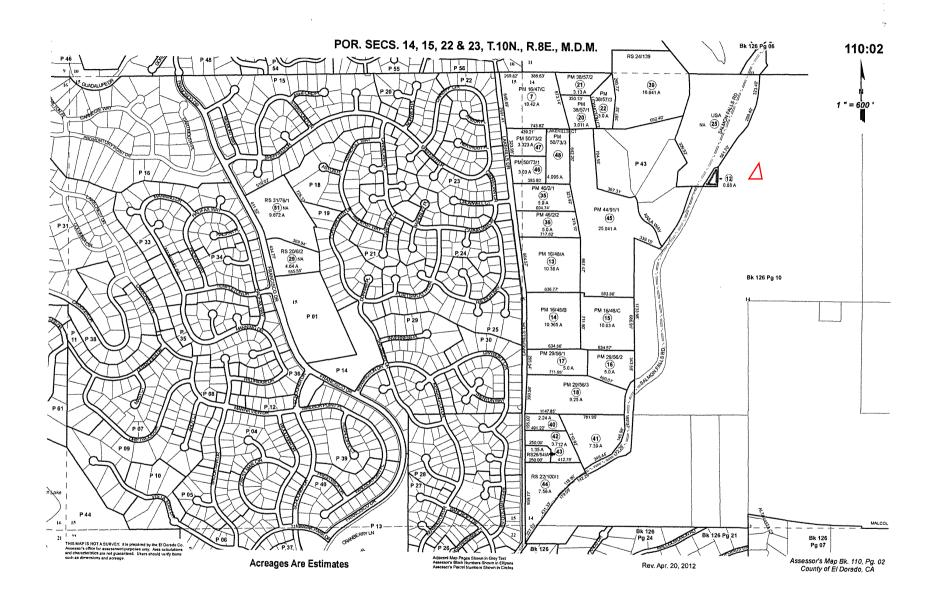


Exhibit B

TM08-1463-F



LACANA ER OF RECORD -ECTIONS 14, 22 & 23., T.101 RS 16/101/1 PEICANT COUNTY (II - DORADO UNGINEER CTA Engineering - Surveying The social of the second of the social of th MAP SCALE CONTOUR INTERVAL CORNER STRUCT SOURCE OF TOPOGRAPHY (ZERA) PROTOGRAPHIC LEPOCRAPHIC NORMA SCALE:11 = 100* SECTION, TOWNSHIP and RANGE LETUNE IN LE M. LE TABLE MEL ASSESSOR'S PARCEL NUMBERS PROPOSED ZONING REPORT OF REPORT A RECEIPTION OF A REAL PROPERTY OF A 化学业性学 医感性坏性 医鼻口炎 TOTAL AREA ASITT ADRES TOTAL NO. of LOTS Construction of the second s Second seco 4 LETTERED LOTS (OPEN SPACE & LANDSCAPE LOTS) ... 53.853 AC. MINIMUM LOT AREA 47.327 SOUARE FEEL WATER SUPPLY and SEWAGE DISPOSAL WATER - EL DORADO (RRIGATION DISTRICT (10 14. 44)WEXEE) SEWER - ON SITE DISPOSAL PROPOSED STRUCTURAL FIRE PROTECTION E. DORADO HILLYS COUNTY WATER OF TREATED BE MINEXED PHASE G PLAN NOTICE THE SUBDIVIOUR MAY FILE MULTIPLE FINAL MAP. FOR THIS PROJECT. THE SUBOVIDER SHALL NOT BE RECORED TO DEFINE THE NUMBER OR CONFIGURATION OF THE PROPOSED MULTIPLE FINAL MAPS. (PER THE SUBDIVISION WAR ACT. SECTION 66456.1) **ENGINEER'S CERTIFICATE** I HEREET CERTIFY THAT TO THE EEST OF MULTIPLE THE - LAND CELERATIN' EVENIN AS "LA CANADA" HAS BEEN DEBENDED IN ACCORDANCE WITH THE SPECIFICATIONS AND GUIDELINES CHINTY OF EL DORADO 110-430-04 \$2.145 133-926-30 \ MIRCHES) MARK GROSS AND NET LOT AREAS Lot Gross Area Net Area Lot Gross Area Net Area No. (S.F.) (S.F.) (S.F.) (S.F.) 41,223 41,240 29,190 30,723 \$6.(*** 11,44 50,247 98,U30 49,881 57,443 175,8449 57,790 24,884 27,039 140,096 30,542 27,688 36 56,695 37 57,216 73,508 40,118 40,127 26,602 30,585 66.5.28 51,467 57,738 29,605 37,224 40 68,517 41 65,248 72,141 34,590 21,768 75,05B 10 57,470 30,349 43 59,831 32,799 20 59,059 31,325 44 54,007 26,747 21 68,175 35,292 45 64,561 30,090 22 65,754 36,087 46 324,612 70,679 23 c6,215 49,087 47 66,057 26,252 24 76,877 40,532 47 66,057 26,252 30_149 T REPORTATION AT ANT AT ANT

LOTE

1.5 835.2

i se de la

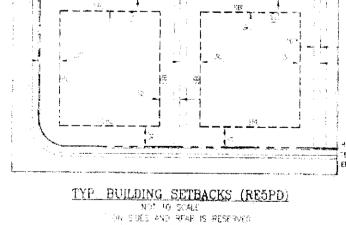
6 (CAMP8511

WILLIAM E & KAREN S.

126-100-

FARAEN STEVEN & BELLINA LYHINEICHS

FTEPHEN R. & JANINE G



OUR ORDINASE FAMEMENT

LEGEND:

	PROPOSED FRE HYDRAN!
\widehat{C}	$\mathcal{C}(x) \in \mathbb{N}^{n} \to \mathbb{W}_{1,2}^{n} \cap \mathcal{A}(x)^{n} \in \mathbb{N}$
	BIOHT OF WAR FINE
	DEVELOPMENT ENVELOPE
*	UT LINE
	SUBDIVISION GOUNDARY
а 	NON BUILDING GETBACK 19 INTERNITER/ BRANAGE
19.:000-000 000 000 000 000 00	PLIAMING WALL
	1948 1925 (b) at (198

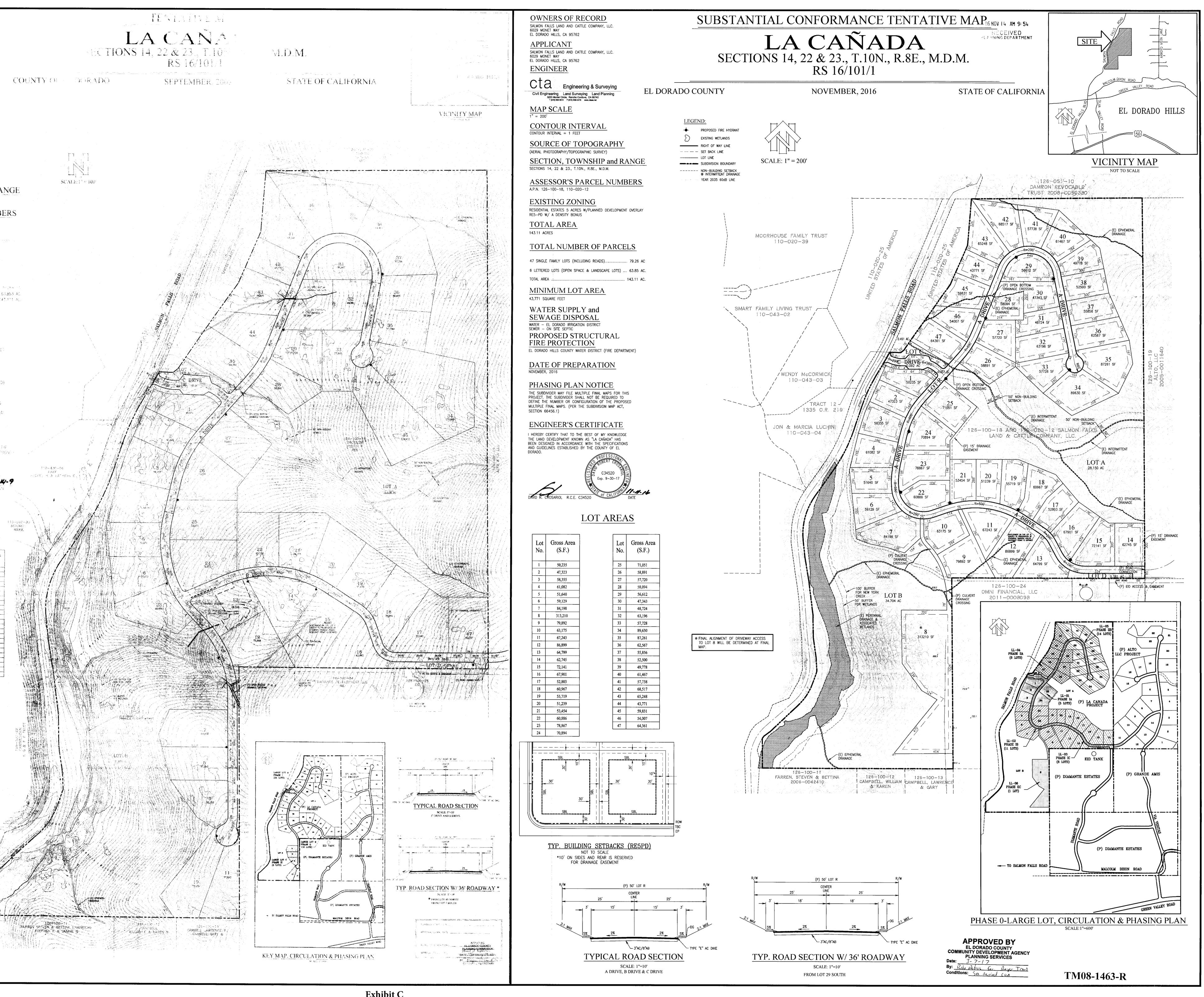


Exhibit C

M:\15-022-001\PLANNING\TENTATIVE MAP\15-022-001-SUB CFM TM.dwg, 11/11/2016 3:35:25 PM, dmerlo, 1:1

LARGE LOT FINAL MAP OF: LA CAÑADA

PORTIONS OF THE N¹/₂ & SW ¹/₄, SECTION 14, T.10N., R.8E., M.D.M. COUNTY OF EL DORADO STATE OF CALIFORNIA **JANUARY**, 2019



SHEET 1 OF 2

OWNER'S STATEMENT

THE UNDERSIGNED OWNER OF RECORD TITLE INTEREST HEREBY CONSENTS TO THE PREPARATION AND FILING OF THIS MAP.

SALMON FALLS LAND AND CATTLE COMPANY LLC, A CALIFORNIA LIMITED LIABILITY COMPANY

PLANNING AND BUILDING DIRECTOR'S STATEMENT I, TIFFANY SCHMID, HEREBY STATE THAT THIS FINAL MAP CONFORMS SUBSTANTIALLY TO THE TENTATIVE MAP OF

THIS SUBDIVISION APPROVED ON JANUARY 19, 2010 BY THE BOARD OF SUPERVISORS AND ANY APPROVED ALTERATIONS THEREOF AND THAT ALL CONDITIONS IMPOSED UPON SAID APPROVALS HAVE BEEN SATISFIED.

PRINCIPAL PLANNER

COUNTY OF EL DORADO, CALIFORNIA

DATE: _____

TIFFANY SCHMID

BY:

NAME:

TITLE:

NOTARY ACKNOWLEDGMENT

A NOTARY PUBLIC OR OTHER OFFICER COMPLETING THIS CERTIFICATE VERIFIES ONLY THE IDENTITY OF THE INDIVIDUAL WHO SIGNED THE DOCUMENT TO WHICH THIS CERTIFICATE IS ATTACHED, AND NOT THE TRUTHFULNESS, ACCURACY, OR VALIDITY OF THAT DOCUMENT.

STATE OF CALIFORNIA

COUNTY OF _____)

ON NOTARY PUBLIC,

PERSONALLY APPEARED ______, WHO PROVED TO ME ON THE BASIS OF SATISFACTORY EVIDENCE, TO BE THE PERSON(S) WHOSE NAME(S) IS/ARE SUBSCRIBED TO THE WITHIN INSTRUMENT AND ACKNOWLEDGED TO ME THAT HE/SHE/THEY EXECUTED THE SAME IN HIS/HER/THEIR AUTHORIZED CAPACITY(IES), AND THAT BY HIS/HER/THEIR SIGNATURE(S) ON THE INSTRUMENT THE PERSON(S), OR THE ENTITY UPON BEHALF OF WHICH THE PERSON(S) ACTED, EXECUTED THE INSTRUMENT.

I CERTIFY UNDER PENALTY OF PERJURY UNDER THE LAWS OF THE STATE OF CALIFORNIA THAT THE FOREGOING PARAGRAPH IS TRUE AND CORRECT.

SS

, BEFORE ME,

WITNESS MY HAND.

PRINCIPLE COUNTY OF BUSINESS

COMMISSION NO: __

NAME

COMMISSION EXPIRES:

TRUSTEE'S STATEMENT

THE UNDERSIGNED AS TRUSTEE UNDER DEED OF TRUST, RECORDED AUGUST 17, 2015, AS INSTRUMENT NO. 2015-0038455, OFFICIAL RECORDS OF EL DORADO COUNTY, HEREBY CONSENT TO THE PREPARATION AND FILING OF THIS MAP

COUNTY ENGINEER'S STATEMENT

DIRECTOR, PLANNING & BUILDING DEPARTMENT

COUNTY OF EL DORADO, CALIFORNIA

I, ANDREW S. GABER, THE UNDERSIGNED, HEREBY STATE THAT THERE ARE NO IMPROVEMENTS REQUIRED AT THIS TIME, AND THAT THE ROADS SHOWN HEREON SHALL BE CONSTRUCTED WITH THE FILING OF EACH SUBSEQUENT FINAL MAP FOR THIS PROJECT.

DATE: _____

_, A

ANDREW S. GABER, RCE 45187 COUNTY ENGINEER COUNTY OF EL DORADO, CALIFORNIA

COUNTY SURVEYOR'S STATEMENT

I HAVE EXAMINED THE MAP, THE SUBDIVISION AS SHOWN IS SUBSTANTIALLY THE SAME AS IT APPEARED ON THE TENTATIVE MAP, IF REQUIRED, AND ANY APPROVED ALTERATIONS THEREOF. ALL PROVISIONS OF CHAPTER 2 OF THE SUBDIVISION MAP ACT AND OF ANY LOCAL ORDINANCES APPLICABLE AT THE TIME OF APPROVAL OF THE TENTATIVE MAP, IF REQUIRED, HAVE BEEN COMPLIED WITH. I AM SATISFIED THAT THE MAP IS TECHNICALLY CORRECT.

DATE: _____

|--|

PLACER FORECLOSURE, INC.

NAME _____

TITLE

NOTARY ACKNOWLEDGMENT

A NOTARY PUBLIC OR OTHER OFFICER COMPLETING THIS CERTIFICATE VERIFIES ONLY THE IDENTITY OF THE INDIVIDUAL WHO SIGNED THE DOCUMENT TO WHICH THIS CERTIFICATE IS ATTACHED, AND NOT THE TRUTHFULNESS, ACCURACY, OR VALIDITY OF THAT DOCUMENT.

STATE OF CALIFORNIA

COUNTY OF _____

_____, BEFORE ME,_____ , A ON NOTARY PUBLIC,

)

___)

SS

__, WHO PROVED TO ME ON THE BASIS OF PERSONALLY APPEARED SATISFACTORY EVIDENCE, TO BE THE PERSON(S) WHOSE NAME(S) IS/ARE SUBSCRIBED TO THE WITHIN INSTRUMENT AND ACKNOWLEDGED TO ME THAT HE/SHE/THEY EXECUTED THE SAME IN HIS/HER/THEIR AUTHORIZED CAPACITY(IES), AND THAT BY HIS/HER/THEIR SIGNATURE(S) ON THE INSTRUMENT THE PERSON(S), OR THE ENTITY UPON BEHALF OF WHICH THE PERSON(S) ACTED, EXECUTED THE INSTRUMENT.

I CERTIFY UNDER PENALTY OF PERJURY UNDER THE LAWS OF THE STATE OF CALIFORNIA THAT THE FOREGOING PARAGRAPH IS TRUE AND CORRECT.

WITNESS MY HAND.

NAME

DATE: ___

KEVIN A. HEENEY

PRINCIPLE COUNTY OF BUSINESS
COMMISSION NO:
COMMISSION EXDIDES:

PHILIP R. MOSBACHER, L.S. 7189 COUNTY SURVEYOR COUNTY OF EL DORADO, CALIFORNIA

BY:_

DEPUTY SURVEYOR COUNTY OF EL DORADO, CALIFORNIA

COUNTY TAX COLLECTOR'S STATEMENT

I, C.L. RAFFETY, HEREBY STATE THAT, ACCORDING TO THE RECORDS OF THIS OFFICE, THERE ARE NO LIENS AGAINST THIS SUBDIVISION OR ANY PART THEREOF FOR UNPAID STATE, COUNTY, MUNICIPAL OR LOCAL TAXES OR SPECIAL ASSESSMENTS COLLECTED AS TAXES, EXCEPT TAXES OR SPECIAL ASSESSMENTS NOT YET PAYABLE, PROVIDED THAT THE FINAL MAP IS ACCEPTED FOR RECORD AND FILED PRIOR TO THE NEXT SUCCEEDING LIEN DATE.

DATE: ___

C.L. RAFFETY TAX COLLECTOR COUNTY OF EL DORADO, CALIFORNIA BY: _____ DEPUTY

BOARD CLERK'S STATEMENT

I, JAMES S. MITRISIN, HEREBY STATE THAT THE BOARD OF SUPERVISORS, BY ORDER ON _____ ADOPTED AND APPROVED THIS FINAL MAP OF THIS SUBDIVISION.

DATE: _____

JAMES S. MITRISIN CLERK OF THE BOARD OF SUPERVISORS COUNTY OF EL DORADO, CALIFORNIA

BY: _ DEPUTY

SURVEYOR'S STATEMENT

LS 5914

THIS MAP WAS PREPARED BY ME OR UNDER MY DIRECTION, THE SURVEY IS TRUE AND COMPLETE AND IS BASED UPON A FIELD SURVEY IN CONFORMANCE WITH THE REQUIREMENTS OF THE SUBDIVISION MAP ACT AND LOCAL ORDINANCES AT THE REQUEST OF SALMON FALLS LAND AND CATTLE COMPANY LLC IN APRIL, 2016 I HEREBY STATE THAT THIS FINAL MAP SUBSTANTIALLY CONFORMS TO THE CONDITIONALLY APPROVED TENTATIVE MAP AND THAT THE MONUMENTS ARE OF THE CHARACTER AND OCCUPY THE POSITIONS INDICATED, AND THAT SAID MONUMENTS ARE SUFFICIENT TO ENABLE THE SURVEY TO BE RETRACED.

LAND

NO.5914

Exp.12-31-2020

of CALI

COUNTY	RECORDER'S	CERTIFICATE
--------	-------------------	-------------

FILED THIS _____ DAY OF _____, 20___ AT ____; IN BOOK ____, OF MAPS, AT

PAGE , DOCUMENT NO. , AT THE REQUEST OF SALMON FALLS LAND AND CATTLE COMPANY LLC.

TITLE TO THE LAND INCLUDED IN THIS SUBDIVISION IS GUARANTEED BY TITLE CERTIFICATE NO.

PREPARED BY PLACER TITLE COMPANY AND IS ON FILE IN THIS OFFICE.

JANELLE K. HORNE COUNTY RECORDER, CLERK COUNTY OF EL DORADO, CALIFORNIA

BY: ___ DEPUTY

TM# 08-1463 APPROVED JANUARY 19, 2010

EXISTING ASSESSOR'S PARCEL NUMBERS: 126-100-18 AND 110-020-12



