RECORDING REQUESTED: BY AND WHEN RECORDED RETURN TO:

COUNTY OF EL DORADO BOARD OF SUPERVISORS OFFICE 330 FAIR LANE PLACERVILLE, CA 95667

Name: Omni Financial, LLC

Project: Malcolm Dixon Road A.O.B.

A.P.N.: 126-100-24

Date:

Mail Tax Statement to above. Exempt from Documentary Tax Transfer Per Revenue and Taxation Code 11922 El Dorado, County Recorder Janelle K. Horne Co Recorder Office

DOC- 2019-0019753-00
Acct 30-EL DORADO CO BOARD OF SUPERVISORS

Thursday, MAY 23, 2019 08:00:22

Ttl Pd \$0.00

Nbr-0002010846

RAB / C1 / 2-14

Above section for Recorder's use

GRANT DEED AND IRREVOCABLE OFFER OF DEDICATION FOR ROAD RIGHT OF WAY AND PUBLIC SERVICE EASEMENT

OMNI FINANCIAL, LLC, A CALIFORNIA LIMITED LIABILITY COMPANY, hereinafter called GRANTOR, owner of the real property herein described, does hereby grant, convey, transfer and irrevocably offer for dedication to the COUNTY OF EL DORADO, a political subdivision of the State of California, a Road Right of Way, including the underlying fee, and a Public Service Easement for any and all public purposes, to erect, install, construct, remove, repair, replace, reconstruct, maintain and use, for public service purposes, any and all materials, fixtures, appliances, equipment, pipes, pipelines, wires and cables (including fiber optics) necessary for the transmission, distribution and delivery of electricity, water, sewer, storm water, gas, cable television, communication and information service utilities, together with any and all appurtenances thereto, including the right from time to time to trim and to cut down and clear away or otherwise control any trees or brush, to restrict trees placed within the limits of the Public Service Easement to a maximum height of fifteen feet (15') at maturity and prohibiting the construction of buildings, structures and wells within these areas, on, over, under and across that certain real property situate in the unincorporated area of the County of El Dorado, State of California, described as follows:

See Exhibits A & B, attached hereto and made a part hereof.

It is understood that this Grant Deed and offer of dedication shall remain in effect and run with the land until such time the County of El Dorado Board of Supervisors makes a finding of necessity for public purposes and accepts said conveyance and offer by resolution.

IN WITNESS WHEREOF, GRANTOR has hereunto subscribed (his) (her) (their) name(s) this _______ day of _______, 20 17.

GRANTOR

OMNI FINANICAL, LLC, A CALIFORNIA LIMITED LIABILITY COMPANY

By: MARTIN BOANS

A Notary Public or other officer completing this certificate verifies only the identity of the individual who signed the document to which this certificate is attached, and not the truthfulness, accuracy, or validity of that document.

STATE OF CA	ALIFORNIA	
COUNTY OF	Santa Cruz	

On February 4 2019, before me, E. Johnson
a Notary Public, personally appeared martin Boone

who proved to me on the basis of satisfactory evidence to be the person(s) whose name(s) is/are subscribed to the within instrument and acknowledged to me that he/she/they executed the same in his/her/their authorized capacity(ies), and that by his/her/their signature(s) on the instrument the person(s), or the entity upon behalf of which the person(s) acted, executed this instrument.

I certify under PENALTY OF PERJURY under the laws of the State of California that the foregoing paragraph is tue and correct.

WITNESS my hand and official seal.

Notary Public in and for said County and State

Notary Public Seal

E. JOHNSON

Notary Public - California Santa Cruz County Commission # 2274042 My Comm. Expires Jan 29, 2023

TRUSTEE/BENEFICIARY

The undersigned, UNITED SECURITY BANK, Trustee/Beneficiary under that certain Deed of Trust dated September 5, 2012, recorded in Instrument No. 2012-049137 of Official Records of the County of El Dorado,

hereby consent to the recording of this document.

- Wallisin York	
Name: WILLIAM YARBINET	Name:
Title: 5 VP + 6 CO	Title:

All signatures must be acknowledged by a notary public.

A Notary Public or other officer completing this certificate verifies only the identity of the individual who signed the document to which this certificate is attached, and not the truthfulness, accuracy, or validity of that document.

STATE OF CALIFORNIA COUNTY OF Fresho	
On <u>february 10</u> 2019, before me, <u>Joans</u> a Notary Public, personally appeared <u>William</u> who proved to me on the basis of satisfactory evid subscribed to the within instrument and acknowle in his/host/the/ir authorized capacity(ies), and that the person(s), or the entity upon behalf of which the	dence to be the person(s) whose name(s) is/are dged to me that he/she/they executed the same by his/hef/their signature(s) on the instrument
I certify under PENALTY OF PERJURY under the foregoing paragraph is tue and correct.	he laws of the State of California that the
WITNESS my hand and official seal.	JOANNA RODRIGUEZ COMM. #2145417 z Notary Public - California Fresno County My Comm. Expires Mar. 6, 2020
Notary Public in and for said County and State	Schadurd Wederund Wotary Public Seal

CALIFORNIA CERTIFICATE OF ACKNOWLEDGMENT

A notary public or other officer completing this certificate verifies only the identity of the individual who signed the document to which this certificate is attached, and not the truthfulness, accuracy, or validity of that document.	
State of California)	
County of <u>Fresho</u>)	
on February 10, 2019 before me, Joanna Rodnar (here's	ulz, Notary Public,
personally appeared William Yav benet	
who proved to me on the basis of satisfactory evidence to be the perso the within instrument and acknowledged to me that he/shé/they authorized capacity(ies), and that by his/her/their signature(s) on the upon behalf of which the person(s) acted, executed the instrument.	executed the same in his/her/their
I certify under PENALTY OF PERJURY under the laws of the State of California that the foregoing paragraph is true and correct. WITNESS my hand and official seal.	JOANNA RODRIGUEZ COMM. #2145417 Notary Public · California Fresno County My Comm. Expires Mar. 6, 2020
Signature	
	(Seal)
the second was the second with the second of	(Seal)
Optional Information Although the information in this section is not required by law, it could prevent fraudulent removal argument and may prove useful to persons relying on the attached document.	околумную писле удн. под 1100 годи,
Although the information in this section is not required by law, it could prevent fraudulent removal ar	nd reattachment of this acknowledgment to an
Although the information in this section is not required by law, it could prevent fraudulent removal ar unauthorized document and may prove useful to persons relying on the attached document.	околумную писле удн. под 1100 годи,
Although the information in this section is not required by law, it could prevent fraudulent removal are unauthorized document and may prove useful to persons relying on the attached document. Description of Attached Document The preceding Certificate of Acknowledgment is attached to a document titled/for the purpose of	nd reattachment of this acknowledgment to an
Although the information in this section is not required by law, it could prevent fraudulent removal are unauthorized document and may prove useful to persons relying on the attached document. Description of Attached Document The preceding Certificate of Acknowledgment is attached to a document	Method of Signer Identification Proved to me on the basis of satisfactory evidence:
Although the information in this section is not required by law, it could prevent fraudulent removal are unauthorized document and may prove useful to persons relying on the attached document. Description of Attached Document The preceding Certificate of Acknowledgment is attached to a document titled/for the purpose of	Method of Signer Identification Proved to me on the basis of satisfactory evidence: of form(s) of identification ocedible witness(es) Notarial event is detailed in notary journal on: Page # Entry # Notary contact:
Although the information in this section is not required by law, it could prevent fraudulent removal are unauthorized document and may prove useful to persons relying on the attached document. Description of Attached Document The preceding Certificate of Acknowledgment is attached to a document titled/for the purpose of	Method of Signer Identification Proved to me on the basis of satisfactory evidence: of form(s) of identification Notarial event is detailed in notary journal on: Page # Entry # Notary contact: Other
Although the information in this section is not required by law, it could prevent fraudulent removal are unauthorized document and may prove useful to persons relying on the attached document. Description of Attached Document The preceding Certificate of Acknowledgment is attached to a document titled/for the purpose of frunt beed and Irrevocable Defer of Dedication for Avad Pight of Way and, Rubic Service Easement The signer(s) capacity or authority is/are as:	Method of Signer Identification Proved to me on the basis of satisfactory evidence: of form(s) of identification ocedible witness(es) Notarial event is detailed in notary journal on: Page # Entry # Notary contact:
Although the information in this section is not required by law, it could prevent fraudulent removal are unauthorized document and may prove useful to persons relying on the attached document. Description of Attached Document The preceding Certificate of Acknowledgment is attached to a document titled/for the purpose of	Method of Signer Identification Proved to me on the basis of satisfactory evidence: form(s) of identification Notarial event is detailed in notary journal on: Page # Entry # Notary contact: Other Additional Signer(s) Signer(s) Thumbprint(s)

f I

LEGAL DESCRIPTION

A.P.N. 126-100-24

All that real property situate in the County of El Dorado, State of California, being a portion of the land described in the Grant Deed to Omni Financial, LLC, a California limited liability company dated February 9, 2011 and recorded February 18, 2011 in Document No. 2011-0008098, Official Records of El Dorado County and lying within the Southeast One-quarter of Section 14, Township 10 North, Range 8 East, M.D.M. and being more particularly described as follows:

Road Right of Way

(in fee)

COMMENCING at the South One-quarter corner of said Section 14, being marked by a 1 1/2" capped iron pipe stamped appropriately for the South One-quarter corner and "LS 3864 Reset 1974"; thence along the West line of the Southeast One-quarter of said Section 14, North 00°21'28" West, 170.04 feet to the Northwest corner of Parcel 'A', as shown on that certain Parcel Map filed in the office of the County Recorder of El Dorado County in Book 49 of Parcel Maps, Page 123 and the true POINT OF **BEGINNING**; thence continuing along the West line of said Southeast One-quarter, North 00°21'28" West, 20.25 feet; thence leaving said West line, South 81°21'07" East, 382.61 feet; thence South 82°10'10" East, 456.34 feet; thence South 88°54'31" East, 144.83 feet; thence South 87°54'17" East, 356.22 feet; thence North 89°47'35" East, 433.70 feet to a point hereinafter referred to as Point 'A'; thence continuing North 89°47'35" East, 435.06 feet; thence along the arc of a curve to the left, having a radius of 25.00 feet, the chord of which bears North 51°59'29" East, 30.65 feet to a point of reverse curvature; thence along the arc of a curve to the right, having a radius of 375.00 feet, the chord of which bears North 19°13'36" East, 65.85 feet; thence North 24°15'50" East, 107.14 feet; thence along the arc of a curve to the left, having a radius of 395.00 feet, the chord of which bears North 04°13'23" East, 270.72 feet; thence North 74°10'56" East, 60.41 feet; thence along the arc of a non-tangent curve, concave to the North, having a radius of 25.00 feet, the chord of which bears South 89°52'41" East, 15.91 feet; thence North 71°33'47" East, 57.47 feet; thence along the arc of a curve to the right, having a radius of 325.00 feet, the chord of which bears North 85°33'46" East, 157.25 feet; thence South 80°26'15" East, 65.12 feet to a point on the East line of said Section 14; thence along said East line, South 00°01'18" East, 22.13 feet to a point on the centerline of Malcolm Dixon Road; thence leaving said East line and along the centerline of Malcolm Dixon Road the following five (5) courses:

- 1. North 80°37'53" West, 47.02 feet; thence
- 2. North 83°48'07" West, 49.93 feet; thence
- 3. South 86°46'27" West, 57.32 feet; thence
- 4. South 77°32'42" West, 60.33 feet; thence
- 5. South 50°36'50" West, 68.78 feet; thence

leaving said centerline and along the arc of a non-tangent curve, concave to the Southeast, having a radius of 35.00 feet, the chord of which bears South 30°48'15" West, 41.03 feet to a point of reverse curvature; thence along the arc of a curve to the right, having a radius of 445.00 feet, the chord of which bears South 04°28'50" East, 9.33 feet to a point on the centerline of Malcolm Dixon Road; thence along said centerline the following three (3) courses:

1. South 22°50'00" West, 14.75 feet; thence

1

- 2. South 04°51'11" West, 52.74 feet; thence
- 3. South 06°14'48" East, 41.24 feet to a point hereinafter referred to as Point 'B'; thence leaving said centerline and along the arc of a non-tangent curve, concave to the Northwest, having a radius of 445.00 feet, the chord of which bears South 17°06'58" West, 110.74 feet; thence South 24°15'50" West, 99.04 feet; thence along the arc of a curve to the left, having a radius of 320.00 feet, the chord of which bears South 16°13'05" West, 89.58 feet to a point on the centerline of Malcolm Dixon Road; thence along said centerline the following ten (10) courses:
 - 1. South 73°36'11" West, 36.21 feet; thence
 - 2. South 85°24'13" West, 57.97 feet; thence
 - 3. South 89°25'28" West, 81.61 feet; thence
 - 4. North 87°52'16" West, 165.30 feet; thence
 - 5. North 89°23'35" West, 378.60 feet; thence
 - 6. North 88°14'49" West, 221.63 feet to an angle point in the North line of the plat of "Wilson Estates", as said plat is recorded in the office of the County Recorder of El Dorado County in Book 'J' of Maps, Page 148; thence
 - 7. continuing along the North line of said "Wilson Estates" and said centerline, North 88°54'31" West, 501.49 feet; thence
 - 8. North 82°10'10" West, 355.71 feet to the Northwest corner of said "Wilson Estates", being also the Northeast corner of Parcel 1, as shown on that certain Parcel Map filed in the office of the County Recorder of El Dorado County in Book 47 of Parcel Maps, Page 122; thence
 - 9. along the North line of said Parcel 1, North 82°10'10" West, 101.95 feet to an angle point in the North line of said Parcel 1; thence
 - 10. continuing along the North line of said Parcel 1 and the North line of said Parcel 'A', North 81°21'07" West, 379.59 feet to the **POINT OF BEGINNING**, containing 1.866 acres, more or less.

Public Service Easement (P.S.E.) Area 1

BEGINNING at the aforementioned Point 'A'; thence North 89°47'35" East, 435.06 feet; thence along the arc of a curve to the left, having a radius of 25.00 feet, the chord of which bears North 51°59'29" East, 30.65 feet to a point of reverse curvature; thence along the arc of a curve to the right, having a radius of 375.00 feet, the chord of which bears North 19°13'36" East, 65.85 feet; thence North 24°15'50" East, 107.14 feet; thence along the arc of a curve to the left, having a radius of 395.00 feet, the chord of which bears North 04°13'23" East, 270.72 feet; thence South 82°49'41" West, 19.88 feet; thence North 07°10'19" West, 12.22 feet; thence North 16°12'57" West, 60.77 feet; thence South 69°53'28" West, 41.77 feet; thence South 20°06'32" East, 113.87 feet; thence South 07°55'26" East, 116.44 feet; thence South 13°29'53" West, 21.05 feet; thence South 21°36'04" West, 40.08 feet; thence South 27°21'08" West, 68.44 feet; thence South 26°01'17" West, 81.87 feet; thence South 23°07'50" West, 34.79 feet; thence South 71°47'37" West, 29.95 feet; thence South 80°58'01" West, 47.65 feet; thence South 87°46'26" West, 80.17 feet; thence South 00°00'00" East, 6.19 feet; thence South 85°01'55" West, 64.31 feet; thence North 69°41'16" East, 116.11 feet; thence North 20°18'44" West, 36.00 feet; thence South 69°41'16" West, 136.23 feet; thence along the arc of a curve to the left, having a radius of 58.00 feet, the chord of which bears South 45°30'10" West, 47.52 feet; thence South 81°00'45" West, 66.20 feet; thence South 82°50'50" West, 72.13 feet to the **POINT OF BEGINNING**, containing 0.752 acres, more or less.

Public Service Easement (P.S.E.) Area 2

BEGINNING at the aforementioned Point 'B'; thence along the arc of a non-tangent curve, concave to the Northwest, having a radius of 445.00 feet, the chord of which bears South 17°06'58" West, 110.74 feet; thence South 24°15'50" West, 99.04 feet; thence along the arc of a curve to the left, having a radius of 320.00 feet, the chord of which bears South 16°13'05" West, 89.58 feet to a point on the centerline of Malcolm Dixon Road; thence along the centerline of Malcolm Dixon Road the following six (6) courses:

- 1. North 73°36'11" East, 1.33 feet; thence
- 2. North 54°41'50" East, 60.56 feet; thence
- 3. North 32°19'14" East, 58.19 feet; thence
- 4. North 18°16'54" East, 59.62 feet; thence
- 5. North 06°03'44" East, 61.68 feet; thence

A. Heeney, PLS 5914

6. North 06°14'48" West, 80.12 feet to the **POINT OF BEGINNING**, containing 0.228 acres, more or less.

The Basis of Bearings for this description is the South line of Section 14, Township 10 North, Range 8 East, M.D.M. as shown on the plat of Wilson Estates, filed in the office of the County Recorder of El Dorado County in Book 'J' of Maps, Page 148, the bearing of said line taken as South 89°47'35" West.

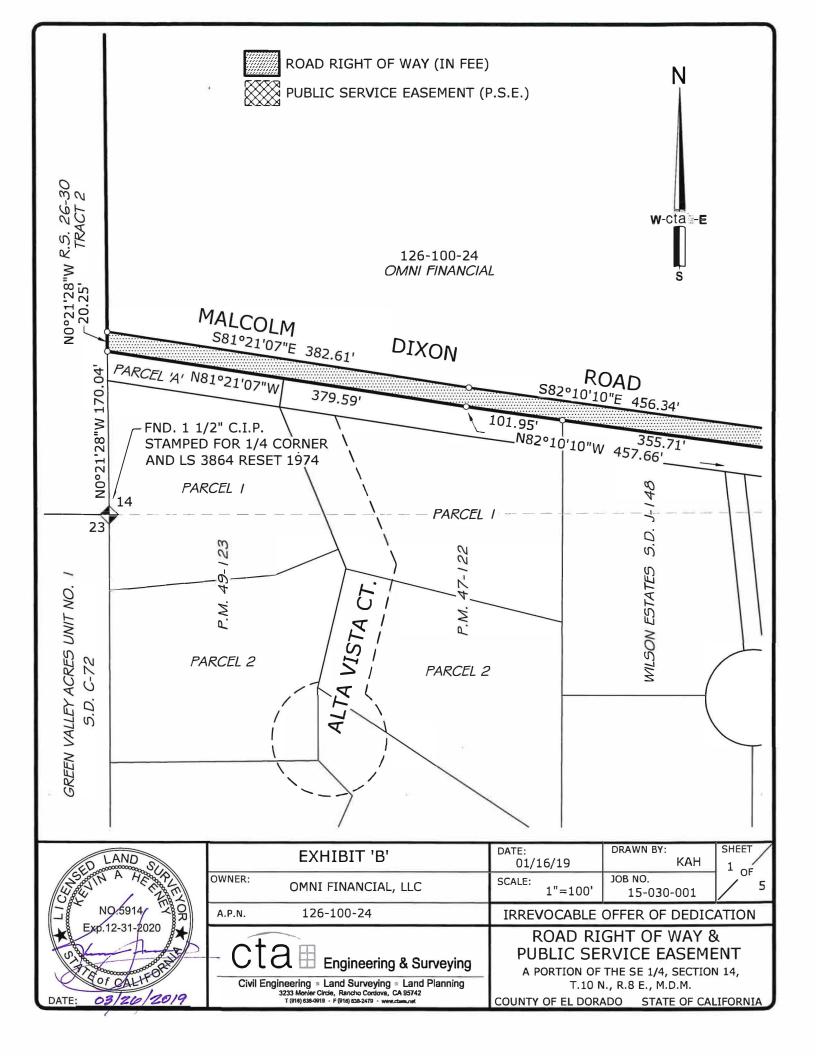
End of Description

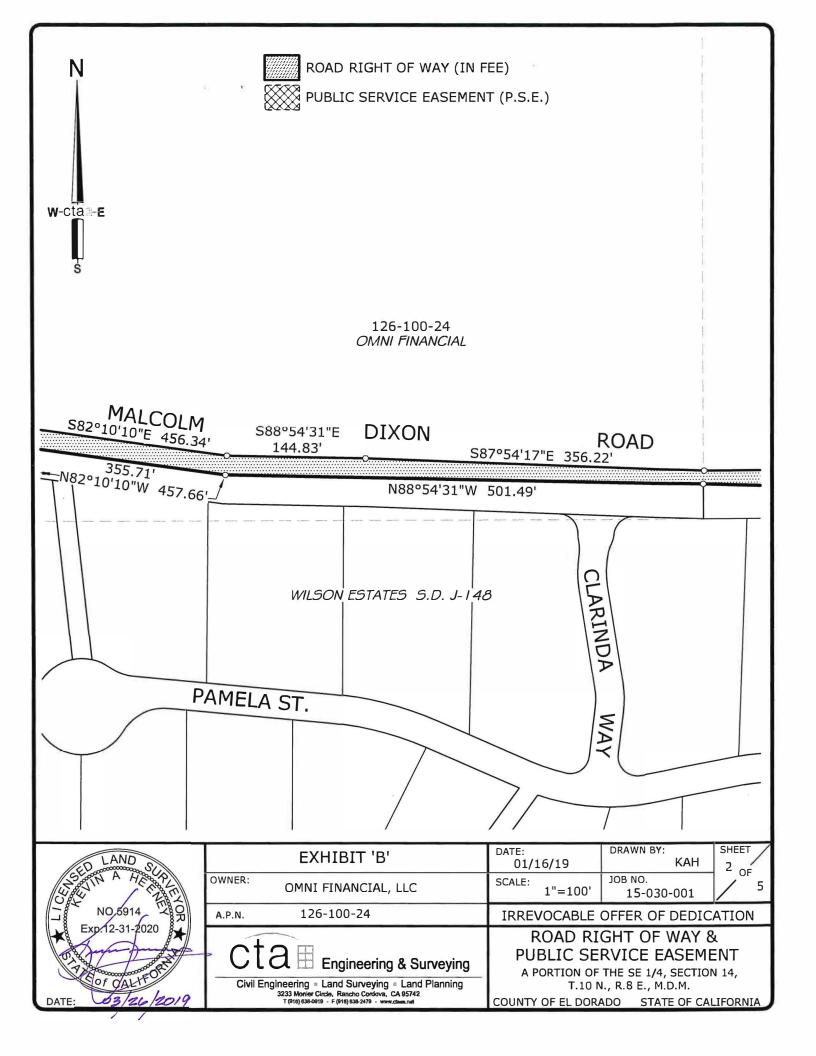
NO.5914

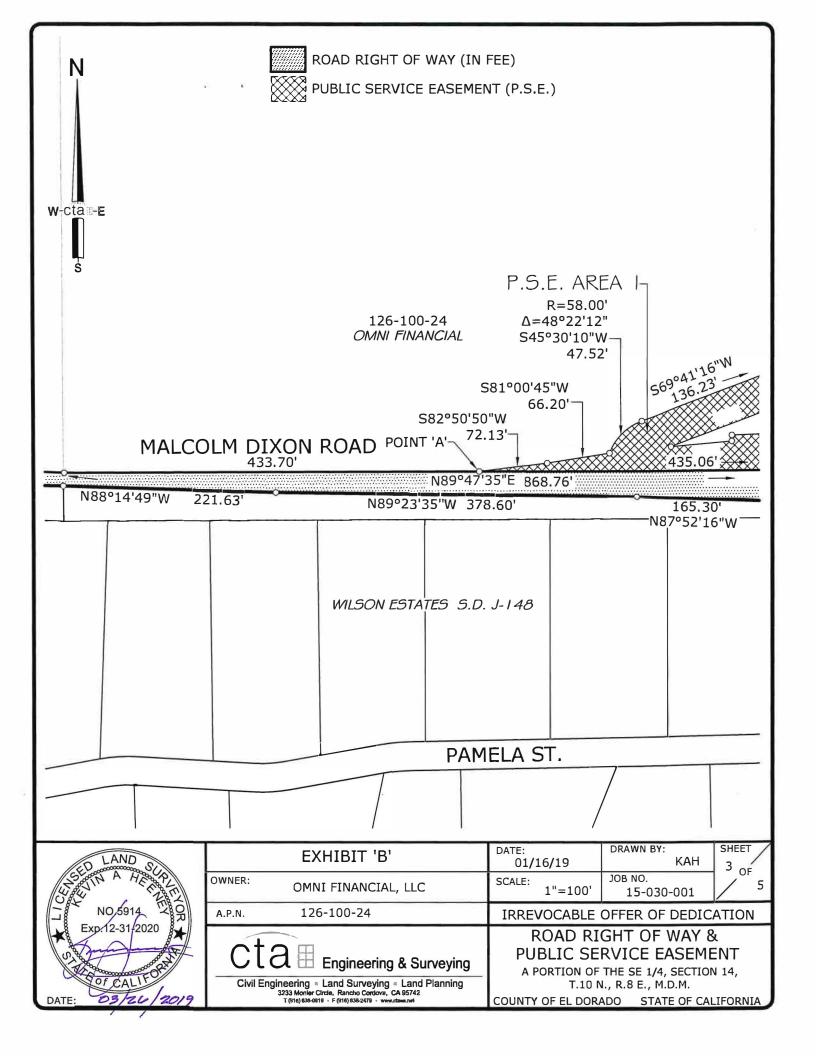
This description has been prepared by me or under my direct supervision.

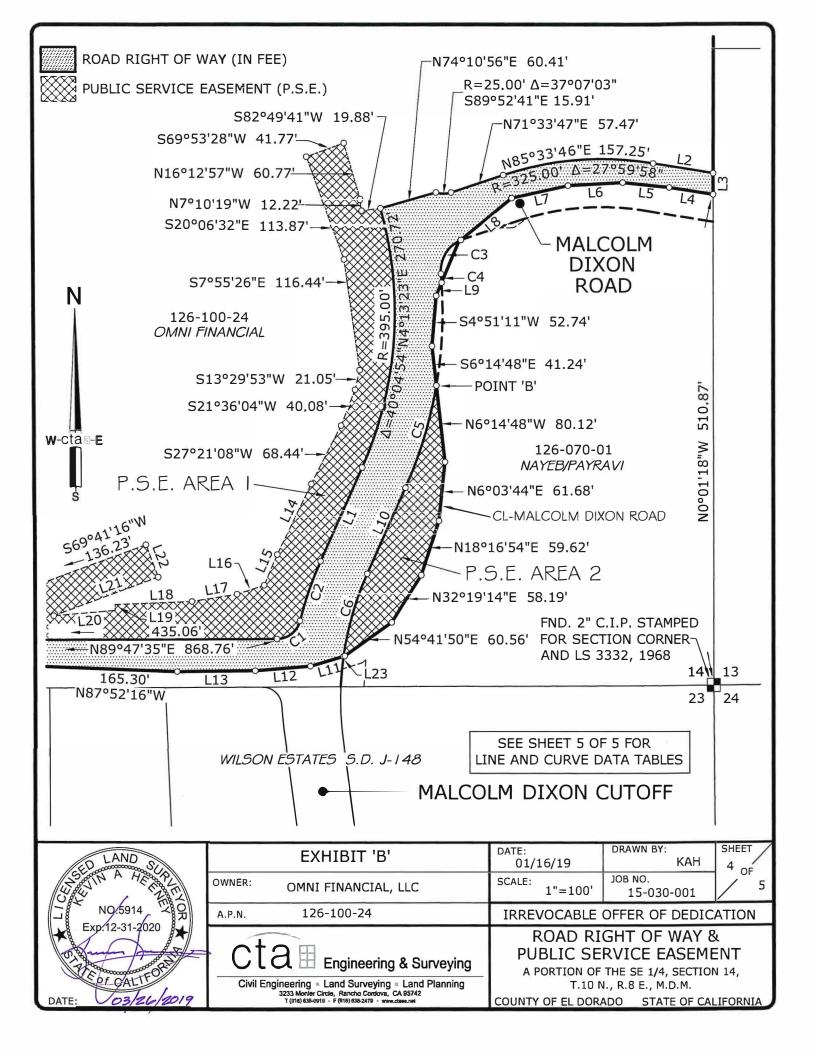
CTA Engineering & Surveying

3233 Monier Circle Rancho Cordova, CA 95742 916-638-0919









LINE DATE TABLE		
LINE	BEARING	DIST.
L1	N24°15'50"E	107.14'
L2	S80°26'15"E	65.12'
L3	S0°01'18"E	22.13'
L4	N80°37'53"W	47.02'
L5	N83°48'07"W	49.93'
L6	S86°46'27"W	57.32'
L7	S77°32'42"W	60.33'
L8	S50°36'50"W	68.78'
L9	S22°50'00"W	14.75'
L10	S24°15'50"W	99.04'
L11	S73°36'11"W	36.21'
L12	S85°24'13"W	57.97'
L13	S89°25'28"W	81.61'
L14	S26°01'17"W	81.87'
L15	S23°07'50"W	34.79'
L16	S71°47'37"W	29.95'
L17	S80°58'01"W	47.65'
L18	S87°46'26"W	80.17'
L19	S00°00'00"E	6.19'
L20	S85°01'55"W	64.31'
L21	N69°41'16"E	116.11'
L22	N20°18'44"W	36.00'
L23	N73°36'11"E	1.33'

		CURVE DATA	A TABLE	
CURVE RADIUS DELTA CH. BEARING CH. DIS				CH. DIST.
C1	R=25.00'	Δ=75°36'12"	N51°59'29"E	30.65'
C2	R=375.00'	Δ=10°04'27"	N19°13'36"E	65.85'
C3	R=35.00'	Δ=71°46'16"	S30°48'15"W	41.03'
C4	R=445.00'	Δ=1°12'06"	S04°28'50"E	9.33'
C5	R=445.00'	Δ=14°17'43"	S17°06'58"W	110.74'
C6	R=320.00'	Δ=16°05'30"	S16°13'05"W	89.58'



	EXHIBIT 'B'	DATE: 01/16/19	DRAWN BY: KAH	SHEET 5
OWNER:	OMNI FINANCIAL, LLC	SCALE: 1"=100'	JOB NO. 15-030-001	/ 5
A.P.N.	126-100-24	IRREVOCABLE OFFER OF DEDICATION		ATION

☐ Engineering & Surveying

PUBLIC SERVICE EASEMENT A PORTION OF THE SE 1/4, SECTION 14, T.10 N., R.8 E., M.D.M.

ROAD RIGHT OF WAY &

Civil Engineering a Land Surveying a Land Planning 3233 Monier Circle, Rancho Cordova, CA 95742 T (916) 838-0919 · F (916) 838-2479 · www.chaes.net

COUNTY OF EL DORADO STATE OF CALIFORNIA

CONSENT TO GRANT DEED AND OFFER OF DEDICATION

At a regular meeting of the Board of Supervisors of the County of El Dorado held on, 2019, the County of El Dorado consented to the foregoing attached GRANT DEED AND IRREVOCABLE OFFER OF DEDICATION FOR ROAD RIGHT OF WAY AND PUBLIC SERVICE EASEMENT dated February 4, 2019, from Omni Financial, LLC, a California Limited Liability Company, and authorized the recording of said offer pursuant to Government Code Section 7050.
Said grant deed and dedication shall remain in effect and run with the land until such time as the County of El Dorado Board of Supervisors makes a finding of necessity for public purposes and accepts said offer by resolution.
Dated this 219 day of 9 ,
COUNTY OF EL DORADO
By: Chair, Board of Supervisors Sue Novasel
Attest: James S. Mitrisin Clerk of the Board of Supervisors By:
Deputy Clerk